

Trust Land Transfer Proviso Phase 2 Work Group

Tracking and Reporting

Meeting 4.0 | April 13, 2022






TLT Phase 1 Report

Phase 1 report states:

"The expanded work group will explore the type of information that DNR tracks and reports to the Legislature. For example, work group members expressed an interest in capturing whether replacement lands increase the revenuegenerating potential of the portfolio, and whether the replacement property is of equal or higher value than the transferred property. DNR may need to build the capacity to address these ideas."



Office of the Commissioner of Public Lands, Hilary Franz Deputy Supervisor for State Uplands, Angus Brodie





Revitalizing the

Looking Ahead

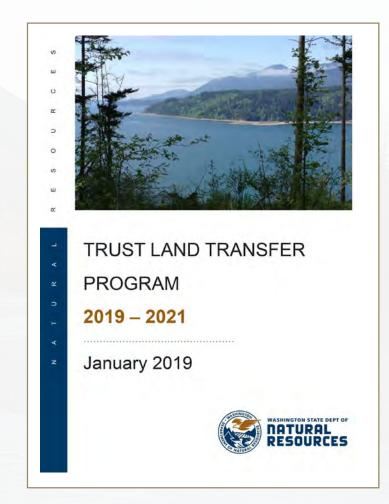


- What information has DNR tracked using the past processes in place?
- What is DNR able to track and report on moving forward?



Past TLT Tracking

- Paper copies of TLT Booklets
- Completed TLT transactions: access database
- Trust conveyances in the last 12 years: GIS database
- 2014 TLT legislative study and analysis data
- TLT lease information
- TLT summary information by biennium



TLT Access Database



| FileNo | TransName | Seller/Buyer | CloseDate | AcresAcqT | ValAcqT | AcresDispT | ValDispT | AssetClass | TransType | TransSubType |
|-----------|------------------|-------------------|------------|-----------|---------|------------|-----------|--------------|-------------|---------------------|
| 02-050582 | MT SI | DNR Natural Areas | 6/5/1990 |) 0 | C | 1581 | 6,608,000 | Conservation | Disposition | Trust Land Transfer |
| 02-050630 | BONE RIVER | DNR Natural Areas | 6/5/1990 |) 0 | C | 640 | 1,884,000 | Conservation | | Trust Land Transfer |
| 02-050632 | CYPRESS ISLAND | DNR Natural Areas | 6/5/1990 |) 0 | C | 688.83 | 2,555,000 | Conservation | Disposition | Trust Land Transfer |
| 02-050633 | COLUMBIA FALLS 1 | DNR Natural Areas | 6/5/1990 |) 0 | C | | 658.000 | | Disposition | Trust Land Transfer |
| 02-050783 | FORT EBEY | STATE PARKS | 10/9/1990 | | C | | 3.605.000 | | | Trust Land Transfer |
| 02-050792 | LOOMIS LAKE | STATE PARKS | 10/9/1990 |) 0 | C | | 1 042 000 | Urban/Rural | | Trust Land Transfer |
| 02-050782 | BULL FROG | STATE PARKS | 10/10/1990 |) 0 | C | 310 | 1 288 000 | | Disposition | Trust Land Transfer |
| 02-050795 | KINNEY POINT | STATE PARKS | 10/10/1990 |) 0 | C | 76 | 1 582 000 | | | Trust Land Transfer |
| 02-050785 | LAKE SAMMAMISH | STATE PARKS | 10/12/1990 |) 0 | C | | 2 150 000 | | | Trust Land Transfer |
| 02-050788 | SKATING LAKE | STATE PARKS | 11/26/1990 |) 0 | C | | 1 221 000 | | | Trust Land Transfer |
| 02-050789 | HARTSTENE ISLAND | STATE PARKS | 11/27/1990 |) 0 | C | 287 | 1,667,000 | Urban/Rural | Disposition | Trust Land Transfer |
| 02-050784 | PACKWOOD | STATE PARKS | 12/3/1990 |) 0 | 0 |) 174.6 | 1.262.000 | Urban/Rural | Disposition | Trust Land Transfer |

Potential TLT Tracking and Reporting Opportunities for Future TLTs

Information to track:

- Location
- Asset class/trust
- Acres
- Value (land and improvement)
- Projected cash flow for dispositions and acquisitions

Mechanism to track and report:

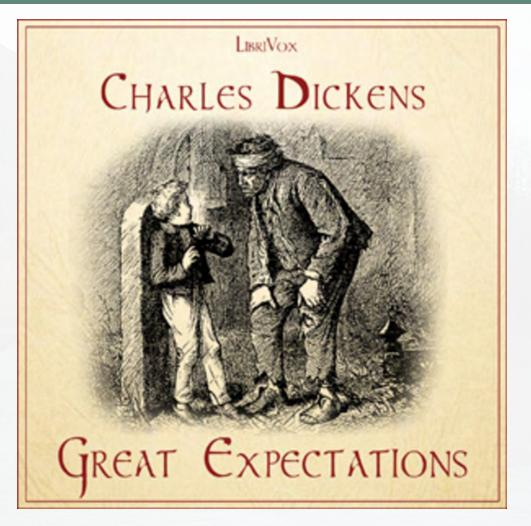
- GIS layer
 - Create GIS layer with attribute tables identifying information
 - o Quantifiable



Meeting 4.1: What to Expect



- Deeper dive into these topics
 - o Best interests of the trusts criteria
 - o Tracking and reporting



| April 2022 | | | | | | | | | | | |
|------------|-----|-----|-----|-----|-------------------|-----|--|--|--|--|--|
| Sun | Mon | Tue | Wed | Thu | Fri | Sat | | | | | |
| 27 | 28 | 29 | 30 | 31 | 1 | 2 | | | | | |
| 3 | 4 | 5 | 6 | 7 | 8 | 9 | | | | | |
| 10 | 11 | 12 | 13 | 14 | 15 | 16 | | | | | |
| 17 | 18 | 19 | 20 | 21 | 22 | 23 | | | | | |
| 24 | 25 | 26 | 27 | 28 | 29 Meeting 4.1 | 30 | | | | | |

See you on April 29th!