



Public Auction Sale of Timber

Book 928

.....
June 2013



WASHINGTON STATE DEPARTMENT OF
Natural Resources

Peter Goldmark - Commissioner of Public Lands

Caring for
your natural resources ...
now and forever

IMPORTANT NOTICES

Natural Resources (DNR)

Governmental Regulatory Actions or Orders

The purchaser assumes the risk of liabilities related to regulatory actions or orders by any government agency that may affect the operability of these timber sales. Such regulatory actions or orders include, but are not limited to, actions taken pursuant to the State Forest Practices Act, Chapter 76.09 RCW, and the Federal Endangered Species Act, 16 U.S.C. §§ 1531-1544. Please see timber sale contract clauses G-066 and G-220 for further information.

Threatened and Endangered Species

DNR cannot verify the presence or absence of **any** threatened or endangered species that may affect the operability of the timber sale. Purchasers must rely on their own assessments.

Export Restricted

All timber purchased under these state DNR contracts shall not be exported outside of the United States until the timber has been processed. Purchasers shall not violate any of the prohibitions in WAC 240-15-015 (relating to the prohibitions on export and substitution), WAC 240-15-025 (relating to reporting requirements), and WAC 240-15-030 (relating to enforcement). If purchasers knowingly violate WAC 240-15-015, purchasers shall be barred from bidding on or purchasing export restricted timber as provided.

Cover photos

Timber Sales in this book are from state trust lands, managed to help build K-12 public schools, state universities, colleges, prisons, mental hospitals, the state Capitol; and to support local services in many counties.

Top left: State Forest Lands are managed to provide revenue to the counties in which they are located such as the Pacific County Courthouse in South Bend, Washington. Northwest Bridge Company of Portland, Oregon completed construction of the courthouse building in June of 1911. One unusual feature of the historic building is an "art glass dome" that crowns the structure. The courthouse is listed on the National Register of Historic Places.

Photo: DNR/Tom Heller

Bottom left: Grade school students learn from high school students in the North Mason School District during Students in the Watershed day in the Tahuya State Forest trust lands. **Photo:** DNR/Staff

Right: Landscape view of DNR managed trust lands in western Washington. **Photo:** DNR/Staff

Table of Contents

Certification Opportunities for DNR Timber Purchasers	Page 3
Bidder/Purchaser Auction and Bidding Information	Page 5
Summary of All Sales Being Offered in June	Page 11
Red Raingear Thin	Page 13
Cedar Rock Sorts	Page 19
South Bell	Page 25
Prime Rib VRH Thin	Page 31
M.T. Pole	Page 39
Spider	Page 43
MacGruber	Page 47
Fir Sure	Page 53
Walker Sorts	Page 59
Pyramid Pass Sorts	Page 65
Muddy Madness	Page 73
Power Tower Sorts	Page 81
Acorn	Page 87
Lost and Found	Page 93
Western Wildboy CK	Page 97
Shudder	Page 105
Say Again	Page 111
Fools Gold	Page 115
Camp Road	Page 119
Natural Hat Trick	Page 123

Low Coal	Page 129
Gunwale Sorts	Page 133
Clipper Ship	Page 139
H-1000 Again Thin	Page 145
Sealed Bid Form and Instructions	Page 151
Statewide Bid Bond and Instructions	Page 153
Timber Sale per Sale Bid Bond and Instructions	Page 157
Log Sort Sealed Bid Form and Instructions	Page 161



Certification Opportunities for DNR Timber Purchasers

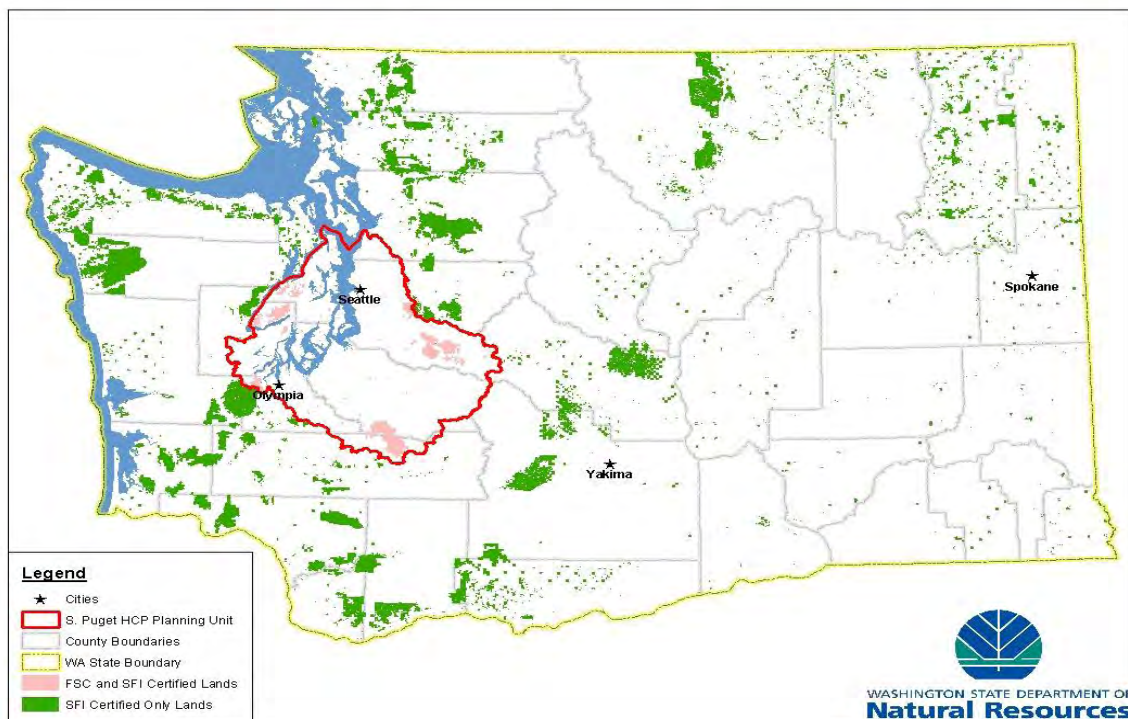
Certified forests are grown to an approved set of standards which demonstrate environmentally responsible, socially beneficial, and economically viable management practices that promote responsible forestry. This unique commitment to responsible forestry recognizes that forest landowners play a critical role in ensuring the long-term health and sustainability of our forests.

Forest Stewardship Council™ (FSC®) is an independent, non-profit organization that promotes responsible management of the world's working forests through the development of forest management standards, a voluntary certification system, and trademarks that provide recognition and value to products bearing the FSC label in the marketplace. FSC standards ensure forestry is practiced in an environmentally responsible, socially beneficial, and economically viable way.

Sustainable Forestry Initiative, Inc. is an independent non-profit organization internationally endorsed and accepted around the world. The *Sustainable Forestry Initiative® (SFI®)* program is based on the premise that responsible environmental behavior and sound business decisions can co-exist. Its three-chamber Board of Directors governs all aspects of the SFI program, with equal representation from the environmental, economic and social sectors.

Currently, all Department of Natural Resources (DNR)-managed forested state trust lands in Washington State are certified under the 2010-2014 SFI program Standard. Lands within DNR's South Puget Habitat Conservation Plan Planning Unit, located within parts of King, Pierce, Thurston, Lewis, Kitsap, and Mason counties, are dually certified under the FSC-US Forest Management Standard (v1.0) in addition to the 2010-2014 SFI program Standard; making that area certified under both standards.

Certification under each standard involves an inspection audit of the landowner's forest management activities by an independent third-party accredited team to verify that it meets specified forest management principles. If the forest unit complies with the specific standard, the landowner receives a certificate of conformance ensuring that responsible forestry is being practiced. Both standards encourage integration of perpetual growing and harvesting of trees with strong measures to protect wildlife, plants, soil, water, and air quality. Both standards provide a seal of approval that forests certified under these principles are well-managed. The global marketplace recognizes and endorses multiple forest certification standards. Each standard has individual market niches. By being dually certified, DNR can maximize its customer base and provide choices to the consumer.



DNR's FSC certificate number is: BV-FM / COC-080501

DNR-managed forested state trust lands within the South Puget Habitat Conservation Plan Planning Unit (located within parts of King, Pierce, Thurston, Lewis, Kitsap, and Mason counties) are certified as being in compliance with the Forest Stewardship Council Pacific Coast Regional Standard. This makes DNR's SP Planning Unit dually certified under both the FSC and SFI program Standards.

To learn more about chain-of-custody and demonstrating that your timber is derived from a responsibly managed forest and/or desires of becoming a "program participant" in the FSC Program, visit www.fscus.org.

To learn more about DNR timber sales certified under the FSC Standard, visit www.dnr.wa.gov.

FSC A.C. owns all right, title, and interest in and to the Forest Stewardship Council trademarks.

DNR's SFI certificate number is: BV-SFIS-US09000572

All DNR-managed forested state trust lands across the state have been certified as being in compliance with the 2010-2014 Sustainable Forestry Initiative program Standard.

To learn more about chain-of-custody and demonstrating that your timber is derived from a responsibly managed forest and/or desires of becoming a "program participant" in the SFI program, visit www.sfiprogram.org.

To learn more about DNR timber sales certified under the SFI program Standard, visit www.dnr.wa.gov.

Sustainable Forestry Initiative® and SFI® word marks and logo marks used are registered marks owned by Sustainable Forestry Initiative Inc.

To learn more about certification on DNR-managed forested state trust lands, visit http://www.dnr.wa.gov/BusinessPermits/Topics/TimberSaleAuction/Pages/Im_forest_certification.aspx or contact:

Dfci WiGUYg and Leasing Division, Product Sales Section:

Paul Bialkowski, Assistant Division Manager, 360-902-1733, paul.bialkowski@dnr.wa.gov
Steve Teitzel, Operations, 360-902-1741, steve.teitzel@dnr.wa.gov

Forest Resources Division, HCP and Scientific Consultation Section:

Clay Sprague, Assistant Division Manager, 360-902-1788, clay.sprague@dnr.wa.gov
Allen Estep, Forest Certification Program Lead, 360-902-2898, allen.estep@dnr.wa.gov
Lislie Sayers, Forest Certification Program Implementation Lead, 360-902-2896, lislie.sayers@dnr.wa.gov

Washington State Department of Natural Resources (DNR)

Bidder's/Purchaser's Inspection of Sale Area and Forest Products

Acreage estimates and volume estimates contained within each timber notice of sale and each timber sale contract are made only for administrative and identification purposes. Except as expressly provided by the timber sale contract, the purchaser shall be responsible for paying the entire purchase price, even if the actual acreage or timber volume varies from the estimated quantity or volume shown.

All prospective bidders have the opportunity and are expected to inspect the sale area and the forest products located thereon. Bidders shall not rely on any representations by the State including, but not limited to, acreage estimates, volume estimates, appraisal or pre-bid documentation. The successful bidder/purchaser will further warrant that they have entered the timber sale contract without any reliance upon the DNR's volume estimates, acreage estimates, appraisals, pre-bid documentation, or any other representation by the DNR.

Any timber sale contract arising out of these public auctions will require the successful purchaser to warrant that they are entering the timber sale contract based solely upon their own judgment of the value of the forest products, formed after their own examination and inspection of both the timber sale area and the forest products being sold.

Exclusion and Disclaimer of Warranties

The PARTIES AGREE that the IMPLIED WARRANTIES OF MERCHANTABILITY AND FITNESS FOR A PARTICULAR PURPOSE, and ALL OTHER WARRANTIES EXPRESS OR IMPLIED, ARE EXCLUDED from this transaction, and shall not apply to the goods sold. For example, THE FOLLOWING SPECIFIC MATTERS ARE NOT WARRANTED, and are EXCLUDED from this transaction:

- a. ***The merchantability of the forest products.*** The use of the term "merchantable" in any document is not intended to vary the foregoing.
- b. ***The condition of the forest products.*** All forest products will be conveyed "AS IS."
- c. ***The acreage contained within any sale area.*** Any acreage descriptions appearing in the timber notices of sale, timber sale contract, timber sale map or other documents are estimates only, provided solely for administrative and identification purposes.
- d. ***The volume, quality, or grade of the forest products.*** The descriptions of the forest products to be conveyed are estimates only, made solely for administrative and identification purposes.
- e. ***The correctness of any soil or surface conditions, presale construction appraisals, investigations, and all other pre-bid documents prepared by or for the State.*** These documents have been prepared for the State's appraisal purposes only.
- f. ***That the sale area is free from threatened or endangered species, or their habitat.*** The State is not responsible for any interferences with forestry operations that result from the presence of any

threatened or endangered species, or the presence of their habitat, within the sale area.

g. ***That the forestry operations to be performed under this contract will be free from regulatory actions by governmental agencies.*** The State is not responsible for actions to enforce regulatory laws, such as the Washington Forest Practices Act (Chapter 76.09 RCW), taken by the Department of Natural Resources or any other agency that may affect the operability of these timber sales.

h. Items contained in any other documents prepared for or by the State.

Please also see timber sale contract clause G-060 for further information.

BIDDING PROCEDURES FOR TIMBER AUCTIONS

The general requirements that follow are a part of all Timber Notices of Sale to be auctioned by the Department of Natural Resources (DNR).

General Information

The State reserves the right to waive minor irregularities and the right to reject any or all bids.

A. This book contains the timber notices of sale and maps for each timber sale scheduled to be auctioned. More specific information can be obtained by contacting the appropriate region office at the number listed on the back cover of this book.

B. The timber notice of sale is a summary of sale information. For more specific information, interested parties are encouraged to view the Appraisal Packets on the DNR Internet Site @ www.dnr.wa.gov, this will take you directly to the Product Sales Section. The Appraisal Packets contain **DRAFT** copies of the timber notice of sale, map, contract, road plan, cruise data, precruise and cruise narrative, Forest Practices Application (FPA).

C. The sale preview packets may be obtained at no charge for individual sales by visiting the appropriate region office.

D. Timber sale contracts contain extensive terms and conditions that will be binding upon successful high bidders. Each bidder should carefully review all terms contained in the appropriate **DRAFT** timber sale contract prior to bidding on a sale, and should review the final contract prior to signing. **DRAFT** timber sale contracts are contained in the preview and presales packets and are available upon request at the respective region office.

E. Sales advertised in this book have not been approved by the Board of Natural Resources and are subject to the Board's approval before they will be sold. The Board meets and approves sales approximately six weeks prior to auction. All sales are subject to confirmation by the DNR under RCW 79.15.120.

F. The State does not guarantee the accuracy of any information contained herein pertaining to particular sales. Therefore, all prospective purchasers are expected to make their own independent inspections and appraisals prior to bidding.

G. If any conflict exists between the information in the Timber Notice of Sale, timber sale map,

sale preview packets and that in the timber sale contract, the **signed contract will prevail**.

H. Purchasers must pay the Forest Excise Tax on the bid price, permanent road construction costs, and other considerations. The tax rate is 5% without the EARR credit and 4.2% with the credit. For more information contact the Department of Revenue, Forest Tax Section at 1-800-548-8829.

I. **Within 30 days of sale confirmation, the apparent high bidder will provide to the State the Performance Security** specified on each Notice of Sale. **The successful bidder also agrees to return a signed contract to the State within 30 days of confirmation.** Failure to provide a signed contract to the state within 30 days of confirmation may result in a loss of bidder's rights to the products sold and forfeiture of initial deposit moneys.

J. Each DNR region office has information about sales offered in that region. For further information, contact the respective DNR region office. Region office addresses and telephone numbers appear on the back cover of this booklet.

K. The purchaser assumes the responsibility for any costs associated with extra maintenance or repair levied by a county for any county road used by the purchaser.

Bidding Process

A. All timber will be auctioned using the sealed bid method.

B. Bids submitted on day of auction must be in the bid box at the specified auction location before 10:00 a.m. The respective DNR region office must receive mailed bids by 4:30 p.m., on the last business day before the auction. Bidders assume all risk for the method of delivery.

C. The DNR has the right to reject bid forms that are completed incorrectly. *All bid forms must have an original signature on behalf of the person or entity submitting the bid, and must be on the form provided in this booklet or a photocopy thereof. Revised documents are not permissible.* Bidding instructions are on the back of the Sealed Bid Form. A bid deposit must be included in the sealed bid envelope unless using a Timber Sale Statewide Bid Bond.

D. All bids must include the completed Sealed Bid Form and bid deposit.

E. Bids will be opened in each respective region in the order in which sales appear in the Public Auction Sale of Timber book (alphabetically by county and by agreement number). Sales added after the book is printed will be inserted to retain this order. Sort sales may be auctioned out of this sequence at the State's convenience.

F. If a tie bid occurs, the names of the tie bidders will be placed in a hat and the successful bidder will be determined by a drawing.

G. For sales offered on a stumpage basis, the apparent high bidder on a particular sale will have the option of withdrawing additional sealed bids submitted for any remaining sales to be auctioned. The apparent high bidder must exercise this option within two minutes after the apparent high bidder is announced. **This option is not available for sales offered on a delivered basis.**

Auction Time and Location

Auctions will start at 10:00 a.m. and close at 4:00 p.m. on the date and at the location specified in each Timber Notice of Sale.

Bid Deposits

- A. Required bid deposits are listed on each Timber Notice of Sale.
- B. Bid deposits must be in the form of cash, certified check, cashiers' check, money order or bid bond.
- C. Bid bonds may be either a Timber Sale Statewide Bid Bond or a Timber Sale Per Sale Bid Bond.
- D. All bid deposits shall be submitted by the person or entity submitting the bid and made payable to the Department of Natural Resources. **Third party deposits will not be accepted.**

Timber Sale Per Sale Bid Bonds

- A. The Per Sale Bid Bond shall guarantee payment of the bid deposit **within ten days of auction.**
- B. The balance between the bid bond and the Initial Deposit payment is due by 4:30 p.m., **on the day of auction.**
- C. Additional forms and instructions for a Per Sale Bid Bond are available at any DNR region office.

Timber Sale Statewide Bid Bond

- A. Statewide Bid Bonds shall guarantee payment of the Initial Deposit on any statewide timber sale while the bond is in effect.
- B. The Statewide Bid Bond must be received by the Department of Natural Resources, Product Sales and Leasing Division, PO BOX 47016, Olympia, Washington, 98504-7016, ten days in advance of the auction date. The bond shall be in the amount of \$150,000.00.
- C. Successful bidders using a Statewide Bid Bond must pay the total Initial Deposit payment (10 percent of the total bid price) **by 4:30 p.m., on the day of the auction.**
- D. A Statewide Bid Bond cannot be used to secure the Initial Deposit payment due the day of auction.
- E. Additional forms and instructions for a statewide bid bond are available at any DNR region office.

Payments

The initial deposit for a sale is 10% of the total bid value as submitted by the apparent high bidder (25% if the bidder is a defaulter as defined under WAC 332-140-300) and never less than \$5,000.00 for lump sum sales. For Lump Sum sales appraised at less than \$5,000.00, the entire bid value is due on day of auction.

- a. Apparent high bidders using cash, certified check, cashiers' check or money order as a bid deposit must pay the total Initial Deposit amount by 4:30 p.m. on auction day.
- b. Apparent high bidders using a Timber Sale Per Sale Bid Bond as a bid deposit must pay the difference between the bid deposit and the total initial deposit by 4:30 p.m., on the day of auction. The bid bond amount must be replaced with a certified check, cashiers' check, bank draft, cash, money order, or wire transfer within ten days of the auction.
- c. Apparent high bidders using a Timber Sale Statewide Bid Bond must pay the entire Initial Deposit amount by 4:30 p.m. on the day of auction.

Fees due on the day of sale must be paid by 4:30 p.m.

All payments must be in the form of a certified check, cashiers' check, bank draft, cash, money order or wire transfer.

Eligibility to Bid

In order to bid on State timber sales you must be:

- 18 years of age (or have a co-signer who meets the eligibility requirements)
- Licensed to do business in the State of Washington
- Eligible to bid on Export Restricted timber
- Authorized to submit bids

Authorized Representatives

Company officers or company authorized representatives may bid on State sales, sign State documents or sign checks. A list of authorized representatives and their specific authorities must be submitted in writing to the Department of Natural Resources, Product Sales and Leasing Division, PO BOX 47016, Olympia, Washington, 98504-7016, ten days in advance of the auction. A company owner or officer must sign this submittal.

Summary Report of All Sales for the Month of June 2013

Board Sales

<u>County</u>	<u>Region</u>	<u>Agree #</u>	<u>FSC</u>	<u>Sale Name</u>	<u>Volume</u>	<u>Value</u>
Clallam	Olympic	89563		RED RAINGEAR THIN	4,008	\$513,000.00
Clark	Pacific Cascade	88787		CEDAR ROCK SORTS	5,079	\$3,126,090.00
Clark	Pacific Cascade	89524		SOUTH BELL	6,437	\$1,977,000.00
Cowlitz	Pacific Cascade	89071		PRIME RIB VRH THIN	8,692	\$1,785,000.00
Cowlitz	Pacific Cascade	89318		M.T. POLE	813	\$373,000.00
Grays Harbor	Pacific Cascade	84781		SPIDER	5,385	\$1,301,000.00
Grays Harbor	Pacific Cascade	88543		MACGRUBER	2,961	\$850,000.00
King	South Puget	88182	*	FIR SURE	3,525	\$494,000.00
Pacific	Pacific Cascade	89240		WALKER SORTS	3,828	\$2,282,960.00
Pend Oreille	Northeast	87965		PYRAMID PASS SORTS	8,362	\$3,263,390.00
Pend Oreille	Northeast	89223		MUDDY MADNESS	7,421	\$1,172,000.00
Pend Oreille	Northeast	89534		POWER TOWER SORTS	3,943	\$1,751,020.00
Skagit	Northwest	89554		ACORN	4,122	\$1,244,000.00
Skagit	Northwest	89555		LOST AND FOUND	4,214	\$1,559,000.00
Skamania	Pacific Cascade	89115		WESTERN WILDBOY CK	3,588	\$981,000.00
Snohomish	Northwest	88958		SHUDDER	3,644	\$1,277,000.00
Snohomish	Northwest	89219		SAY AGAIN	4,929	\$1,734,000.00
Snohomish	Northwest	89469		FOOLS GOLD	3,702	\$1,314,000.00
Snohomish	Northwest	89557		CAMP ROAD	2,021	\$782,000.00
Whatcom	Northwest	88455		NATURAL HAT TRICK	2,641	\$665,000.00
Whatcom	Northwest	88967		LOW COAL	1,917	\$458,000.00
Whatcom	Northwest	88453		GUNWALE SORTS	1,858	\$1,184,810.00
Skagit						
Whatcom	Northwest	89074		CLIPPER SHIP	3,679	\$1,154,000.00
Skagit						
Total					96,769	\$31,241,270.00

Region Sales

<u>County</u>	<u>Region</u>	<u>Agree #</u>	<u>FSC</u>	<u>Sale Name</u>	<u>Volume</u>	<u>Value</u>
Jefferson	Olympic	88340		H-1000 AGAIN THIN	1,969	\$248,000.00
Total					1,969	\$248,000.00



Scan with your smartphone or tablet to
go to the June 2013 timber auction page

TIMBER NOTICE OF SALE

SALE NAME: RED RAINGEAR THIN

AGREEMENT NO: 30-089563

AUCTION: June 19, 2013 starting at 10:00 a.m.,
Olympic Region Office, Forks, WA

COUNTY: Clallam

SALE LOCATION: Sale located approximately 20 miles southeast of Forks, WA

**PRODUCTS SOLD
AND SALE AREA:**

All timber as described in Schedule D, bounded by timber sale boundary tags and double blue paint slashes in Unit 1; all timber as described in Schedule D, bounded by timber sale boundary tags, double blue paint slashes, and the H-1040 Road in Unit 2; all timber as described in Schedule D, bounded by timber sale boundary tags, double blue paint slashes, clearcut boundary tags, the H-1044 Road, the H-1044.4 Road and the H-1043 Road in Unit 3; all timber, except trees marked with blue paint, bounded by timber sale boundary tags, clearcut boundary tags, the H-1044 Road and the H-1044.4 Road; in no instance shall downed red cedar be removed and all timber that has been on the ground for five years or more shall be left undisturbed and not yarded (five years is defined by more than 1.5 inches of sap rot), on part(s) of Sections 2, 3, 4, 5, 9 and 10 all in Township 26 North, Range 11 West, Sections 34 all in Township 27 North, Range 11 West, W.M., containing 485 acres, more or less.

CERTIFICATION: This sale is certified under the Sustainable Forestry Initiative® program Standard (cert no: BV-SFIS-US09000572)

ESTIMATED SALE VOLUMES AND QUALITY:

Species	Avg DBH	Ring Count	Total MBF	Total Tons	Price \$/Ton	MBF by Grade								UT
						1P	2P	3P	SM	1S	2S	3S	4S	
Hemlock	8.9	4	1,817	13,062	\$16.18						9	278	1,529	
Douglas fir	10	4	1,558	10,885	\$16.18						57	429	1,072	
Red alder	9.9		303	1,960	\$23.00							58	245	
Spruce	10.4	4	229	1,529	\$16.18						14	60	155	
Red cedar	8		91	515	\$108.00							4	87	
Silver fir	19.8		10	66	\$16.18						6	3	1	
Sale Total			4,008	28,017										

MINIMUM BID: \$16.18/ton (est. value \$513,000.00)

BID METHOD: Sealed Bids

**PERFORMANCE
SECURITY:**

\$100,000.00

SALE TYPE: Tonnage Scale

EXPIRATION DATE: October 31, 2015

ALLOCATION: Export Restricted

BIDDABLE SPECIES: Spruce, Silver fir, Hemlock, Douglas fir

BID DEPOSIT: \$51,300.00 or Bid Bond. Said deposit shall constitute an opening bid at the appraised price.

HARVEST METHOD: 100% ground methods - cut-to-length processor, forwarder, shovel, D-5 equivalent or less tracked machinery. No rubber tired skidders unless authorized by Contract Administrator. 30' Equipment Limitation Zones on all typed water. Marbled murrelet timing restrictions will apply to Units 2 (southeast of the line indicated on the timber sale map) and in Unit 3 (south of the H-1043 Road as indicated by the line on the timber sale map) - no operations will be allowed in these areas one hour before to two hours after official

TIMBER NOTICE OF SALE

sunrise and from one hour before to one hour after official sunset from April 1 to August 31. Falling and Yarding will not be permitted from October 1 to June 30 unless authorized in writing by the Contract Administrator in Unit 1. For the portion of Unit 3 beyond road station 6+57 on the H-1043.6 Road, all operations will only be allowed from June 15 through October 15 due to a temporary fish culvert.

ROADS:

66.48 stations of optional reconstruction. 214.44 stations of required pre-haul maintenance. 150.07 stations of optional pre-haul maintenance. 55.98 stations of deactivation. Timber haul, rock haul, pre-haul maintenance, reconstruction and Road construction will not be permitted from October 1 to June 30 unless authorized in writing by the Contract Administrator. The hauling of forest products will not be permitted from October 1 to June 30 unless authorized in writing by the Contract Administrator in Unit 1; hauling will not be permitted from Unit 3 beyond road station 6+57 of the H-1043.6 Road from October 15 to June 15

ACREAGE DETERMINATION

CRUISE METHOD: Sale acreage was 100% GPS'd. Sale units were cruised using a variable plot sample.

FEES:

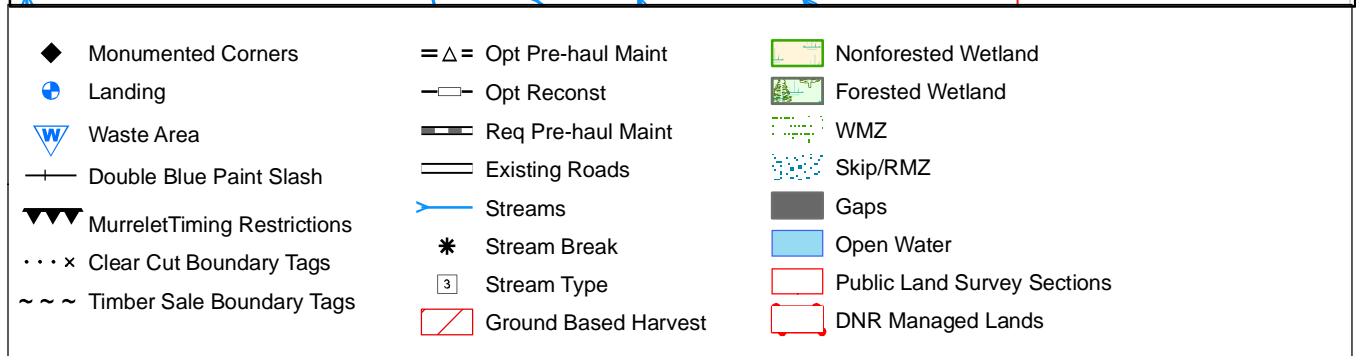
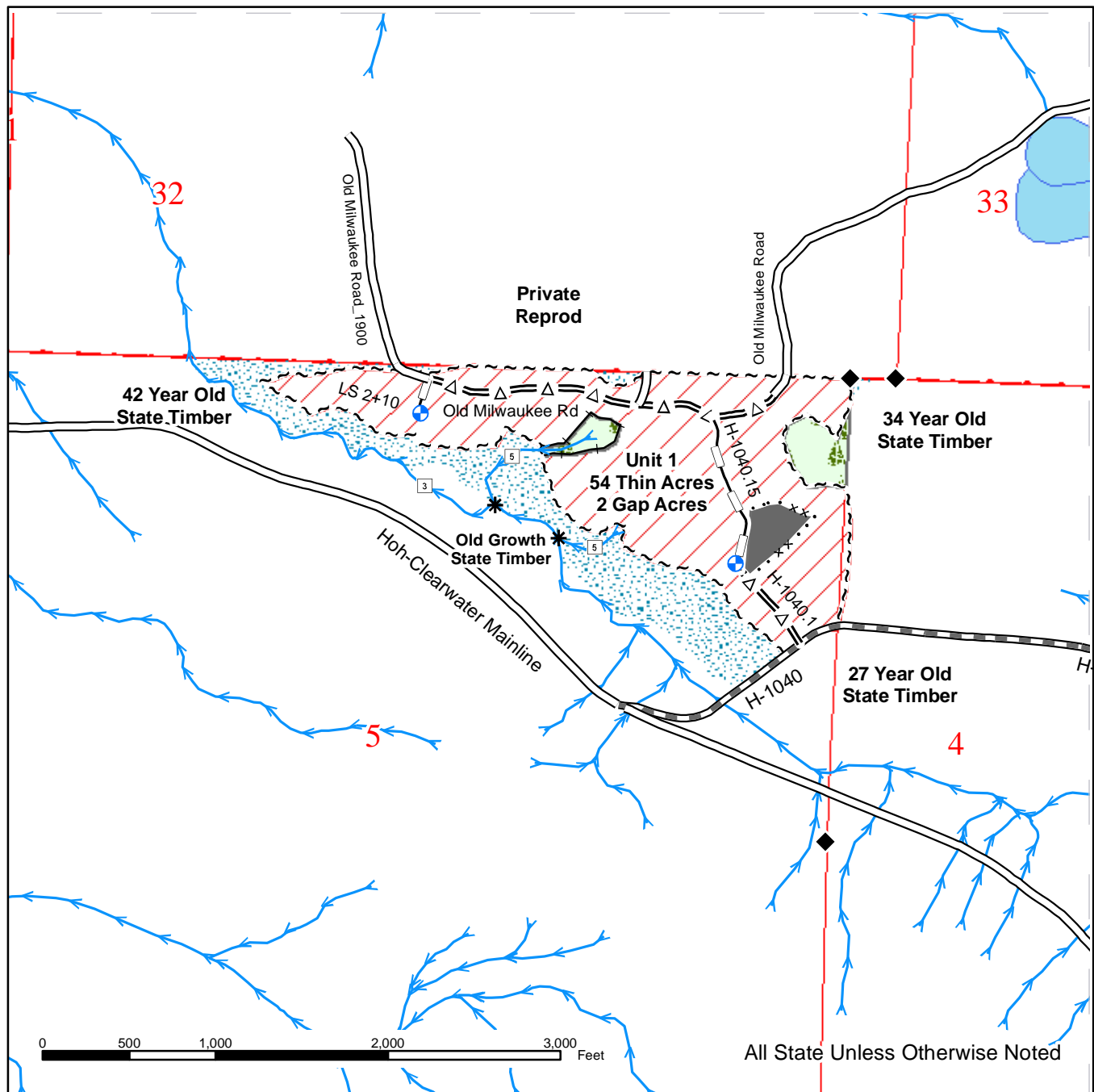
\$53,106.00 is due on day of sale. \$1.29 per ton is due upon removal. These are in addition to the bid price.

SPECIAL REMARKS: None.

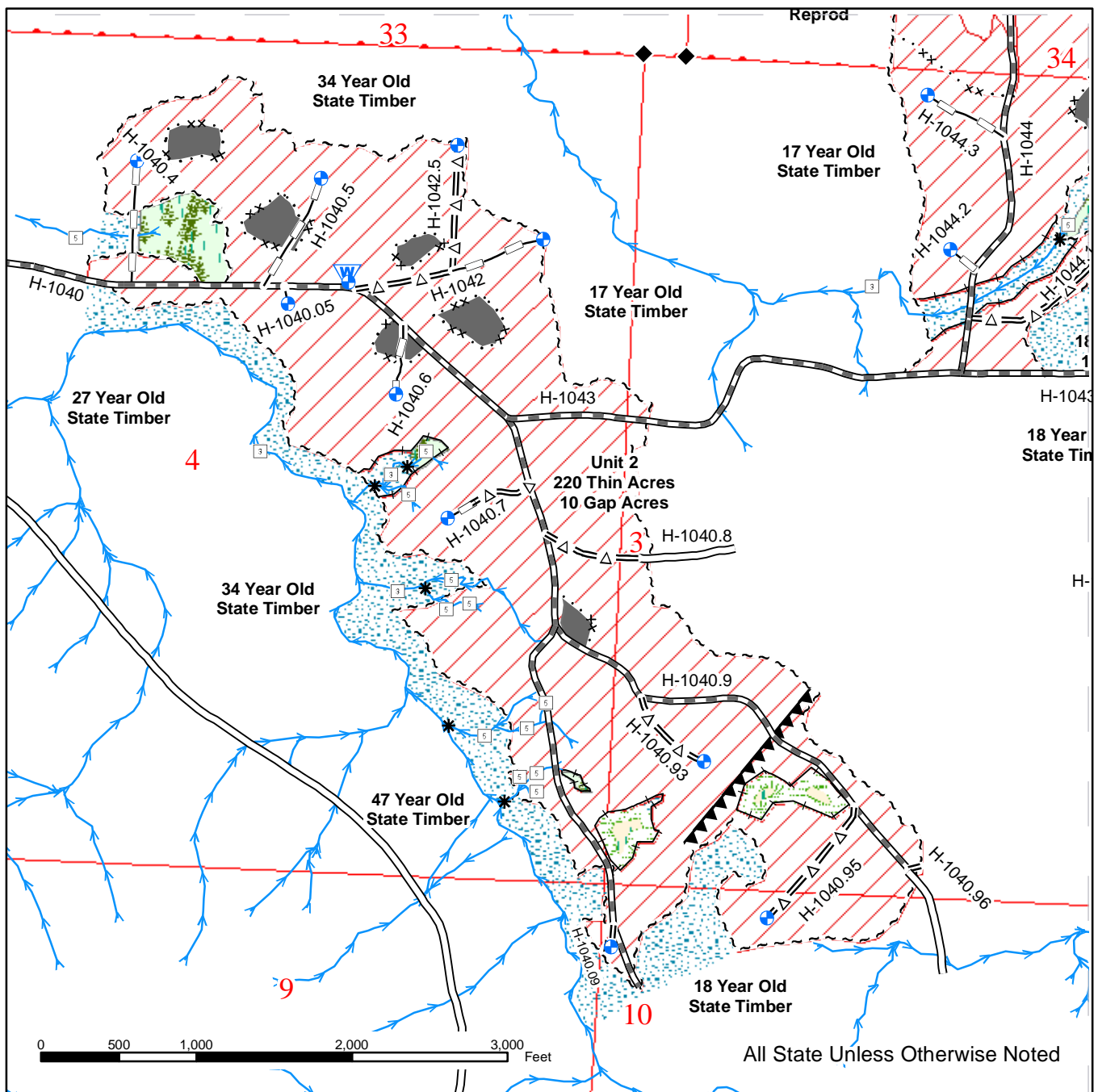
TIMBER SALE MAP
























SALE NAME: RED RAINGEAR THIN
AGREEMENT#: 30-089563
TOWNSHIP(S): T27R11W, T26R11W
TRUST(S): Common School and Indemnity(3)

REGION: Olympic Region
COUNTY(S): JEFFERSON
ELEVATION RGE: 465-797



REGION: Olympic Region
COUNTY(S): JEFFERSON
ELEVATION RGE: 465-797

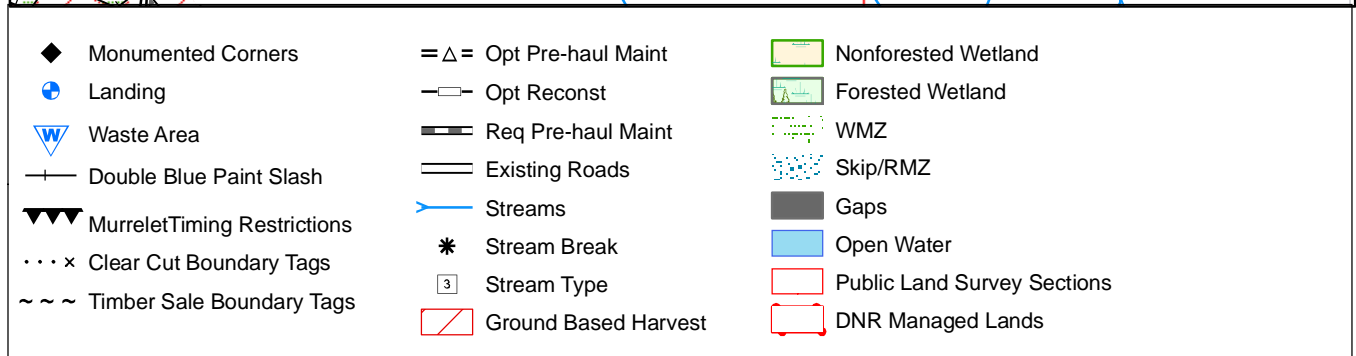
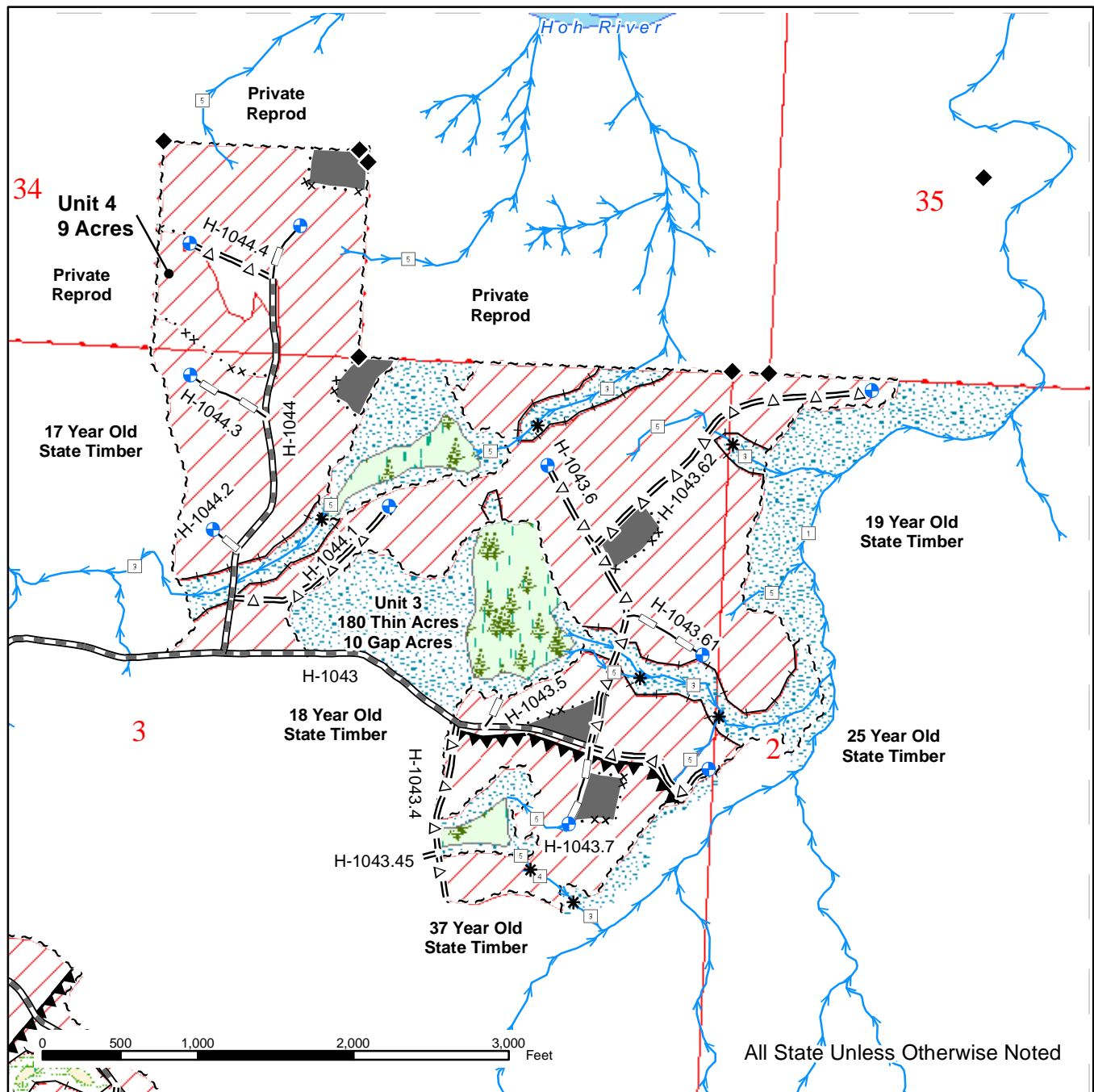


- | | | | | | |
|---|------------------------------|---|----------------------|---|-----------------------------|
|  | Monumented Corners |  | Opt Pre-haul Maint |  | Nonforested Wetland |
|  | Landing |  | Opt Reconst |  | Forested Wetland |
|  | Waste Area |  | Req Pre-haul Maint |  | WMZ |
|  | Double Blue Paint Slash |  | Existing Roads |  | Skip/RMZ |
|  | Murrelet Timing Restrictions |  | Streams |  | Gaps |
|  | Clear Cut Boundary Tags |  | Stream Break |  | Open Water |
|  | Timber Sale Boundary Tags |  | Stream Type |  | Public Land Survey Sections |
| | |  | Ground Based Harvest |  | DNR Managed Lands |

TIMBER SALE MAP

SALE NAME: RED RAINGEAR THIN
AGREEMENT#: 30-089563
TOWNSHIP(S): T27R11W, T26R11W
TRUST(S): Common School and Indemnity(3)

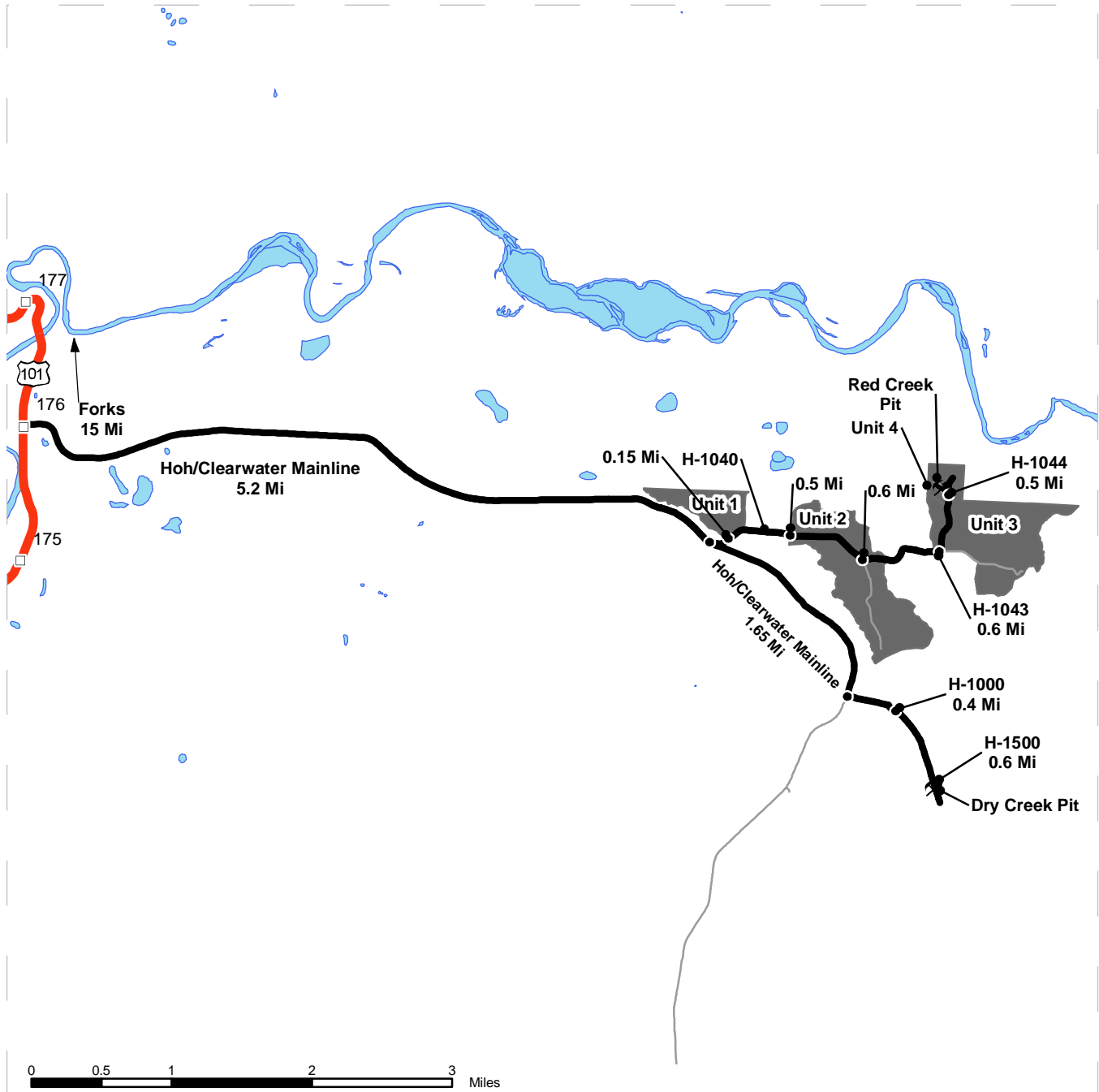
REGION: Olympic Region
COUNTY(S): JEFFERSON
ELEVATION RGE: 465-797



DRIVING MAP

SALE NAME: Red Raingear Thin
AGREEMENT#: 30-089563
TOWNSHIP(S): T27N, T26N
TRUST(S): 03/Common School

REGION: Olympic
COUNTY(S): Jefferson
ELEVATION RGE: 520-800'



- Timber Sale Unit
- Highways
- Haul Route
- Other Roads
- Milepost Markers
- Pit
- Gate
- 101 Highway 101
- Distance Indicator

DRIVING DIRECTIONS:

From Forks, WA. drive south on Hwy 101 15 mi and turn left onto the Hoh/Clearwater Mainline. Continue 5.2 mi on the Hoh/Clearwater Mainline and turn left onto the H-1040. Continue 0.15 mi on the H-1040 to reach Unit 1, another 0.5 mi to reach Unit 2, continue 0.6 mi on the H-1040 and turn left onto the H-1043. Continue 0.6 mi to reach Unit 3 and turn left onto the H-1044. Continue 0.5 mi to reach Unit 4 and Red Creek Pit.

Dry Creek Pit: From the H-1040 junction continue on the Hoh/Clearwater mainline 1.65 mi and turn left onto the H-1000, Continue 0.4 mi and turn right onto the H-1500, continue another 0.6 mi to reach Dry Creek Pit



TIMBER NOTICE OF SALE

SALE NAME: Cedar Rock Sorts

AGREEMENT NOS: 30-088788 - 30-088796

AUCTION: June 20, 2013, starting at 10:00 a.m.,
Pacific Cascade Region Office, Castle Rock, WA.

COUNTY: Clark

SALE LOCATION: Sale located approximately 22 miles East of Battle Ground.

**PRODUCTS SOLD
AND SALE AREA:**

All delivered timber, except leave trees tagged out with yellow Leave Tree Area boundary tags and blue painted leave trees, bounded by the following: Timber Sale Boundary tags, reprod, the L-1300, L-1300B in Unit 1; L-1310 and Timber Sale Boundary tags in Unit 2; L-1300 and Timber Sale Boundary tags in Unit 3; Timber Sale Boundary tags, L-1300, L-1300A and Special Management Area tags in Unit 4; L-1000, Timber Sale Boundary tags and Special Management Area tags in Unit 5; Timber Sale Boundary tags, reprod, L-1000, and Special Management Area tags in Unit 6; Timber Sale Boundary tags and Special Management Area tags in Unit 7, Unit 8 and Unit 9; Timber Sale Boundary tags and Special Management Area tags in Unit 10, Unit 11 and Unit 12; Timber Sale Boundary tags and Right Of Way tags in Unit 13, meeting the specifications described below; on parts of Sections 5, 8, 9, 16, 17, 20 and 21, Township 3 North, Range 4 East, W.M., containing 130 acres, more or less.

MINIMUM BID AND ESTIMATED LOG SORT VOLUMES:

Agreement #	Sort #	Species and Sort Specifications	Average Log Length	Estimated Volume			Minimum Bid Delivered Prices		Total Appraised Value	Bid Deposit
				mbf	Tons per mbf	Tons	\$/mbf	\$/Ton		
30-088788	1	DF Sawlogs 5"-7" dib	N/A	331	8.0	2,648		\$65.00	\$172,120.00	\$17,212.00
30-088789	2	DF Sawlogs 8"-11" dib	28'	825	6.0	4,950	\$600.00		\$495,000.00	\$49,500.00
30-088790	3	DF Sawlogs 12"-19" dib	28'	2,309	5.2	12,007	\$625.00		\$1,443,130.00	\$144,313.00
30-088791	4	DF Sawlogs 20"+ dib	28'	559	4.7	2,627	\$600.00		\$335,400.00	\$33,540.00
30-088792	5	DF HQ 12"-19" dib	28'	678	5.0	3,390	\$650.00		\$440,700.00	\$44,070.00
30-088793	6	DF HQ 20"+ dib	28'	200	4.5	900	\$675.00		\$135,000.00	\$13,500.00
30-088794	7	RA Sawlogs 5"+ dib	N/A	31	8.0	248		\$60.00	\$14,880.00	\$1,488.00
30-088795	8	All Pulp 2"+ dib	N/A	51	9.0	459		\$25.00	\$11,480.00	\$1,148.00
30-088796	9	DF Poles 45'+	N/A	95	5.7	542	\$825.00		\$78,380.00	\$7,838.00
				5,079		27,771			\$3,126,090.00	\$312,609.00

CERTIFICATION: This sale is certified under the Sustainable Forestry Initiative Standard (cert no: BV-SFIS-US09000572)

BID METHOD: Sealed Bids

UNIT OF MEASURE: MBF scale/Tonnage scale

EXPIRATION DATE: November 30, 2013

ALLOCATION: Export Restricted

PAYMENT

SECURITY: To be determined by the State as described in Clause P-041 of the Purchaser's Contract.

TIMBER NOTICE OF SALE

BIDDING

PROCEDURES:

A separate sealed bid and envelope must be submitted for each log sort. Prospective Purchasers may bid on any or all log sorts. On the day of sale the Purchaser must bring their bid deposit up to 10% of their total bid price. Complete bidding procedures and auction information may be obtained from the Pacific Cascade Region Office in Castle Rock, WA. Phone number (360) 577-2025.

TIMBER EXCISE

TAX:

Purchaser must pay the forest excise taxes associated with the log sorts delivered to them. The tax rate for this sale is 4.2%. Taxable Stumpage = Total Delivered Value – (Harvest Cost + Estimated Haul Cost + ARRF). For more information contact the Department of Revenue, Forest Tax Section at 1-800-548-8829.

Use the following rates for estimating taxable stumpage: Harvest Cost = \$95 per Mbf for sorts 2-6, \$125 per Mbf for Sorts 9, \$10.00 per ton for Sorts 1 and \$8.00 per ton for Sort 7-8).

Hauling Services Payment Rate per Ton

= (Base Rate + Mileage Rate) x (Contractor's hauling bid factor)

Base Rate = \$2.35 per ton

Mileage Rate = (($\$0.16 \times C$ miles) + ($\$0.11 \times A$ miles)) x Fuel Index Factor

ARRF = \$22.25 per mbf.

CONFIRMATION:

Each sort is subject to confirmation following auction. Sorts will not be confirmed until at least 10 days after auction. Final contract award is contingent upon the State's haul cost analysis. Actual haul route may vary and is subject to change at the State's discretion.

SPECIAL REMARKS:

The successful Purchaser(s) will be required to purchase logs from the sale area upon delivery to their location specified in the bid submitted. Logs will be delivered to the Purchaser's delivery location by the State's contract harvester. Purchaser is responsible for weighing and scaling costs. All tonnage loads will be weighed and all mbf loads will be scaled at State approved locations. The State reserves the right to determine where logs are authorized to be scaled and weighed.

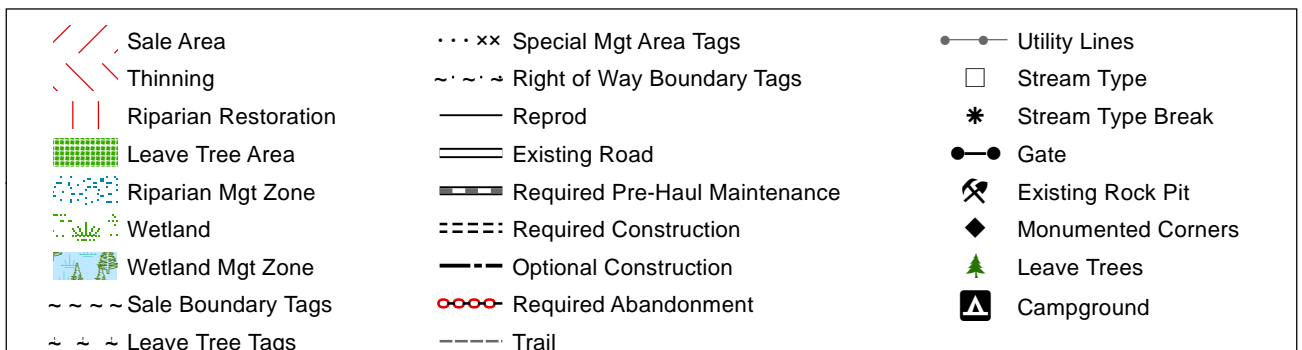
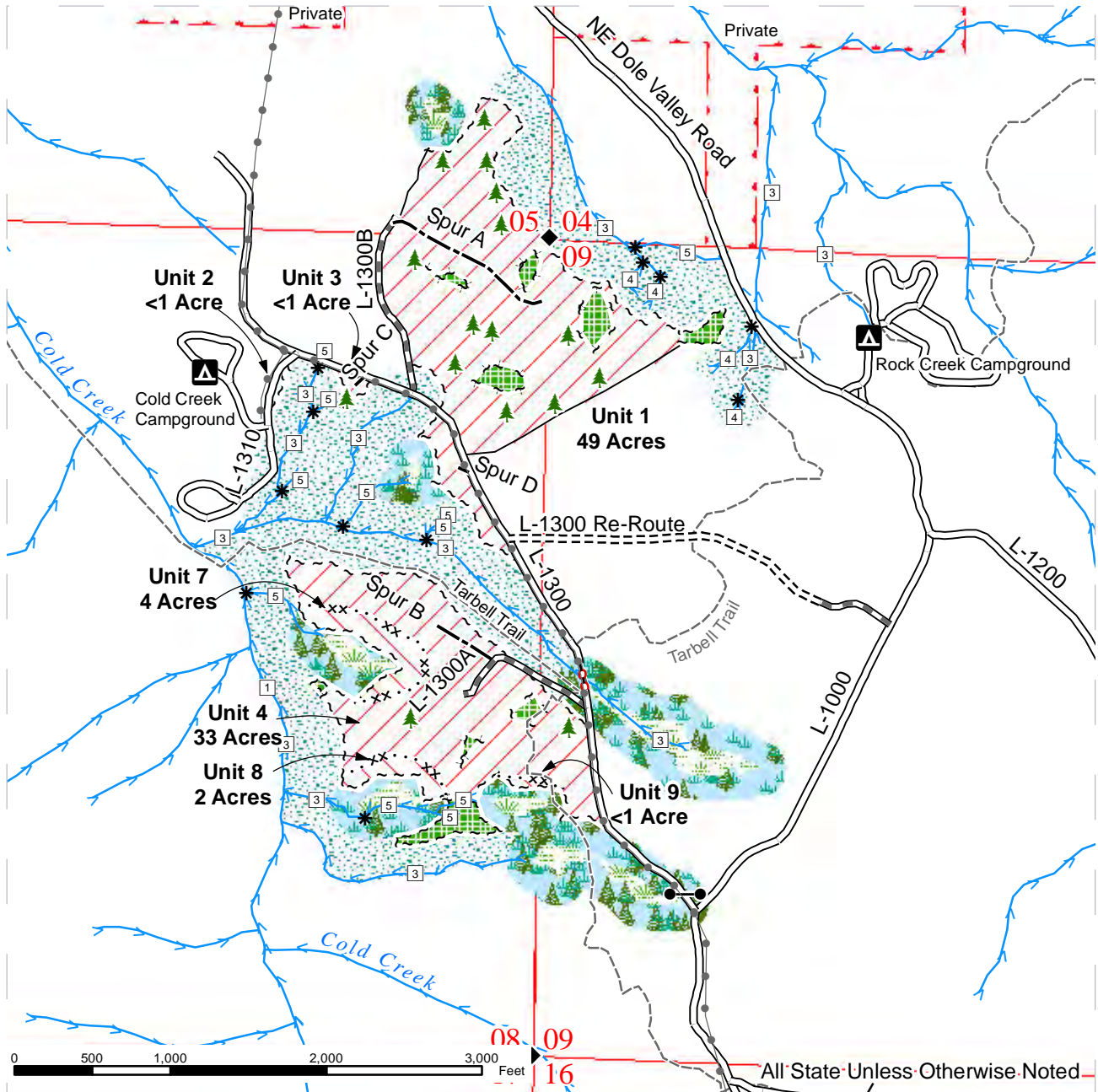
For more information regarding this log sort sale visit our web site:

<http://www.dnr.wa.gov/BusinessPermits/Topics/AppraisalPackets/Pages/Home.aspx>. If you have questions call Keith Jones at the Pacific Cascade Region office at (360) 577-2025 or Steve Teitzel at the Product Sales and Leasing Division Office in Olympia at (360) 902-1741.

TIMBER SALE MAP

SALE NAME: CEDAR ROCK SORTS
AGREEMENT#: 30-088787
TOWNSHIP(S): T03R04E
TRUST(S): State Forest Transfer(1), Common School and Indemnity(3), Capitol Grant(7), Scientific School(10)

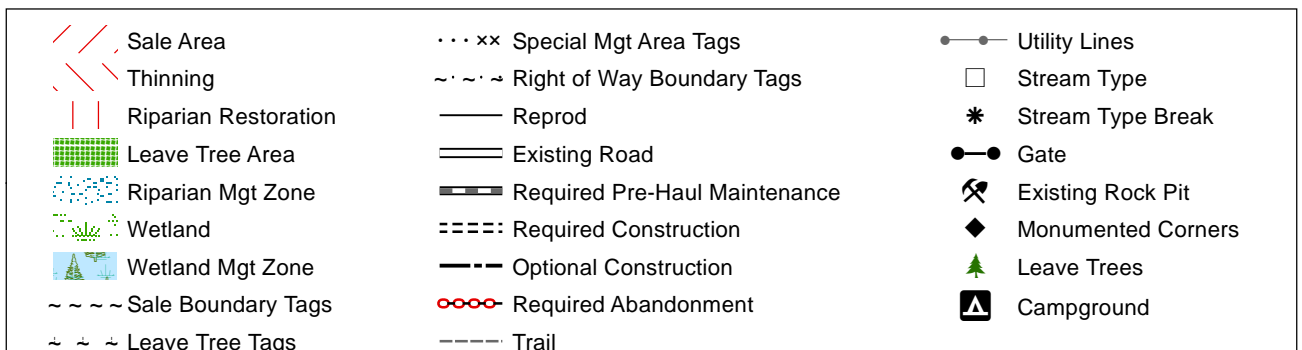
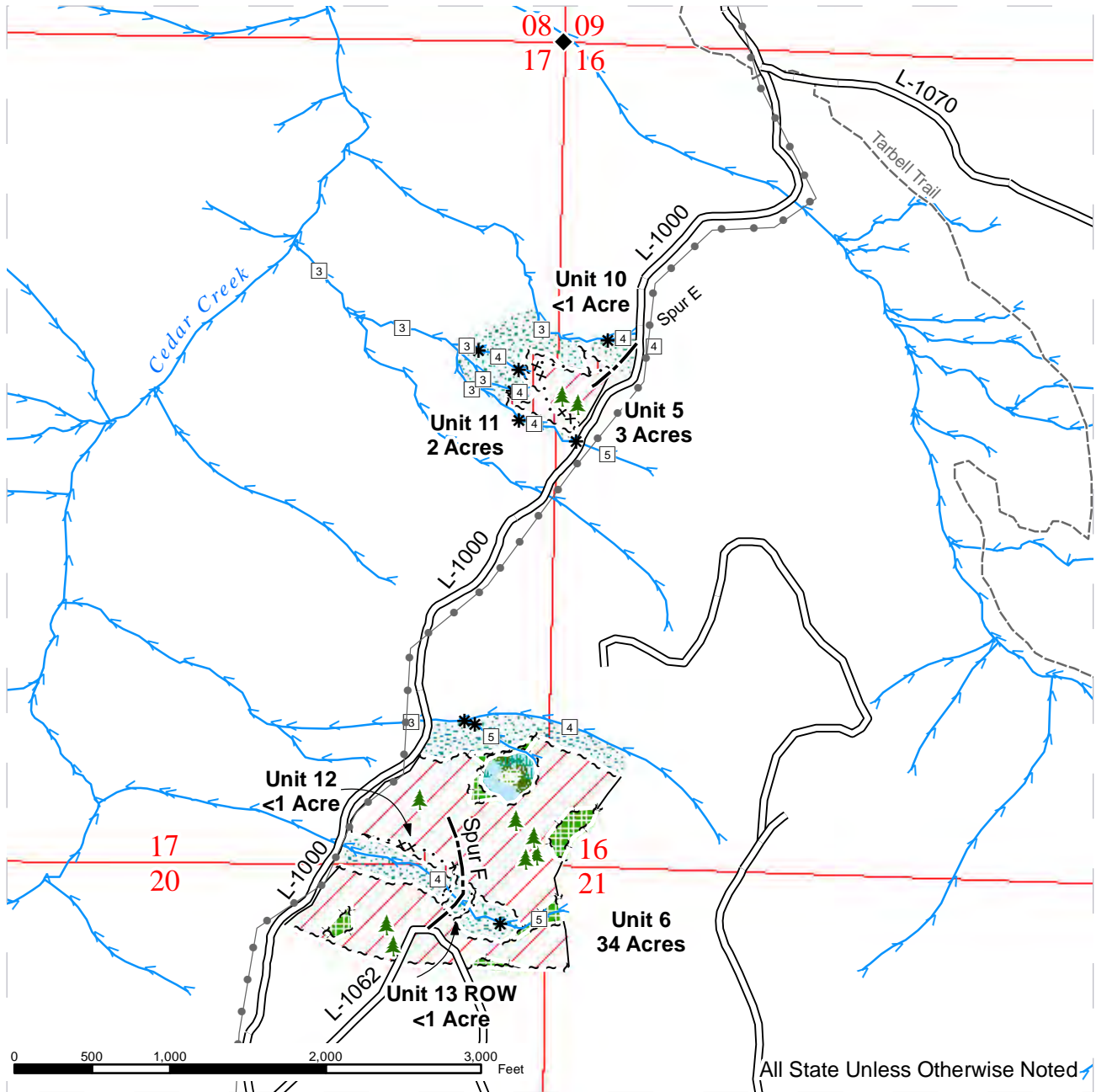
REGION: Pacific Cascade Region
COUNTY(S): CLARK
ELEVATION RGE: 1013-1717



TIMBER SALE MAP

SALE NAME: CEDAR ROCK SORTS
AGREEMENT#: 30-088787
TOWNSHIP(S): T03R04E
TRUST(S): State Forest Transfer(1), Common School and Indemnity(3), Capitol Grant(7), Scientific School(10)

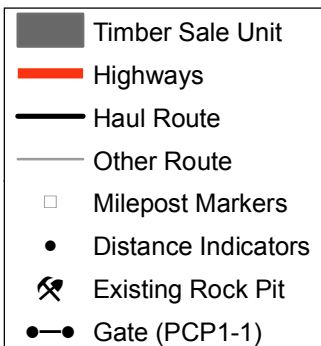
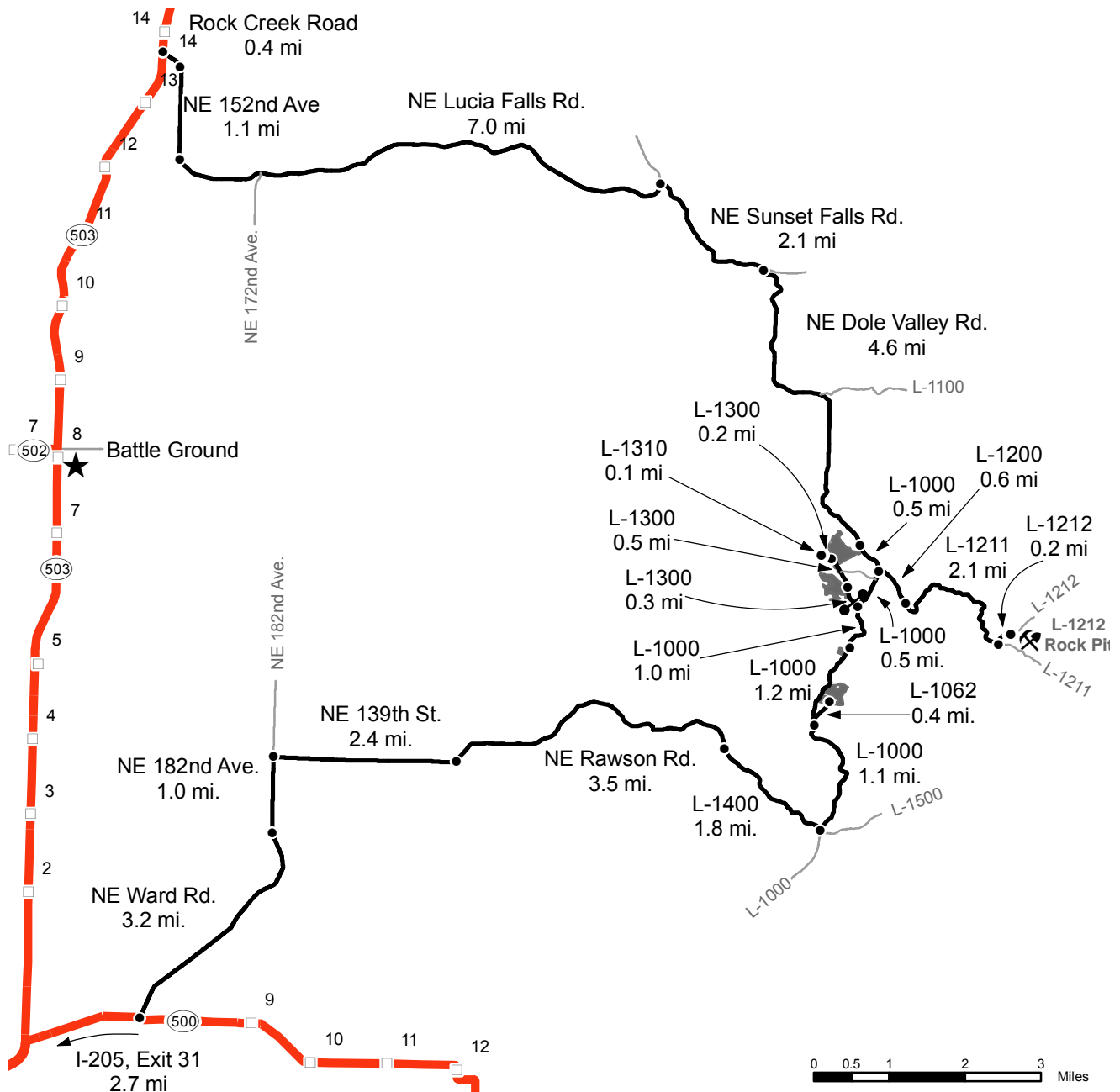
REGION: Pacific Cascade Region
COUNTY(S): CLARK
ELEVATION RGE: 1013-1717



DRIVING MAP

SALE NAME: CEDAR ROCK SORTS
AGREEMENT#: 30-088787
TOWNSHIP(S): T03R04E
TRUST(S): State Forest Transfer(1), Common School and Indemnity(3), Capitol Grant(7), Scientific School(10)

REGION: Pacific Cascade Region
COUNTY(S): CLARK
ELEVATION RGE: 1013-1717



DRIVING DIRECTIONS:

From SR 503 milepost 13 turn east on NE Rock Creek Road and follow 0.4 miles.
 Rock Creek Road becomes NE 152nd Avenue. Continue for 1.1 miles.
 NE 152nd Avenue becomes NE Lucia Falls Road. Continue for 7.0 miles.
 Turn right on NE Sunset Falls Road and follow for 2.1 miles.
 Turn right onto NE Dole Valley Road and follow for 4.6 miles.
 NE Dole Valley Road becomes the L-1000. Stay on the L-1000 for 1.0 miles.
 Units 1 - 4 and 7 - 9: Turn right on the L-1300 (gate) for 0.3 miles and Units 4, 7, 8 and 9 on left.
 Continue another 0.5 miles to Unit 1 (on right). Continue another 0.1 miles to Unit 3 (on left).
 Continue 0.1 miles to the L-1310 junction, turn left on the L-1310 road for 0.1 miles and Unit 2.
 Units 5, 10 and 11: From the L-1000/L-1300 junction proceed south on the L-1000 1.0 mile to Spur E.
 Units 6, 12 - 14 and ROW: Continue south on the L-1000 1.2 miles.
 Turn left on the L-1062 for 0.4 miles to Spur F.

TIMBER NOTICE OF SALE

SALE NAME: *SOUTH BELL*

AGREEMENT NO: 30-089524

AUCTION: June 20, 2013 starting at 10:00 a.m., **COUNTY:** Clark
Pacific Cascade Region Office, Castle Rock, WA

SALE LOCATION: Sale located approximately 10 miles northeast of Battle Ground, Washington.

**PRODUCTS SOLD
AND SALE AREA:**

All timber, except leave trees bounded by yellow leave tree area tags, leave trees marked with blue paint, all western redcedar, all western white pine, snags, down timber greater than 36 inches in diameter, and down timber existing 3 years prior to the day of sale, bounded by the following: timber sale boundary tags, the BG-2000 and BG-2040 roads, and property lines in Unit 1; timber sale boundary tags, the BG-2020 and 2030 roads, and property lines in Unit 2; timber sale boundary tags, reprod, and the BG-2020 road in Unit 3. All timber bounded by orange right-of-way boundary tags in Units 4, 5 & 6 on part(s) of Sections 23, 24, 25 and 26 all in Township 4 North, Range 3 East, W.M., containing 257 acres, more or less.

CERTIFICATION: This sale is certified under the Sustainable Forestry Initiative® program Standard (cert no: BV-SFIS-US09000572)

ESTIMATED SALE VOLUMES AND QUALITY:

Species	Avg DBH	Ring Count	Total MBF	MBF by Grade							
				1P	2P	3P	SM	1S	2S	3S	4S
Douglas fir	17.6	7	6,304						3,460	2,191	653
Red alder	10.2		133								133
Sale Total			6,437								

MINIMUM BID: \$1,977,000.00

BID METHOD: Sealed Bids

**PERFORMANCE
SECURITY:**

\$100,000.00

SALE TYPE: Lump Sum

EXPIRATION DATE: October 31, 2015

ALLOCATION: Export Restricted

BID DEPOSIT: \$197,700.00 or Bid Bond. Said deposit shall constitute an opening bid at the appraised price.

HARVEST METHOD: Cable, Shovel, Forwarder and Track skidder. Harvesting activities are estimated to be 30% cable and 70% ground based. Ground based harvesting equipment shall be restricted to slopes of 40% and less, and only allowed during dry soil conditions. Within Unit 1, harvest operations south of the BG-2040 and BG-2040B roads shall be restricted from 7PM to 7AM seven days a week. Portions of the BG-2000 and BG-2030 roads are in close proximity to buried utilities. Purchaser is responsible for all notifications and liabilities associated with the utilities and their right-of-ways. No western redcedar or western white pine shall be cut or harvested. See clause H-140 and H-141 for additional harvest requirements. A detailed felling and yarding plan shall be required prior to any harvest activities and approved in writing by the Contract Administrator.

ROADS: 72.27 stations of required construction. 10.95 stations of required reconstruction. 17.14 stations of optional construction. 43.20 stations of required pre-haul maintenance. 15.12 stations of required light road abandonment. Rock used in accordance with this contract may be obtained at no cost to the Purchaser from the BG-2020 Pit located in Section 26,



TIMBER NOTICE OF SALE

Township 04 North, Range 03 East, W.M. Rock may be obtained from any commercial source approved by the Contract Administrator, at the Purchaser's expense. Purchaser shall stockpile 1000 cubic yards of 2 1/2 INCH MINUS CRUSHED at the intersection of the BG-2000 and BG-2020 roads or as directed by the Contract Administrator. Road construction will not be permitted from October 1 to April 30 unless authorized in writing by the Contract Administrator. This construction restriction applies to all road construction, reconstruction, pre-haul maintenance, and abandonment activities. Required construction of the BG-2020C road shall be completed by October 31, 2013. Abandonment of the BG-2010 (Sta. 48+50 to 57+80) road shall be completed by September 30, 2014.

ACREAGE DETERMINATION

CRUISE METHOD: The sale acres were determined by GPS. The sale area was cruised using a variable plot cruise method.

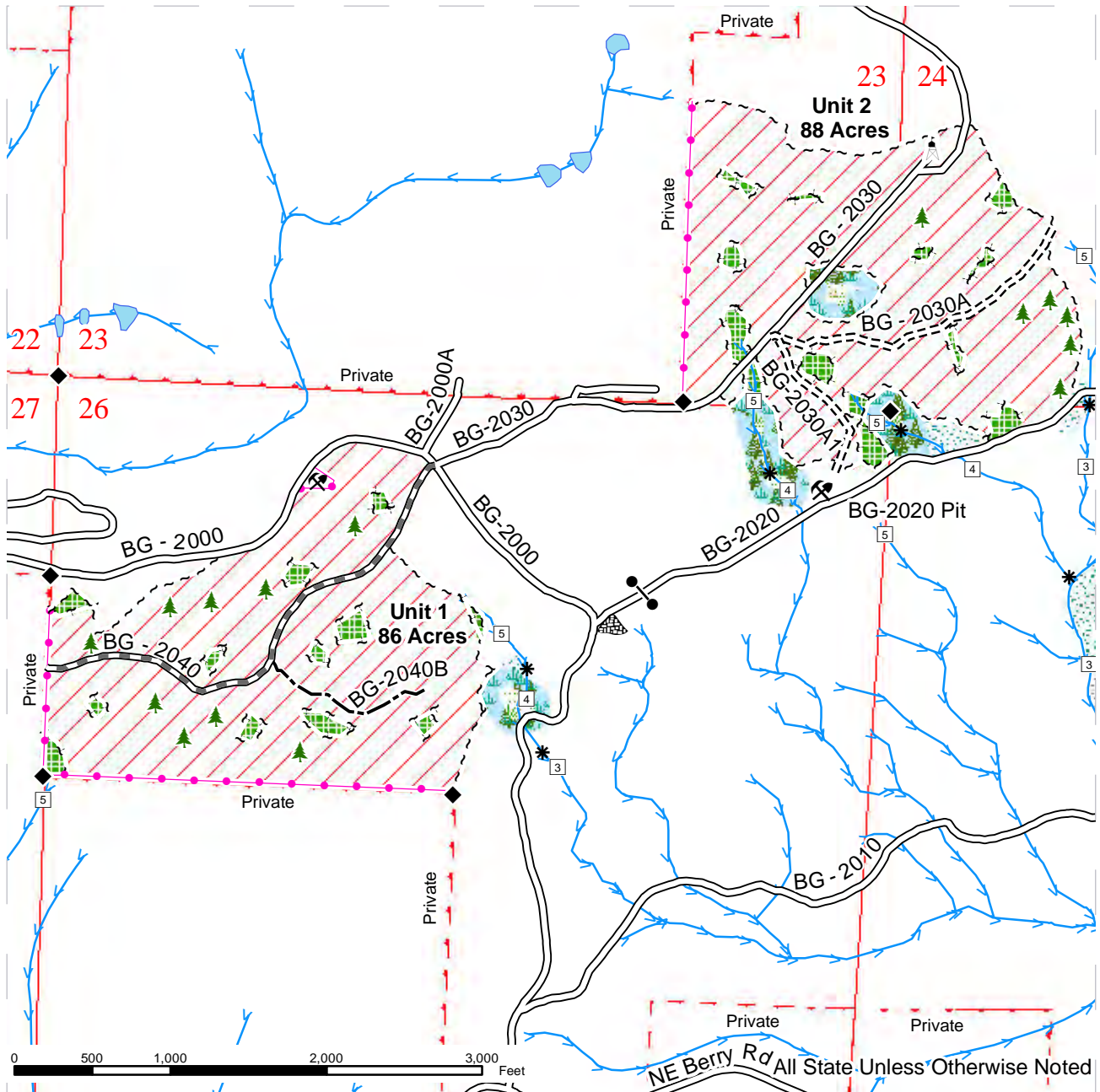
FEES: \$85,300.00 is due on day of sale. \$9.00 per MBF is due upon removal. These are in addition to the bid price.

SPECIAL REMARKS: See driving map for gate locations. Gate keys can be obtained from the Pacific Cascade Region office. Gates shall be kept closed and locked except during periods of haul.

TIMBER SALE MAP

SALE NAME: SOUTH BELL
AGREEMENT#: 30-089524
TOWNSHIP(S): T04R03E
TRUST(S): State Forest Transfer(1), Common School and Indemnity(3)

REGION: Pacific Cascade Region
COUNTY(S): CLARK
ELEVATION RGE: 1200-2225

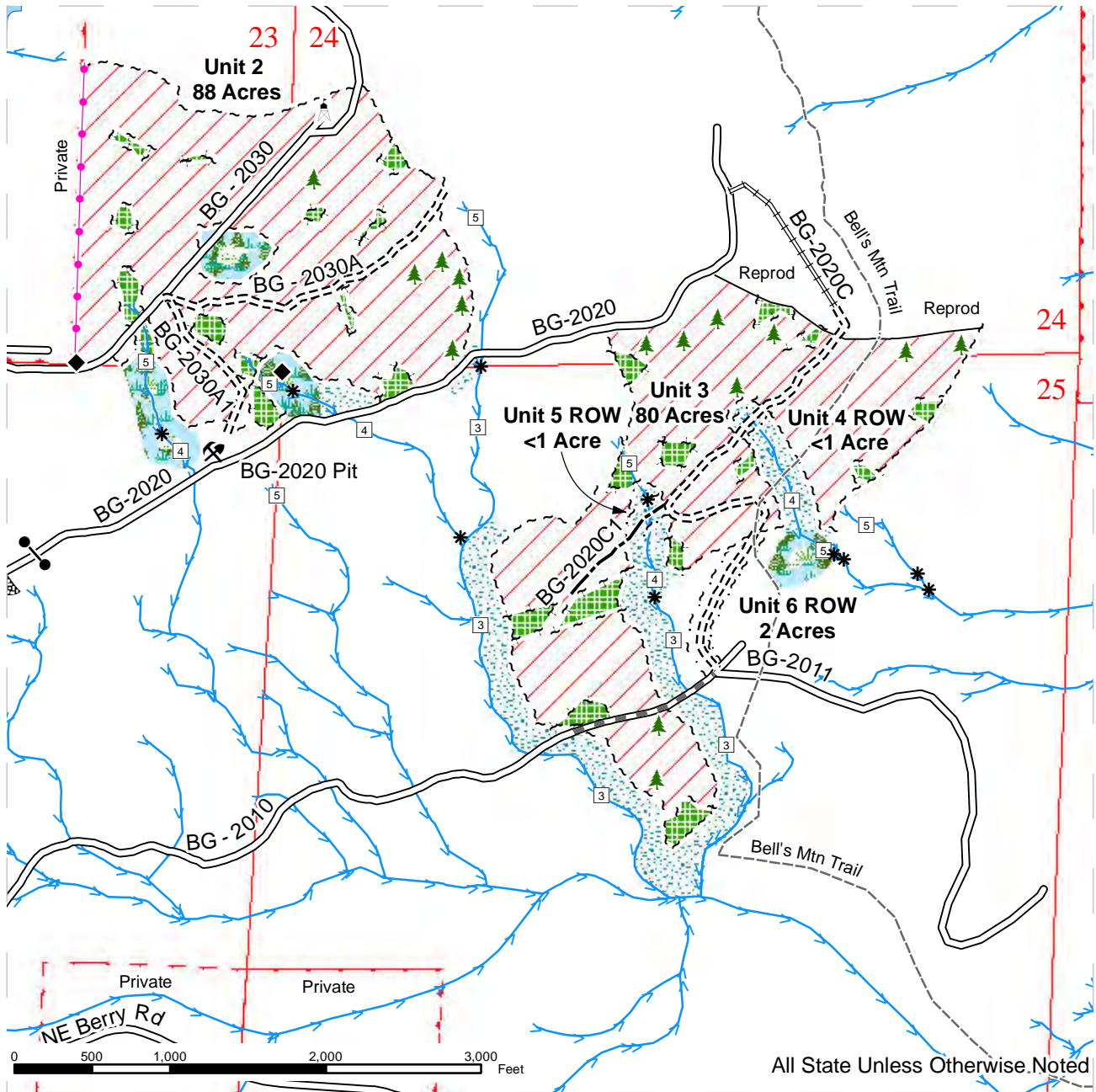


Sale Area	Pink Flagging	Stream Type
Leave Tree Area	Existing Road	Stream Type Break
Riparian Mgt Zone	Required Pre-Haul Maintenance	Stockpile
Forested Wetland	Required Construction	Gate (PCP 1-1)
Wetland Mgt Zone	Required Reconstruction	Existing Rock Pit
Sale Boundary Tags	Optional Construction	Monumented Corners
Right-of-Way Tags	Streams	Cellular Communication Tower
Leave Tree Tags		Leave Trees

TIMBER SALE MAP

SALE NAME: SOUTH BELL
AGREEMENT#: 30-089524
TOWNSHIP(S): T04R03E
TRUST(S): State Forest Transfer(1), Common School and Indemnity(3)

REGION: Pacific Cascade Region
COUNTY(S): CLARK
ELEVATION RGE: 1200-2225

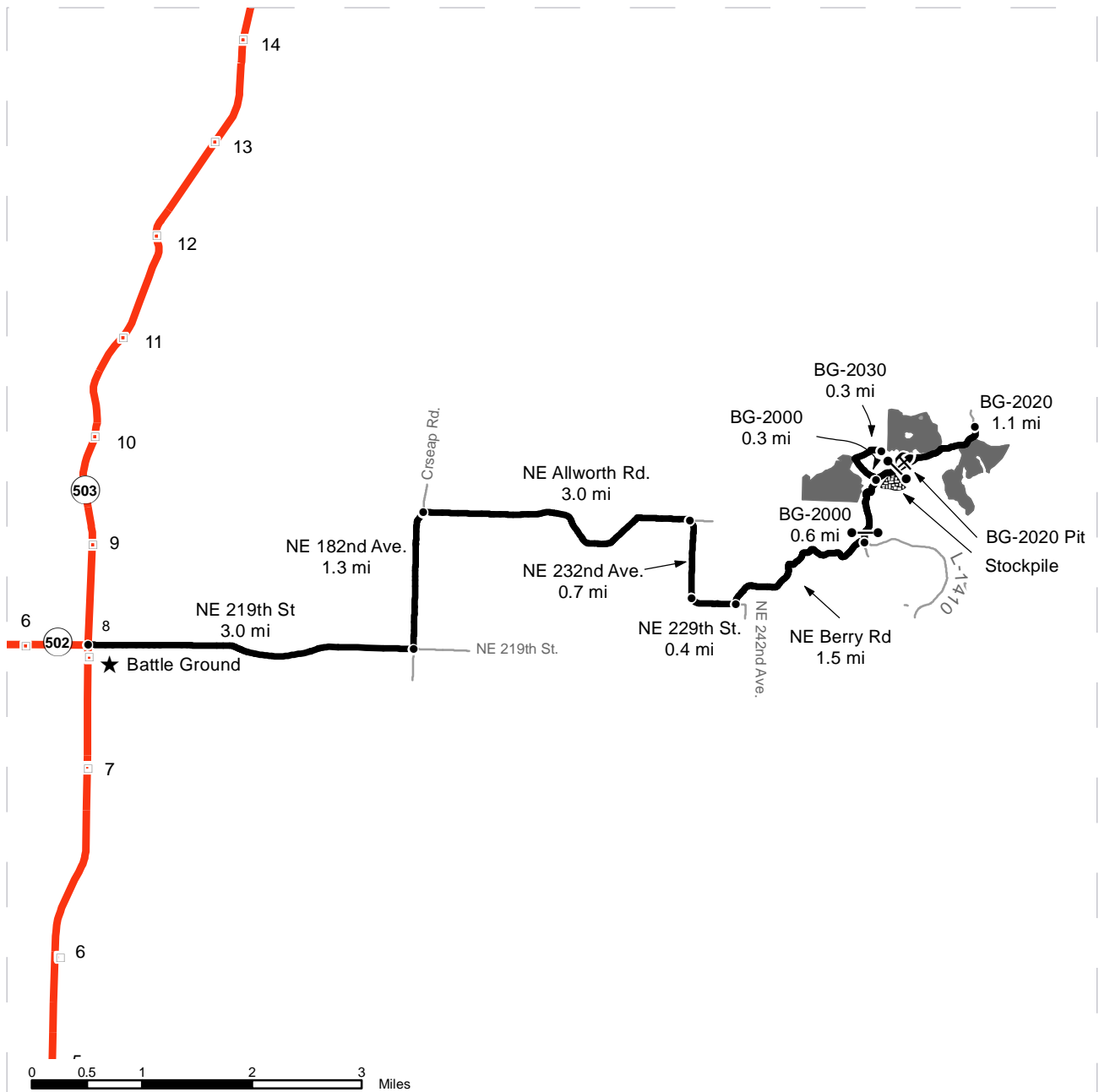


Sale Area	Pink Flagging	Stream Type
Leave Tree Area	Existing Road	Stream Type Break
Riparian Mgt Zone	Required Pre-Haul Maintenance	Stockpile
Forested Wetland	Required Construction	Gate (PCP 1-1)
Wetland Mgt Zone	Required Reconstruction	Existing Rock Pit
Sale Boundary Tags	Optional Construction	Monumented Corners
Right-of-Way Tags	Streams	Cellular Communication Tower
Leave Tree Tags		Leave Trees

DRIVING MAP

SALE NAME: SOUTH BELL
AGREEMENT#: 30-089524
TOWNSHIP(S): T04R03E
TRUST(S): State Forest Transfer(1), Common School and Indemnity(3)

REGION: Pacific Cascade Region
COUNTY(S): CLARK
ELEVATION RGE: 1200-2225



<ul style="list-style-type: none"> Timber Sale Unit Highways Haul Route Other Route Milepost Markers Distance Indicator Gate (PCP1-1) Existing Rock Pit Stockpile 	<p><u>DRIVING DIRECTIONS:</u></p> <p>From State Route 503 at milepost 8, turn right (east) on NE 219thSt (Main St.) for 3.0 miles. Turn north (left) onto NE 182nd Ave. and follow for 1.3 miles. Turn right (east) onto NE Allworth Rd. and follow for 3.0 miles. Follow to the right (south) as road becomes NE 232nd St and follow for 0.7 miles. Turn left (east) on NE 229th St and follow for 0.4 miles, then make a left (north) on NE Berry Rd for 1.5 miles. Turn left (north) onto the BG-2000 (Gate) and continue for 0.6 miles.</p> <p><u>Unit 1:</u> Continue on the BG-2000 for 0.3 miles, the unit will be on the left.</p> <p><u>Unit 2:</u> Turn right (east) onto the BG-2030 and continue for 0.3 miles.</p> <p><u>Unit 3:</u> From the BG-2000 intersection turn right (east) on the BG-2020 road for 1.1 miles.</p>
--	--



TIMBER NOTICE OF SALE

SALE NAME: PRIME RIB VRH THIN

AGREEMENT NO: 30-089071

AUCTION: June 20, 2013 starting at 10:00 a.m., **COUNTY:** Cowlitz
Pacific Cascade Region Office, Castle Rock, WA

SALE LOCATION: Sale located approximately 12 miles east of Toutle, Washington.

**PRODUCTS SOLD
AND SALE AREA:**

All timber, except leave trees bounded by Leave Tree Area tags, leave trees marked with blue paint, snags, and down timber existing 3 years prior to the day of sale, bounded by the following: Timber Sale Boundary tags, blue Special Management Area tags, and the 4250 road in Unit 3; Timber Sale Boundary tags and the 4250 road in Unit 4; Timber Sale Boundary tags and blue Special Management Area tags in Unit 6; Timber Sale Boundary tags, blue Special Management Area tags, and the 5105 road in Unit 8; Timber Sale Boundary tags and the 5105 road in Units 9A, 9B and 9C.

All timber as described in the Schedule A, bounded by the following: Timber Sale Boundary tags and the 4250 road in Unit 1; Timber Sale Boundary tags, orange Right-of-Way Boundary tags, reprod, the 4250 road and 4250 Pit in Unit 2A; Timber Sale Boundary tags, blue Special Management Area tags, reprod, the 4250, 2720 and 2727 roads, and the 4250 Pit in Unit 2B; Timber Sale Boundary tags and blue Special Management Area tags in Units 3A and 6A; Timber Sale Boundary tags, orange Right-of-Way Boundary tags, reprod, and the 2720 road in Unit 5; Timber Sale Boundary tags, blue Special Management Area tags, and the 4250, 5105 and 5107 roads in Unit 7. All timber bounded by orange Right-of-Way Boundary tags on part(s) of Sections 2, 10, 11, 12, 13, 14, 15, 22 and 23 all in Township 9 North, Range 2 East, W.M., containing 658 acres, more or less.

CERTIFICATION: This sale is certified under the Sustainable Forestry Initiative® program Standard (cert no: BV-SFIS-US09000572)

ESTIMATED SALE VOLUMES AND QUALITY:

Species	Avg Ring DBH Count	Total MBF	Total Tons	Price \$/Ton	MBF by Grade								UT
					1P	2P	3P	SM	1S	2S	3S	4S	
Douglas fir	14.5	6	5,300	36,444						1,090	3,554	656	
Hemlock	13.3	6	3,045	24,676						545	2,100	400	
Noble fir	14.1		189	1,179						43	136	10	
Red alder	10.8		120	1,079							100	20	
Red cedar	19.7		38	368							31	7	
Sale Total			8,692	63,746									

MINIMUM BID: \$33.87/ton (est. value \$1,785,000.00) **BID METHOD:** Sealed Bids

**PERFORMANCE
SECURITY:**

\$100,000.00

SALE TYPE: Tonnage Scale

EXPIRATION DATE: October 31, 2015

ALLOCATION: Export Restricted

BIDDABLE SPECIES: Douglas fir

BID DEPOSIT: \$178,500.00 or Bid Bond. Said deposit shall constitute an opening bid at the appraised price.

TIMBER NOTICE OF SALE

HARVEST METHOD: Cable, Shovel, Forwarder and Track skidder. Harvesting activities are estimated to be 70% cable and 30% ground based. All timber shall be yarded and hauled within 30 days of being felled. Ground based equipment shall be restricted to slopes of 35% or less, and during dry soil conditions. The Contract Administrator shall be notified at least 48 hours prior to the start of any non-certified faller or feller operator. See clause H-140 and H-141 for additional harvest requirements. See Schedule A for thinning prescriptions. A detailed felling and yarding plan shall be required prior to any harvest activities and approved in writing by the Contract Administrator.

ROADS: 62.52 stations of required construction. 124.90 stations of required reconstruction. 74.88 stations of optional construction. 83.82 stations of optional reconstruction. 76.25 stations of required pre-haul maintenance. 26.05 stations of light road abandonment. Rock used in accordance with this contract may be obtained at no cost to the Purchaser from the 4250 Pit located in Section 11, Township 09 North, Range 02 East, W.M. Rock may also be available along the required reconstruction 5107 road along the cut bank from Sta. 17+50 to 20+50. Rock may be obtained from any commercial source approved by the Contract Administrator, at the Purchaser's expense. Road construction will not be permitted from September 30 to May 1 unless authorized in writing by the Contract Administrator. This construction restriction applies to road construction, reconstruction, and pre-haul maintenance activities.

ACREAGE DETERMINATION

CRUISE METHOD: Acreage was determined by GPS. Cruise was completed using a fixed plot cruise method in all units except for the right-of-way units. An ITS cruise method was used for the right-of-way units.

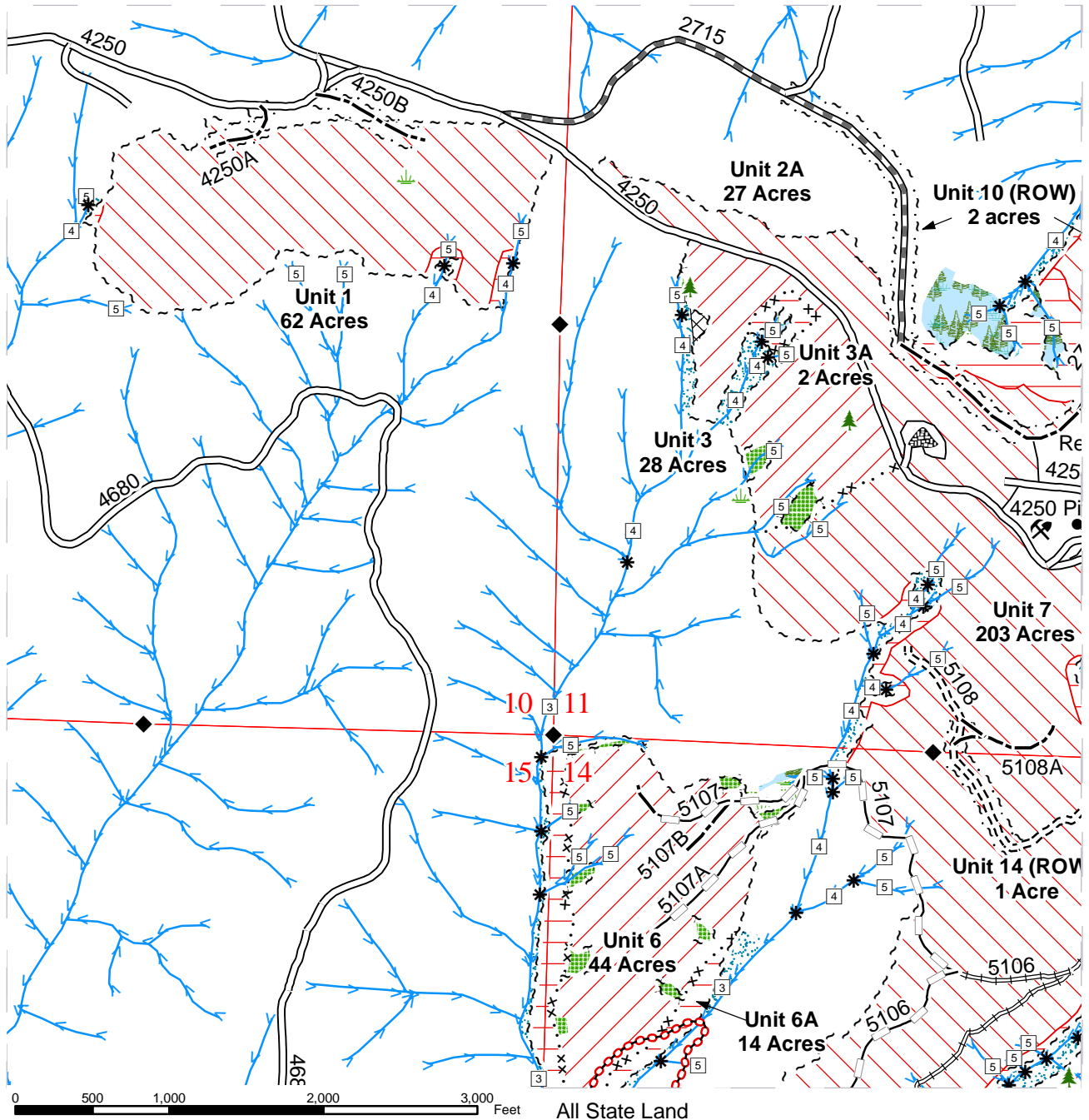
FEES: \$115,170.00 is due on day of sale. \$1.23 per ton is due upon removal. These are in addition to the bid price.

SPECIAL REMARKS: Intermediate supports may be required to prevent soil rutting in Units 6 and 6A, off the 5107 road. See driving map for gate locations. Gate keys may be obtained from the Pacific Cascade Region Office.

TIMBER SALE MAP

SALE NAME: PRIME RIB VRH THIN
AGREEMENT#: 30-089071
TOWNSHIP(S): T09R02E
TRUST(S): Agricultural School(4), Normal School(8), Scientific School(10)

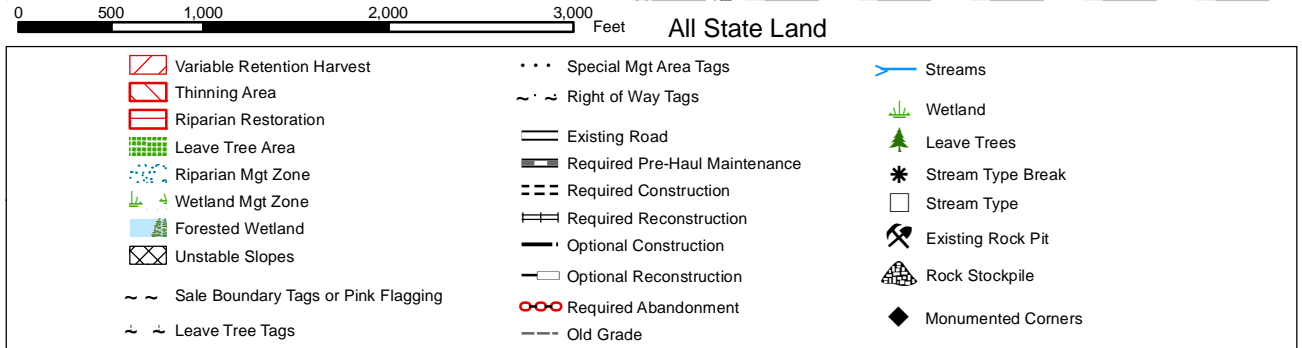
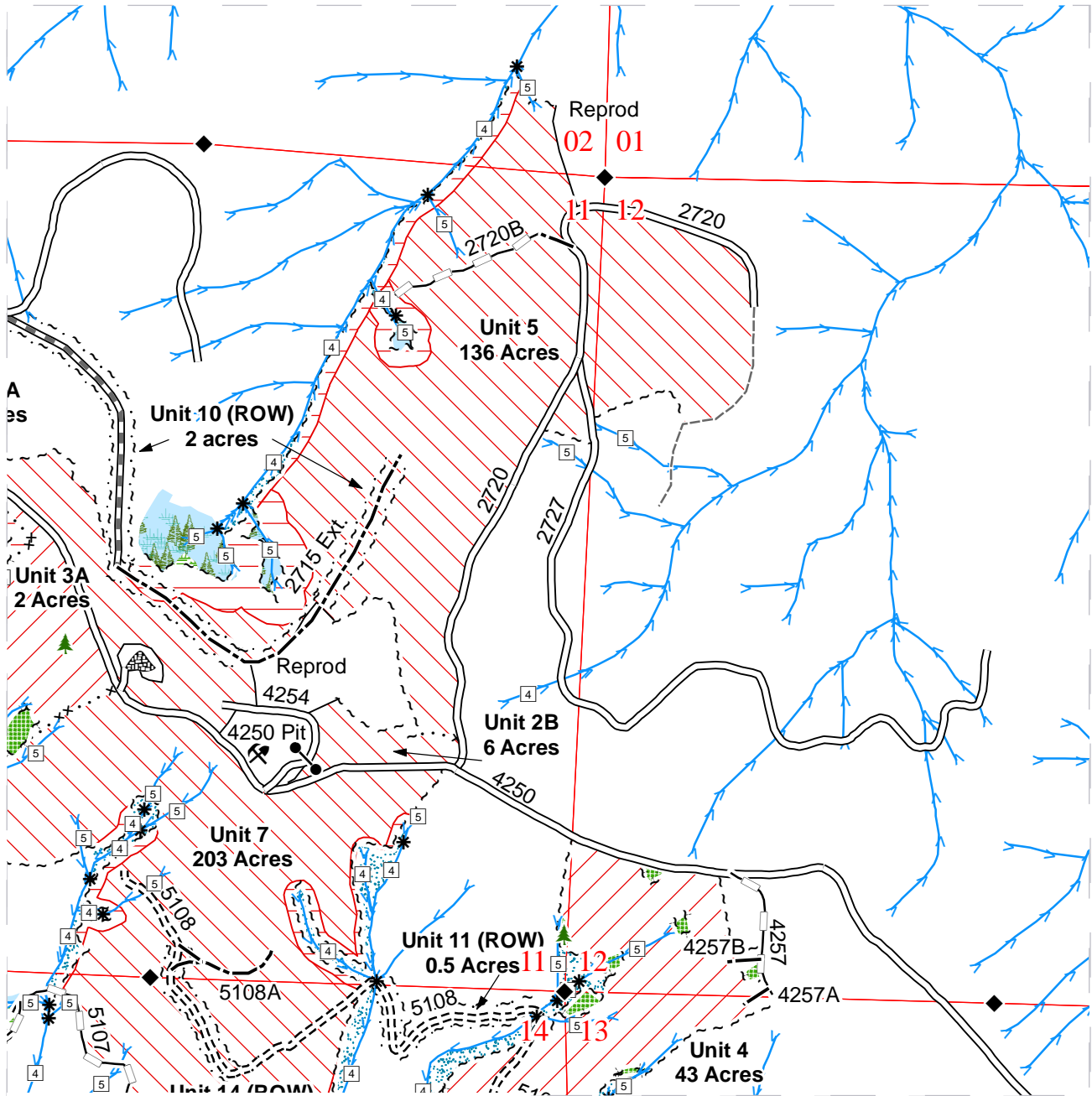
REGION: Pacific Cascade Region
COUNTY(S): COWLITZ
ELEVATION RGE: 1093-2811



TIMBER SALE MAP

SALE NAME: PRIME RIB VRH THIN
AGREEMENT#: 30-089071
TOWNSHIP(S): T09R02E
TRUST(S): Agricultural School(4), Normal School(8), Scientific School(10)

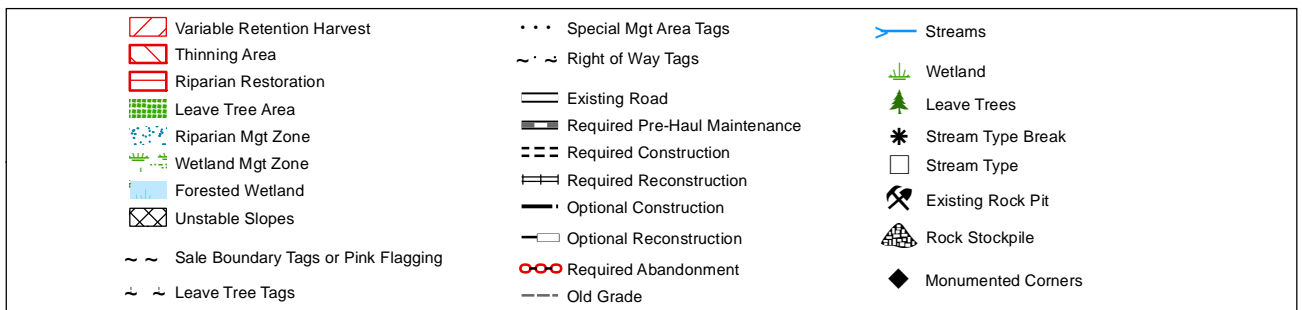
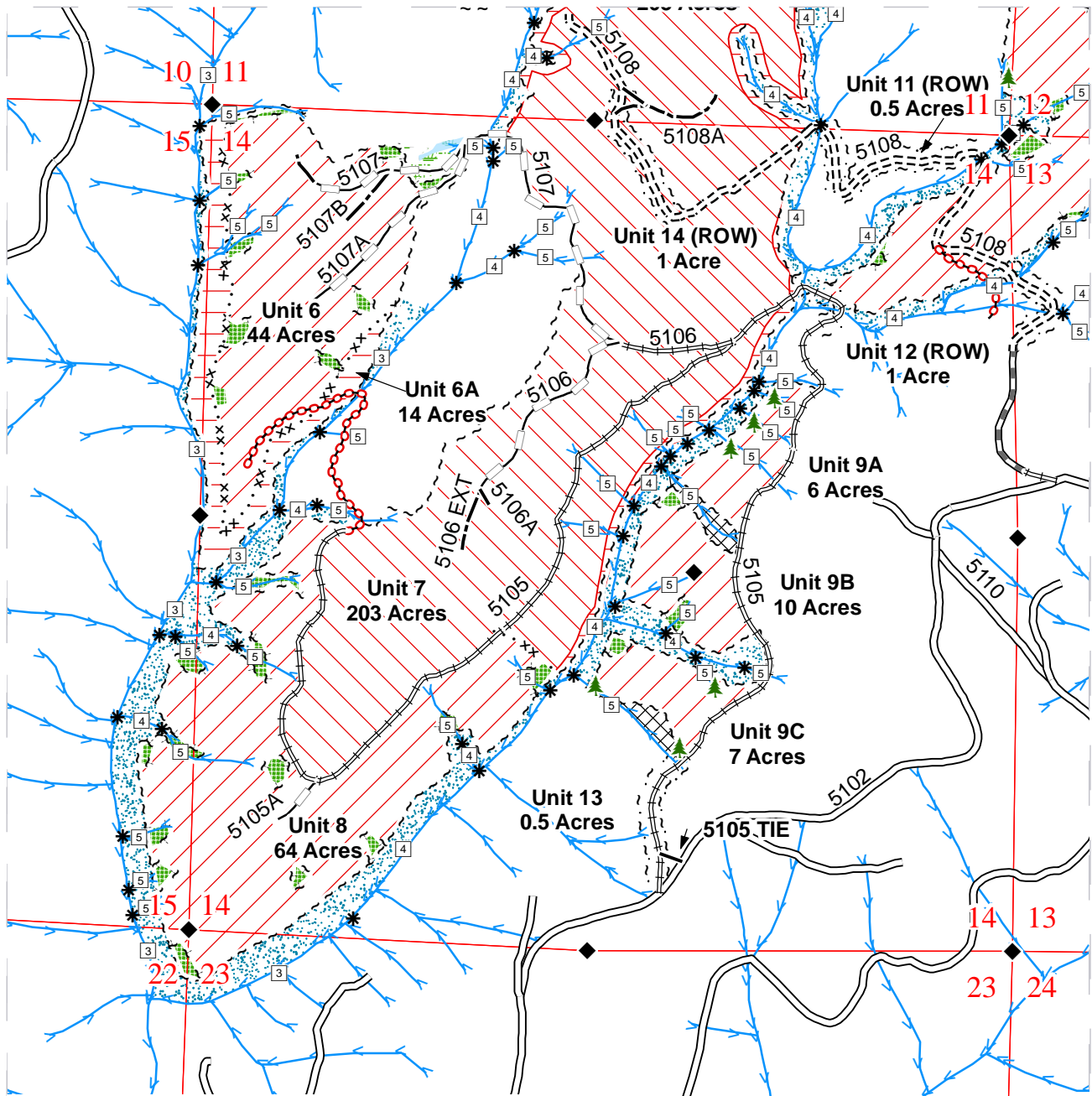
REGION: Pacific Cascade Region
COUNTY(S): COWLITZ
ELEVATION RGE: 1093-2811



TIMBER SALE MAP

SALE NAME: PRIME RIB VRH THIN
AGREEMENT#: 30-089071
TOWNSHIP(S): T09R02E
TRUST(S): Agricultural School(4), Normal School(8), Scientific School(10)

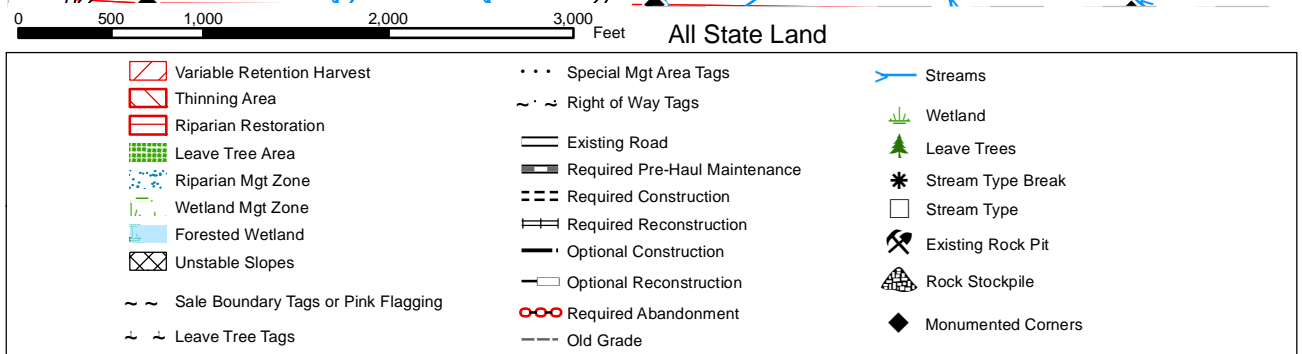
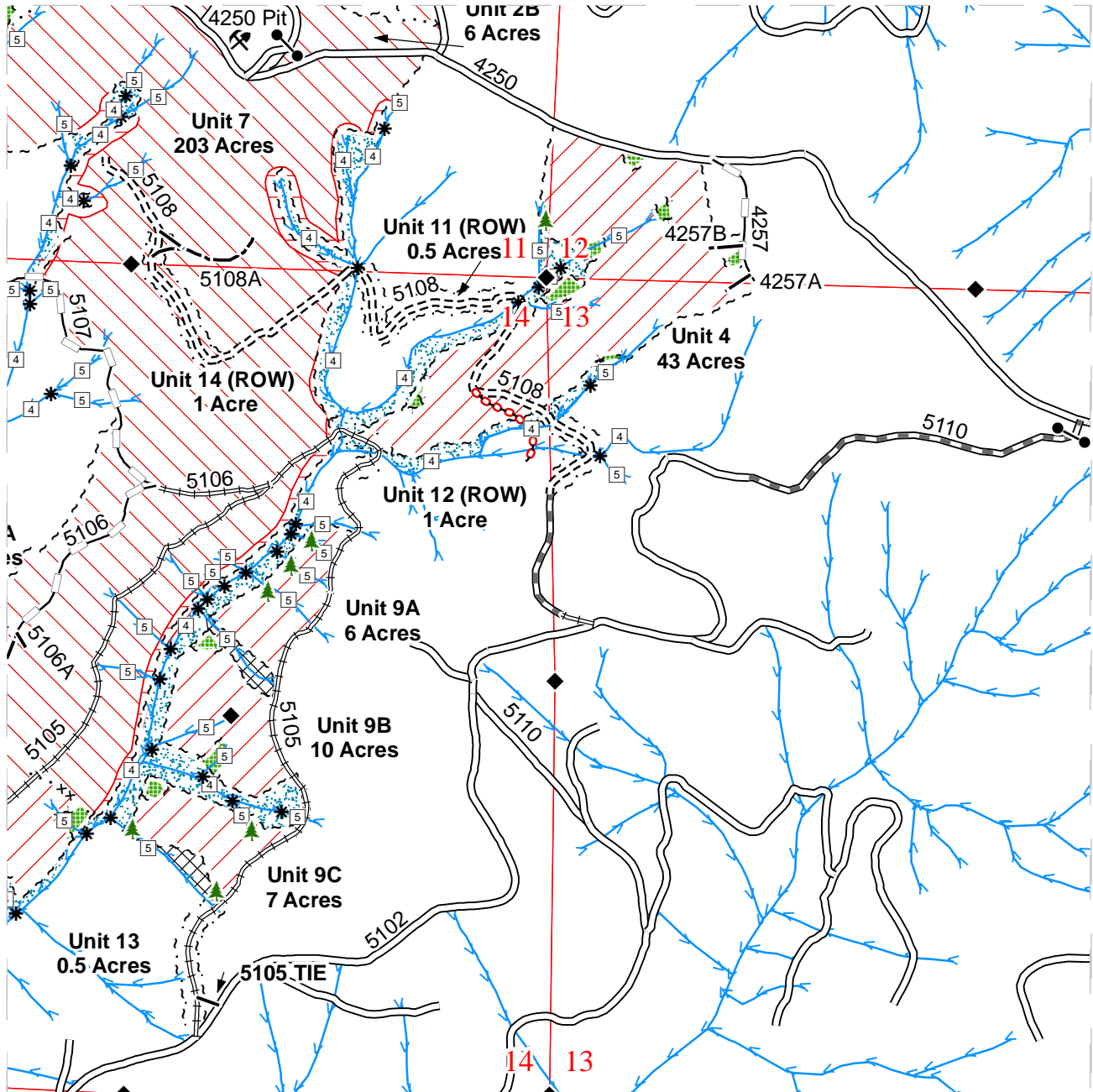
REGION: Pacific Cascade Region
COUNTY(S): COWLITZ
ELEVATION RGE: 1093-2811



TIMBER SALE MAP

SALE NAME: PRIME RIB VRH THIN
AGREEMENT#: 30-089071
TOWNSHIP(S): T09R02E
TRUST(S): Agricultural School(4), Normal School(8), Scientific School(10)

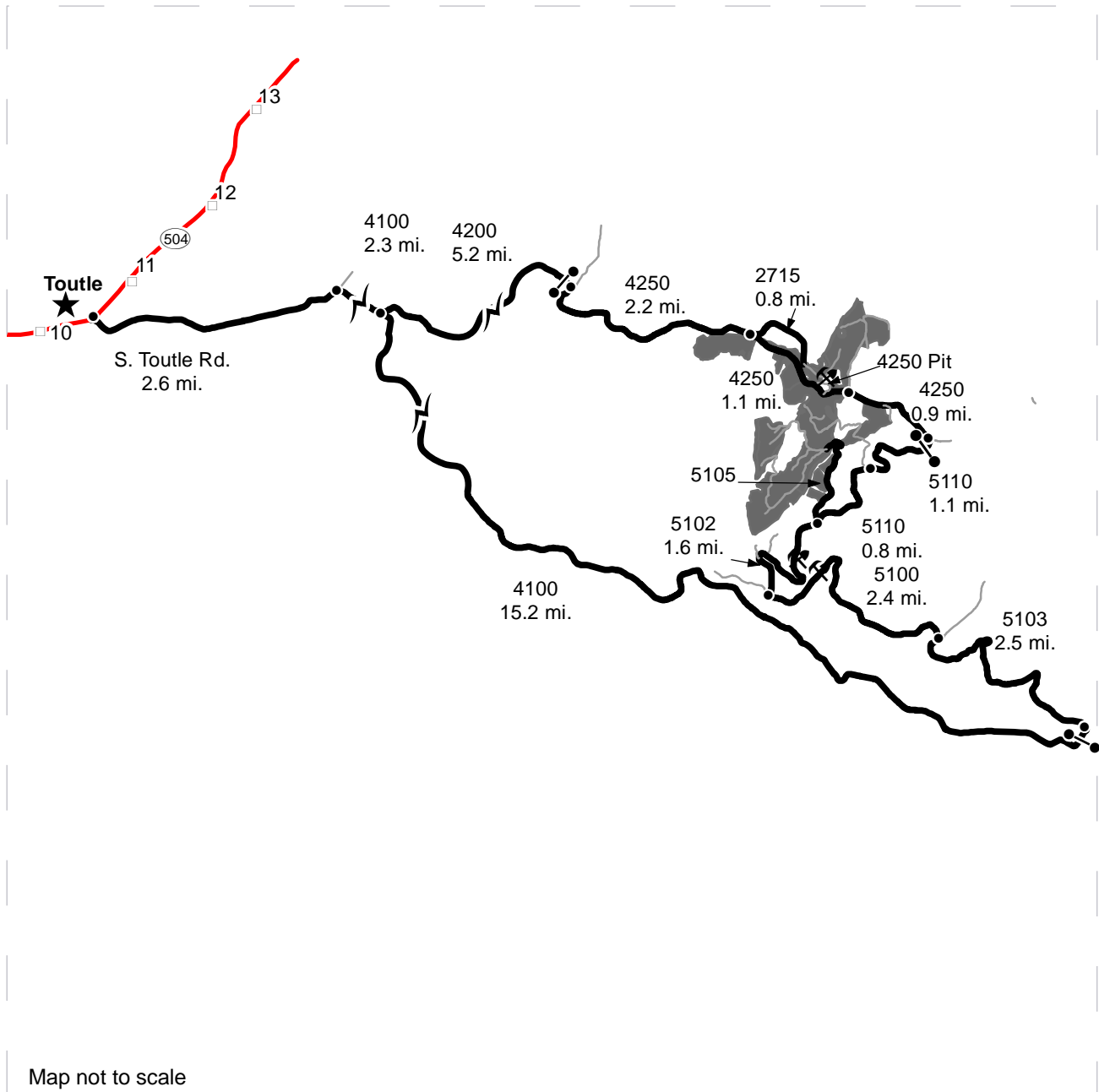
REGION: Pacific Cascade Region
COUNTY(S): COWLITZ
ELEVATION RGE: 1093-2811



DRIVING MAP

SALE NAME: PRIME RIB VRH THIN
AGREEMENT#: 30-089071
TOWNSHIP(S): T09R02E
TRUST(S): Agricultural School(4), Normal School(8), Scientific School(10)

REGION: Pacific Cascade Region
COUNTY(S): COWLITZ
ELEVATION RGE: 1093-2811



- Timber Sale Unit
- Highway
- Haul Route
- Other Route
- Milepost Markers
- Distance Indicators
- Gate PCP1-1
- Distance Break

DRIVING DIRECTIONS:

Take Exit 49 off I-5. Follow SR 504 east for 10.4 miles. Turn right onto South Toutle Rd. Continue 2.6 miles and turn right onto the 4100. Drive 2.3 miles on the 4100 to the 4100 / 4200 intersection.

Veer left onto the 4200 and follow for 5.2 miles to the 4250. Turn right onto the 4250 and follow for 2.2 miles to the junction with the 2715 road. Unit 1 is on the right and the 2715 accesses unit 5 (0.8 miles).

Continue on the 4250 for another 1.1 mile to the 4250 Pit and the 2720 junction. The 2720 accesses unit 5. Follow the 4250 another 0.9 miles to the junction with the 5110. Turn right onto the 5110 and follow for 1.1 miles to the 5108 accessing unit 4. Follow the 5110 road for another 0.8 miles to the 5105 junction. The 5105 accesses the rest of the units.





TIMBER NOTICE OF SALE

SALE NAME: *M.T. POLE*

AGREEMENT NO: 30-089318

AUCTION: June 20, 2013 starting at 10:00 a.m., **COUNTY:** Cowlitz
Pacific Cascade Region Office, Castle Rock, WA

SALE LOCATION: Sale located approximately 22 miles east of Woodland, Washington.

PRODUCTS SOLD

AND SALE AREA: Approximately 948 poles to be marked by the Purchaser as specified in the Schedule B, bounded by the following: Timber Sale Boundary tags, reprod, and Right-of-Way Boundary tags in Unit 1; Timber Sale Boundary tags, Right-of-Way Boundary tags, reprod, and the N-6650 road in Unit 2. All timber, bounded by the following: Right-of-Way Boundary tags and the N-6650 road in Unit 3; Right-of-Way Boundary tags and the N-6650A road in Units 4, 5 and 6 on part(s) of Sections 4 and 5 all in Township 6 North, Range 3 East, W.M., containing 103 acres, more or less.

CERTIFICATION: This sale is certified under the Sustainable Forestry Initiative® program Standard (cert no: BV-SFIS-US09000572)

NON-POLE VOLUMES AND QUALITY:

Species	Avg Ring DBH Count	Total MBF	MBF by Grade								
			1P	2P	3P	SM	1S	2S	3S	4S	UT
Douglas fir	27.6	209			1	180		20	7	1	
Hemlock	22.2	37				1		23	11	2	
Red cedar	38.3	3							3		
Silver fir	19.4	1						1			
Non-Pole Total		250									

POLE DIAMETER DISTRIBUTION:

Species	MBF	\$/MBF	DGL/PCS	DGL/PCS	DGL/PCS	DGL/PCS	DGL/PCS
Douglas fir	563	\$840.00	12/13	14/53	16/83	18/80	20/172
			22/167	24/380			
Pole Total	563						
Sale Total	813						

MINIMUM BID: \$373,000.00 **BID METHOD:** Sealed Bids

PERFORMANCE SECURITY: \$74,600.00 **SALE TYPE:** Lump Sum

EXPIRATION DATE: October 31, 2014 **ALLOCATION:** Export Restricted

BID DEPOSIT: \$37,300.00 or Bid Bond. Said deposit shall constitute an opening bid at the appraised price.

HARVEST METHOD: Shovel and Track skidder. Harvesting activities are estimated to be 100% ground-based. See clause H-140, clause H-141, Schedule A, Schedule B, and Schedule C for further harvest requirements and additional pole prices. A detailed felling and yarding plan shall be required prior to any harvest activities and approved in writing by the Contract Administrator. Ground Based Yarding will not be permitted from October 1 to June 1 unless authorized in writing by the Contract Administrator.



TIMBER NOTICE OF SALE

ROADS: Rock under this contract may be obtained at no cost to the Purchaser from the N-6650 Pit located in Section 04, Township 06 North, Range 03 East, and/or from the N-6650A Pit located in Section 05, Township 06 North, Range 03 East, W.M. Rock for this contract may be obtained from any commercial source as approved in writing by the Contract Administrator. Landings shown on the Road Plan Map are required to be abandoned before the termination of the contract. Road construction will not be permitted from October 1 to May 31 unless authorized in writing by the Contract Administrator. This construction restriction also applies to the construction of landings.

ACREAGE DETERMINATION

CRUISE METHOD: The sale acres were determined by GPS. Units 1 and 2 were cruised using a strip cruise method. Units 3, 4, 5, and 6 were 100% cruised.

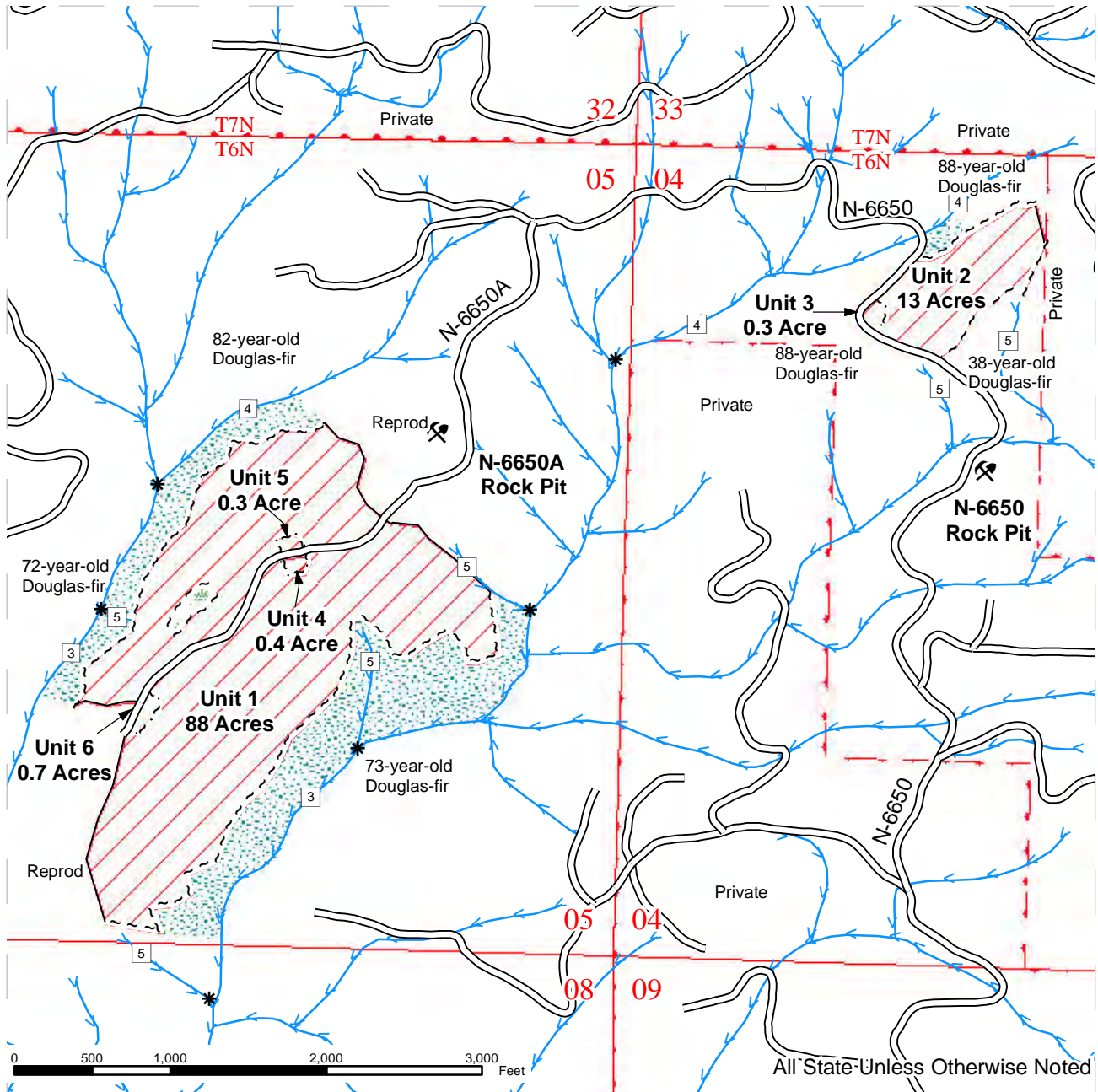
FEES: \$10,770.00 is due on day of sale. \$9.00 per MBF is due upon removal. These are in addition to the bid price.

SPECIAL REMARKS: None.

TIMBER SALE MAP

SALE NAME: M.T. POLE
AGREEMENT#: 30-089318
TOWNSHIP(S): T06R03E
TRUST(S): Common School and Indemnity(3)

REGION: Pacific Cascade Region
COUNTY(S): COWLITZ
ELEVATION RGE: 1734-2621



- | | | |
|-------------------|--------------------|-------------------|
| Sale Area | Sale Boundary Tags | Stream Type |
| Riparian Mgt Zone | Right of Way Tags | Stream Type Break |
| Wetland | Existing Roads | Existing Rock Pit |
| | Streams | |

DRIVING MAP

SALE NAME: M.T. POLE
AGREEMENT#: 30-089318
TOWNSHIP(S): T06R03E
TRUST(S): Common School and Indemnity(3)

REGION: Pacific Cascade Region
COUNTY(S): COWLITZ
ELEVATION RGE: 1734-2621



- Timber Sale Unit
- Highways
- Haul Route
- Other Route
- Milepost Markers
- Distance Indicator
- Existing Rock Pit

DRIVING DIRECTIONS:

From SR-503 (milepost 37) head east on SR-503 for 0.5 mile.
Turn left (north) onto the N-6600 and follow for 3.3 miles.
Turn left (west) onto the N-6650 and follow for 2.8 miles to Unit 2.
Continue on the N-6650 for 0.9 miles and turn left (south) onto the N-6650A for 0.8 mile to the end of Unit 1.





TIMBER NOTICE OF SALE

SALE NAME: SPIDER

AGREEMENT NO: 30-084781

AUCTION: June 20, 2013 starting at 10:00 a.m., **COUNTY:** Grays Harbor
Pacific Cascade Region Office, Castle Rock, WA

SALE LOCATION: Sale located approximately 14 miles northwest of Oakville, WA

**PRODUCTS SOLD
AND SALE AREA:**

All timber, except leave trees tagged out with yellow leave tree area boundary tags, leave trees marked with blue paint, snags, pre-existing stumps, and all down timber existing 3 years prior to the day of sale bounded by the following: timber sale boundary tags and the T-Line road in Unit 1; timber sale boundary tags in Unit 2. All timber bounded by right-of-way boundary tags in Unit 3 on part(s) of Sections 23 and 24 all in Township 16 North, Range 6 West, W.M., containing 129 acres, more or less.

CERTIFICATION: This sale is certified under the Sustainable Forestry Initiative® program Standard (cert no: BV-SFIS-US09000572)

ESTIMATED SALE VOLUMES AND QUALITY:

Species	Avg DBH	Ring Count	Total MBF	MBF by Grade								UT
				1P	2P	3P	SM	1S	2S	3S	4S	
Douglas fir	23	7	4,504				57		3,687	588	172	
Red alder	13.3		627						227	140	260	
Hemlock	17.7		196						118	62	16	
Maple	12.4		51						18	10	23	
Red cedar	18		4							3	1	
Spruce	8		3								3	
Sale Total			5,385									

MINIMUM BID: \$1,301,000.00 **BID METHOD:** Sealed Bids

PERFORMANCE SECURITY: \$100,000.00 **SALE TYPE:** Lump Sum

EXPIRATION DATE: October 31, 2015 **ALLOCATION:** Export Restricted

BID DEPOSIT: \$130,100.00 or Bid Bond. Said deposit shall constitute an opening bid at the appraised price.

HARVEST METHOD: Cable and Shovel. Harvesting activities are estimated to be 70% cable and 30% shovel systems. Shovel harvesting equipment shall be restricted to slopes of 35% and less during dry soil conditions. See clause H-140 and Schedule L for further harvest requirements. A detailed felling and yarding plan shall be required prior to any harvest activities and approved in writing by the Contract Administrator.

ROADS: 31.86 stations of required construction. 47.38 stations of optional construction. 321.35 stations of required pre-haul maintenance. Rock for construction and pre-haul maintenance under this contract may be obtained from any commercial source as approved in writing by the Contract Administrator. Pre-haul maintenance of the T-Line road (station 0+00 to 217+77) shall be completed by October 31, 2013. Road construction will not be permitted from September 30 to May 1 unless authorized in writing by the Contract Administrator.



TIMBER NOTICE OF SALE

ACREAGE DETERMINATION

CRUISE METHOD: Acreage was determined by GPS. The sale area was cruised using a variable plot cruise method. Cruise was originally completed in 2009.


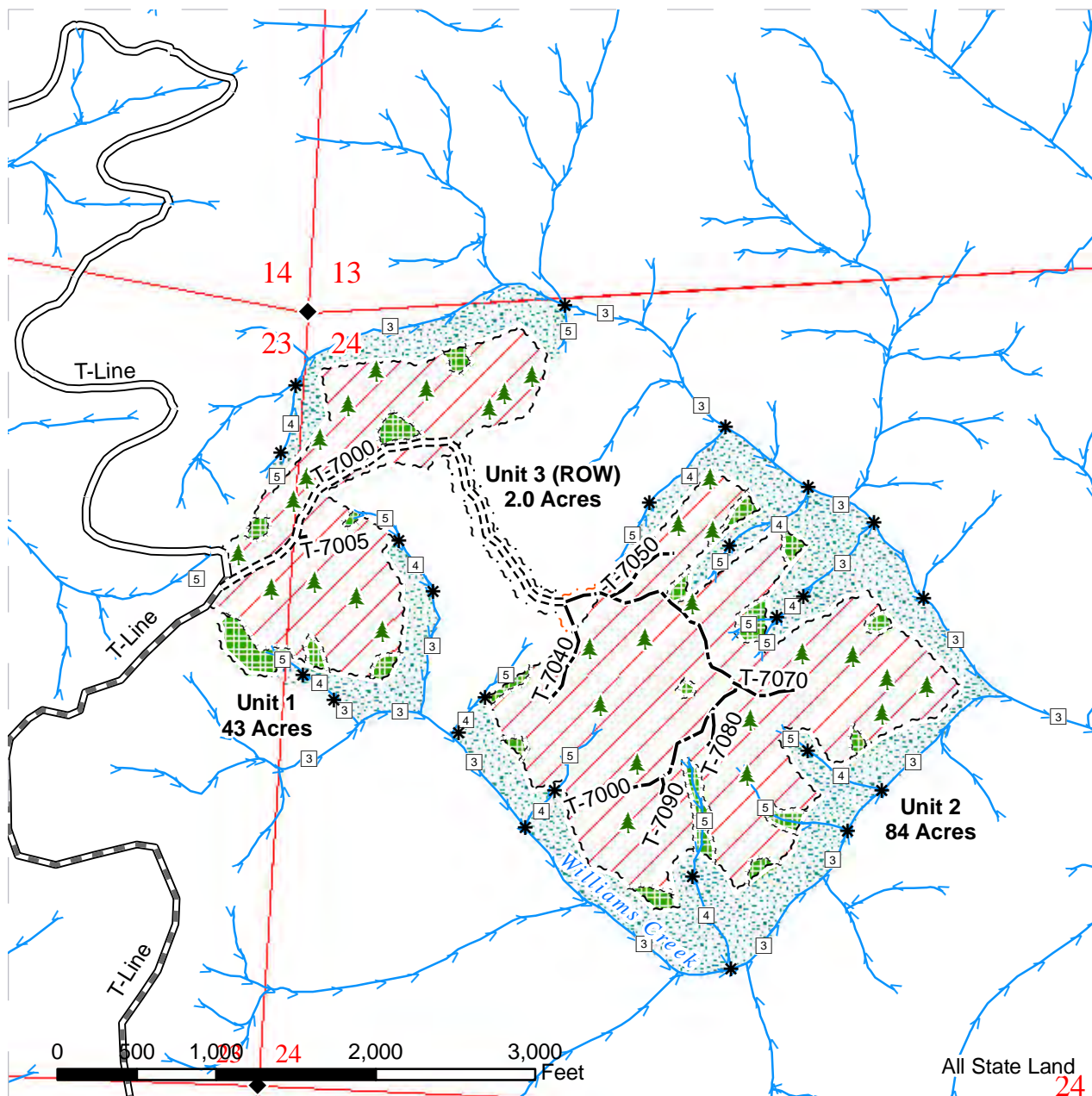
FEES: \$71,351.00 is due on day of sale. \$9.00 per MBF is due upon removal. These are in addition to the bid price.

SPECIAL REMARKS: The T-Line gate will require a PCP 1-1 key. See driving map for gate locations. Gate keys may be obtained from the Pacific Cascade Region office.

TIMBER SALE MAP

SALE NAME: SPIDER
AGREEMENT#: 30-084781
TOWNSHIP(S): T16R06W
TRUST(S): University - Transferred (05), C.E.P. & R.I. (06) & Capitol Grant (07)

REGION: Pacific Cascade Region
COUNTY(S): GRAYS HARBOR
ELEVATION RGE: 214ft. - 889ft.



Prepared By: arit490

Creation Date: 7/14/2009

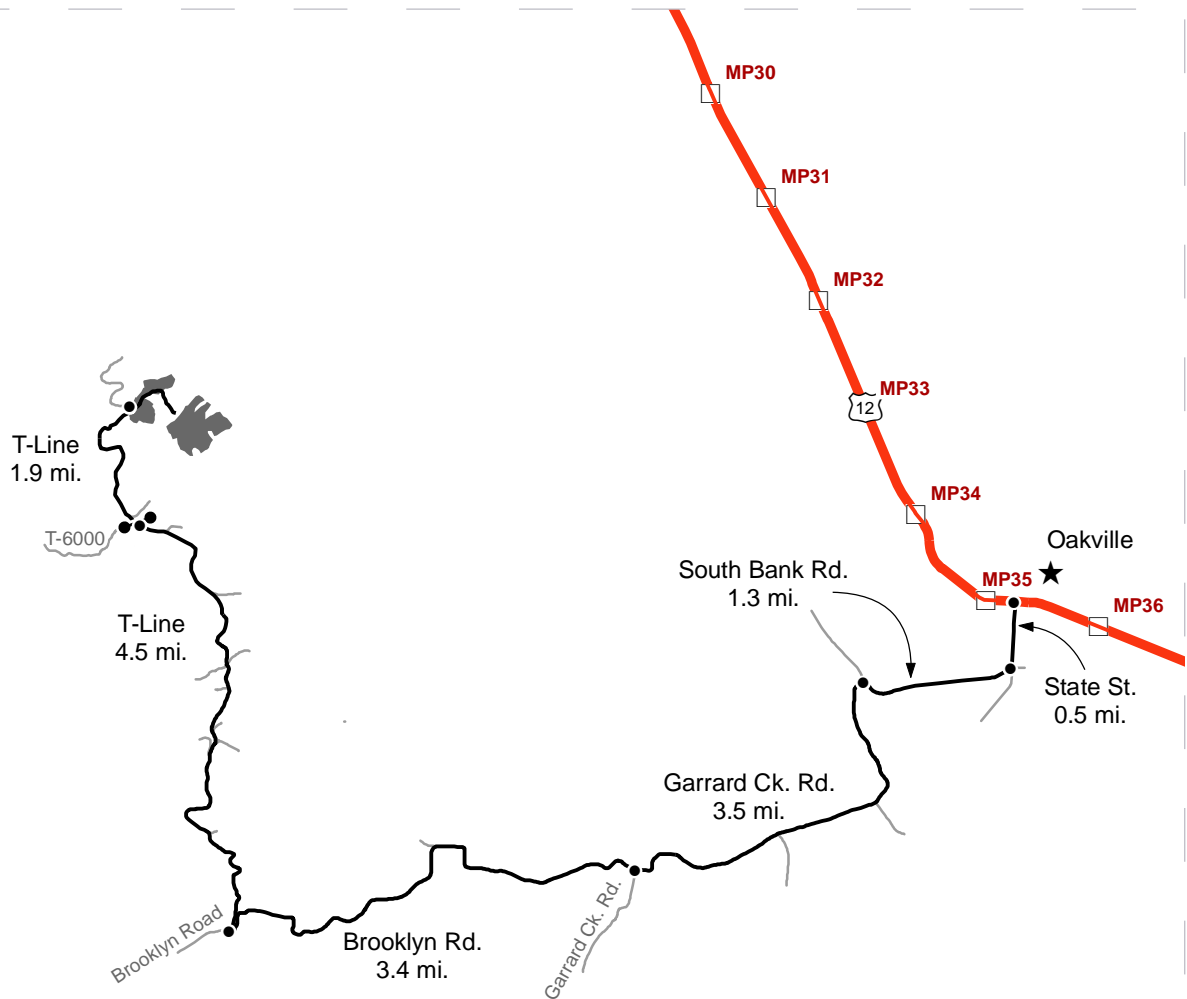
Modification Date: 3/8/2013

Undefined Construction

DRIVING MAP

SALE NAME: SPIDER
AGREEMENT#: 30-084781
TOWNSHIP(S): T16R06W
TRUST(S): University - Transferred (05), C.E.P. & R.I. (06) & Capitol Grant (07)

REGION: Pacific Cascade Region
COUNTY(S): GRAYS HARBOR
ELEVATION RGE: 214ft. - 889ft.



0 0.5 1 2 3 Miles

- Timber Sale Unit
- Highway
- Haul Route
- Other Route
- Milepost Marker
- Distance Indicator
- Gate (PCP1-1)

DRIVING DIRECTIONS:

From Highway 12 (milepost 35), turn south on State St. and follow for 0.5 miles.
State St. becomes South bank Rd., continue for 1.3 miles.
Turn left (south) onto Garrard Ck. Rd. and follow for 3.5 miles.
Turn right (east) onto Brooklyn Rd. and follow for 3.4 miles.
Turn right (north) onto the T-Line and follow for 4.5 miles to intersection with T-6000 and gate (PCP1-1).
Continue on the T-Line for 1.9 miles to Unit 1 and the T-7000 to Unit 2.



TIMBER NOTICE OF SALE

SALE NAME: MACGRUBER

AGREEMENT NO: 30-088543

AUCTION: June 20, 2013 starting at 10:00 a.m., **COUNTY:** Grays Harbor
Pacific Cascade Region Office, Castle Rock, WA

SALE LOCATION: Sale located approximately 5 miles west of Oakville, Washington.

**PRODUCTS SOLD
AND SALE AREA:**

All timber, except leave trees bounded by yellow Leave Tree Area tags, leave trees marked with blue paint, and all down timber existing 5 years prior to the sale, bounded by the following: Timber Sale Boundary tags, reprod, and V-1000 road in Unit 1; Timber Sale Boundary tags, reprod, property line, and the V-1400 road in Unit 2. All timber bounded by orange Right-of-Way Boundary tags in Unit 3 on part(s) of Sections 2 and 3 all in Township 15 North, Range 5 West, Sections 34 and 35 all in Township 16 North, Range 5 West, W.M., containing 81 acres, more or less.

CERTIFICATION: This sale is certified under the Sustainable Forestry Initiative® program Standard (cert no: BV-SFIS-US09000572)

ESTIMATED SALE VOLUMES AND QUALITY:

Species	Avg DBH	Ring Count	Total MBF	MBF by Grade								UT
				1P	2P	3P	SM	1S	2S	3S	4S	
Douglas fir	23.2	7	2,772			23	63		2,200	431	55	
Maple	17.3		97						35	37	25	
Red alder	13.7		79						8	23	48	
Red cedar	13.1		12							7	5	
Cottonwood	19		1								1	
Sale Total			2,961									

MINIMUM BID: \$850,000.00

BID METHOD: Sealed Bids

**PERFORMANCE
SECURITY:**

\$100,000.00

SALE TYPE: Lump Sum

EXPIRATION DATE: October 31, 2014

ALLOCATION: Export Restricted

BID DEPOSIT: \$85,000.00 or Bid Bond. Said deposit shall constitute an opening bid at the appraised price.

HARVEST METHOD: Cable and Shovel. Harvesting activities are estimated to be 55% cable and 45% ground based yarding. Ground based equipment shall be restricted to slopes of 35% and less, and restricted during saturated soil conditions. A detailed felling and yarding plan shall be required prior to any harvest activities and approved in writing by the Contract Administrator. A motorized carriage with side-pulling capability may be required with Unit 2. See clauses H-140 and H-141 for further harvest requirements.

ROADS: 19.62 stations of required reconstruction. 52.19 stations of optional construction. 94.63 stations of required pre-haul maintenance. Rock for construction, reconstruction, and pre-haul maintenance under this contract may be obtained from any commercial source as approved in writing by the Contract Administrator. Road construction will not be permitted from September 30 to May 1 unless authorized in writing by the Contract Administrator.



TIMBER NOTICE OF SALE

ACREAGE DETERMINATION

CRUISE METHOD: The sale acres were determined by GPS. The Right-of-Way acres were determined using a laser & compass to determine length X width and cruised with ITS. The sale area was cruised using a variable plot cruise method.

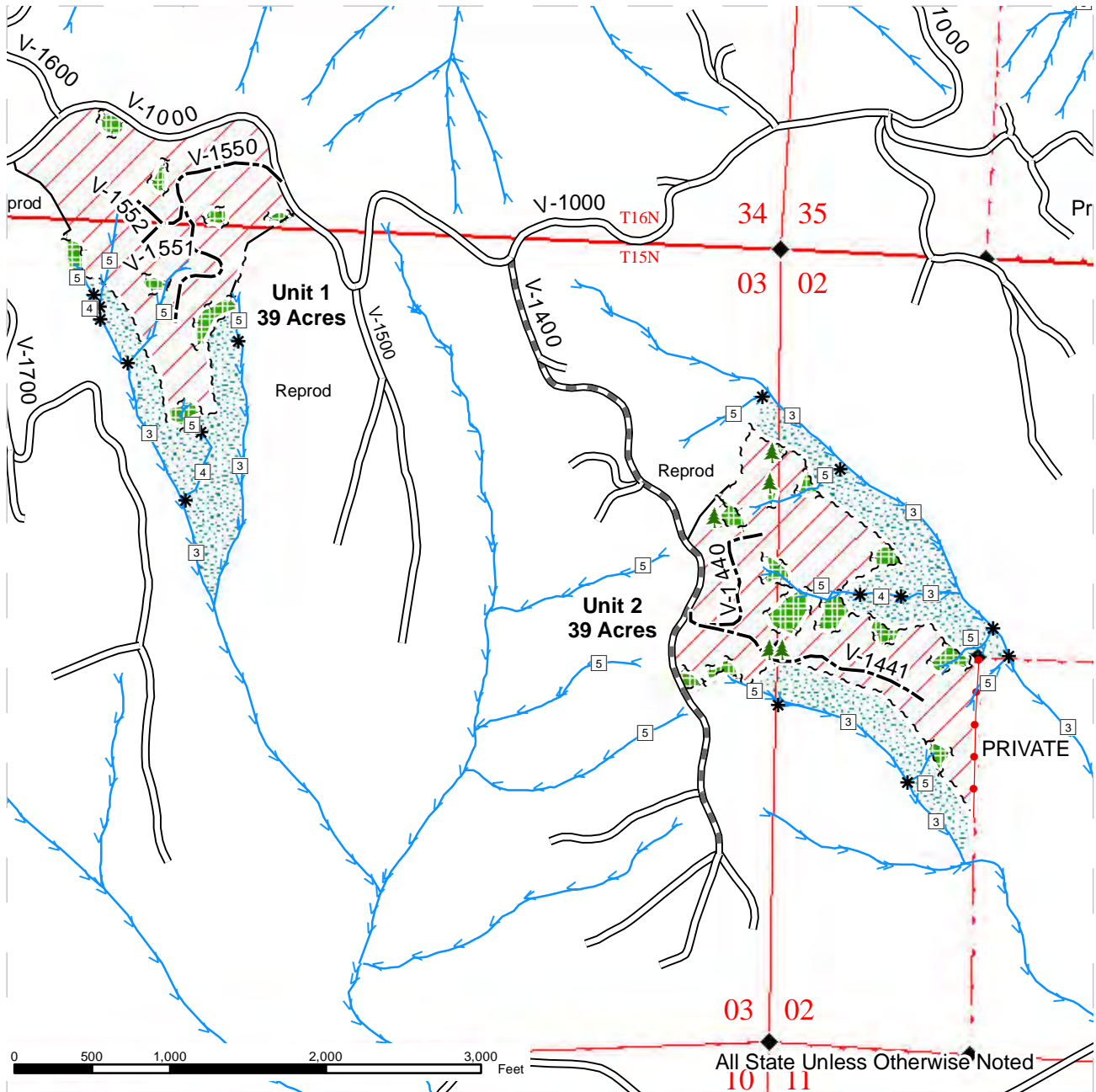
FEES: \$39,230.00 is due on day of sale. \$9.00 per MBF is due upon removal. These are in addition to the bid price.

SPECIAL REMARKS: See driving map for gate location. Gate key may be obtained from the Pacific Cascade Region Office.

TIMBER SALE MAP

SALE NAME: MACGRUBER
AGREEMENT#: 30-088543
TOWNSHIP(S): T15R05W, T16R05W
TRUST(S): Common School and Indemnity(3), Capitol Grant(7)

REGION: Pacific Cascade Region
COUNTY(S): GRAYS HARBOR
ELEVATION RGE: 219-681

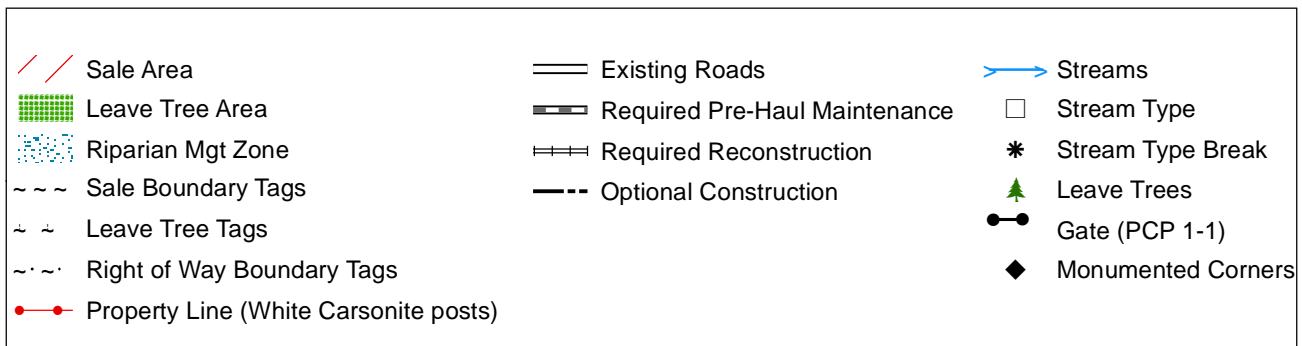
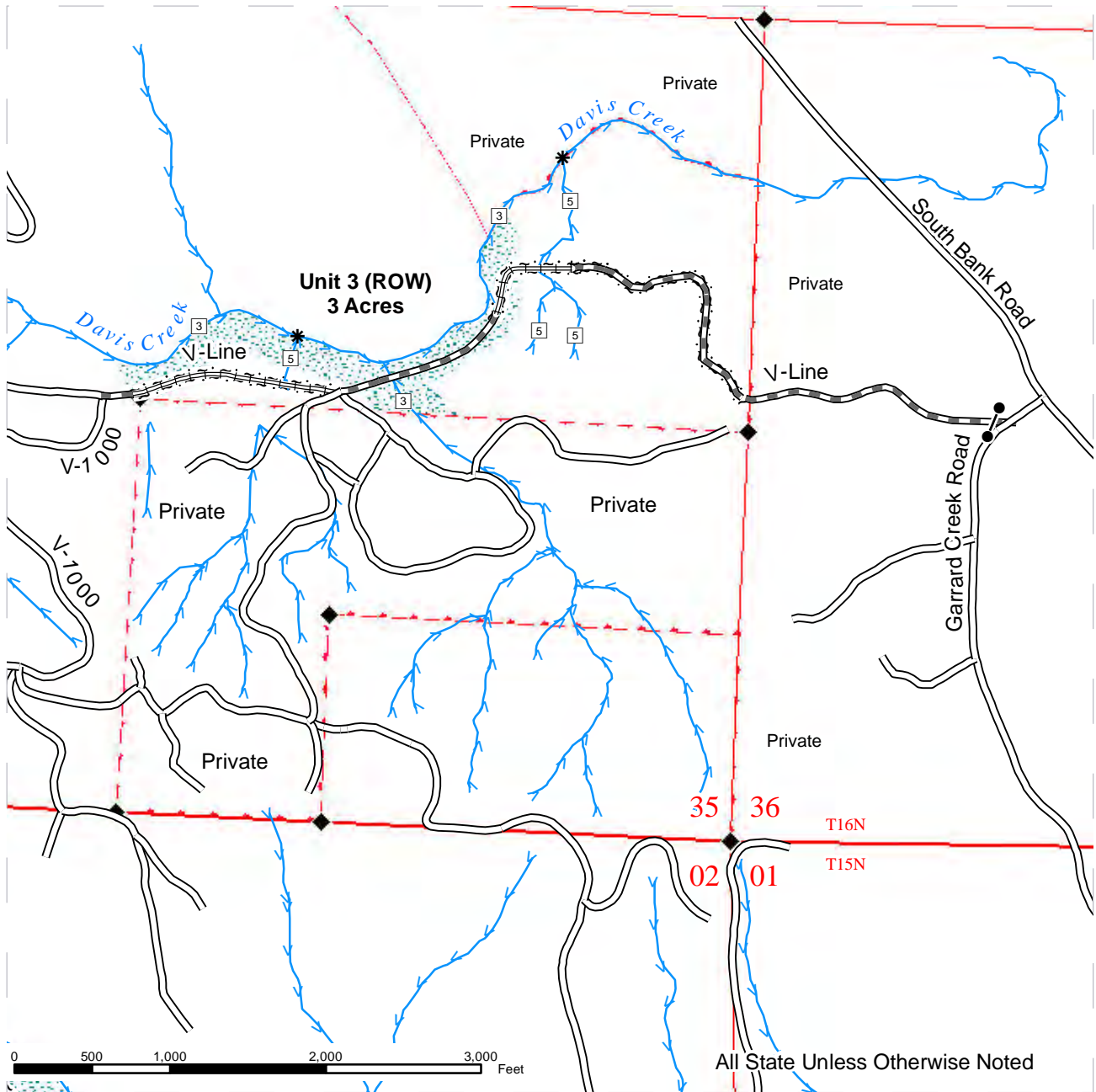


Sale Area	Existing Roads	Streams
Leave Tree Area	Required Pre-Haul Maintenance	Stream Type
Riparian Mgt Zone	Required Reconstruction	Stream Type Break
Sale Boundary Tags	Optional Construction	Leave Trees
Leave Tree Tags		Gate (PCP 1-1)
Right of Way Boundary Tags		Monumented Corners
Property Line (White Carsonite posts)		

TIMBER SALE MAP

SALE NAME: MACGRUBER
AGREEMENT#: 30-088543
TOWNSHIP(S): T15R05W, T16R05W
TRUST(S): Common School and Indemnity(3), Capitol Grant(7)

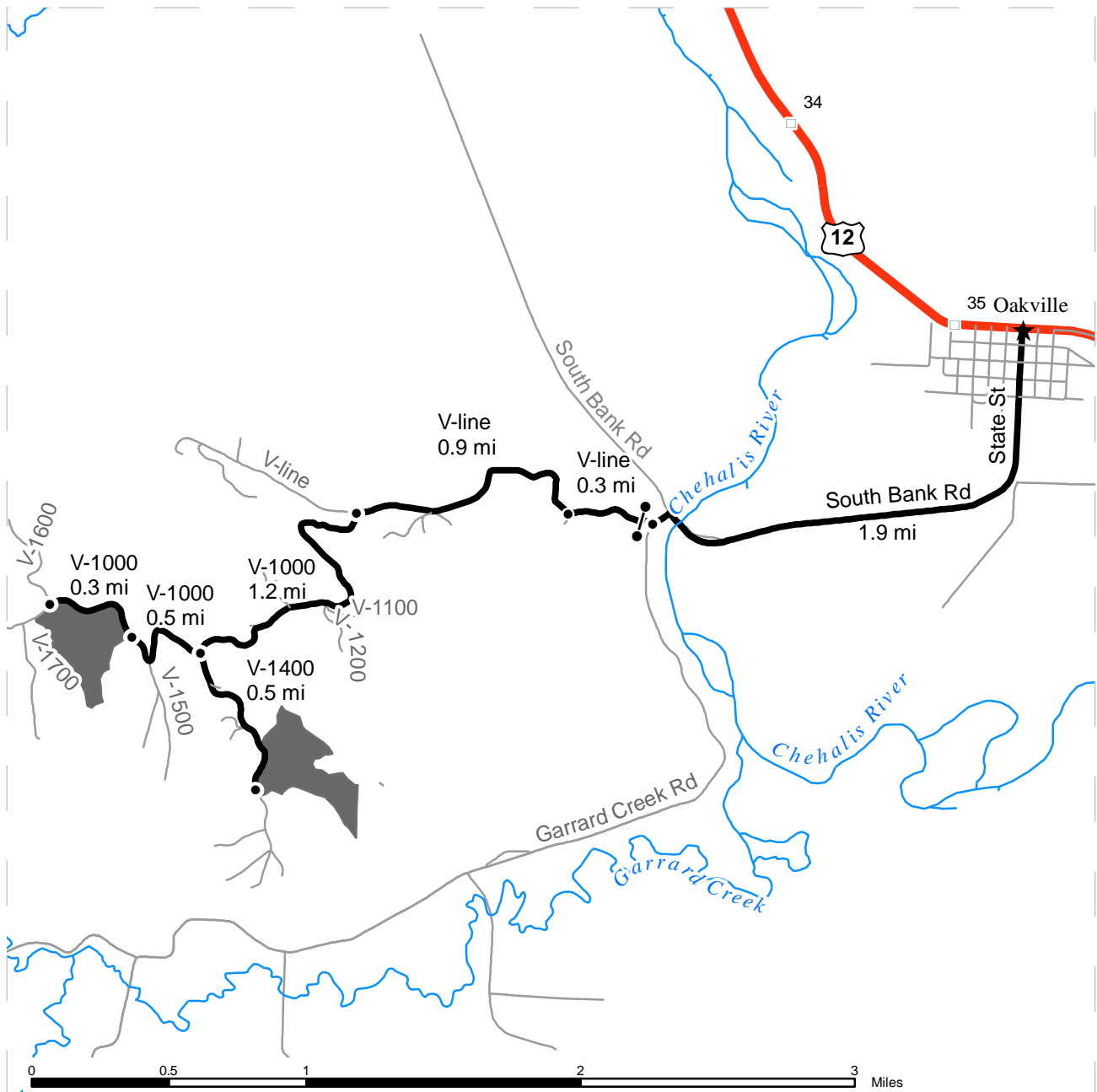
REGION: Pacific Cascade Region
COUNTY(S): GRAYS HARBOR
ELEVATION RGE: 219-681



DRIVING MAP

SALE NAME: MACGRUBER
AGREEMENT#: 30-088543
TOWNSHIP(S): T15R05W, T16R05W
TRUST(S): Common School and Indemnity(3), Capitol Grant(7)

REGION: Pacific Cascade Region
COUNTY(S): GRAYS HARBOR
ELEVATION RGE: 219-681



<ul style="list-style-type: none"> Timber Sale Unit Highways Haul Route Other Route Milepost Markers Distance Indicator Gate (PCP 1-1) 	<p><u>DRIVING DIRECTIONS:</u></p> <p>From US Highway 12 (milepost 35 - Oakville), turn South onto State Street and follow for 1.9 miles Road becomes South Bank Road Turn left onto Garrard Creek Road and follow for 0.1 miles Turn right onto the V-LINE (gate) and follow for 1.2 miles (Unit 3 ROW) Turn left onto the V-1000 and follow for 1.2 miles Unit 1: Turn left onto the V-1400 and follow for 0.5 miles Unit 2: Continue on the V-1000 for 0.5 miles</p>
--	---



TIMBER NOTICE OF SALE

SALE NAME: *FIR SURE*

AGREEMENT NO: 30-088182

AUCTION: June 18, 2013 starting at 10:00 a.m., **COUNTY:** King
South Puget Sound Region Office, Enumclaw, WA

SALE LOCATION: Sale located approximately 23 miles east of the town of Cumberland.

**PRODUCTS SOLD
AND SALE AREA:**

All timber bounded by white timber sale boundary tags and the 5472, 5473, 5474 and 5475 Roads, except those trees marked with blue paint or bounded out by yellow leave tree area tags and down timber existing more than 5 years from the day of sale in Unit #1; all timber bounded by white timber sale boundary tags and the 5476-1 Road, except those trees marked with blue paint or bounded out by yellow leave tree area tags and down timber existing more than 5 years from the day of sale in Unit #2; all timber bounded by orange right of way tags on part(s) of Sections 20, 28, 29 and 32 all in Township 21 North, Range 9 East, W.M., containing 149 acres, more or less.

CERTIFICATION: This sale is certified under the Sustainable Forestry Initiative® program Standard (cert no: BV-SFIS-US09000572) and FSC 100% raw materials under the Forest Stewardship Council® Standard (cert no: BV-FM/COC-080501).

ESTIMATED SALE VOLUMES AND QUALITY:

Species	Avg DBH	Ring Count	Total MBF	MBF by Grade								UT
				1P	2P	3P	SM	1S	2S	3S	4S	
Hemlock	14	6	2,290						161	1,715	414	
Silver fir	12.9		560						99	346	115	
Douglas fir	18.3	6	532						274	193	65	
Noble fir	16.9		126						87	8	31	
Red cedar	19		12								12	
Red alder	10.2		5								5	
Sale Total			3,525									

MINIMUM BID: \$494,000.00 **BID METHOD:** Sealed Bids

PERFORMANCE SECURITY: \$150,000.00 **SALE TYPE:** Lump Sum

EXPIRATION DATE: October 31, 2014 **ALLOCATION:** Export Restricted

BID DEPOSIT: \$49,400.00 or Bid Bond. Said deposit shall constitute an opening bid at the appraised price.

HARVEST METHOD: Cable and tracked ground based equipment, with feller-bunchers limited to sustained slopes of 35 percent or less and all other tracked ground based equipment limited to sustained slopes of 45 percent or less. Additionally, tracked skidders will only be allowed on primary skid trails where approved by the Contract Administrator.

Falling, yarding and timber haul will not be permitted on weekends or state recognized holidays, unless approved in writing by the Contract Administrator.

ROADS: 19.33 stations of required construction. 2.25 stations of required reconstruction. 66.53 stations of optional construction. 338.82 stations of required pre-haul maintenance. 468.19 stations of required post-haul maintenance. 8.82 stations of required

TIMBER NOTICE OF SALE

abandonment. 23.81 stations of decommissioning, if constructed. Cross section designs are available at the South Puget Sound Region office upon request. Purchaser maintenance on the 5470, 5470 Re-route, 5470 Re-route Shoo fly, 5472, 5473, 5474, 5475, 5476, 5476-1, 5476-2 and 5476-2A Roads and Spur 1. Designated maintenance on all other roads used.

Road construction and rock haul will not be permitted on weekends or state recognized holidays, unless approved in writing by the Contract Administrator.

ACREAGE DETERMINATION

CRUISE METHOD: Acreage was determined by traversing boundaries by GPS. Traverse GPS data files are available upon request by emailing audrey.mainwaring@dnr.wa.gov or calling Audrey Mainwaring at (360) 802-7001. Units #1 and #2 were cruised using a variable plot sample with a BAF of 46.9 on a 297x297 foot grid. Units #2a, #2b and RWSH were cruised using a variable plot sample with a BAF of 46.9 measured from the center of the right of way. Unit #2c was cruised using individual tree sampling. Unit #2d was 100 percent cruised. Unit RWRE was cruised using a variable plot sample with a BAF of 46.9 measured 380 feet from the center of the right of way.

FEES: \$46,706.00 is due on day of sale. \$9.00 per MBF is due upon removal. These are in addition to the bid price.

SPECIAL REMARKS: This sale may have a short operating season due to high elevation.

To access this timber sale you must go through the City of Tacoma's gate at mile marker 2.2 on the Headworks Road. All entrants must check in and out with the gate attendant at the Headworks Gate, show a copy of the timber sale prospectus, show valid driver's license and proof of insurance. The use of a CB is required while on the watershed mainline. A copy of the MOU between the State and City of Tacoma referenced in clause G-400 is available upon request from the South Puget Sound Region office.

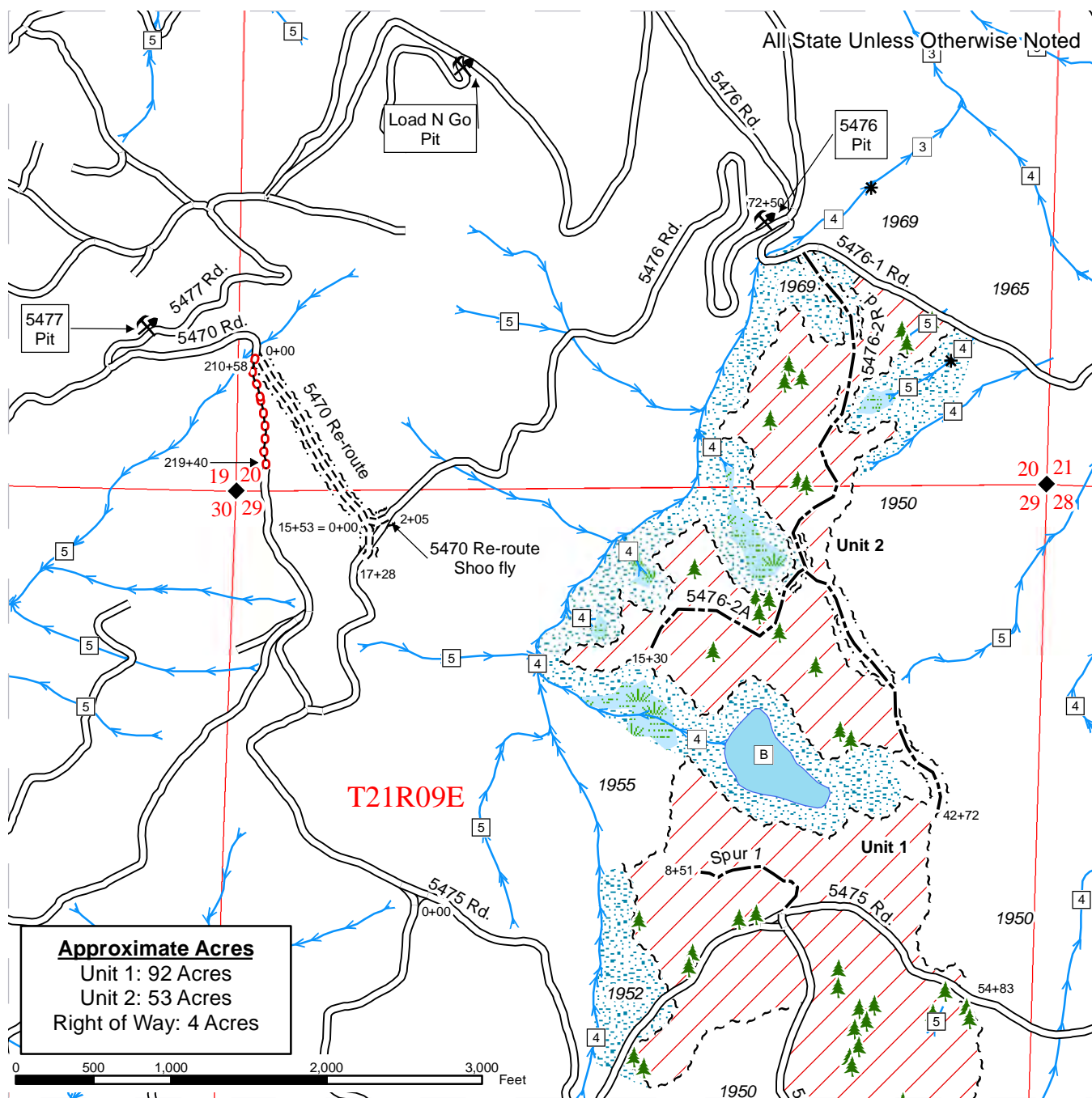
Road abandonment on the 5470 Road from station 210+58 to 219+40 must be completed by September 30, 2013.

Twenty foot extension of a 81" x 59" pipe arch required on the 5470 Road, per the Road Plan.

TIMBER SALE MAP

SALE NAME: FIR SURE
AGREEMENT#: 30-088182
TOWNSHIP(S): T21R09E
TRUST(S): Common School and Indemnity(3)

REGION: South Puget Sound Region
COUNTY(S): KING
ELEVATION RGE: 2670-3091 ft.

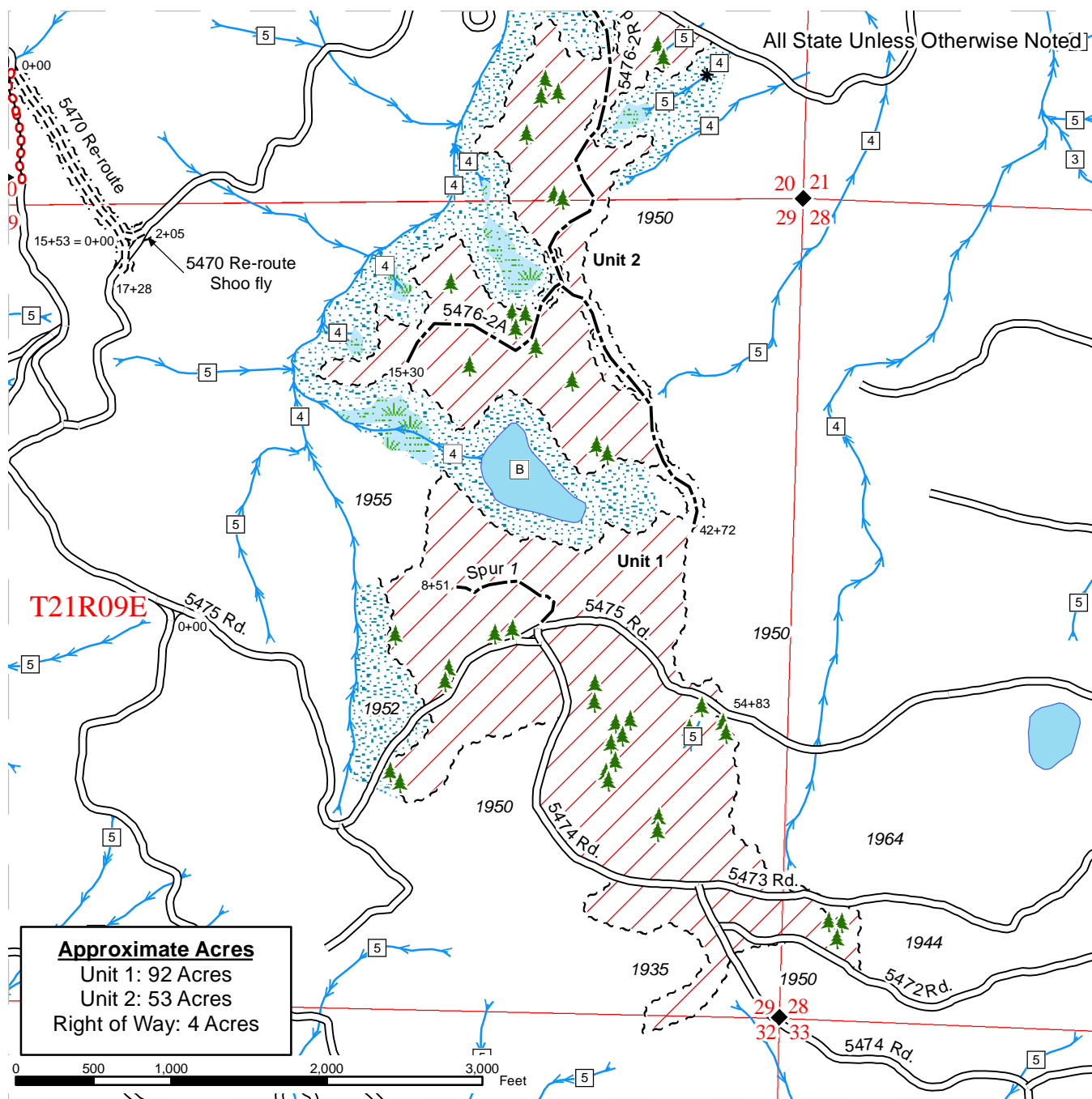


Timber Sale Area	Optional Construction	Monumented Corners
Forested Wetland Area	Required Construction	Leave Trees - marked with yellow 'Leave Tree Area tags or blue paint
RMZ/WMZ Area	Required Abandonment	Rock Pit
White 'Timber Sale Boundary' Tags	Open Water	DNR Managed Lands
Reprod	Streams	Public Land Survey Sections
Orange 'Right of Way' Tags	Stream Type	
Existing Roads	Stream Type Break	

TIMBER SALE MAP

SALE NAME: FIR SURE
AGREEMENT#: 30-088182
TOWNSHIP(S): T21R09E
TRUST(S): Common School and Indemnity(3)

REGION: South Puget Sound Region
COUNTY(S): KING
ELEVATION RGE: 2670-3091 ft.

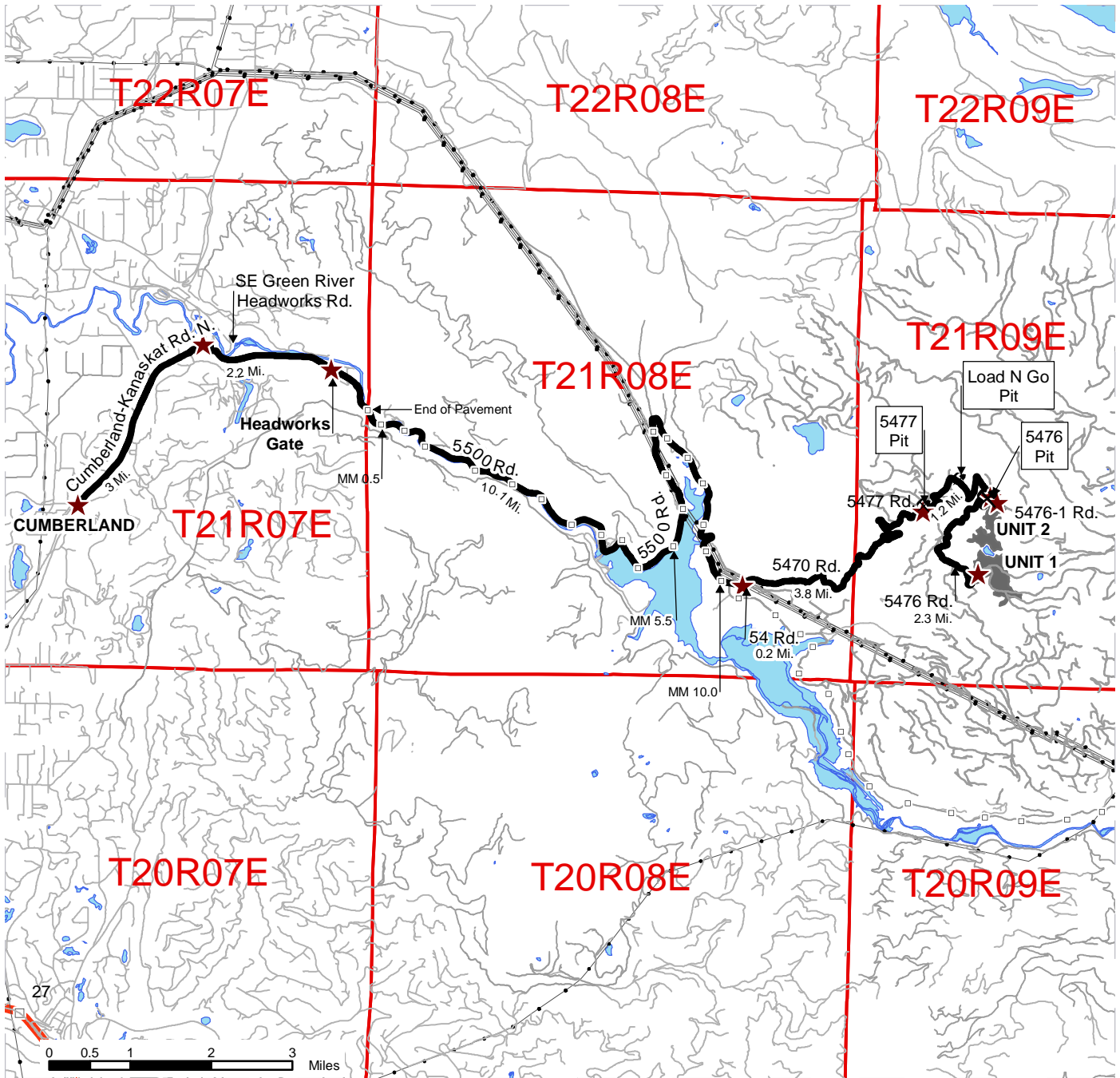


Timber Sale Area	Optional Construction	Monumented Corners
Forested Wetland Area	Required Construction	Leave Trees - marked with yellow 'Leave Tree Area tags or blue paint
RMZ/WMZ Area	Required Abandonment	Rock Pit
White 'Timber Sale Boundary' Tags	Open Water	DNR Managed Lands
Reprod	Streams	Public Land Survey Sections
Orange 'Right of Way' Tags	Stream Type	
Existing Roads	Stream Type Break	

DRIVING MAP

SALE NAME: FIR SURE
 AGREEMENT#: 30-088182
 TOWNSHIP(S): T21R09E
 TRUST(S): Common School and Indemnity(3)

REGION: South Puget Sound Region
 COUNTY(S): KING
 ELEVATION RGE: 2670-3091 ft.



- Timber Sale Unit
- Open Water
- Existing Roads
- Viewing Route
- BPA Transmission Lines
- Distance Indicator
- Rock Pit
- Mile Markers

DRIVING DIRECTIONS:

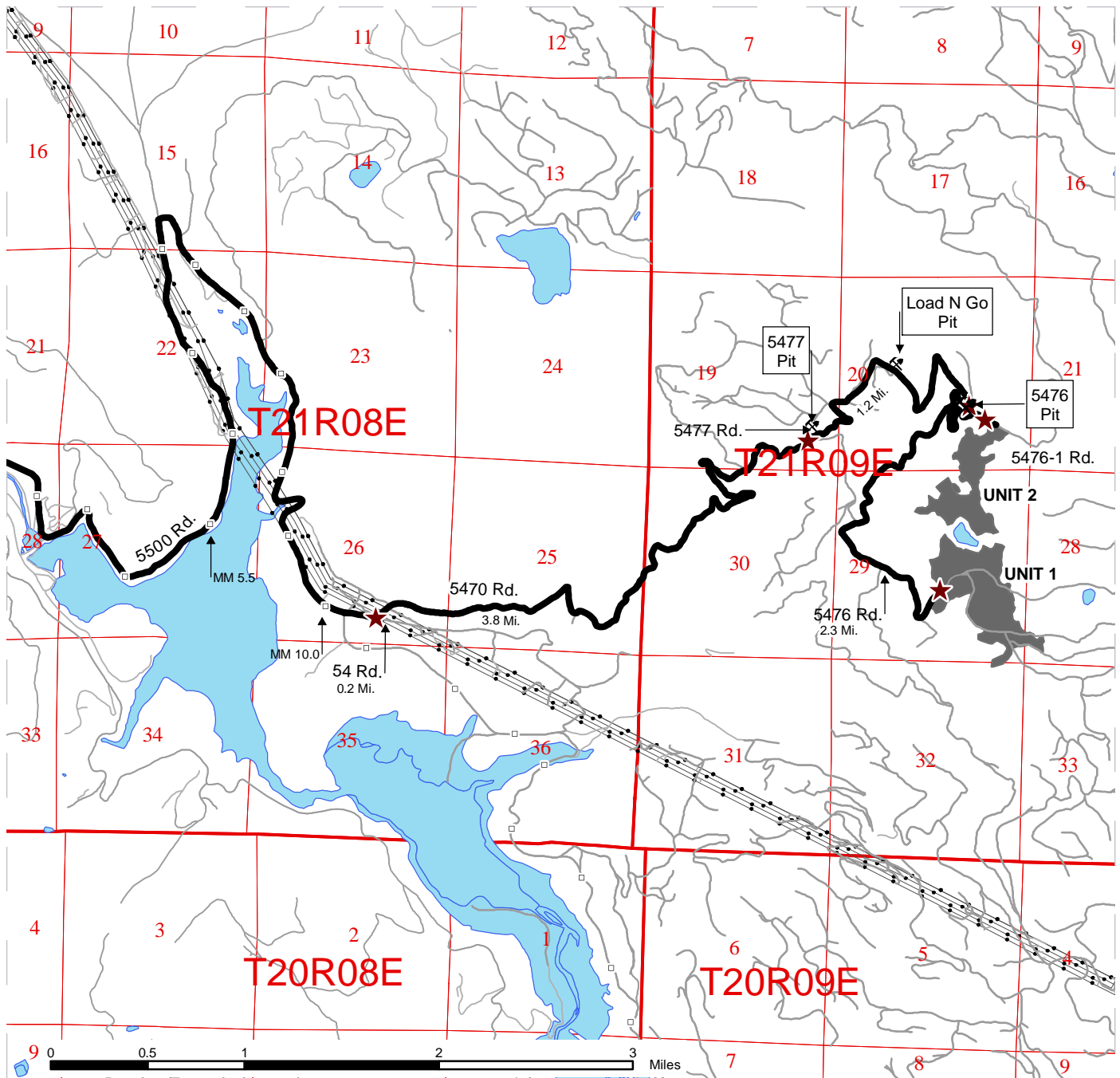
From Cumberland, follow the Cumberland-Kanaskat Road north toward Ravensdale for approximately 3 miles. Turn right onto the SE Green River Headworks Road for 2.2 miles. Continue 0.75 miles from the manned gate until the pavement ends and the road name changes to the 5500 Road. Travel approximately 10.0 miles and continue straight onto the 54 Road. Continue on the 54 Road for approximately 0.1 miles and veer left on the 5470 Road. Continue on the 5470 Road for approximately 3.8 miles and stay to the left on the 5477 Road. Continue on the 5477 Road for approximately 0.5 miles and veer left onto the 5476 Road. Continue on the 5476 road for approximately 1.2 miles and veer left onto the 5476-1 Road. Continue on the 5476-1 Road for approximately 0.2 miles and turn right at the orange pin flags (proposed 5476-2 Road). Follow orange pin flags for approximately 0.1 miles to the start of Unit 2. Go back out to the intersection of the 5476 Road and continue on the 5476 Road for approximately 1.8 miles and stay left onto the 5470 Road. Continue approximately 0.2 miles and stay left onto the 5475 Road. Continue for approximately 0.3 miles to the start of Unit 1.



DRIVING MAP

SALE NAME: FIR SURE
AGREEMENT#: 30-088182
TOWNSHIP(S): T21R09E
TRUST(S): Common School and Indemnity(3)

REGION: South Puget Sound Region
COUNTY(S): KING
ELEVATION RGE: 2670-3091 ft.



- Timber Sale Unit
- Open Water
- Existing Roads
- Viewing Route
- BPA Transmission Lines
- Distance Indicator
- Rock Pit
- Mile Markers

DRIVING DIRECTIONS:

From Cumberland, follow the Cumberland-Kanaskat Road north toward Ravensdale for approximately 3 miles. Turn right onto the SE Green River Headworks Road for 2.2 miles. Continue 0.75 miles from the manned gate until the pavement ends and the road name changes to the 5500 Road. Travel approximately 10.0 miles and continue straight onto the 54 Road. Continue on the 54 Road for approximately 0.1 miles and veer left on the 5470 Road. Continue on the 5470 Road for approximately 3.8 miles and stay to the left on the 5477 Road. Continue on the 5477 Road for approximately 0.5 miles and veer left onto the 5476 Road. Continue on the 5476 road for approximately 1.2 miles and veer left onto the 5476-1 Road. Continue on the 5476-1 Road for approximately 0.2 miles and turn right at the orange pin flags (proposed 5476-2 Road). Follow orange pin flags for approximately 0.1 miles to the start of Unit 2. Go back out to the intersection of the 5476 Road and continue on the 5476 Road for approximately 1.8 miles and stay left onto the 5470 Road. Continue approximately 0.2 miles and stay left onto the 5475 Road. Continue for approximately 0.3 miles to the start of Unit 1.



**TIMBER NOTICE OF SALE****SALE NAME:** *Walker Sorts***AGREEMENT NOS:** *30-089241 - 30-089252***AUCTION:** June 20, 2013, starting at 10:00 a.m.,
Pacific Cascade Region Office, Castle Rock, WA**COUNTY:** Pacific**SALE LOCATION:** Sale located approximately 6 miles southeast of Menlo.**PRODUCTS SOLD
AND SALE AREA:**

All delivered timber, except leave trees tagged out with yellow Leave Tree Area boundary tags, leave trees marked with blue paint, and pre-existing stumps, bounded by the following: Timber Sale Boundary tags, reprod, the BPA powerline Right-of-Way, and the P&E Mainline and P&E 100 roads in Unit 1; Timber Sale Boundary tags, reprod, and the P&E 1400 and P&E 1456 roads in Unit 2. All delivered timber bounded by Right Of Way Boundary tags, meeting the specifications described below; on parts of Sections 14, 15 and 29, Township 13 North, Range 7 West, W.M., containing 70 acres, more or less.

MINIMUM BID AND ESTIMATED LOG SORT VOLUMES:

Agreement #	Sort #	Species and Sort Specifications	Avg Log Length	Estimated Volume			Minimum Bid Delivered Prices		Total Appraised Value	Bid Deposit
				Mbf	Tons per Mbf	Tons	\$/mbf	\$/Ton		
30-089241	1	DF Sawlogs 6"-11" dib	26'	235	6.8	1,598	\$600.00		\$141,000.00	\$14,100.00
30-089242	2	DF Sawlogs 12"-19" dib	28'	843	5.3	4,468	\$625.00		\$526,880.00	\$52,688.00
30-089243	3	DF Sawlogs 20"+ dib	28'	1,147	4.6	5,276	\$600.00		\$688,200.00	\$68,820.00
30-089244	4	DF HQ 12"+ dib	28	511	6.6	3,373	\$650.00		\$332,150.00	\$33,215.00
30-089245	5	WW Sawlogs 6"-11" dib	26'	167	6.6	1,102	\$525.00		\$87,680.00	\$8,768.00
30-089246	6	WW Sawlogs 12"+ dib	28'	588	5.1	2,999	\$550.00		\$323,400.00	\$32,340.00
30-089247	7	RC Sawlogs 5"+ dib	26'	38	7.2	274	\$950.00		\$36,100.00	\$3,610.00
30-089248	8A	RA Sawlogs 6"-11" dib	26'	81	7.2	583	\$625.00		\$50,630.00	\$5,063.00
	8B	MA Sawlogs 8"+ dib	22'	7	7.0	49	\$425.00 (fixed)		\$2,980.00	\$298.00
30-089250	9	RA Sawlogs 12"+ dib	26'	105	6.8	714	\$660.00		\$69,300.00	\$6,930.00
30-089251	10	Conifer Pulp 2"+ dib		77	9.0	693		\$25.00	\$17,330.00	\$1,733.00
30-089252	11	Hardwood Pulp 2"+ dib		29	9.0	261		\$28.00	\$7,310.00	\$731.00
				3,828		21,390			\$2,282,960.00	\$228,296.00

CERTIFICATION: This sale is certified under the Sustainable Forestry Initiative Standard (cert no: BV-SFIS-US09000572)**BID METHOD:** Sealed Bids**UNIT OF MEASURE:** MBF scale/Tonnage scale**EXPIRATION DATE:** October 31, 2013**ALLOCATION:** Export Restricted**PAYMENT****SECURITY:** To be determined by the State as described in Clause P-041 of the Purchaser's Contract.

TIMBER NOTICE OF SALE

BIDDING

PROCEDURES:

A separate sealed bid and envelope must be submitted for each log sort. Prospective Purchasers may bid on any or all log sorts. On the day of sale the Purchaser must bring their bid deposit up to 10% of their total bid price. Complete bidding procedures and auction information may be obtained from the Pacific Cascade Region Office in Castle Rock, WA. Phone number (360) 577-2025.

TIMBER EXCISE

TAX:

Purchaser must pay the forest excise taxes associated with the log sorts delivered to them. The tax rate for this sale is 4.2%. Taxable Stumpage = Total Delivered Value – (Harvest Cost + Estimated Haul Cost + ARRF). For more information contact the Department of Revenue, Forest Tax Section at 1-800-548-8829.

Use the following rates for estimating taxable stumpage: Harvest Cost =
[Insert estimated harvest cost \$/mbf or ton here] for sorts 1 - 9, and \$8.00 per ton for sorts 10 and 11).

Hauling Services Payment Rate per Ton
= (Base Rate + Mileage Rate) x (Contractor's hauling bid factor)

Base Rate = \$2.35 per ton

Mileage Rate = ((\$0.16 x C miles) + (\$0.11 x A miles)) x Fuel Index Factor

ARRF = \$22.25 per mbf for Sorts 1 – 11. There are no ARRF fees for Sorts 12 and 13.

CONFIRMATION:

Each sort is subject to confirmation following auction. Sorts will not be confirmed until at least 10 days after auction. Final contract award is contingent upon the State's haul cost analysis. Actual haul route may vary and is subject to change at the State's discretion.

SPECIAL REMARKS:

The successful Purchaser(s) will be required to purchase logs from the sale area upon delivery to their location specified in the bid submitted. Logs will be delivered to the Purchaser's delivery location by the State's contract harvester. Purchaser is responsible for weighing and scaling costs. All tonnage loads will be weighed and all mbf loads will be scaled at State approved locations. The State reserves the right to determine where logs are authorized to be scaled and weighed.

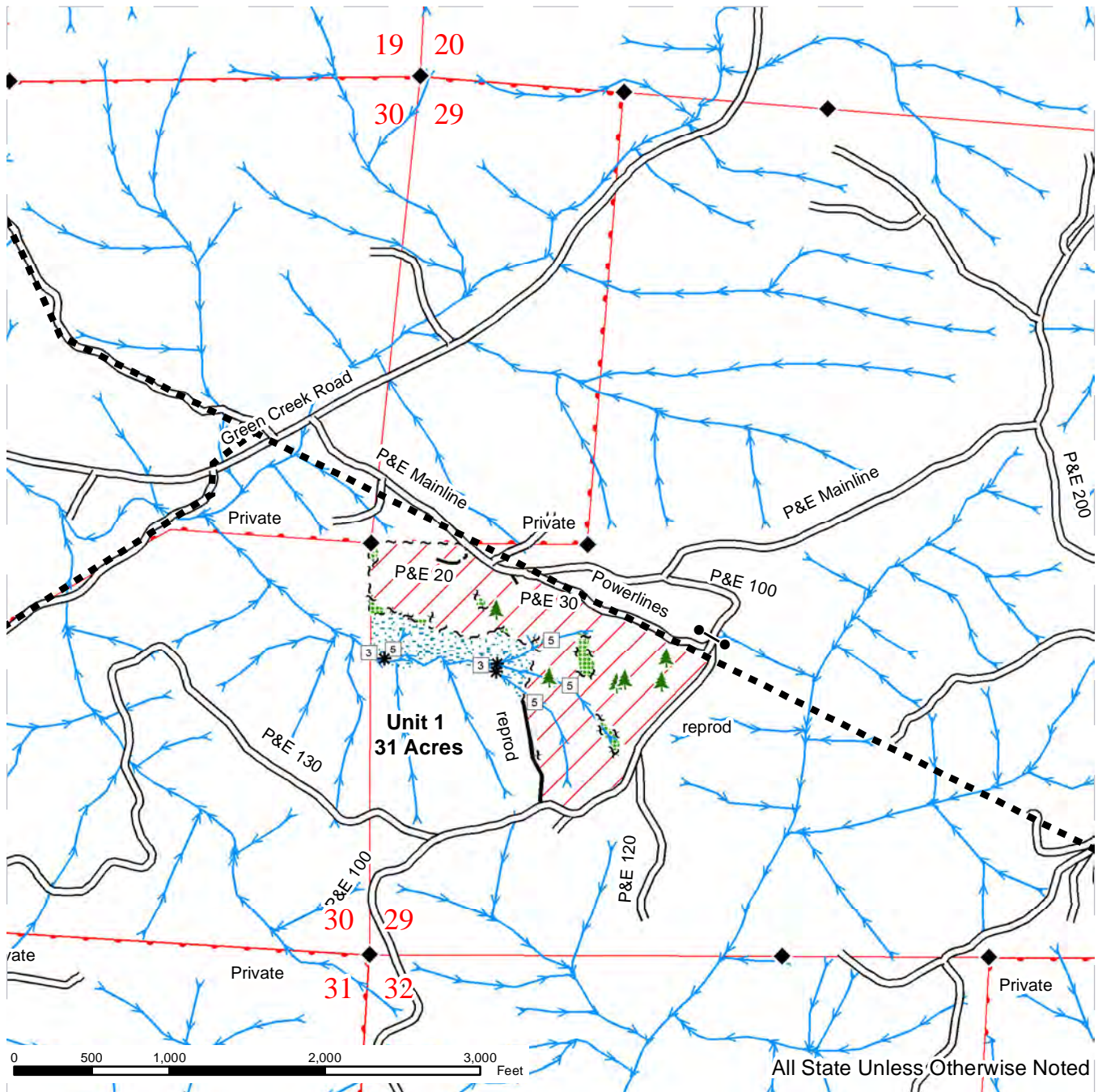
Timing restrictions will be implemented in the southeast portion of Unit 2 (approximately 1 acre) due to wildlife restrictions, as shown on the Timber Sale Map and Logging Plan Map. Heavy equipment will be restricted from operating one hour before to two hours after official sunrise and one hour before to one hour after official sunset between April 1 and August 31. See WAC 222-30-050, WAC 222-30-060 and WAC 222-70-070.

For more information regarding this log sort sale visit our web site:
<http://www.dnr.wa.gov/BusinessPermits/Topics/AppraisalPackets/Pages/Home.aspx>. If you have questions call Marcus Johns at the Pacific Cascade Region office at (360) 577-2025 or Steve Teitzel at the Product Sales and Leasing Division Office in Olympia at (360) 902-1741.

TIMBER SALE MAP

SALE NAME: WALKER SORTS
AGREEMENT#: 30-089240
TOWNSHIP(S): T13R07W
TRUST(S): State Forest Transfer(1), Normal School(8)

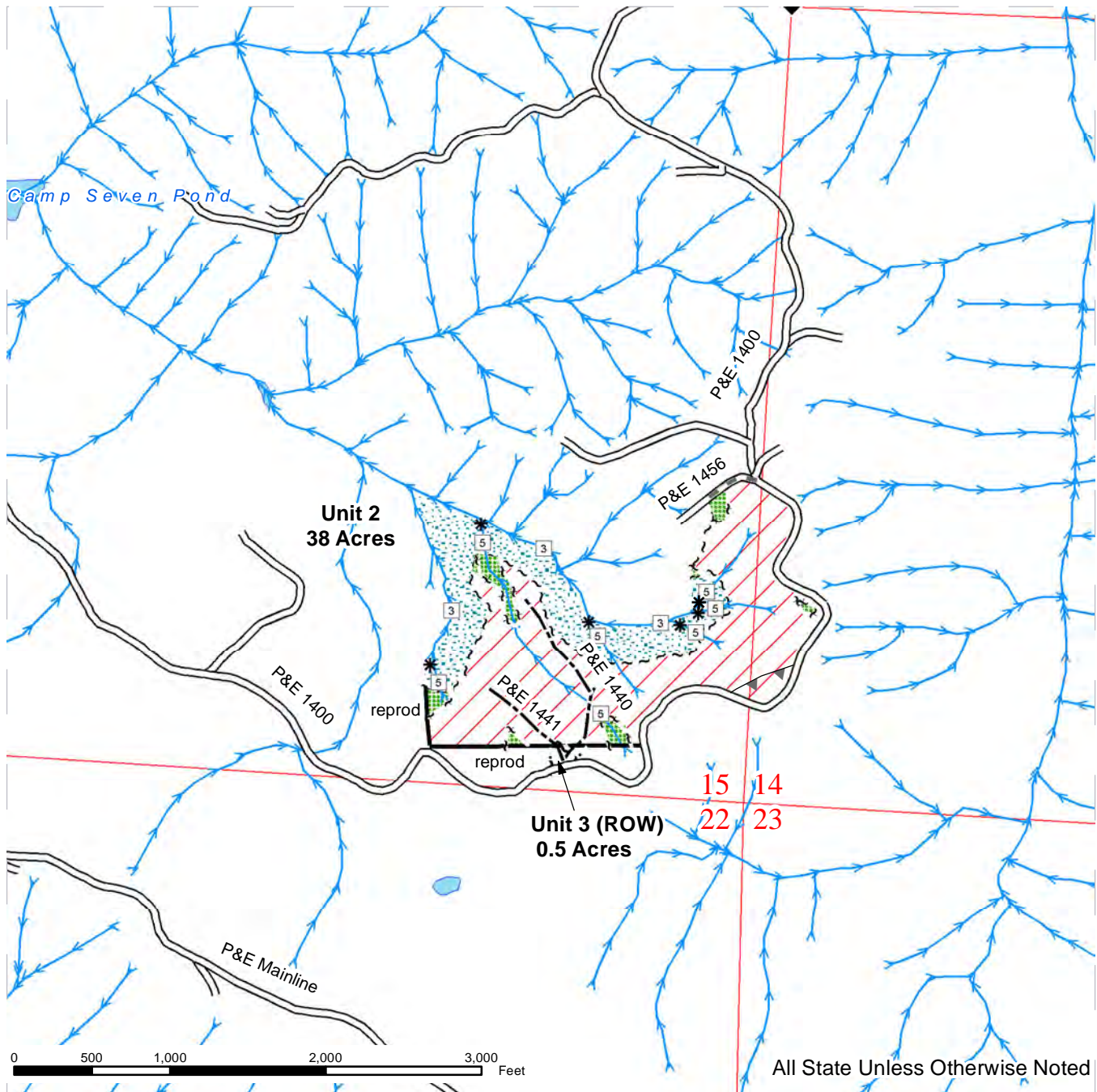
REGION: Pacific Cascade Region
COUNTY(S): PACIFIC
ELEVATION RGE: 234-839



TIMBER SALE MAP

SALE NAME: WALKER SORTS
AGREEMENT#: 30-089240
TOWNSHIP(S): T13R07W
TRUST(S): State Forest Transfer(1), Normal School(8)

REGION: Pacific Cascade Region
COUNTY(S): PACIFIC
ELEVATION RGE: 234-839



- Sale Area
- Leave Tree Area
- Riparian Mgt Zone
- Sale Boundry Tags
- Leave Tree Tags
- Right of Way Boundary Tags

- Existing Road
- Optional Construction
- Pre-Haul Maintenance
- Streams
- Stream Type
- Stream Type Break

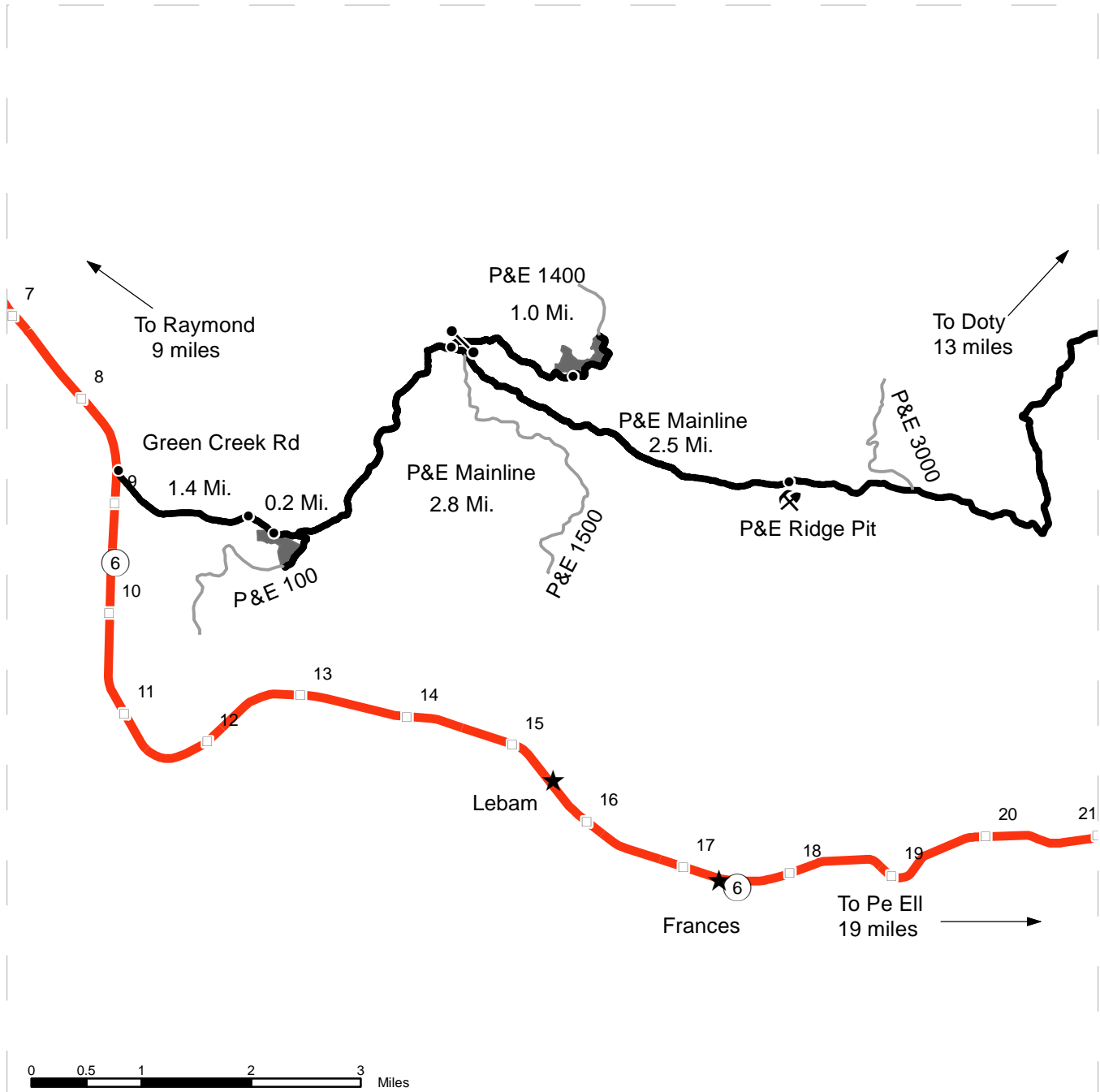
- Leave Trees
- Gate (PCP 1-1)
- Monumented Corners
- Timing Restriction Area



DRIVING MAP

SALE NAME: WALKER SORTS
AGREEMENT#: 30-089240
TOWNSHIP(S): T13R07W
TRUST(S): State Forest Transfer(1), Normal School(8)

REGION: Pacific Cascade Region
COUNTY(S): PACIFIC
ELEVATION RGE: 234-839



Timber Sale Unit Highway Haul Route Other Routes Milepost Marker Distance Indicator Existing Rock Pit Gate (PCP 1-1)	DRIVING DIRECTIONS: From State Route 6 (milepost 9), turn east onto Green Creek Road and follow for 1.4 miles Turn right onto the P&E Mainline and follow for 0.2 miles to Unit 1 (on right) Continue on the P&E Mainline for 2.8 miles Turn left onto the P&E-1400 (gate) and follow for 1.0 miles to Unit 2 (on left)
---	--



TIMBER NOTICE OF SALE

SALE NAME: *PYRAMID PASS Sorts*

AGREEMENT NO: *30-088196 - 30-088205*

AUCTION: June 18, 2013 starting at 10:00 a.m.,
Northeast Region Office, Colville, WA.

COUNTY: PEND OREILLE

SALE LOCATION: Sale located approximately 24 miles northeast of Usk, WA.

**PRODUCTS SOLD
AND SALE AREA:**

All products sold on a delivered log sort basis. All green conifer species not banded with blue paint bounded by white timber sale boundary tags and red ribbon in Units #1, #2, #3, #4, #5, #6, and #8 meeting the specifications described below; all green conifer species not banded with purple paint bounded by white timber sale boundary tags and red ribbon in Unit #7 meeting the specifications described below; all western red cedar poles banded with orange paint bounded by blue Special Management tags and red ribbon in Units #2, #5 and #8 meeting the specifications described below; and all timber bounded by right of way boundary tags meeting the specifications described below; on parts of Sections 24 and 26 in Township 35 North, Range 44 East and Sections 18 and 20 in Township 35 North, Range 45 East, W.M., containing 470 acres, more or less.

MINIMUM BID AND ESTIMATED LOG SORT VOLUMES:

Agreement #	Sort #	Species and Sort Specifications	Average Log Length	Estimated Volume		Minimum Bid Delivered Prices		Total Appraised Value	Bid Deposit
				mbf	Tons	\$/mbf	\$/Ton		
30-088196	1	DF/WL Sawlogs/Peelers 7-10" dib	NA	1,876	11,256	NA	\$70.00	\$787,920.00	\$78,792.00
30-088197	2	DF/WL Sawlogs/Peelers 11"+ dib	NA	1,797	8,985	NA	\$80.00	718,800.00	\$71,880.00
30-088198	3	PP Sawlogs 6-10" dib	NA	67	436	NA	\$35.00	\$15,260.00	\$1,526.00
30-088199	4	PP Sawlogs 11" + dib	NA	156	811	NA	\$69.00	\$55,960.00	\$5,596.00
30-088200	5	LP/GF/WH/ES/AF & non-chuckable DF/WL Sawlogs 7-10" dib	NA	908	5,630	NA	\$65.00	\$365,950.00	\$36,595.00
30-088201	6	LP/GF/WH/ES/AF & non-chuckable DF/WL Sawlogs 11" + dib	NA	682	4,297	NA	\$65.00	\$279,310.00	\$27,931.00
30-088202	7	WRC Sawlogs 5"+ dib	NA	519	2,284	NA	\$140.00	\$319,760.00	\$31,976.00
30-088203	8	WRC Poles Class 6 or better 35'+	NA	105	462	\$900.00	NA	\$94,500.00	\$9,450.00

TIMBER NOTICE OF SALE

MINIMUM BID AND ESTIMATED LOG SORT VOLUMES:

Agreement #	Sort #	Species and Sort Specifications	Average Log Length	Estimated Volume		Minimum Bid Delivered Prices		Total Appraised Value	Bid Deposit
				mbf	Tons	\$/mbf	\$/Ton		
30-088204	9	All conifer species except PP and WRC Chip & Saw 5-6" dib	NA	1,255	8,032	NA	\$50.00	\$401,600.00	\$40,160.00
30-088205	10	All conifer species except WRC Utility 2"+ dib	NA	997	8,973	NA	\$25.00	\$224,330.00	\$22,433.00
Totals				8,362	51,166			\$3,263,390.00	

CERTIFICATION: This sale is certified under the Sustainable Forestry Initiative Standard (cert no: BV-SFIS-US09000572)

BID METHOD: Sealed Bids

UNIT OF MEASURE: MBF scale/Tonnage scale

EXPIRATION DATE: February 28, 2014

ALLOCATION: Export Restricted

**PAYMENT
SECURITY:**

To be determined by the State as described in Clause P-041 of the Purchaser's Contract.

**BIDDING
PROCEDURES:**

A separate sealed bid and envelope must be submitted for each log sort. Prospective Purchasers may bid on any or all log sorts. On the day of sale the Purchaser must bring their bid deposit up to 10% of their total bid price. Complete bidding procedures and auction information may be obtained from the Northeast Region Office in Colville, WA. Phone number (509) 684-7474.

**TIMBER EXCISE
TAX:**

Purchaser must pay the forest excise taxes associated with the log sorts delivered to them. The tax rate for this sale is 4.2%. Taxable Stumpage = Total Delivered Value – (Harvest Cost + Estimated Haul Cost + ARRF). For more information contact the Department of Revenue, Forest Tax Section at 1-800-548-8849.

Use the following rates for estimating taxable stumpage: Harvest Cost = \$24.00/ton for sorts 1, 2, 3, 4, 5, 6, 7 and 9, \$29.00/ton for sort 8 and \$13 for sort 10). -
Hauling Services Payment Rate per Ton)
= (Base Rate + Mileage Rate) x (Contractor's hauling bid factor)

Base Rate = \$2.35 per ton

Mileage Rate = ((\$0.16 x C miles) + (\$0.11 x A miles)) x Fuel Index Factor

ARRF = \$22.25 per mbf.

TIMBER NOTICE OF SALE

CONFIRMATION: Each sort is subject to confirmation following auction. Sorts will not be confirmed until at least 10 days after auction. Final contract award is contingent upon the State's haul cost analysis. Actual haul route may vary and is subject to change at the State's discretion.

SPECIAL REMARKS: The successful Purchaser(s) will be required to purchase logs from the sale area upon delivery to their location specified in the bid submitted. Logs will be delivered to the Purchaser's delivery location by the State's contract harvester. Purchaser is responsible for weighing and scaling costs. All tonnage loads will be weighed and all mbf loads will be scaled at State approved locations. The State reserves the right to determine where logs are authorized to be scaled and weighed. Locked gates restricts access, contact the Northeast Region Office at (509) 684-7474 for access.

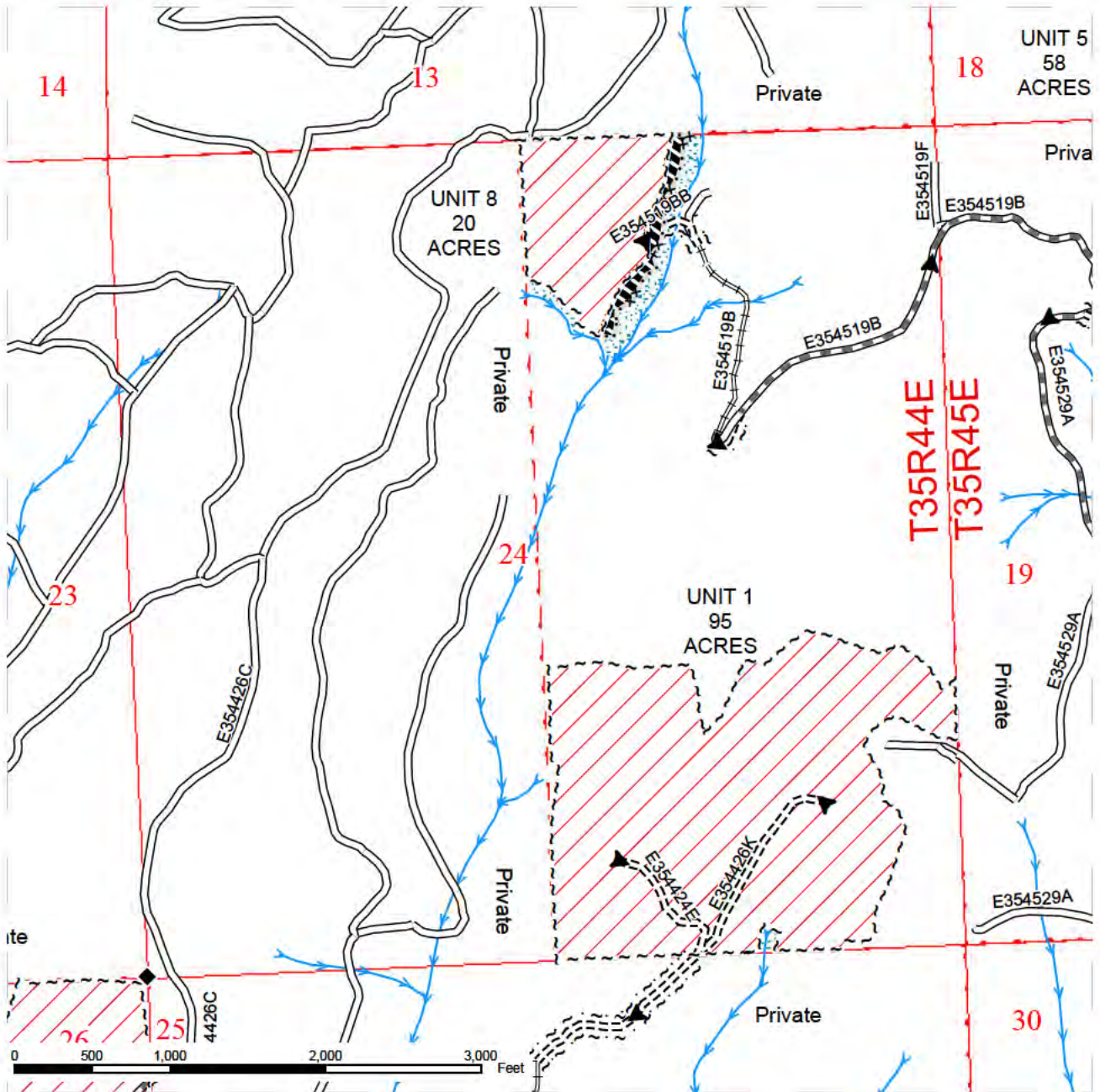
For more information regarding this log sort sale visit our web site:

<http://www.dnr.wa.gov/BusinessPermits/Topics/AppraisalPackets/Pages/Home.aspx>. If you have questions call Rob Hechinger at the Northeast Region office at (509) 684-3022 or Steve Teitzel at the Marketing and Leasing Division Office in Olympia at (360) 902-1741.

TIMBER SALE MAP

SALE NAME: PYRAMID PASS SORTS
 AGREEMENT#: 30-087965
 TOWNSHIP(S): T35R44E, T35R45E
 TRUST(S): Common School and Indemnity(3)

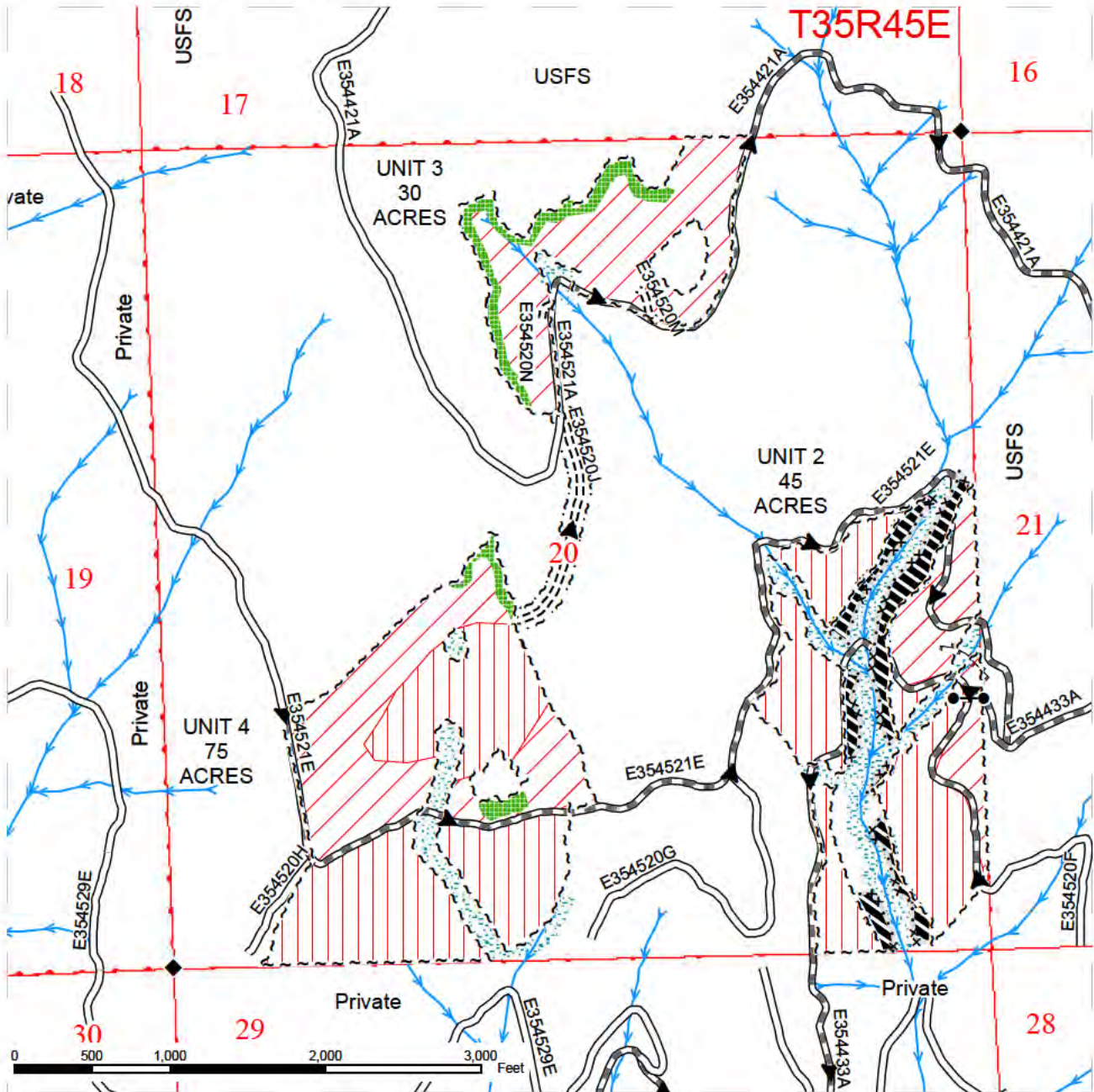
REGION: Northeast Region
 COUNTY(S): PEND OREILLE
 ELEVATION RGE: 3211-5608



TIMBER SALE MAP

SALE NAME: PYRAMID PASS SORTS
AGREEMENT#: 30-087965
TOWNSHIP(S): T35R44E, T35R45E
TRUST(S): Common School and Indemnity(3)

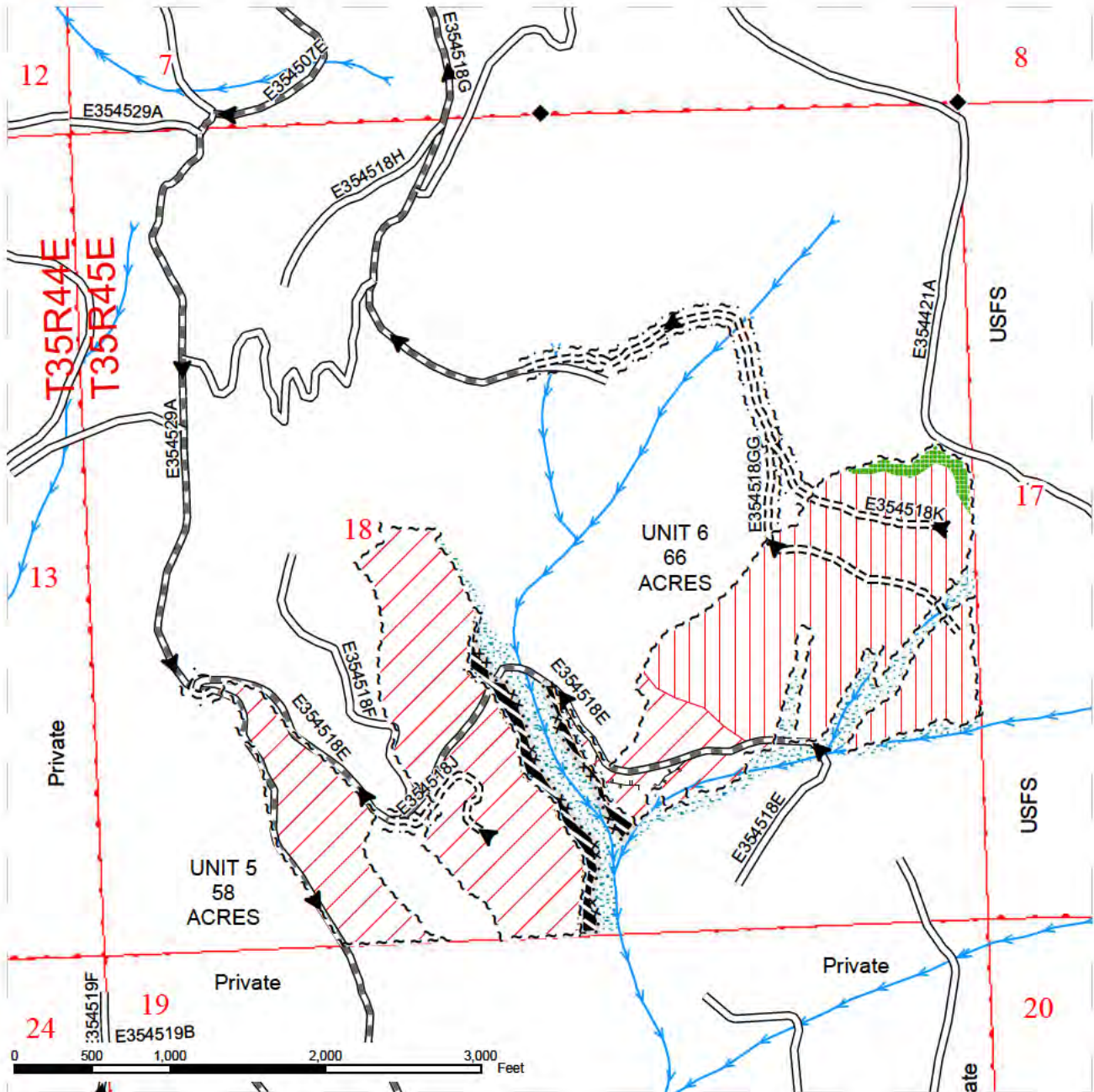
REGION: Northeast Region
COUNTY(S): PEND OREILLE
ELEVATION RGE: 3211-5608



TIMBER SALE MAP

SALE NAME: PYRAMID PASS SORTS
 AGREEMENT#: 30-087965
 TOWNSHIP(S): T35R44E, T35R45E
 TRUST(S): Common School and Indemnity(3)

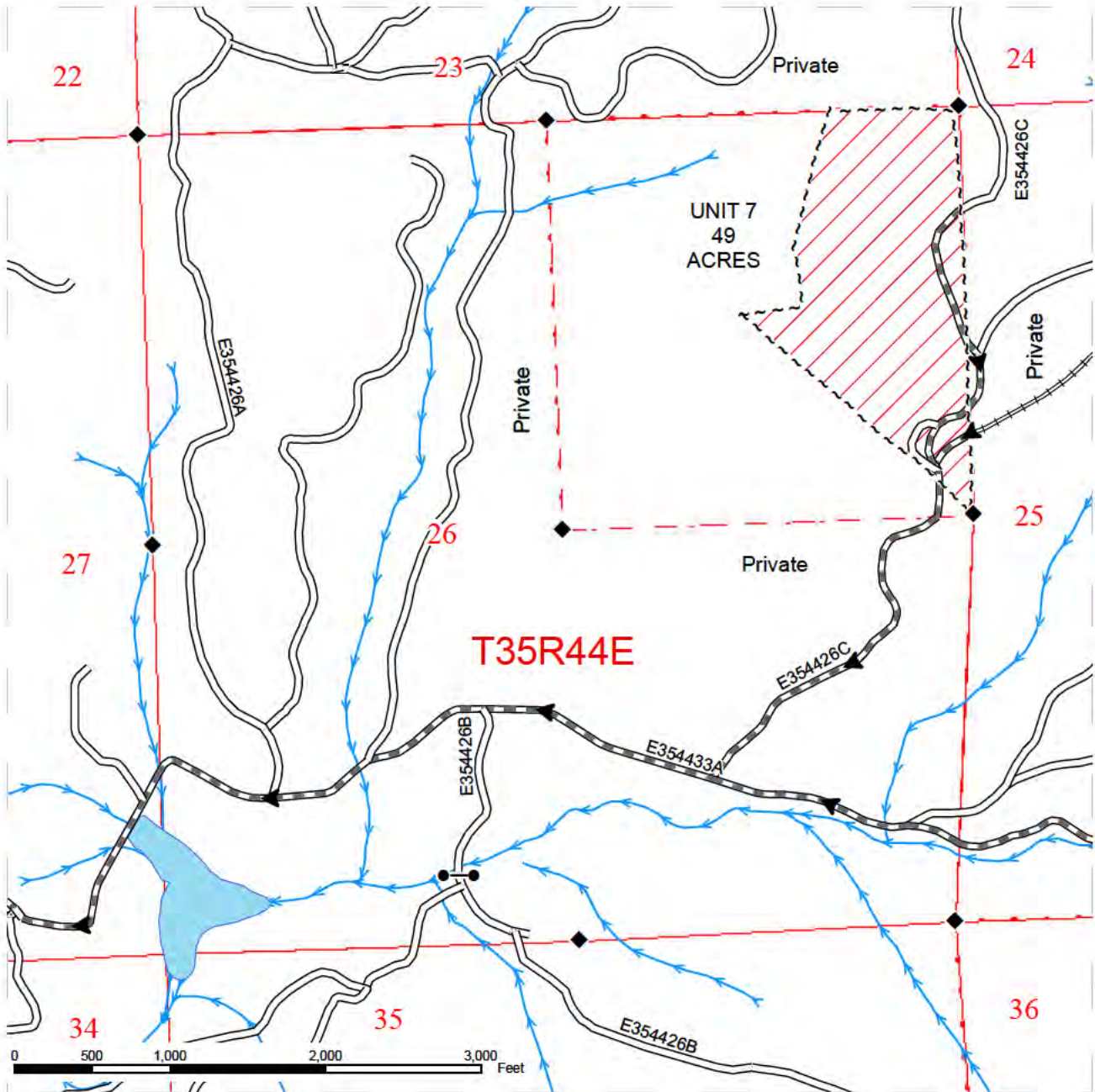
REGION: Northeast Region
 COUNTY(S): PEND OREILLE
 ELEVATION RGE: 3211-5608



TIMBER SALE MAP

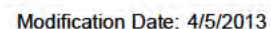
SALE NAME: PYRAMID PASS SORTS
 AGREEMENT#: 30-087965
 TOWNSHIP(S): T35R44E, T35R45E
 TRUST(S): Common School and Indemnity(3)

REGION: Northeast Region
 COUNTY(S): PEND OREILLE
 ELEVATION RGE: 3211-5608



SALE NAME: PYRAMID PASS SORTS
AGREEMENT#: 30-087965
TOWNSHIP(S): T35R44E, T35R45E
TRUST(S): Common School and Indemnity(3)

REGION: Northeast Region
COUNTY(S): PEND OREILLE
ELEVATION RGE: 3211-5608



TIMBER NOTICE OF SALE

SALE NAME: MUDDY MADNESS

AGREEMENT NO: 30-089223

AUCTION: June 18, 2013 starting at 10:00 a.m.,
Northeast Region Office, Colville, WA.

COUNTY: Pend Oreille

SALE LOCATION: Sale located approximately 35 miles Northeast of Colville, WA.

**PRODUCTS SOLD
AND SALE AREA:**

All green conifer species not banded with blue paint in Units #1, #2, #3, #4, #5, #6, and #7 bounded by white timber sale boundary tags and pink ribbon; all standing dead timber, except leaving two standing wildlife reserve trees per acre which meet Forest Practices requirements unless they are a safety hazard by Labor and Industries standards, in Units #1, #2, #3, #4, #5, #6, and #7 bounded by white timber sale boundary tags and pink ribbon; and all timber bounded by right of way boundary tags, on part(s) of Sections 7, 8, 16, 17, 18, 20 and 21 all in Township 37 North, Range 42 East, Sections 36 all in Township 38 North, Range 42 East, W.M., containing 410 acres, more or less.

CERTIFICATION: This sale is certified under the Sustainable Forestry Initiative® program Standard (cert no: BV-SFIS-US09000572)

ESTIMATED SALE VOLUMES AND QUALITY:

Species	Avg DBH	Ring Count	Total MBF	MBF by Grade									
				P	SM	1S	2S	3S	4S	5S	6S	UT	
Larch	12.2		3,211				454	1,983	586				186
Lodgepole	10.1		2,056					962	820				273
Douglas fir	11.1		565				87	306	113				59
Hemlock	8		412					169	210				33
Red cedar	10.5		375					186	189				
Spruce	10.8		294					210	69				15
Grand fir	10.9		179				24	89	56				10
White pine	9		145					95	41				9
Other	12		111										111
Alpine fir	9.2		69					24	43				3
Ponderosa pine	11.5		4							4			
Sale Total			7,421										

MINIMUM BID: \$1,172,000.00

BID METHOD: Sealed Bids

**PERFORMANCE
SECURITY:**

\$100,000.00

SALE TYPE: Lump Sum

EXPIRATION DATE: July 31, 2015

ALLOCATION: Export Restricted

BID DEPOSIT: \$117,200.00 or Bid Bond. Said deposit shall constitute an opening bid at the appraised price.

HARVEST METHOD: Forwarder, Rubber tired skidder, Track skidder and Cable. Falling and Yarding will not be permitted from March 1 to June 1 unless authorized in writing by the Contract Administrator.

ROADS: 182.83 stations of required construction. 10.77 stations of required reconstruction. 483.12 stations of road maintenance. 21.90 stations of road decommission. Purchaser is responsible for transportation and installation of State supplied bottomless arch pipe and

TIMBER NOTICE OF SALE

bridge. Road construction will not be permitted from November 15 to May 31 unless authorized in writing by the Contract Administrator. The hauling of forest products will not be permitted from March 1 to June 1 unless authorized in writing by the Contract Administrator.

ACREAGE DETERMINATION

CRUISE METHOD: Acreage determined using GPS methods. Acreage shown above is net harvest acres in harvest units and external right of ways. There are 413 gross acres which include other existing road right of ways. Ponderosa pine: 8.0 to 17.5 inches DBH has minimum top of 6 inch dob. All other species: 6.0 to 17.5 inches DBH has minimum top of 5 inch dob. All species 17.6 inches and greater DBH measured height to 40% of dob at 16 feet or a 6 inch top whichever is greater. Firewood (denoted as "other" in the species list : Douglas-fir and western larch. 8.0 inches and up DBH has a minimum top of 6 inches dob and a minimum length of 16 feet. Utility Wood: Comprised of non-board foot volume and volume below the minimum top diameter of 5.0 inches or 40% of dob at 16 feet to a minimum of a 2.6 inch top.

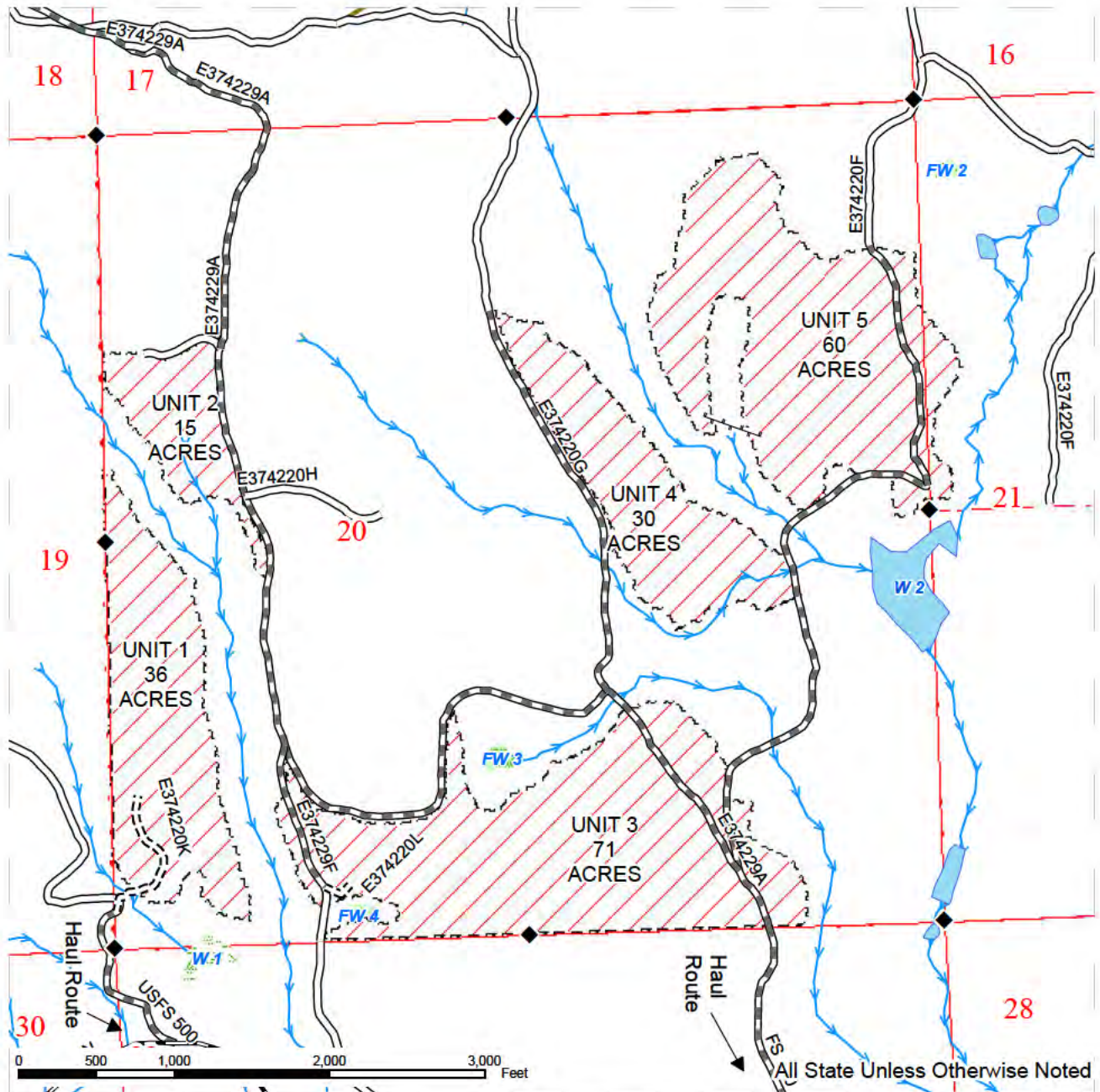
FEES: \$98,350.00 is due on day of sale. \$9.00 per MBF is due upon removal. These are in addition to the bid price.

SPECIAL REMARKS: Purchaser's contractor shall thoroughly clean all skidding, falling, and harvesting equipment prior to entry onto State land to remove contaminated soils and noxious weed seed. Equipment shall be cleaned at a location approved by the Contract Administrator.

TIMBER SALE MAP

SALE NAME: MUDDY MADNESS
AGREEMENT#: 30-089223
TOWNSHIP(S): T37R42E
TRUST(S): Common School and Indemnity(3)

REGION: Northeast Region
COUNTY(S): PEND OREILLE
ELEVATION RGE: 3601-3995

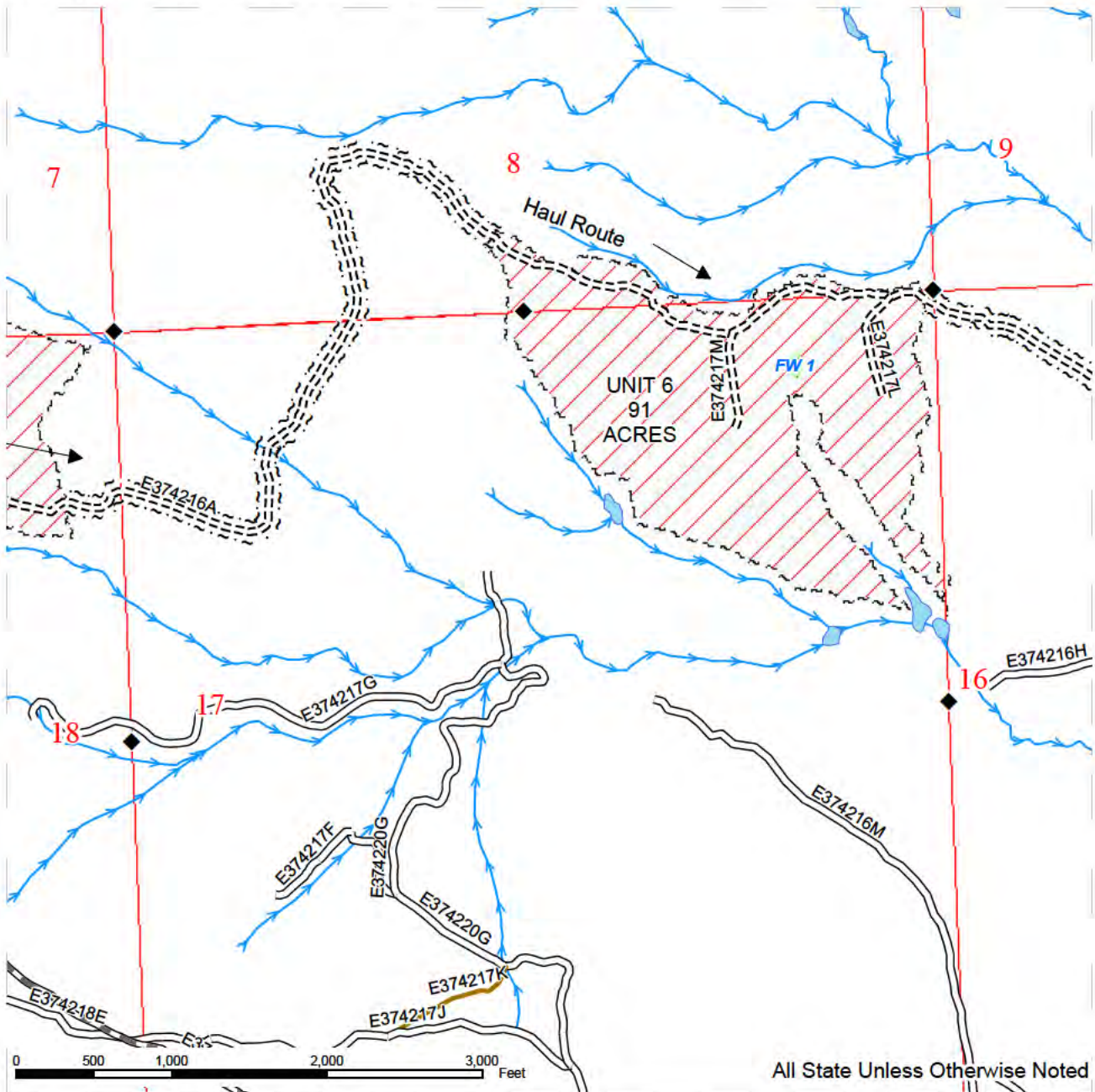


~ ~ ~ Sale Boundary Tags	— Existing Road	Open Water
Ground	==== Required Construction	Wetland
~ ~ ~ Right of Way Acres = 12.0	==+== Required Reconstruction	Forested Wetland
	PreHaul Maintenance	Streams
	County Road	◆ Monumented Corners
	Decommissioned	
	Designated Skid Trail	

TIMBER SALE MAP

SALE NAME: MUDDY MADNESS
 AGREEMENT#: 30-089223
 TOWNSHIP(S): T37R42E
 TRUST(S): Common School and Indemnity(3)

REGION: Northeast Region
 COUNTY(S): PEND OREILLE
 ELEVATION RGE: 3601-3995



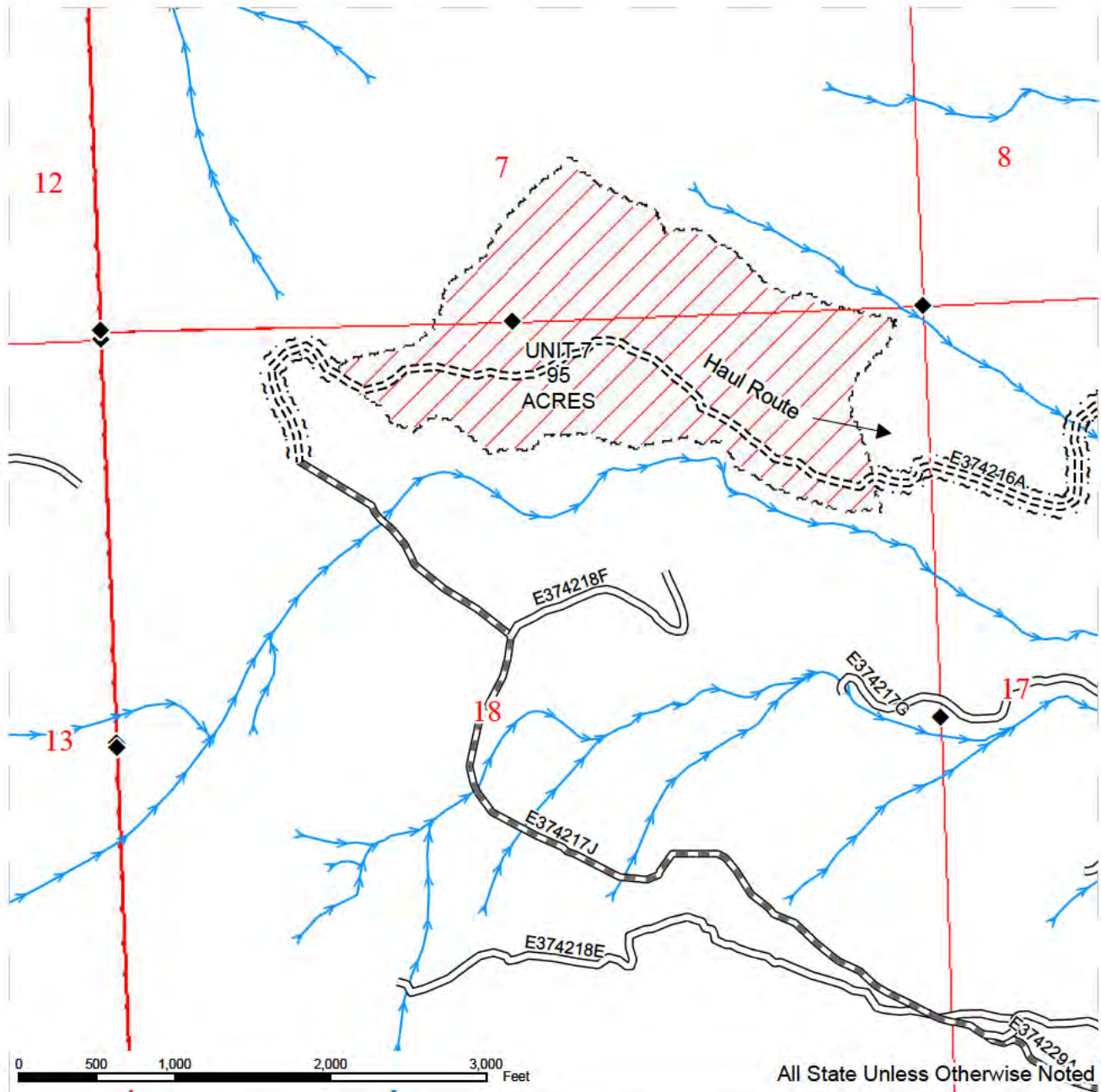
All State Unless Otherwise Noted


~ ~ ~ Sale Boundary Tags	— Existing Road	Open Water
Ground	=== Required Construction	Wetland
~ ~ ~ Right of Way Acres = 12.0	==+== Required Reconstruction	Forested Wetland
	PreHaul Maintenance	Streams
	County Road	◆ Monumented Corners
	Decommissioned	
	Designated Skid Trail	

TIMBER SALE MAP






SALE NAME: MUDDY MADNESS
 AGREEMENT#: 30-089223
 TOWNSHIP(S): T37R42E
 TRUST(S): Common School and Indemnity(3)

REGION: Northeast Region
 COUNTY(S): PEND OREILLE
 ELEVATION RGE: 3601-3995



~ ~ ~ Sale Boundary Tags
 Ground
 ~ ~ ~ Right of Way Acres = 12.0

— Existing Road
 === Required Construction
 +++ Required Reconstruction
 PreHaul Maintenance
 County Road
 Decommissioned
 Designated Skid Trail

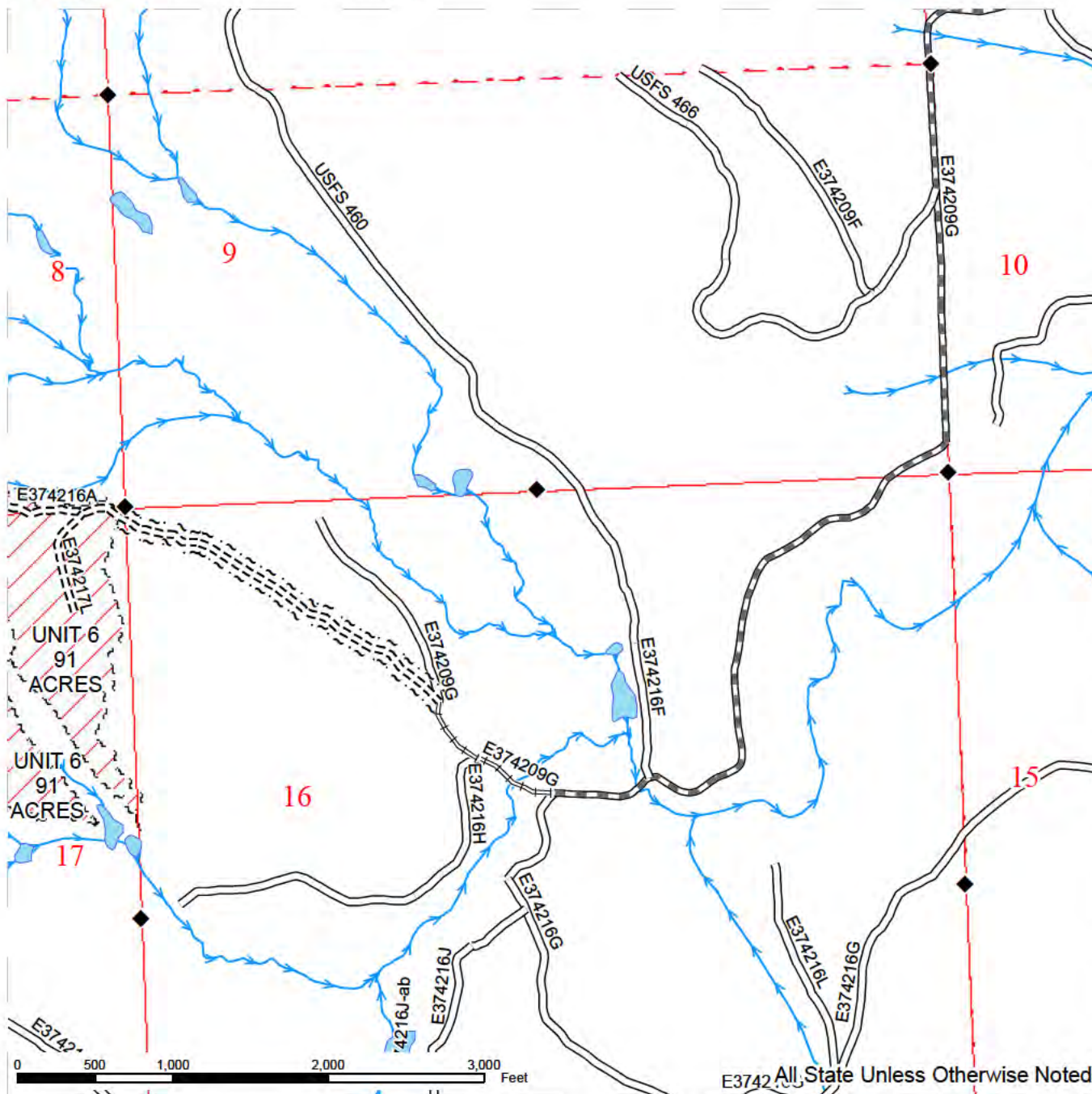
 Open Water
 Wetland
 Forested Wetland
 Streams
 Monumented Corners



TIMBER SALE MAP

SALE NAME: MUDDY MADNESS
AGREEMENT#: 30-089223
TOWNSHIP(S): T37R42E
TRUST(S): Common School and Indemnity(3)

REGION: Northeast Region
COUNTY(S): PEND OREILLE
ELEVATION RGE: 3601-3995

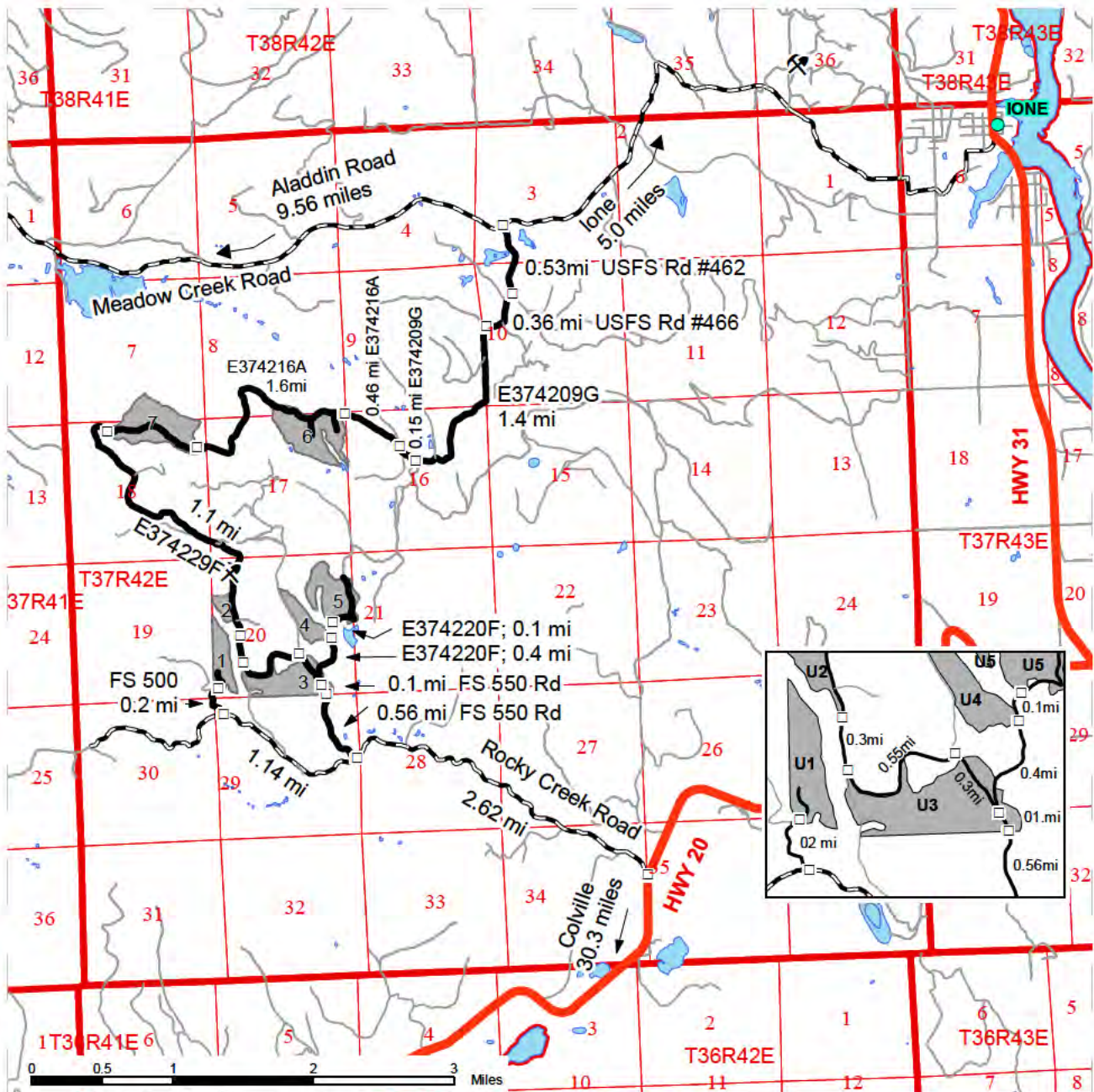


~ ~ ~ Sale Boundary Tags	— Existing Road	Open Water
Ground	==== Required Construction	Wetland
~ ~ ~ Right of Way Acres = 12.0	++ Required Reconstruction	Forested Wetland
	PreHaul Maintenance	Streams
	County Road	Monumented Corners
	Decommissioned	
	Designated Skid Trail	

DRIVING MAP

SALE NAME: MUDDY MADNESS
AGREEMENT#: 30-089223
TOWNSHIP(S): T37R42E
TRUST(S): Common School and Indemnity(3)

REGION: Northeast Region
COUNTY(S): PEND OREILLE
ELEVATION RGE: 3601-3995



- Timber Sale Unit
- Highways
- Haul Route
- Other Route
- County Road
- Milepost Markers
- Rock Pit
- Open Water

DRIVING DIRECTIONS:

Units 6 - 7:

From Hwy 395 and Hwy 20 Junction in Colville, WA., travel 1.1 miles east on Hwy 20 to Aladdin Road. Turn left and travel 19.5 miles on Aladdin Road to Meadow Creek Road. Turn right and travel 9.56 miles on Meadow Creek Road to USFS 462 road; turn right and travel 0.53 miles. Turn right on USFS 466 and continue 0.36 miles to E374209G Road. Follow E374209G Road 1.4 miles to reconstruction and bridge placement area on E374209G, continue on E374209G Road for another .15 miles. Begin new construction of E374216A .46 miles to unit 6, 1.6 miles to unit 7.

Units 2 - 5:

From Hwy 395 and Hwy 20 Junction in Colville, WA., travel 30.3 miles east on Hwy 20 to Rocky Creek Road. Turn left onto Rocky Creek Road and travel 2.62 miles to FS550 Road. Travel .56 miles unit 3, continue .1 miles to road intersection, right on E374220F .4 miles to unit 4 then .1 to unit 5 or stay on FS 550 for .3 miles, at intersection, turn left .55 miles. Left on E 374229F will access the lower portion of unit 3. Turn right .3 miles to unit 2. Another access to unit 7 is to proceed 1.1 miles.

Unit 1:

From Hwy 395 and Hwy 20 Junction in Colville, WA., travel 30.3 miles to Rocky Creek Road. Turn left onto Rocky Creek Road and travel 3.76 miles to FS550 Road. Turn right .2 miles to unit 1.

TIMBER NOTICE OF SALE

SALE NAME: POWER TOWER SORTS

AGREEMENT NO: 30-089534 - 30-089542

AUCTION: June 18, 2013 starting at 10:00 a.m.,
Northeast Region Office, Colville, WA.

COUNTY: PEND OREILLE

SALE LOCATION: Sale located approximately 18 miles west of Newport, WA.

**PRODUCTS SOLD
AND SALE AREA:**

All products sold on a delivered log sort basis. All timber not banded with blue paint in Units #1, #2 and #3, bounded by white timber sale boundary tags and pink ribbon meeting the specifications described below; on parts of Sections 8, 9 and 16 in Township 31 North, Range 43 East, W.M., containing 119 acres, more or less.

MINIMUM BID AND ESTIMATED LOG SORT VOLUMES:

Agreement #	Sort #	Species and Sort Specifications	Average Log Length	Estimated Volume		Minimum Bid Delivered Prices		Total Appraised Value	Bid Deposit
				mbf	Tons	\$/mbf	\$/Ton		
30-089534	1	DF/WL Sawlogs/Peelers 7-10" dib	NA	292	1,752	NA	\$70.00	\$122,640.00	\$12,264.00
30-089535	2	DF/WL Sawlogs/Peelers 11"+ dib	NA	608	3,040	NA	\$80.00	\$243,200.00	\$24,320.00
30-089536	3	LP/GF/WH/ES/ AF/WP and non- chuckable DF/WL Sawlogs 7-10" dib	NA	257	1,593	NA	\$65.00	\$103,550.00	\$10,355.00
30-089537	4	LP/GF/WH/ES/ AF/WP and non- chuckable DF/WL Sawlogs 11" + dib	NA	1,228	6,508	NA	\$65.00	\$423,020.00	\$42,302.00
30-089538	5	WRC Sawlogs 5"+ dib	NA	1,040	4,576	NA	\$140.00	\$640,640.00	\$64,064.00
30-089539	6	WRC Poles Class 6-35' & better	NA	140	616	\$900.00	NA	\$126,000.00	\$12,600.00
30-089540	7	All species except PP & WRC Chip & Saw 5-6" dib	NA	208	1,331	NA	\$50.00	\$66,550.00	\$6,655.00

TIMBER NOTICE OF SALE

MINIMUM BID AND ESTIMATED LOG SORT VOLUMES:

Agreement #	Sort #	Species and Sort Specifications	Average Log Length	Estimated Volume		Minimum Bid Delivered Prices		Total Appraised Value	Bid Deposit
				mbf	Tons	\$/mbf	\$/Ton		
30-089541	8	All species except WRC Utility 2" + dib	NA	61	549	NA	\$25.00	\$13,730.00	\$1,373.00
30-089542	9	Dead DF/WL/Green Paper Birch 6" + dib Utility	NA	109	403	NA	\$29.00	\$11,690.00	\$1,169.00
Totals				3,943	20,368			\$1,751,020.00	

CERTIFICATION: This sale is certified under the Sustainable Forestry Initiative Standard (cert no: BV-SFIS-US09000572).

BID METHOD: Sealed Bids

UNIT OF MEASURE: MBF scale/Tonnage scale

EXPIRATION DATE: January 31, 2014

ALLOCATION: Export Restricted

PAYMENT

SECURITY: To be determined by the State as described in Clause P-041 of the Purchaser's Contract.

BIDDING

PROCEDURES:

A separate sealed bid and envelope must be submitted for each log sort. Prospective Purchasers may bid on any or all log sorts. On the day of sale the Purchaser must bring their bid deposit up to 10% of their total bid price. Complete bidding procedures and auction information may be obtained from the Northeast Region Office in Colville, WA. Phone number (509) 684-7474.

TIMBER EXCISE

TAX:

Purchaser must pay the forest excise taxes associated with the log sorts delivered to them. The tax rate for this sale is 4.2%. Taxable Stumpage = Total Delivered Value – (Harvest Cost + Estimated Haul Cost + ARRF). For more information contact the Department of Revenue, Forest Tax Section at 1-800-548-8829.

Use the following rates for estimating taxable stumpage: Harvest Cost = \$28.00/ton for sorts 1, 2, 3, 4, 5, 7, 9 and \$34.00/ton for sort 6, and \$13.00/ton for sort 8.

Hauling Services Payment Rate per Ton

= (Base Rate + Mileage Rate) x (Contractor's hauling bid factor)

Base Rate = \$2.35 per ton

Mileage Rate = ((\$0.16 x C miles) + (\$0.11 x A miles)) x Fuel Index Factor

ARRF = \$22.25 per mbf.

TIMBER NOTICE OF SALE

CONFIRMATION: Each sort is subject to confirmation following auction. Sorts will not be confirmed until at least 10 days after auction. Final contract award is contingent upon the State's haul cost analysis. Actual haul route may vary and is subject to change at the State's discretion.

SPECIAL REMARKS: The successful Purchaser(s) will be required to purchase logs from the sale area upon delivery to their location specified in the bid submitted. Logs will be delivered to the Purchaser's delivery location by the State's contract harvester. Purchaser is responsible for weighing and scaling costs. All tonnage loads will be weighed and all mbf loads will be scaled at State approved locations. The State reserves the right to determine where logs are authorized to be scaled and weighed. Locked gate restricts access, contact the Northeast Region Office at (509) 684-7474 for access.

There is approximately 400 tons, or 215 cords, of dead Douglas fir, western larch and green paper birch firewood calculated for Sort #9 (Agreement No. 30-089542).

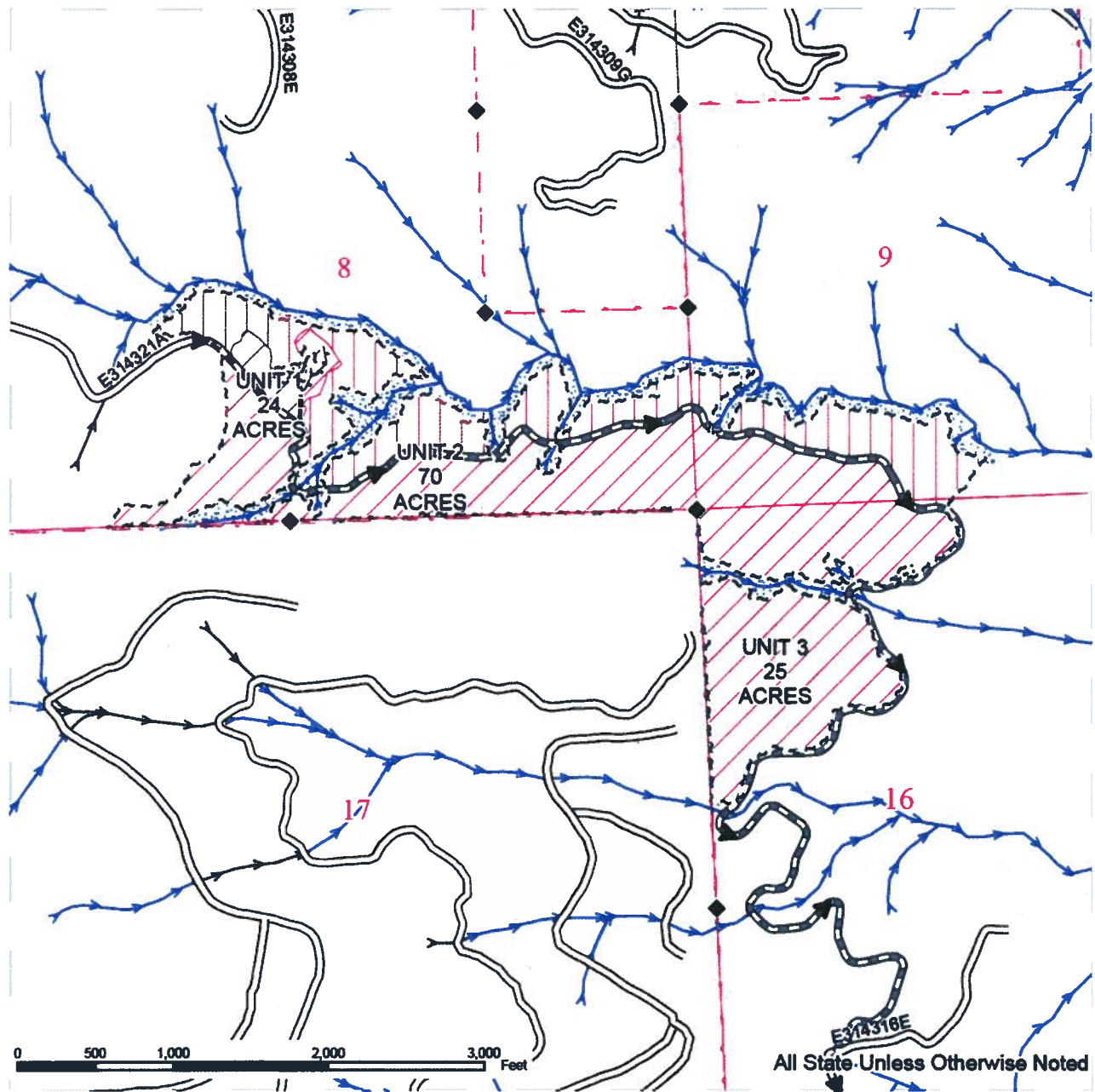
For more information regarding this log sort sale visit our web site:

<http://www.dnr.wa.gov/BusinessPermits/Topics/AppraisalPackets/Pages/Home.aspx>. If you have questions call Rob Hechinger at the Northeast Region office at (509) 684-3022 or Steve Teitzel at the Marketing and Leasing Division Office in Olympia at (360) 902-1741.

TIMBER SALE MAP

SALE NAME: POWER TOWER SORTS
AGREEMENT#: 30-089132
TOWNSHIP(S): T31R43E
TRUST(S): Common School and Indemnity(3)

REGION: Northeast Region
COUNTY(S): PEND OREILLE
ELEVATION RGE: 2956-3558

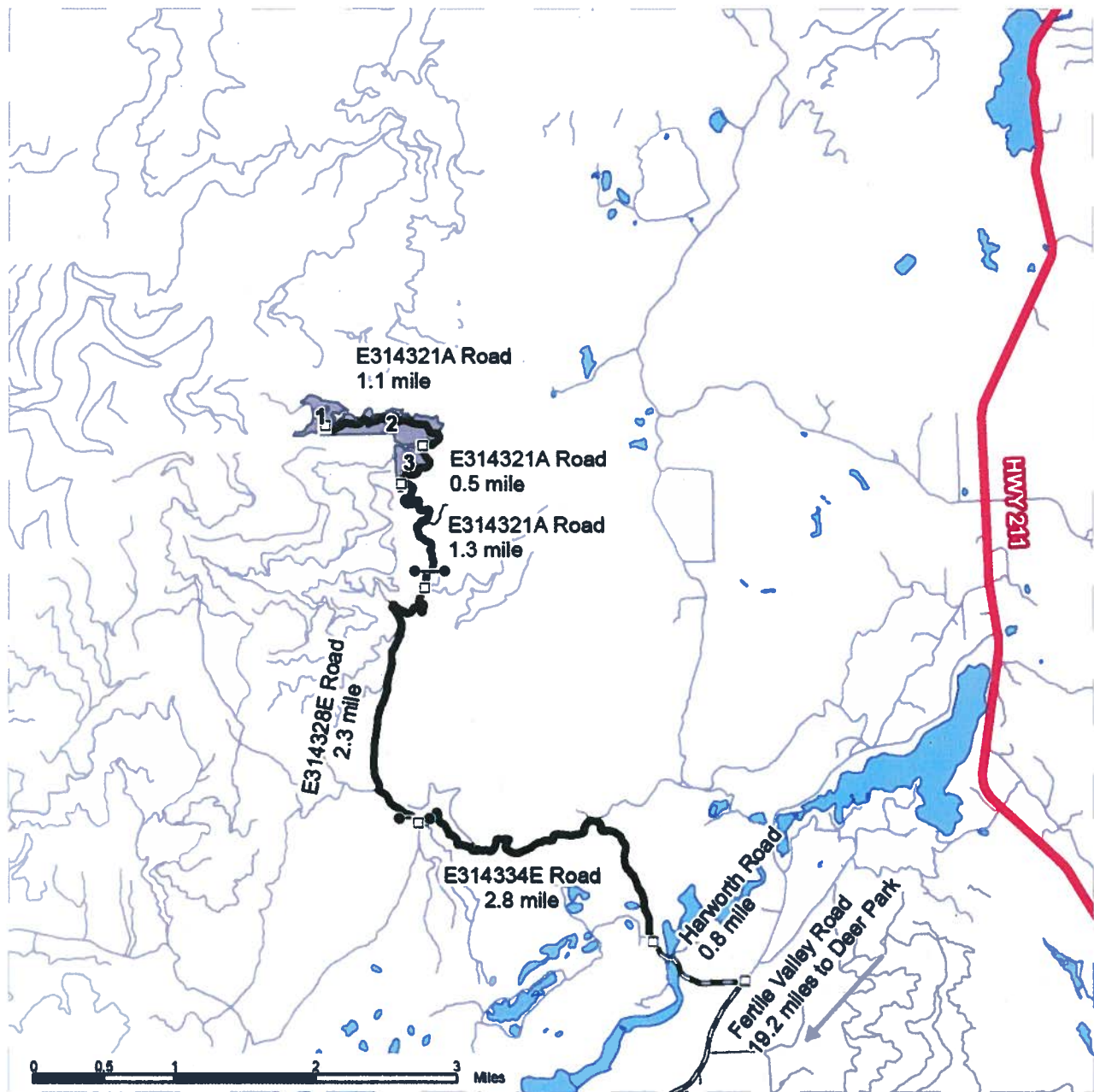


~~~ Sale Boundary Tags	— Existing Road	RMZ
Ground	--- Required Construction	Streams
Cable Logging = 38 Acres	--- Optional New Construction	Monumented Corners
	PreHaul Maintenance	
	Designated Skid Trail	
	Haul Route	

## DRIVING MAP

**SALE NAME:** POWER TOWER SORTS  
**AGREEMENT#:** 30-089132  
**TOWNSHIP(S):** T31R43E  
**TRUST(S):** Common School and Indemnity(3)

**REGION:** Northeast Region  
**COUNTY(S):** PEND OREILLE  
**ELEVATION RGE:** 2958-3556



- Timber Sale Unit
- Haul Route
- Other Route
- County Road
- Highway
- Gate
- Milepost Markers
- Open Water

### DRIVING DIRECTIONS:

From Deer Park, WA travel east on Crawford Street for approximately 1.0 mile and continue eastbound on Deer Park - Milan Road for approximately 5.2 miles to Highway 2. Turn North on Highway 2, traveling approximately 6.3 miles. Turn west onto Fertile Valley Road and then traveling northbound for approximately 6.7 miles to Harworth Road. Travel westerly on Harworth Road for 0.8 mile. Turn onto E314334E Road and travel northwesterly for 2.8 miles. Turn onto E314328E Road, travel north for 2.3 miles. Turn onto E314321A, continuing north for 1.3 miles to Unit 3. Continue northbound on E314321A for approximately 0.5 mile to enter Unit 2. Continue north-northwesterly on E314321A for approximately 1.1 miles to enter Unit 1.



## TIMBER NOTICE OF SALE

**SALE NAME:** ACORN

**AGREEMENT NO:** 30-089554

**AUCTION:** June 19, 2013 starting at 10:00 a.m.,  
Northwest Region Office, Sedro Woolley, WA

**COUNTY:** Skagit

**SALE LOCATION:** Sale located approximately 3 miles west of Alger, WA.

**PRODUCTS SOLD  
AND SALE AREA:**

All timber bounded by white timber sale boundary tags, except trees marked with blue paint on the bole and root collar, forest products tagged out by yellow leave tree area tags, and cedar snags, preexisting dead and down cedar trees and cedar logs in Unit #1.

All timber bounded by white timber sale boundary tags, adjacent young stands, and the BL-16 Road, except trees marked with blue paint on the bole and root collar, forest products tagged out by yellow leave tree area tags, and cedar snags, preexisting dead and down cedar trees and cedar logs in Unit #2.

All timber bounded by white timber sale boundary tags and the BL-12 Road in Unit #3.

All timber bounded by orange right of way tags, except that title to the timber within the right of way tags is not conveyed to the Purchaser unless the road segment is actually constructed.

The above described products on part(s) of Sections 9, 10, 14, 15 and 16 all in Township 36 North, Range 3 East, W.M., containing 129 acres, more or less.

**CERTIFICATION:** This sale is certified under the Sustainable Forestry Initiative® program Standard (cert no: BV-SFIS-US09000572)

**ESTIMATED SALE VOLUMES AND QUALITY:**

Species	Avg DBH	Ring Count	Total MBF	MBF by Grade								
				1P	2P	3P	SM	1S	2S	3S	4S	UT
Douglas fir	21	9	3,278			94	82		2,108	818	159	17
Red alder	18		599						168	183	157	91
Red cedar	21		97							86	11	
Hemlock	10		52							8	30	14
Cottonwood	21		40						30		9	1
Maple	13		37							5	9	23
White fir	21		18						10	7	1	
Birch	18		1									1
Sale Total			4,122									

**MINIMUM BID:** \$1,244,000.00

**BID METHOD:** Sealed Bids

**PERFORMANCE  
SECURITY:**

\$100,000.00

**SALE TYPE:** Lump Sum

**EXPIRATION DATE:** September 30, 2016

**ALLOCATION:** Export Restricted

**BID DEPOSIT:** \$124,400.00 or Bid Bond. Said deposit shall constitute an opening bid at the appraised price.

## TIMBER NOTICE OF SALE

---

**HARVEST METHOD:** Cable; cable or shovel on sustained slopes 35% or less. Falling and Yarding will not be permitted from November 1 to March 31 unless authorized in writing by the Contract Administrator (THIS PERTAINS TO GROUND-BASED EQUIPMENT ONLY) to reduce soil damage and erosion.

Additional restrictions apply, see Remarks section below.

**ROADS:** 35.51 stations of required construction. 71.20 stations of optional construction. 71.20 stations of road to be abandoned if built. Installation of a gate. A gate and lock box is in storage at the Northwest Region headquarters in Sedro-Woolley. Purchaser shall be required to transport the gate and lock box to the installation site.

Development of an existing hardrock source (Macadamia Pit) at station 59+50 of the BL-12 Road will involve clearing, stripping, drilling, shooting, and processing rock to generate riprap and 3-inch-minus ballast.

An estimated total quantity of rock needed for this proposal: 281 cubic yards of riprap and 8,885 cubic yards of ballast rock. This rock is available at no cost on State land.

Road construction, road abandonment, and the hauling of rock will not be permitted from November 1 to March 31 unless authorized in writing by the Contract Administrator to reduce soil damage and siltation. The hauling of forest products will not be permitted from November 1 to March 31 unless authorized in writing by the Contract Administrator to reduce soil damage and siltation.

Additional restrictions apply, see Remarks section below.

## ACREAGE DETERMINATION

**CRUISE METHOD:** Acres determined by GPS traverse. 179.0 acres gross. 6.3 acres deducted for green tree retention clumps and 43.3 acres deducted for RMZ area. 129.4 acres net. Cruised using variable plot method. Expansion factor used is 54.45 on Units 1 and 2; 40.00 on minor species as well as on the Rock Pit Expansion area. Sighting height is 4.5 feet. A total of 88 plots were taken.

**FEES:** \$54,616.50 is due on day of sale. \$9.00 per MBF is due upon removal. These are in addition to the bid price.

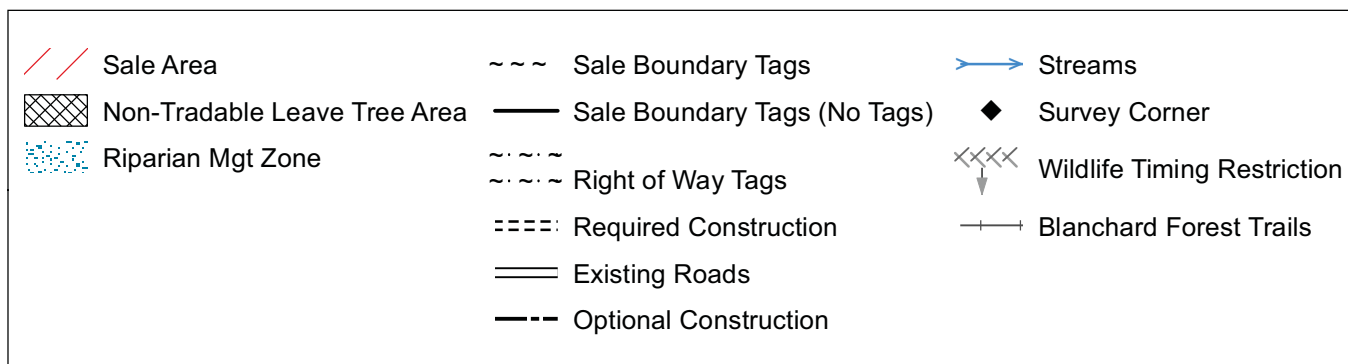
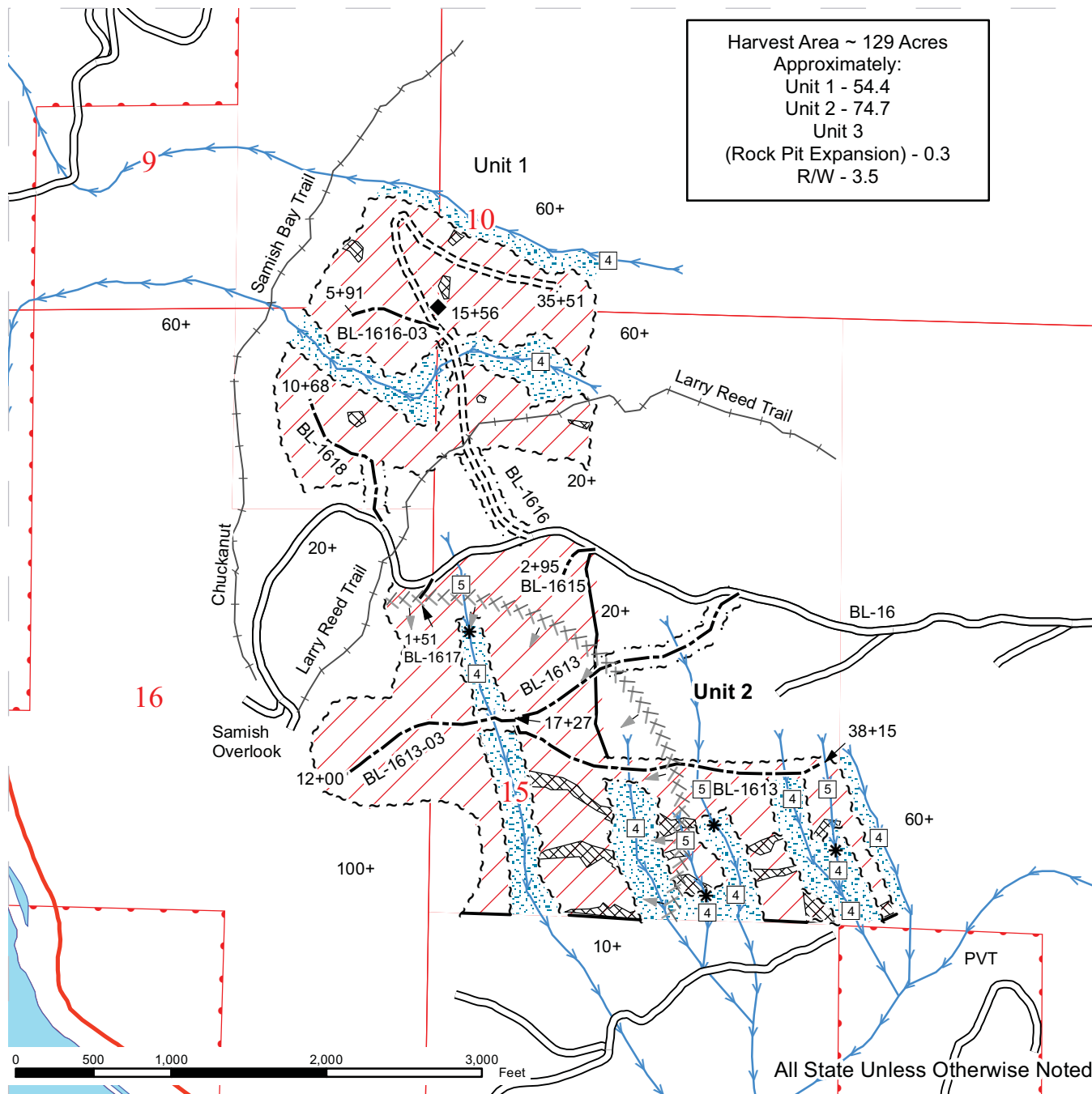
**SPECIAL REMARKS:**

1. HQ DF noted within the sale area. See cruise for further details (approximately 125 mbf of the above listed DF 2S is deemed high quality by the Department).
2. Shapefiles of units available upon request.
3. BL-1613 Construction from 0+00 to 7+66 is on an abandoned grade.
4. Yarding or operation of heavy machinery, felling or bucking shall not be permitted during the daily peak activity period (1 hour before to 2 hours after official sunrise and 1 hour before to 1 hour after official sunset) within the critical nesting season (April 1 – August 31) for wildlife, within that portion of the timber sale that is located to the south and west of the wildlife timing restriction line (shown on the timber sale map).

# TIMBER SALE MAP

**SALE NAME:** Acorn  
**AGREEMENT#:** 30-089554  
**TOWNSHIP(S):** T36R03E  
**TRUST(S):** State Forest Transfer 01

**REGION:** Northwest  
**COUNTY(S):** Skagit  
**ELEVATION RGE:** 400-1600

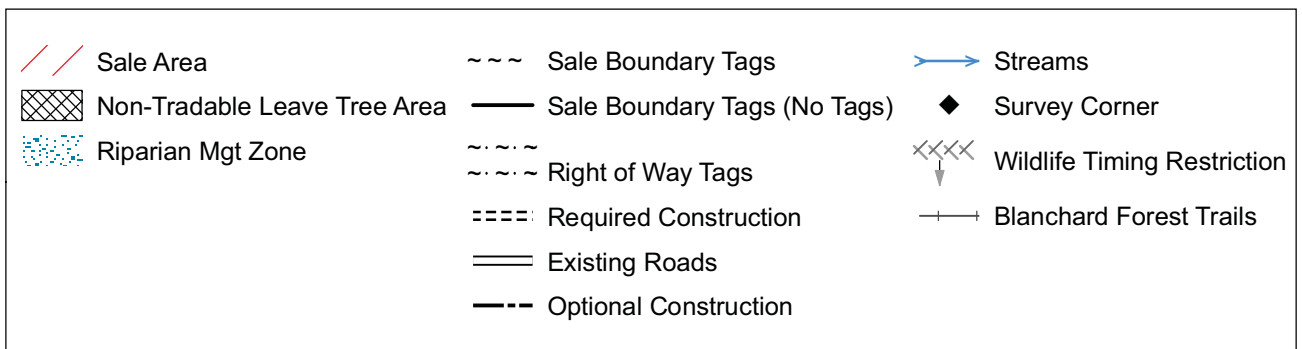
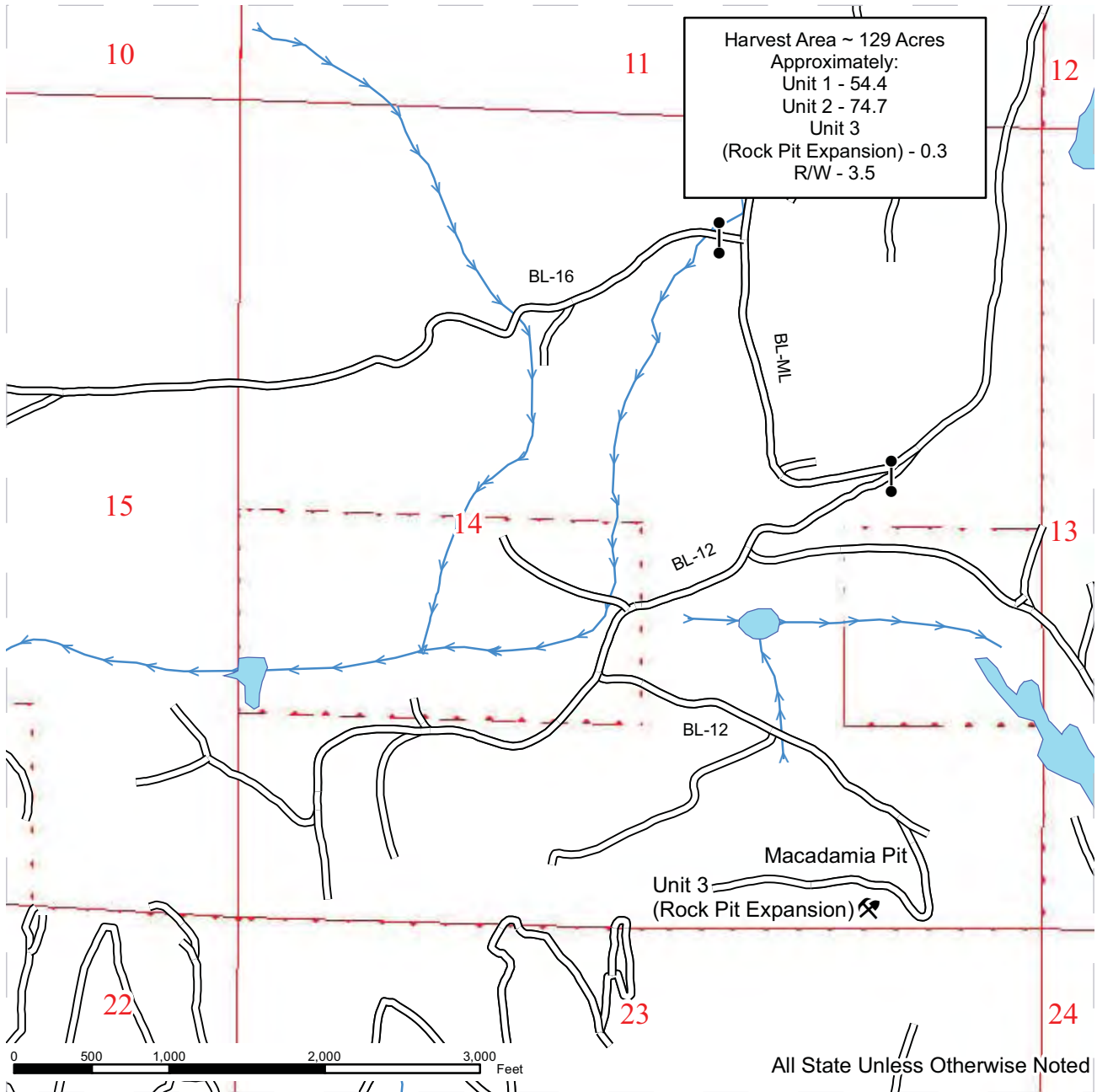




# TIMBER SALE MAP

**SALE NAME:** Acorn  
**AGREEMENT#:** 30-089554  
**TOWNSHIP(S):** T36R03E  
**TRUST(S):** State Forest Transfer 01

**REGION:** Northwest  
**COUNTY(S):** Skagit  
**ELEVATION RGE:** 400-1600

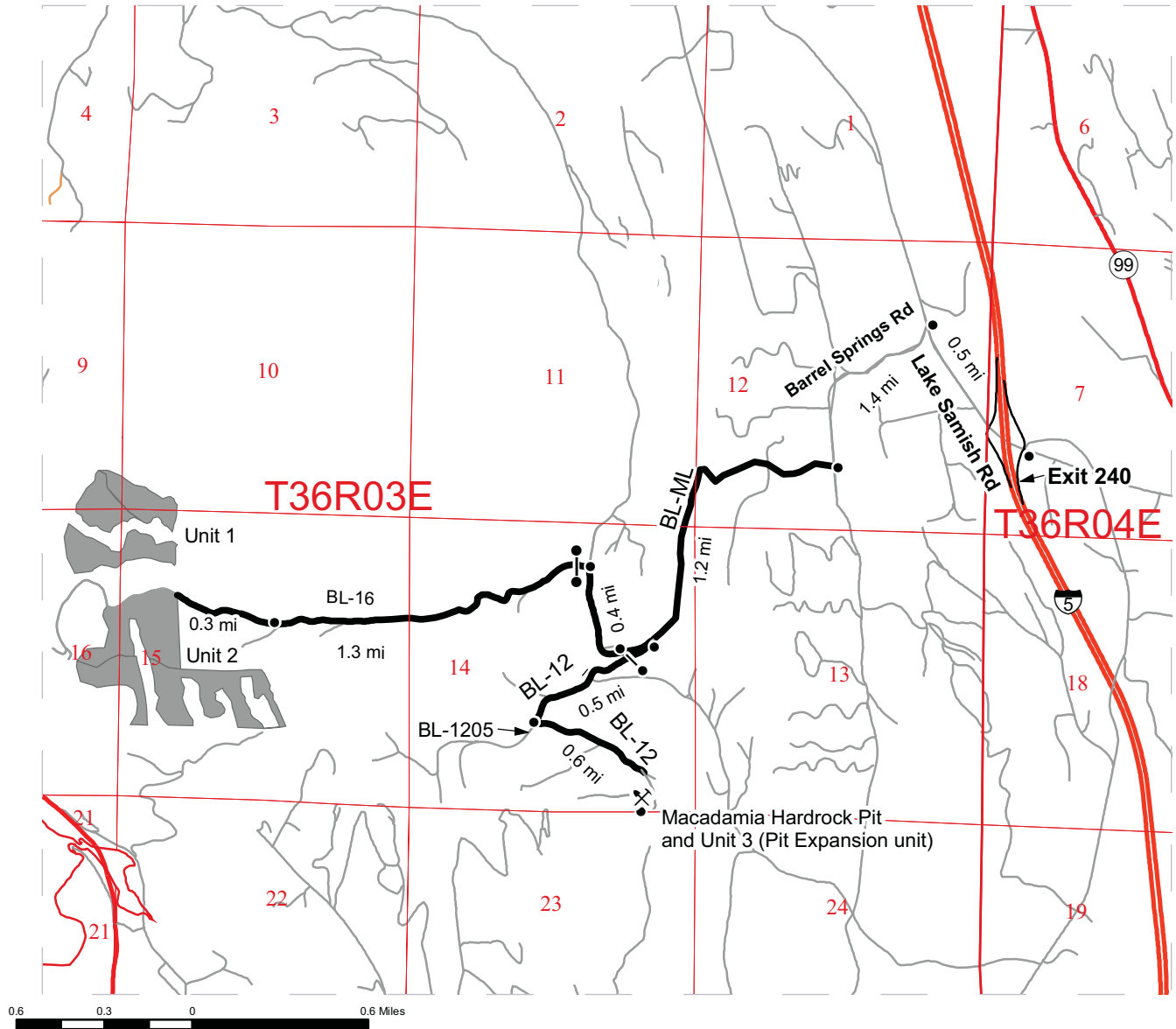




## DRIVING MAP

**SALE NAME:** ACORN  
**AGREEMENT#:** 89554  
**TOWNSHIP(S):** T36R03E  
**TRUST(S):** State Forest Transfer(1)

**REGION:** Northwest Region  
**COUNTY(S):** SKAGIT  
**ELEVATION RGE:** 400-1600



- Timber Sale Unit
- Highways
- Haul Route
- Other Route
- Rock Pit
- Distance Indicator
- Gate

### DRIVING DIRECTIONS:

From I-5, take exit 240 at Alger. Turn east on Lake Samish Road and travel to Barrel Springs Road (0.5 mile from north bound exit ramp). Turn south on Barrel Springs road and travel 1.4 mile to BL-ML road. Turn west onto the BL-ML road and travel 1.6 miles to junction with BL-16 road. Turn south onto BL-16 road and proceed through gate (accessible with F1-3 key). From here:

Unit 1: travel 1.6 miles to beginning of the BL-1616 new construction on the north side of the BL-16.

Unit 2: travel 1.3 miles to the beginning of the BL-1613 road. The unit begins 0.2 miles beyond the BL-1613 road.

Rock Pit and Pit Expansion: from junction of Barrel Springs Road and BL-ML, travel 1.2 miles to junction with BL-12, turn left on BL-12 and proceed through the gate (accessible with F1-3 key). Travel 0.5 miles to the junction with BL-1205. Turn east on the BL-12 and travel 0.6 miles to rock pit.





## TIMBER NOTICE OF SALE

**SALE NAME:** *LOST AND FOUND*

**AGREEMENT NO:** 30-089555

**AUCTION:** June 19, 2013 starting at 10:00 a.m.,  
Northwest Region Office, Sedro Woolley, WA

**COUNTY:** Skagit

**SALE LOCATION:** Sale located approximately 21 miles southeast of Sedro-Woolley, WA.

**PRODUCTS SOLD  
AND SALE AREA:**

All timber bounded by white timber sale boundary tags, property lines, adjacent young stands, and the NC-01 and NC-ML roads, except trees marked with blue paint on the bole and root collar, forest products tagged out by yellow leave tree area tags, and cedar snags, preexisting dead and down cedar trees and cedar logs in the Unit.

The above described products on part(s) of Sections 16 all in Township 33 North, Range 6 East, W.M., containing 93 acres, more or less.

**CERTIFICATION:** This sale is certified under the Sustainable Forestry Initiative® program Standard (cert no: BV-SFIS-US09000572)

**ESTIMATED SALE VOLUMES AND QUALITY:**

Species	Avg DBH	Ring Count	Total MBF	MBF by Grade								UT
				1P	2P	3P	SM	1S	2S	3S	4S	
Hemlock	16	8	3,156						1,253	1,368	535	
Red cedar	14		694							447	247	
Douglas fir	22	7	347						291	14	42	
Cottonwood	23		17						17			
Sale Total			4,214									

**MINIMUM BID:** \$1,559,000.00

**BID METHOD:** Sealed Bids

**PERFORMANCE  
SECURITY:**

\$100,000.00

**SALE TYPE:** Lump Sum

**EXPIRATION DATE:** September 30, 2015

**ALLOCATION:** Export Restricted

**BID DEPOSIT:** \$155,900.00 or Bid Bond. Said deposit shall constitute an opening bid at the appraised price.

**HARVEST METHOD:** Cable; cable or shovel on sustained slopes 35% or less. Falling and Yarding will not be permitted from November 1 to March 31 unless authorized in writing by the Contract Administrator (THIS PERTAINS TO GROUND-BASED EQUIPMENT ONLY) to reduce soil damage and erosion.

**ROADS:** 12.19 stations of required construction. 51.30 stations of required reconstruction. 14.34 stations of optional construction. 29.44 stations of existing road to be abandoned. 14.34 stations of road to be abandoned if built.

Development of an existing hardrock source (EF-1301 Hardrock Pit) at station 3+11 of the EF-13 road will involve clearing, stripping, drilling, shooting, and processing rock to generate riprap and 3-inch-minus ballast rock.

An estimated total quantity of rock needed for this proposal: 24 cubic yards of riprap and 4,770 cubic yards of ballast rock. This rock is available at no cost on State land. The



## TIMBER NOTICE OF SALE

---

hauling of forest products will not be permitted from November 1 to March 31 unless authorized in writing by the Contract Administrator to reduce soil damage and siltation.

### **ACREAGE DETERMINATION**

**CRUISE METHOD:** Acres determined by GPS traverse. 117.0 acres gross. 2.5 acres deducted for green tree retention clumps, 18.5 acres for RMZ, and 2.7 acres deducted for existing road area. 93.3 acres net. Cruised using variable plot method. Expansion factor used is 54.40. Sighting height is 4.5 feet. A total of 52 plots were taken.

Shapefiles of units are available upon request.

**FEES:** \$55,835.50 is due on day of sale. \$9.00 per MBF is due upon removal. These are in addition to the bid price.

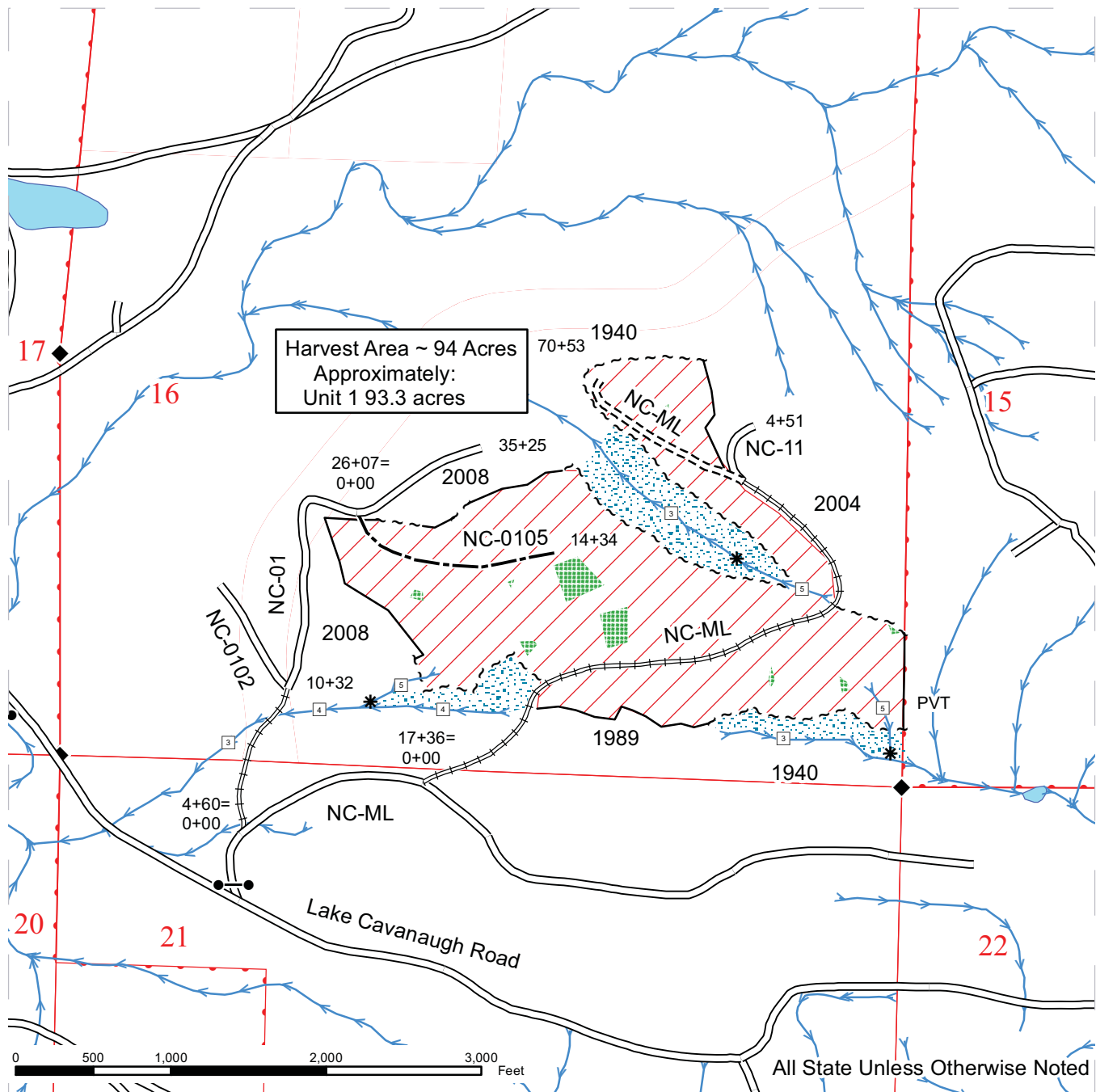
**SPECIAL REMARKS:**

1. Hauling is ONLY permitted on the South Shore Drive of the Lake Cavanaugh community. There shall be no hauling on the North Shore Drive.
2. This sale was intended to be all ground-based yarded.

# TIMBER SALE MAP

**SALE NAME:** LOST and FOUND  
**AGREEMENT#:** 89555  
**TOWNSHIP(S):** T33R06E  
**TRUST(S):** State Forest Transfer(1)

**REGION:** Northwest Region  
**COUNTY(S):** SKAGIT  
**ELEVATION RGE:** 1073-1316



Sale Area



Leave Tree Area



Riparian Management Zone



Sale Boundary Tags



Sale Boundary (No Tags)

Existing Roads

Optional Construction

Required Construction

Required Reconstruction

Streams

Stream Type

Stream Type Break

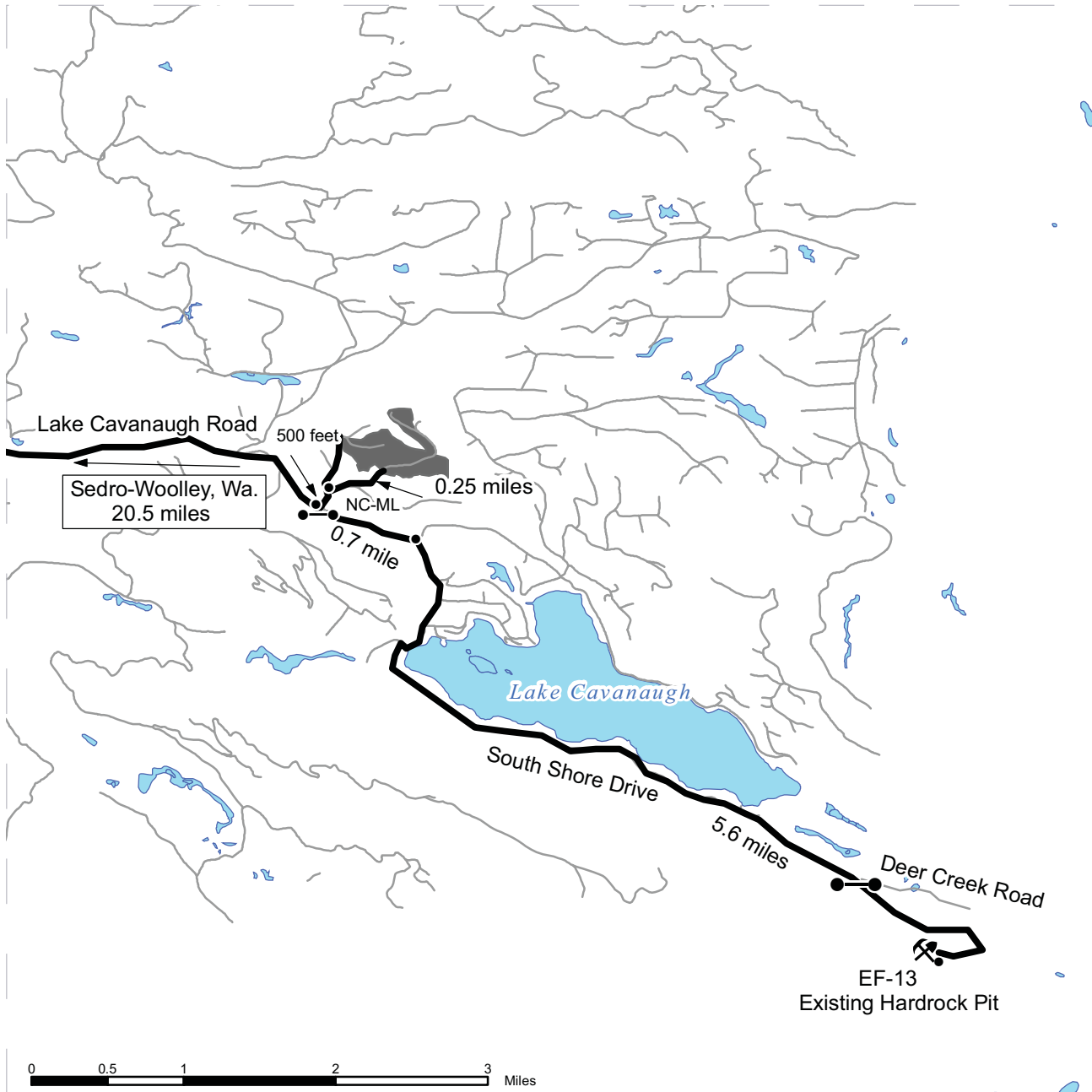
Survey Corner



## DRIVING MAP

**SALE NAME:** LOST and FOUND  
**AGREEMENT#:** 89555  
**TOWNSHIP(S):** T33R06E  
**TRUST(S):** State Forest Transfer(1)

**REGION:** Northwest Region  
**COUNTY(S):** SKAGIT  
**ELEVATION RGE:** 1073-1316



<ul style="list-style-type: none"><li> Timber Sale Unit</li><li> Haul Route</li><li> Other Route</li><li> Distance Indicator</li><li> Gate</li><li> Rock Pit</li><li> Open Water</li></ul>	<p><b>Driving Directions:</b></p> <p>From Sedro-Woolley, WA travel 11.0 miles south on HWY 9 to Lake Cavanaugh Road. Turn left and travel east 9.5 miles, turn left onto North Cavanaugh Mainline. Go through gate and travel 500 feet to junction and continue to the right on North Cavanaugh Mainline, travel 0.25 miles and turn left to continue on North Cavanaugh Mainline, travel 900 feet to beginning of sale.</p>
--------------------------------------------------------------------------------------------------------------------------------------------------------------------------------------------	------------------------------------------------------------------------------------------------------------------------------------------------------------------------------------------------------------------------------------------------------------------------------------------------------------------------------------------------------------------------------------------------------------------------------



## TIMBER NOTICE OF SALE

**SALE NAME:** *WESTERN WILDBOY CK*

**AGREEMENT NO:** 30-089115

**AUCTION:** June 20, 2013 starting at 10:00 a.m., **COUNTY:** Skamania  
Pacific Cascade Region Office, Castle Rock, WA

**SALE LOCATION:** Sale located approximately 11 miles northeast of Washougal

**PRODUCTS SOLD  
AND SALE AREA:**

All timber, except leave trees bounded by yellow Leave Tree Area tags, leave trees marked with blue paint, snags, and all down timber greater than 36 inches in diameter, bounded by the following: Timber Sale Boundary tags in Units 1, and 2; Timber Sale Boundary tags and the W-1200 road in Units 3, 4, 5; Timber Sale Boundary tags and pink flagging in Units 6; Timber Sale Boundary tags in Unit 7; pink flagging and the BPA 100 road in Unit 8; Timber Sale Boundary tags in Unit 9; Timber Sale Boundary tags and sections of pink flagging in Unit 10. All timber bounded by orange Right-of-Way Boundary tags in Unit 11 and 12. on part(s) of Sections 7 and 18 all in Township 2 North, Range 5 East, Sections 30 and 31 all in Township 3 North, Range 5 East, W.M., containing 121 acres, more or less.

**CERTIFICATION:** This sale is certified under the Sustainable Forestry Initiative® program Standard (cert no: BV-SFIS-US09000572)

**ESTIMATED SALE VOLUMES AND QUALITY:**

Avg Species	DBH	Ring Count	Total MBF	MBF by Grade								
				1P	2P	3P	SM	1S	2S	3S	4S	UT
Douglas fir	16.4	7	3,333						1,856	1,085	392	
Noble fir	21.1		223						203	3	17	
Hemlock	19.4		28						17	9	2	
Red alder	8		4								4	
Sale Total			3,588									

**MINIMUM BID:** \$ 981,000.00

**BID METHOD:** Sealed Bids

**PERFORMANCE**

**SECURITY:** \$ 100,000.00

**SALE TYPE:** Lump Sum

**EXPIRATION DATE:** September 30, 2015

**ALLOCATION:** Export Restricted

**BID DEPOSIT:** \$98,100.00 or Bid Bond. Said deposit shall constitute an opening bid at the appraised price.

**HARVEST METHOD:** Cable, Shovel, Forwarder and Track skidder. Harvesting activities are estimated to be 70% ground-based and 30% cable system yarding. Ground-based harvesting equipment is restricted to slopes of 40% and less, and allowed only during dry soil conditions. See clause H-140 and Schedule L for further harvest requirements. A detailed felling and yarding plan shall be required prior to any harvest activities and approved in writing by the Contract Administrator. Ground Based Yarding will not be permitted from November 1 to May 1 unless authorized in writing by the Contract Administrator.

**ROADS:** 4.31 stations of required construction. 94.67 stations of optional construction. 224.39 stations of required pre-haul maintenance. 13.03 stations of heavy abandonment. 6.64 stations of light abandonment. Rock for construction, reconstruction, and pre-haul maintenance under this contract may be obtained at no cost to the Purchaser from the W-



## TIMBER NOTICE OF SALE

---

1200 Pit and designated stockpile located in Section 31, Township 03 North, Range 05 East, W.M. Any damage to any road resulting from any harvest operations will be repaired at the Purchaser's expense unless authorized by the Contract Administrator. The Purchaser is required to do the heavy abandonment work prior to any road construction, pre-haul maintenance or harvesting operations begin. Road construction will not be permitted from October 1 to April 30 unless authorized in writing by the Contract Administrator. Road construction, pre-haul maintenance, right-of-way timber falling and yarding, pit operations, or operation of heavy equipment are restricted from March 1 to July 31 on the W-1281A road at stations 16+22 to 41+52 and the W-1281B road at stations 00+00 to 9+15. If in the opinion of the Contract Administrator excessive road damage or rutting is occurring the Contract Administrator is required to cease the road construction operation until maintenance or repair work has been completed, or weather conditions improve. Operations must stop until authority to continue road work is granted, in writing, by the Contract Administrator. The Purchaser shall construct the W-1280 road stations from 29+65 to 33+96 and W-1281A road stations 00+00 to 16+22 in accordance with the construction stakes and reference points set in the field for grade and alignment. Road work is within close proximity to utility lines. The Purchaser is responsible for all notifications to the proper authority. Purchaser will need to notify BPA a minimum of 5 calendar days prior to any operations near power lines. Geotextile shall be placed on the road prior to rocking on the following roads: the W-1281-A from stations 07+59 to 11+28 and 17+15 to 20+62, and the W-1281B from 00+00 to 01+75. The hauling of forest products will not be permitted from March 1 to September 30 unless authorized in writing by the Contract Administrator. Hauling timing restrictions will be enforced only on the W-1281A road at stations 16+22 to 41+52 and the W1281B road at stations 00+00 to 9+15. On all other roads if in the opinion of the Contract Administrator excessive road damage or rutting is occurring the Contract Administrator is required to cease the hauling operation until maintenance or repair work has been completed, or weather conditions improve. Operations must stop until authority to continue hauling is granted, in writing, by the Contract Administrator.

### ACREAGE DETERMINATION

**CRUISE METHOD:** The sale acres were determined by GPS. The sale area was cruised using a variable plot cruise method.

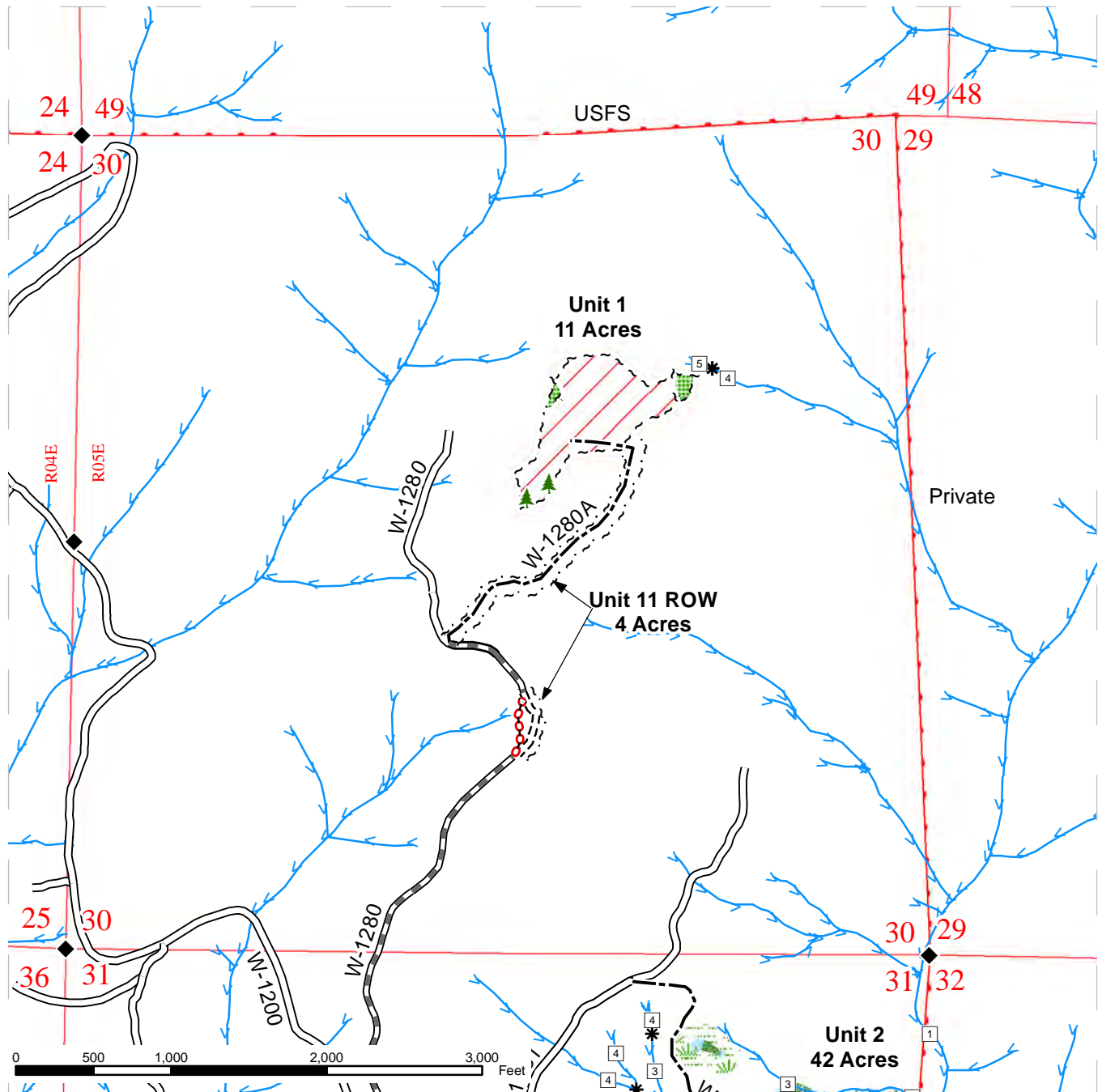
**FEES:** \$47,500.00 is due on day of sale. \$9.00 per MBF is due upon removal. These are in addition to the bid price.

**SPECIAL REMARKS:** A PCP 1-1 key will be needed for the gates on the BPA-100 and W-1280 roads. Gate locations are shown on the driving map. Keys are available at the Pacific Cascade Region office in Castle Rock. Cruise estimates indicate some volume as High Quality 2 saw, as well as some Utility grade volume.

# TIMBER SALE MAP

**SALE NAME:** WESTERN WILDBOY CK  
**AGREEMENT#:** 30-089115  
**TOWNSHIP(S):** T03R05E  
**TRUST(S):** State Forest Transfer (01), Capitol Grant (07)

**REGION:** Pacific Cascade  
**COUNTY(S):** Skamania  
**ELEVATION RGE:** 980'-2350'

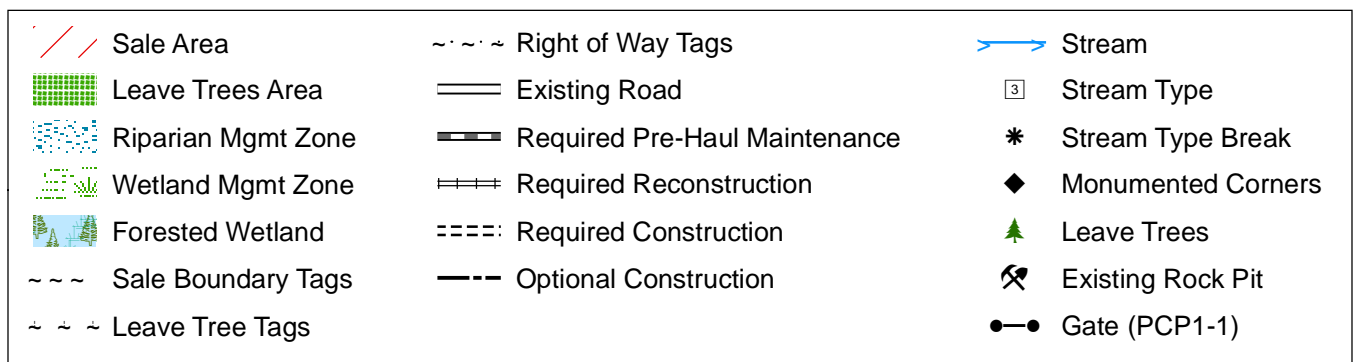
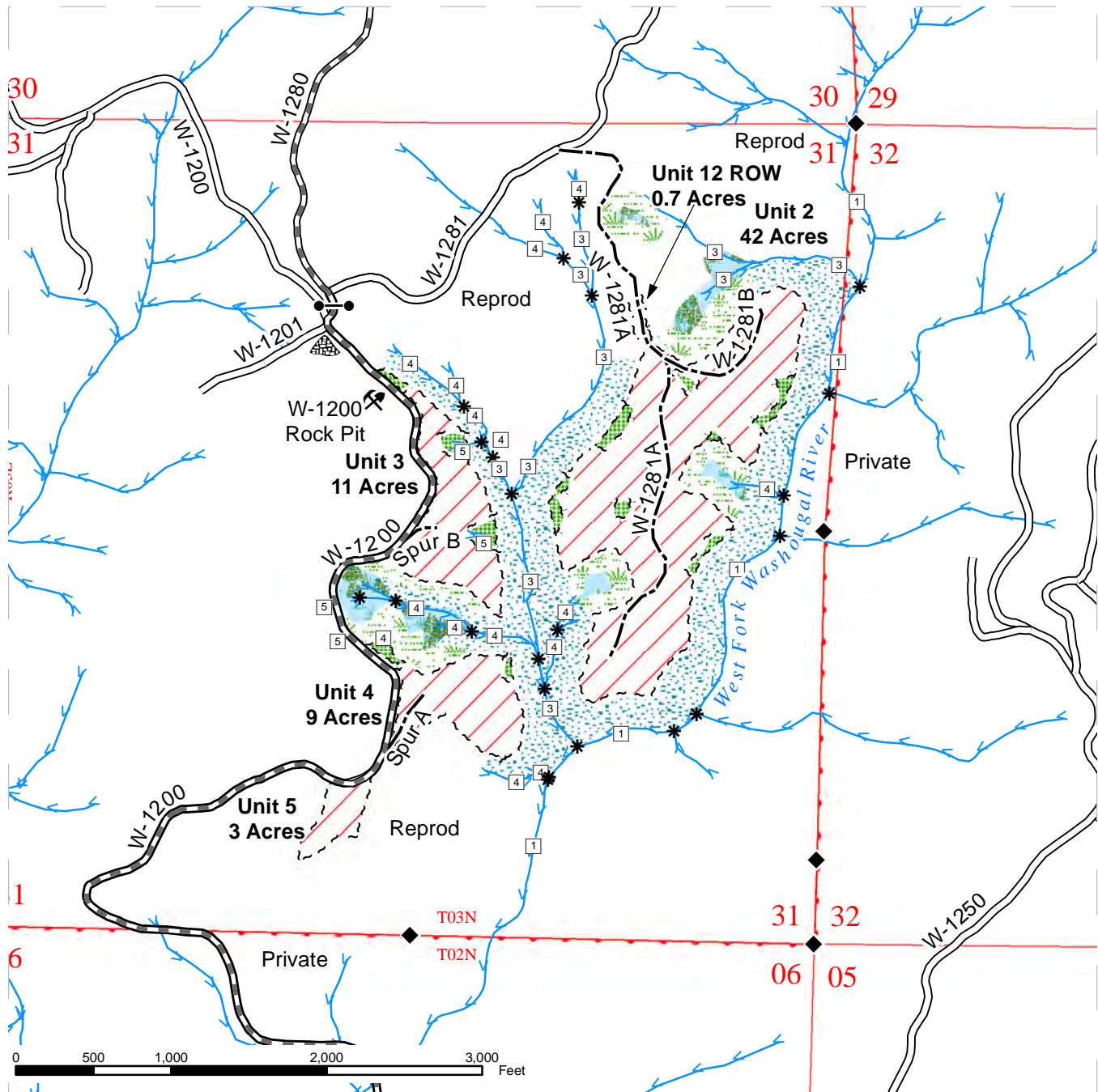


Sale Area	Right of Way Tags	Stream
Leave Trees Area	Existing Road	Stream Type
Riparian Mgmt Zone	Required Pre-Haul Maintenance	Stream Type Break
Wetland Mgmt Zone	Required Reconstruction	Monumented Corners
Forested Wetland	Required Construction	Leave Trees
Sale Boundary Tags	Optional Construction	Existing Rock Pit
Leave Tree Tags	Required Abandonment	Gate (PCP1-1)

# TIMBER SALE MAP

**SALE NAME:** WESTERN WILDBOY CK  
**AGREEMENT#:** 30-089115  
**TOWNSHIP(S):** T03R05E  
**TRUST(S):** State Forest Transfer (01), Capitol Grant (07)

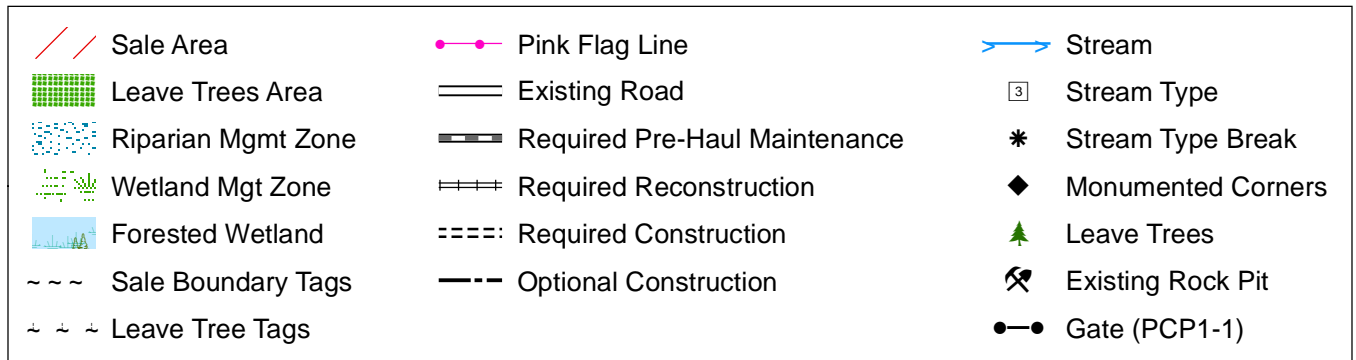
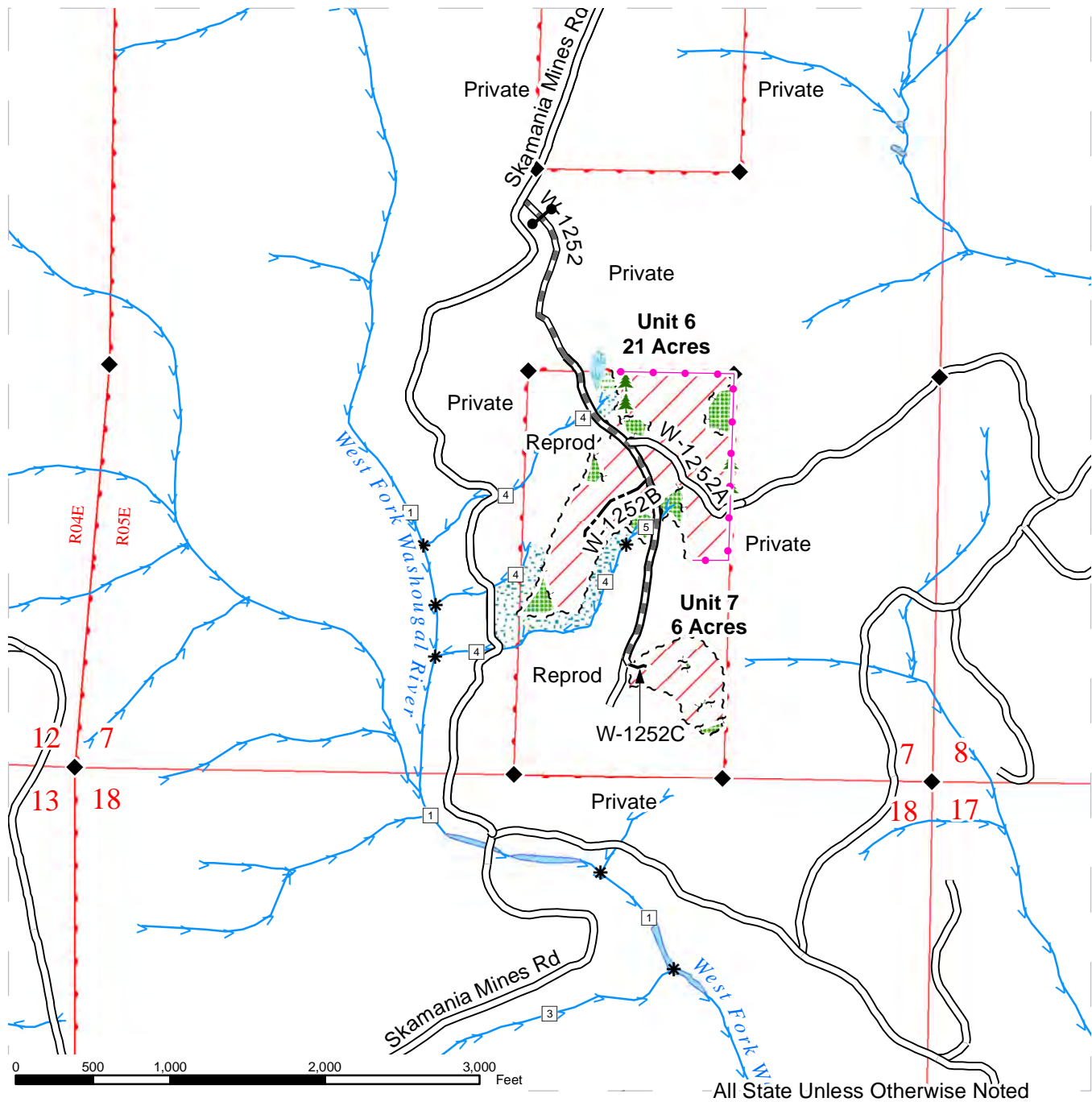
**REGION:** Pacific Cascade  
**COUNTY(S):** Skamania  
**ELEVATION RGE:** 980'-2350'



# TIMBER SALE MAP

**SALE NAME:** WESTERN WILDBOY CK  
**AGREEMENT#:** 30-089115  
**TOWNSHIP(S):** T02R05E  
**TRUST(S):** State Forest Transfer (01), Capitol Grant (07)

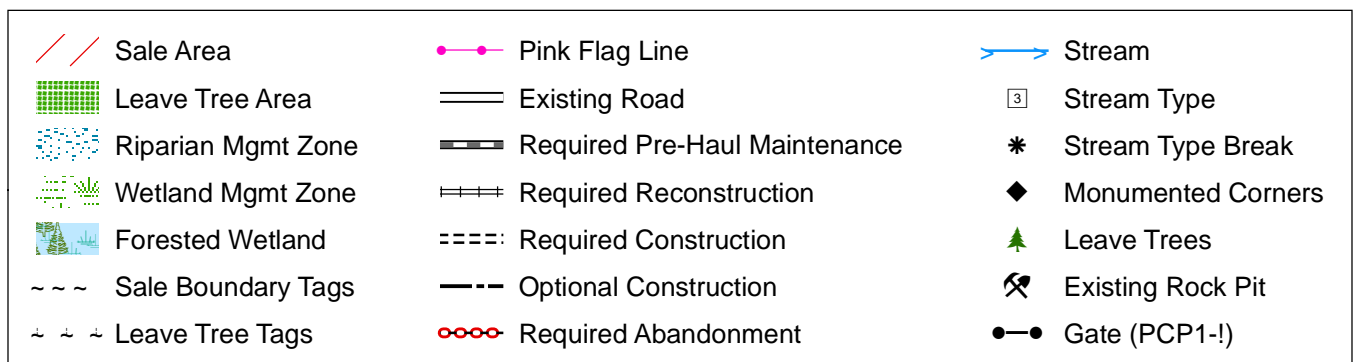
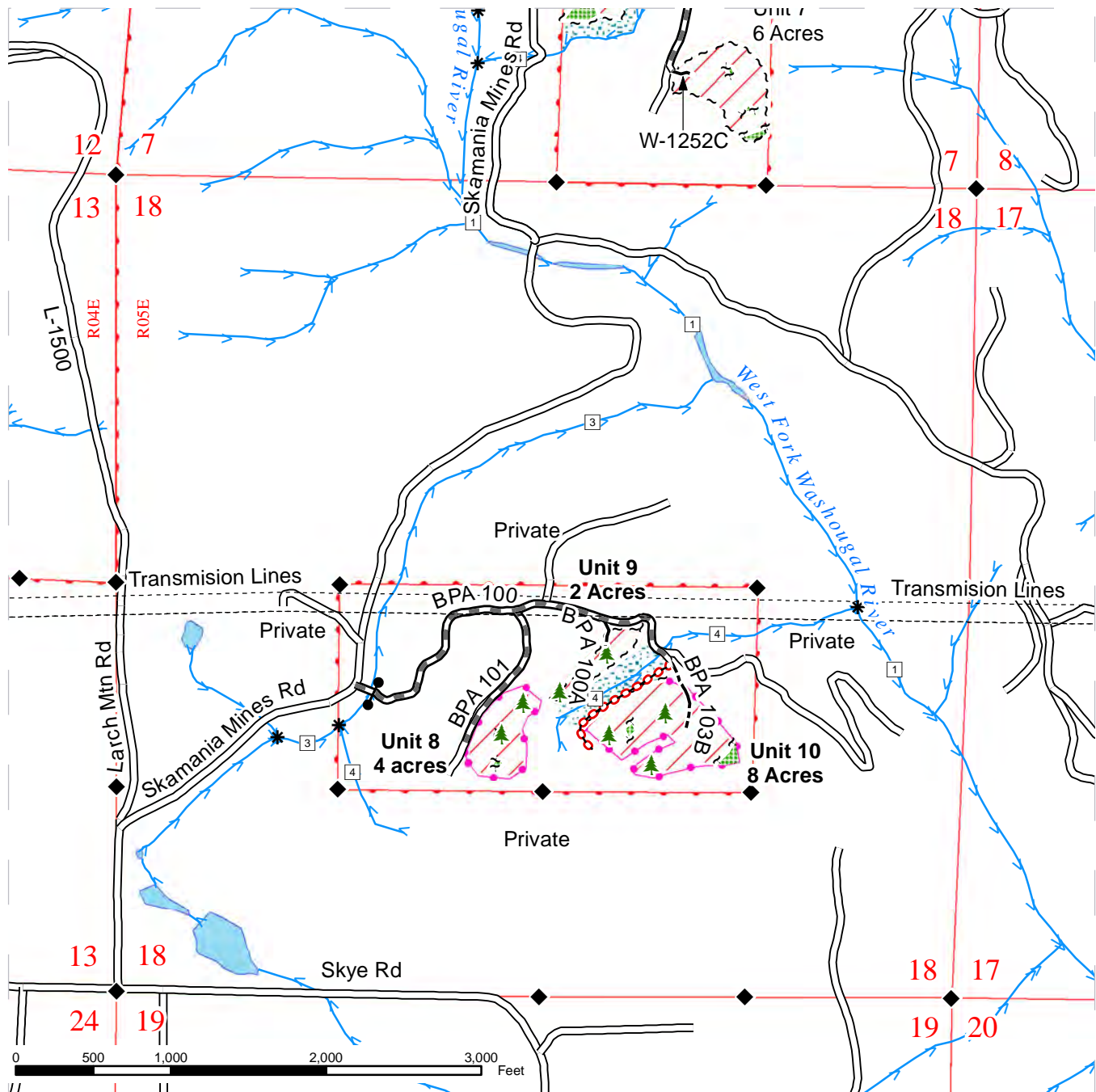
**REGION:** Pacific Cascade  
**COUNTY(S):** Skamania  
**ELEVATION RGE:** 980'-2350'



# TIMBER SALE MAP

**SALE NAME:** WESTERN WILDBOY CK  
**AGREEMENT#:** 30-089115  
**TOWNSHIP(S):** T02R05E  
**TRUST(S):** State Forest Transfer (01), Capitol Grant (07)

**REGION:** Pacific Cascade  
**COUNTY(S):** Skamania  
**ELEVATION RGE:** 980'-2350'

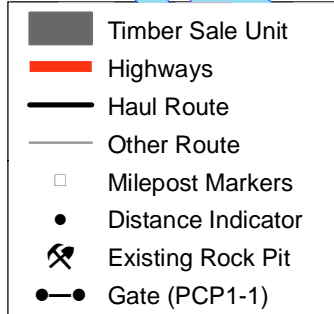




# DRIVING MAP

**SALE NAME:** WESTERN WILDBOY CK  
**AGREEMENT#:** 30-089115  
**TOWNSHIP(S):** T02R05E, T03R05E  
**TRUST(S):** State Forest Transfer (01), Capital Grant (07)

**REGION:** Pacific Cascade  
**COUNTY(S):** Skamania  
**ELEVATION RGE:** 980'-2350'



## DRIVING DIRECTIONS:

At mile post marker 16 on HWY 14 head north on Washougal River rd.  
 Follow Washougal River Road for approximately 6.8 miles.  
 Turn left onto Hughes Rd. and follow for approximately 3.2 miles.  
 Turn left onto Skamania Mines Rd. and follow for approximately 0.5 miles.  
 The BPA 100 rd. is on your right and accesses units 8, 9 and 10  
 Continue on Skamania Mines Rd. for approximately 1.8 miles.  
 Turn right onto the W-1252 Rd. to access units 6 and 7.  
 Continue on Skamania Mines Rd. for approximately 0.7 miles.

Veer left onto the W-1200 and follow for approximately 1.4 miles  
 Unit 5 is on the right.  
 Unit 4 and 3 are on the right just north of unit 5.  
 Follow the W-1200 to the W-1280. Go through the Gate  
 Turn left onto the W-1281 to access unit 2.  
 Follow the W-1280 to access unit 1.





## TIMBER NOTICE OF SALE

**SALE NAME:** SHUDDER

**AGREEMENT NO:** 30-088958

**AUCTION:** June 19, 2013 starting at 10:00 a.m.,  
Northwest Region Office, Sedro Woolley, WA

**COUNTY:** Snohomish

**SALE LOCATION:** Sale located approximately 14 miles northeast of Arlington, WA.

**PRODUCTS SOLD  
AND SALE AREA:**

All timber bounded by white timber sale boundary tags, adjacent young stands and the EB-29, EB-38 and EB-3803 roads, except trees marked with blue paint on the bole and root collar, forest products tagged out by yellow leave tree area tags and cedar snags, preexisting dead and down cedar trees and logs in Unit #1 (collectively labeled 1A and 1B).

All timber bounded by white timber sale boundary tags and adjacent young stands, except trees marked with blue paint on the bole and root collar, forest products tagged out by yellow leave tree area tags and cedar snags, preexisting dead and down cedar trees and logs in Unit #2 and 3.

The above described products on part(s) of Sections 14, 22, 23 and 27 all in Township 32 North, Range 6 East, W.M., containing 116 acres, more or less.

**CERTIFICATION:** This sale is certified under the Sustainable Forestry Initiative® program Standard (cert no: BV-SFIS-US09000572)

**ESTIMATED SALE VOLUMES AND QUALITY:**

Species	Avg DBH	Ring Count	Total MBF	MBF by Grade								UT
				1P	2P	3P	SM	1S	2S	3S	4S	
Hemlock	19	8	1,897						1,049	703	126	19
Red alder	17		638						267	142	202	27
Red cedar	22		589							540	49	
Douglas fir	33	7	359				80		251	25	1	2
Cottonwood	25		146					101	31		7	7
Maple	23		15						12	2		1
Sale Total			3,644									

**MINIMUM BID:** \$1,277,000.00

**BID METHOD:** Sealed Bids

**PERFORMANCE  
SECURITY:**

\$100,000.00

**SALE TYPE:** Lump Sum

**EXPIRATION DATE:** September 30, 2015

**ALLOCATION:** Export Restricted

**BID DEPOSIT:** \$127,700.00 or Bid Bond. Said deposit shall constitute an opening bid at the appraised price.

**HARVEST METHOD:** Cable; cable or shovel on sustained slopes 35% or less. Falling and Yarding will not be permitted from November 1 to March 31 unless authorized in writing by the Contract Administrator (THIS PERTAINS TO GROUND-BASED EQUIPMENT ONLY) to reduce soil damage and erosion.

**ROADS:** 53.14 stations of optional construction. 8.55 stations of optional reconstruction. 31.86 stations of existing road to be abandoned. 53.14 stations of road to be abandoned if built.

## TIMBER NOTICE OF SALE

---

Development of an existing hardrock source (EB-3803 Hardrock Pit) at station 13+16 of the EB-38 Road will involve clearing, stripping, drilling, shooting and processing rock to generate approximately 93 cubic yards of riprap and approximately 5,285 cubic yards of 3-inch-minus ballast rock. This rock is available at no cost on State land.

Road construction, reconstruction, road abandonment, and the hauling of rock will not be permitted from November 1 to March 31 unless authorized in writing by the Contract Administrator to reduce soil damage and siltation. The hauling of forest products will not be permitted from November 1 to March 31 unless authorized in writing by the Contract Administrator to reduce soil damage and siltation.

### **ACREAGE DETERMINATION**

**CRUISE METHOD:** Acres determined by GPS traverse. 121.1 acres gross. 5.3 acres deducted for green tree retention clumps 115.8 acres net. Cruised using variable plot method. Expansion factor used is 40.00 and 62.50. Sighting height is 4.5 feet. A total of 63 plots were taken.

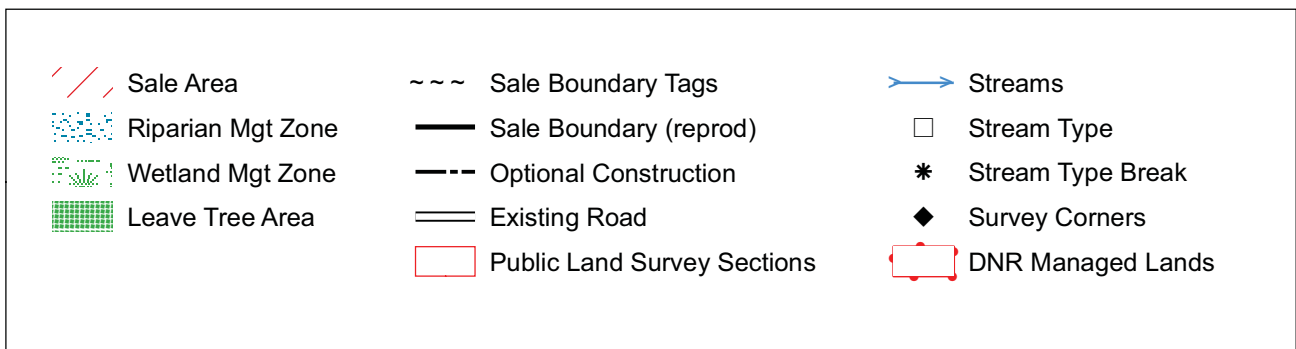
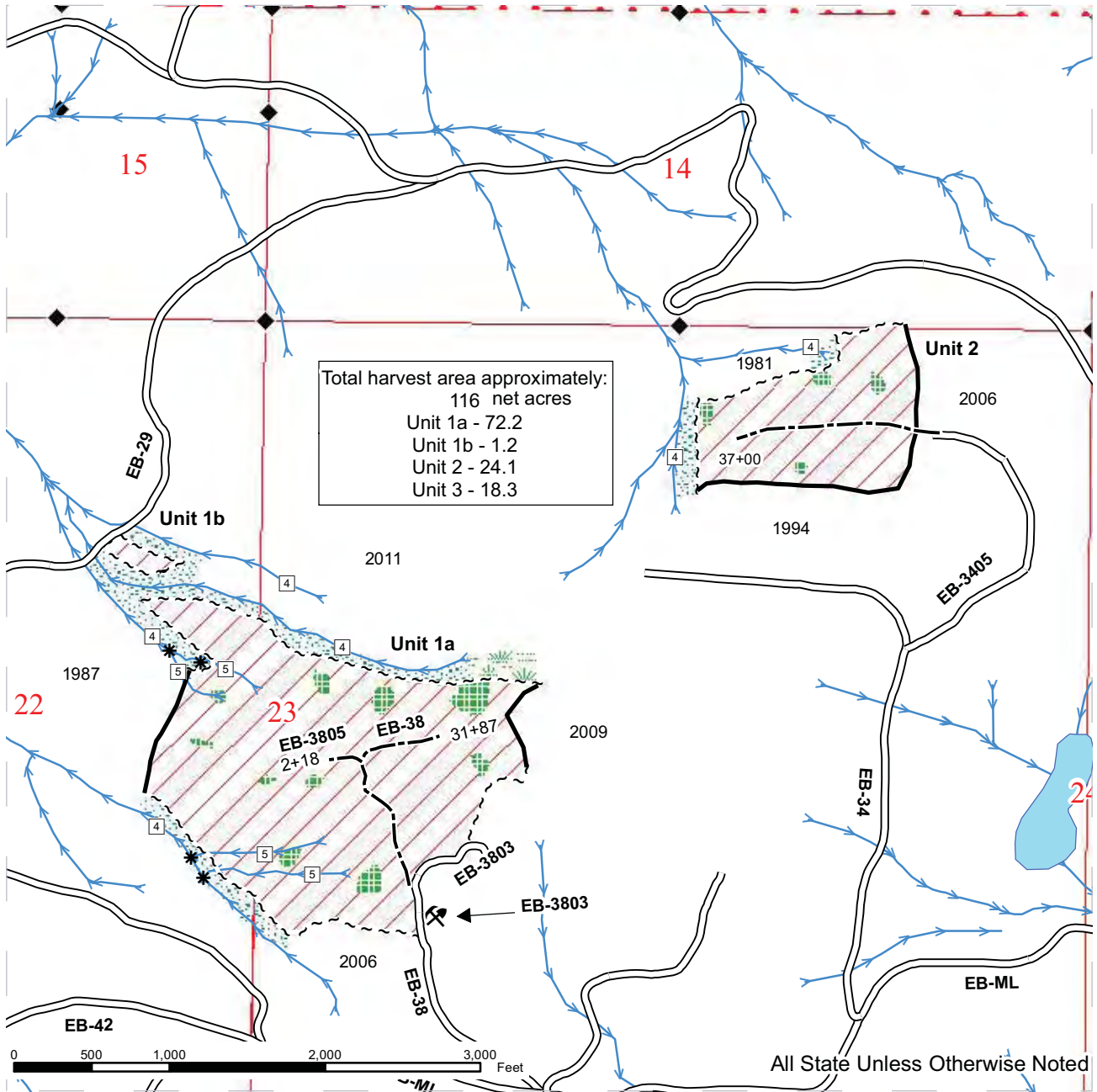
**FEES:** \$48,283.00 is due on day of sale. \$9.00 per MBF is due upon removal. These are in addition to the bid price.

**SPECIAL REMARKS:** None.

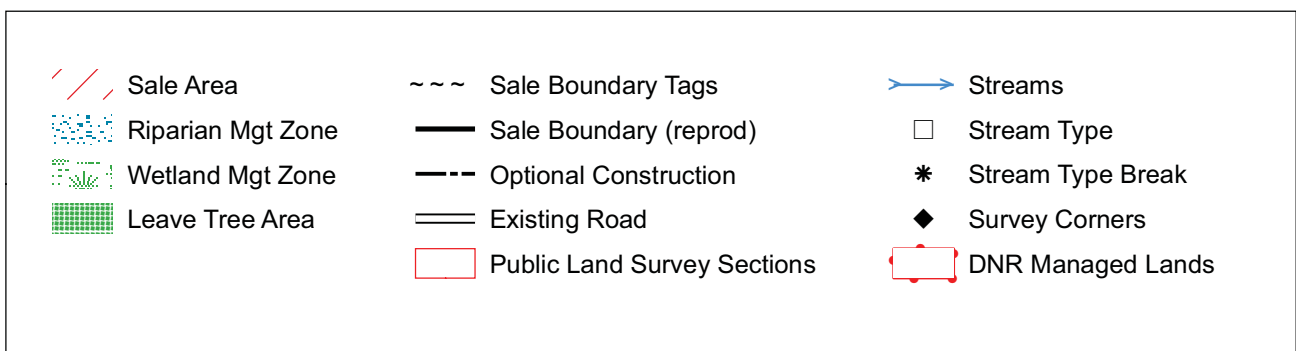
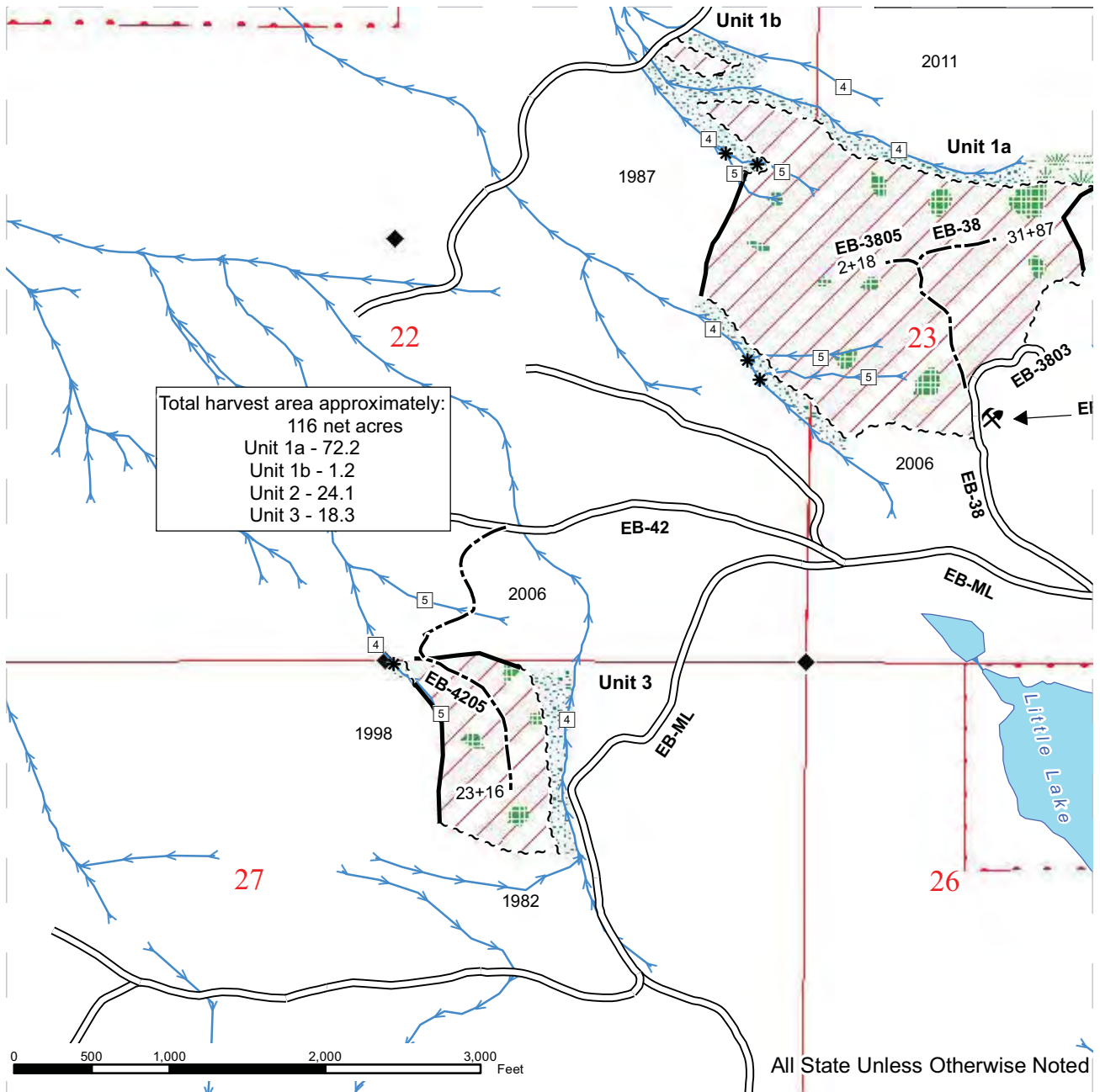
# TIMBER SALE MAP

SALE NAME: SHUDDER  
 AGREEMENT#: 88958  
 TOWNSHIP(S): T32R06E  
 TRUST(S): State Forest Transfer(1)

REGION: Northwest Region  
 COUNTY(S): SNOHOMISH  
 ELEVATION RGE: 700-1766



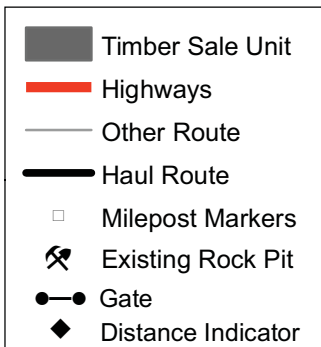
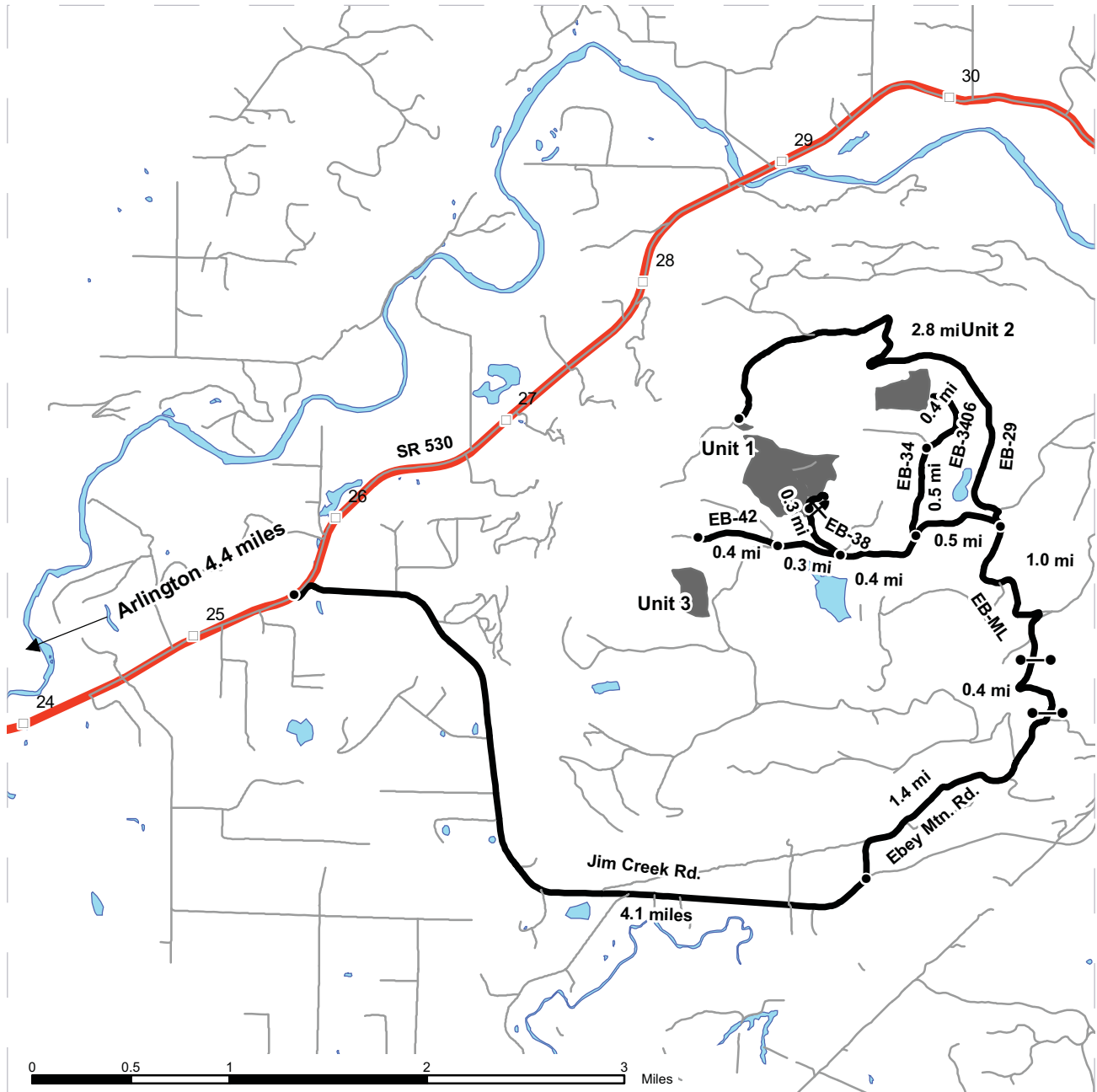
**REGION:** Northwest Region  
**COUNTY(S):** SNOHOMISH  
**ELEVATION RGE:** 700-1766



## DRIVING MAP

SALE NAME: SHUDDER  
 AGREEMENT#: 88958  
 TOWNSHIP(S): T32R06E  
 TRUST(S): State Forest Transfer(1)

REGION: Northwest Region  
 COUNTY(S): SNOHOMISH  
 ELEVATION RGE: 700-1766



### DRIVING DIRECTIONS:

The proposed timber sale is located northeast of Arlington. From Arlington, follow SR 530 east 4.4 miles. Turn right onto Jim Creek Road and follow 4.1 miles. Turn left onto Ebey Mountain Road (private) and proceed to a private electronic gate (code to private gate can be obtained from Region office)-1.4 miles. Ebey Mountain Mainline (EB-ML) will begin at the State Lands gate up the road an additional 0.4 miles. Travel 1.0 miles on EB-ML.

To access unit 1b turn right onto EB-29 and travel for 2.8 miles.

To access unit 2 veer left at the junction of EB-ML and EB-29 and continue on EB-ML for 0.5 miles.

Turn right onto EB-34 and travel 0.5 miles. Turn right and travel 0.4 miles on EB-3406 to where existing road ends.

To access unit 1a, continue for 0.4 miles on the EB-ML from the junction of EB-ML and EB-34. Turn right onto EB-38 and travel for 0.3 miles past the EB-3803 rock pit to where existing road ends.

To access unit 3, continue for 0.3 miles on the EB-ML from the junction of EB-ML and EB-38. Turn right onto EB-42 and travel for 0.4 miles. The northern boundary of the unit is visible and located directly south from this point.





## TIMBER NOTICE OF SALE

**SALE NAME:** SAY AGAIN

**AGREEMENT NO:** 30-089219

**AUCTION:** June 19, 2013 starting at 10:00 a.m.,  
Northwest Region Office, Sedro Woolley, WA

**COUNTY:** Snohomish

**SALE LOCATION:** Sale located approximately 8 miles southeast of Granite Falls, WA.

**PRODUCTS SOLD  
AND SALE AREA:**

All timber bounded by white timber sale boundary tags, adjacent young stands and the PD-28 Road, except trees marked with blue paint on the bole and root collar, forest products tagged out by yellow leave tree area tags, and cedar snags, preexisting dead and down cedar trees and cedar logs in Unit #1 (collectively labeled Unit 1A, 1B, 1C).

All timber bounded by white timber sale boundary tags, adjacent young stands and the EK-ML Road, except trees marked with blue paint on the bole and root collar, forest products tagged out by yellow leave tree area tags, and cedar snags, preexisting dead and down cedar trees and cedar logs in Unit #2 (collectively labeled Unit 2A, 2B, 2C).

All timber bounded by orange right of way tags, except that title to the timber within the right of way tags is not conveyed to the Purchaser unless the road segment is actually constructed.

The above described products on part(s) of Sections 1, 2, 11 and 12 all in Township 29 North, Range 7 East, W.M., containing 109 acres, more or less.

**CERTIFICATION:** This sale is certified under the Sustainable Forestry Initiative® program Standard (cert no: BV-SFIS-US09000572)

**ESTIMATED SALE VOLUMES AND QUALITY:**

Species	Avg DBH	Ring Count	Total MBF	MBF by Grade								
				1P	2P	3P	SM	1S	2S	3S	4S	UT
Hemlock	17		2,091						1,048	848	177	18
Douglas fir	22	8	1,797				209		1,232	299	54	3
Red cedar	19		830							760	70	
Red alder	15		108						23	35	36	14
Cottonwood	31		52						49			3
Maple	15		51						10	13	25	3
Sale Total			4,929									

**MINIMUM BID:** \$1,734,000.00

**BID METHOD:** Sealed Bids

**PERFORMANCE**

**SECURITY:** \$100,000.00

**SALE TYPE:** Lump Sum

**EXPIRATION DATE:** September 30, 2015

**ALLOCATION:** Export Restricted

**BID DEPOSIT:** \$173,400.00 or Bid Bond. Said deposit shall constitute an opening bid at the appraised price.

**HARVEST METHOD:** Cable; cable or shovel on sustained slopes 35% or less. Falling and Yarding will not be permitted from November 1 to March 31 unless authorized in writing by the Contract Administrator (THIS PERTAINS TO GROUND-BASED EQUIPMENT ONLY) to reduce soil damage and erosion.



## TIMBER NOTICE OF SALE

---

**ROADS:** 79.24 stations of optional construction. 34.18 stations of existing road to be abandoned.  
79.24 stations of road to be abandoned if built.

Development of existing hard rock sources (EK-6612 Hard Rock Pit at Station 64+30 of the EK-66 Road and PD-34 Hard Rock Pit at Station 181+10 of the PD-ML Road) will involve clearing, stripping, drilling, shooting, and processing rock to generate riprap and 3-inch minus ballast.

An estimated total quantity of rock needed for this proposal: 448 cubic yards of riprap and 6,620 cubic yards of ballast rock. This rock is available at no cost on State land.

Road construction, road abandonment, and the hauling of rock will not be permitted from November 1 to March 31 unless authorized in writing by the Contract Administrator to reduce soil damage and siltation. The hauling of forest products will not be permitted from November 1 to March 31 unless authorized in writing by the Contract Administrator to reduce soil damage and siltation.

### ACREAGE DETERMINATION

**CRUISE METHOD:** Acres determined by GPS traverse. 111.1 acres gross. 2.3 acres deducted for green tree retention clumps. 108.8 acres net. Cruised using variable plot method. Expansion factor used is 54.40. Sighting height is 4.5 feet. A total of 63 plots were taken.

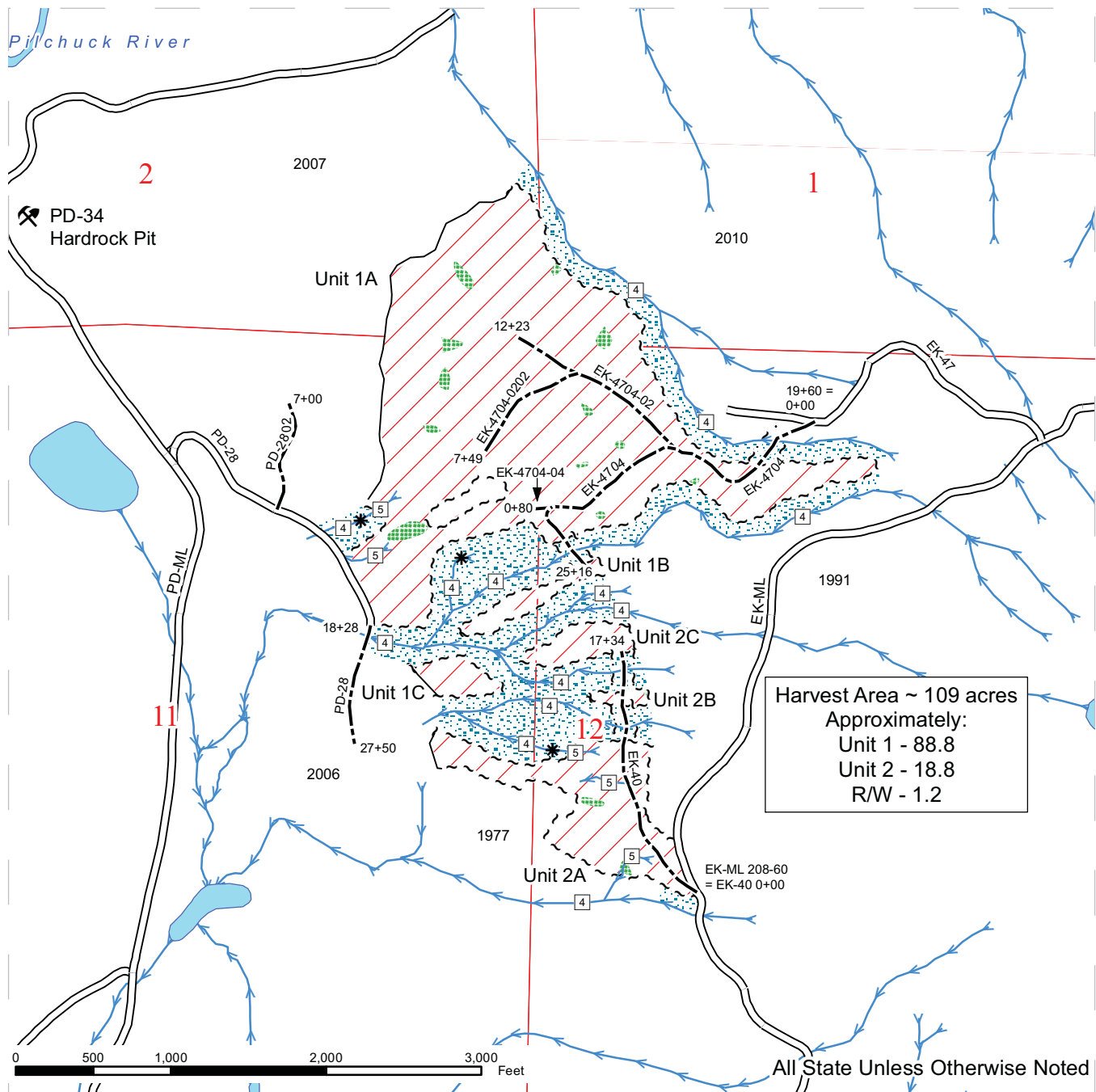
**FEES:** \$65,309.25 is due on day of sale. \$9.00 per MBF is due upon removal. These are in addition to the bid price.

**SPECIAL REMARKS:** 1. HQ DF noted within the sale area. See cruise for further details (approximately 57mbf of the above listed DF 2S is deemed high quality by the Department).

# TIMBER SALE MAP

**SALE NAME:** SAYAGAIN  
**AGREEMENT#:** 30-089219  
**TOWNSHIP(S):** T29R07E  
**TRUST(S):** State Forest Transfer(1)

**REGION:** Northwest Region  
**COUNTY(S):** SNOHOMISH  
**ELEVATION RGE:** 847-1583



## Legend

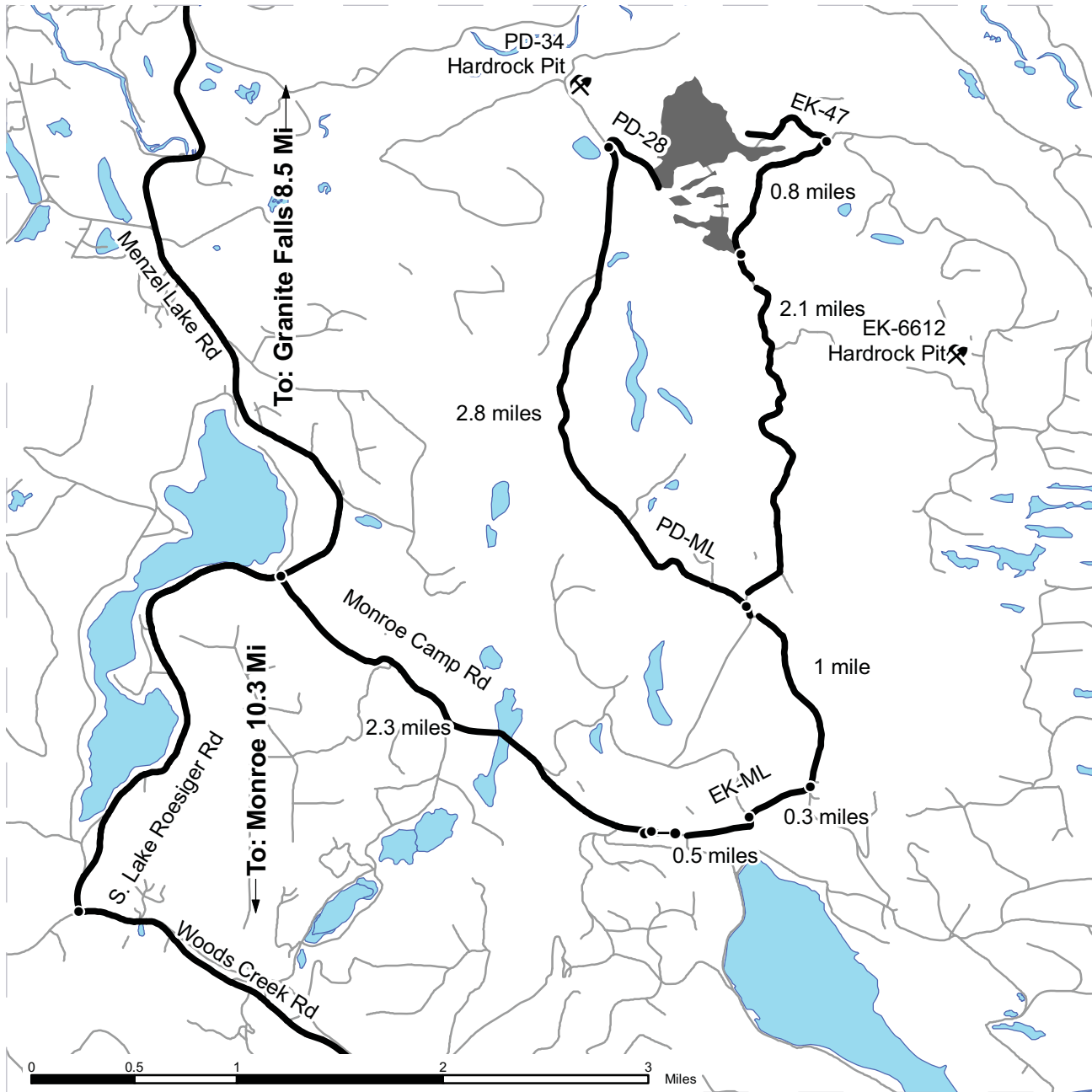
- |                   |                         |                   |
|-------------------|-------------------------|-------------------|
| Sale Area         | Sale Boundary Tags      | Streams           |
| Leave Tree Area   | Sale Boundary (No Tags) | Stream Type       |
| Riparian Mgt Zone | Right of Way Tags       | Stream Type Break |
|                   | Existing Roads          | Rock Pit          |
|                   | Optional Construction   |                   |



## DRIVING MAP

SALE NAME: SAYAGAIN  
 AGREEMENT#: 30-089219  
 TOWNSHIP(S): T29R07E  
 TRUST(S): State Forest Transfer(1)

REGION: Northwest Region  
 COUNTY(S): SNOHOMISH  
 ELEVATION RGE: 847-1583



	Timber Sale Unit
	Highways
	Haul Route
	Open Water
	Rock Pit
	Distance Indicator
	Gate

### DRIVING DIRECTIONS:

To access Say Again Timber Sale: From Granite Falls, travel south towards Lake Roseiger on Menzel Lake Road for approximate 6 miles. Continue onto S Lake Roseiger Road and follow for approximately 2 miles to Lake Roseiger Store. Turn left onto Monroe Camp Road and follow for approximately 2.3 miles to EK-ML Gate. Continue ahead for 0.5 miles and bear right. Continue 0.3 miles and bear left. Continue 1.0 mile and bear right. Continue approximately 2.1 miles and Unit 2 will be on the west side of the road. For Unit 1, continue an additional 0.8 miles to a junction and turn left onto EK-47. Follow EK-47 until end of road for access to Unit 1.



## TIMBER NOTICE OF SALE

**SALE NAME:** *FOOLS GOLD*

**AGREEMENT NO:** 30-089469

**AUCTION:** June 19, 2013 starting at 10:00 a.m.,  
Northwest Region Office, Sedro Woolley, WA

**COUNTY:** Snohomish

**SALE LOCATION:** Sale located approximately 10 miles east of Arlington, WA.

### PRODUCTS SOLD

**AND SALE AREA:** All timber bounded by white timber sale boundary tags, adjacent young stands and the JC-22 Road, except trees marked with blue paint on the bole and root collar, forest products tagged out by yellow leave tree area tags, and cedar snags, preexisting dead and down cedar trees and cedar logs in Unit #1.

All timber bounded by white timber sale boundary tags, adjacent young stands and the JC-22 and JC-2224-06 roads, except trees marked with blue paint on the bole and root collar, forest products tagged out by yellow leave tree area tags, and cedar snags, preexisting dead and down cedar trees and cedar logs in Unit #2.

The above described products on part(s) of Sections 12 and 13 all in Township 31 North, Range 6 East, W.M., containing 84 acres, more or less.

**CERTIFICATION:** This sale is certified under the Sustainable Forestry Initiative® program Standard (cert no: BV-SFIS-US09000572)

### ESTIMATED SALE VOLUMES AND QUALITY:

Species	Avg DBH	Ring Count	Total MBF	MBF by Grade								
				1P	2P	3P	SM	1S	2S	3S	4S	UT
Hemlock	17		2,292				151		1,088	873	138	42
Red cedar	17		701							632	69	
Cottonwood	24		195					151	33		3	8
Silver fir	22		188				33		111	38	6	
Douglas fir	35	8	159				59		81	18		1
Maple	17		149						34	75	27	13
Red alder	22		18							13	4	1
Sale Total			3,702									

**MINIMUM BID:** \$1,314,000.00

**BID METHOD:** Sealed Bids

### PERFORMANCE

**SECURITY:** \$100,000.00

**SALE TYPE:** Lump Sum

**EXPIRATION DATE:** September 30, 2015

**ALLOCATION:** Export Restricted

**BID DEPOSIT:** \$131,400.00 or Bid Bond. Said deposit shall constitute an opening bid at the appraised price.

**HARVEST METHOD:** Cable; cable or shovel on sustained slopes 35% or less. Falling and Yarding will not be permitted from November 1 to March 31 unless authorized in writing by the Contract Administrator (THIS PERTAINS TO GROUND-BASED EQUIPMENT ONLY) to reduce soil damage and erosion.

**ROADS:** 91.50 stations of required reconstruction. 38.77 stations of optional construction. 38.77 stations of road to be abandoned if built.

## TIMBER NOTICE OF SALE

---

Development of an existing hardrock source (JC-2211 Hard rock pit) at station 58+10 of the JC-22 road. Development will involve clearing, stripping, drilling, shooting, and processing rock to generate riprap and 3-inch-minus ballast.

Development of an existing hardrock source (JC-2228-06 Hard rock pit) at station 32+00 of the JC-2228 road. Development will involve clearing, stripping, drilling, shooting, and processing rock to generate riprap and 3-inch-minus ballast.

An estimated total quantity of rock needed for this proposal: 192 cubic yards of riprap and 3,793 cubic yards of ballast rock. This rock is available at no cost on State land.

Road construction, road reconstruction, road abandonment, and the hauling of rock will not be permitted from November 1 to March 31 unless authorized in writing by the Contract Administrator to reduce soil damage and siltation. The hauling of forest products will not be permitted from November 1 to March 31 unless authorized in writing by the Contract Administrator to reduce soil damage and siltation.

### **ACREAGE DETERMINATION**

**CRUISE METHOD:** Acres determined by GPS traverse. 83.7 acres net. Cruised using variable plot method. Expansion factor used is 62.00 with a 40.00 on minor species. Sighting height is 4.5 feet. A total of 70 plots were taken.

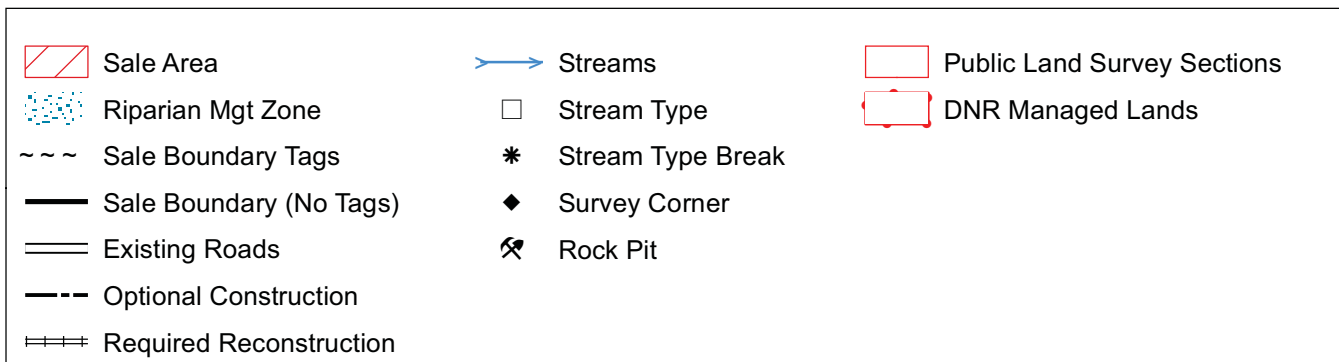
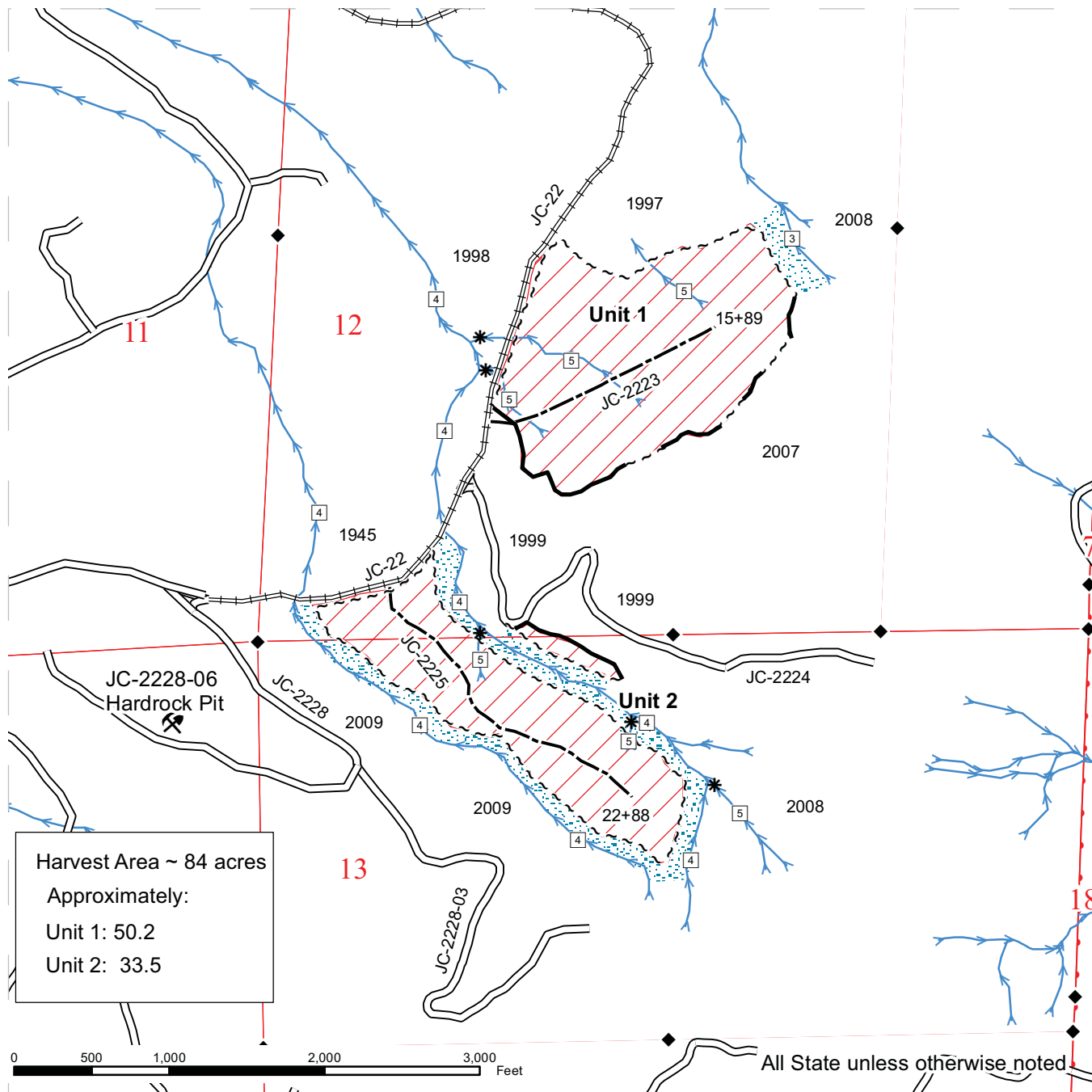
**FEES:** \$49,051.50 is due on day of sale. \$9.00 per MBF is due upon removal. These are in addition to the bid price.

**SPECIAL REMARKS:** 1. This sale contains between 500 and 1000 high quality redcedar utility poles. Most of the poles are transmission size and are in the north part of the sale. No formal cruise was conducted for cedar poles.

# TIMBER SALE MAP

**SALE NAME:** Fool's Gold  
**AGREEMENT#:** 30-089469  
**TOWNSHIP(S):** T31N R6E  
**TRUST(S):** Forest Transfer (01)

**REGION:** Northwest  
**COUNTY(S):** Snohomish  
**ELEVATION RGE:** 1400-1600

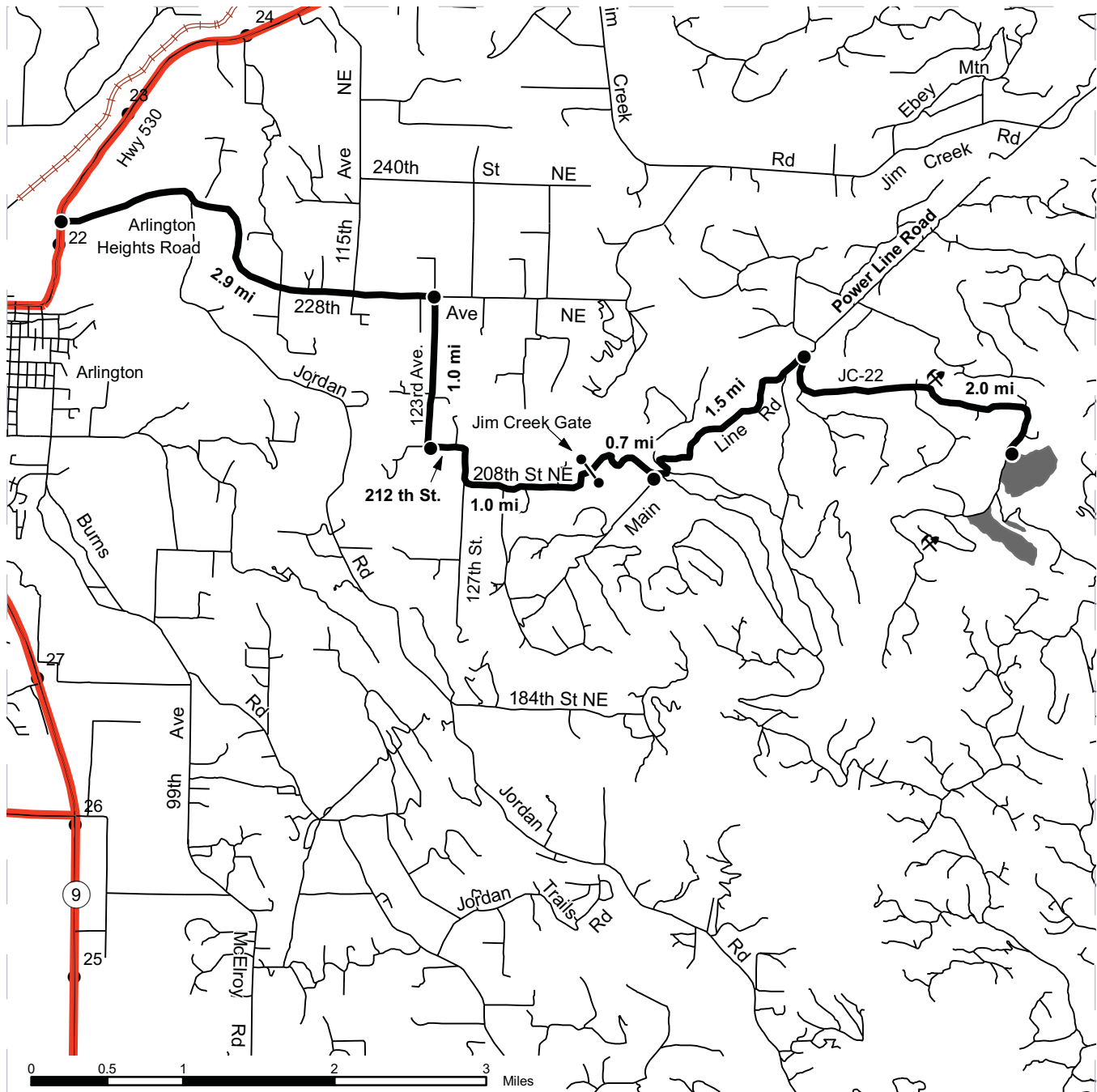




# DRIVING MAP

**SALE NAME:** Fool's Gold  
**AGREEMENT#:** 30-089469  
**TOWNSHIP(S):** T31N R6E  
**TRUST(S):** Forest Transfer (01)

**REGION:** Northwest  
**COUNTY(S):** Snohomish  
**ELEVATION RGE:** 1400-1600



	Access Route
	Existing Rock Pit
	Gate (Lock Type)
	Milepost Markers
	Highways
	Timber Sale

## Driving Directions:

From Arlington: Head north on Hwy 530 for 1.0 mile and turn right onto Arlington Heights Rd. Follow for 2.9 miles, then turn right at 123rd Ave and follow for 1.0 mile. Turn left at 212th St. and continue for 0.2 mile, then turn right on 127th and follow for 0.2 mile. Turn left off the main road on 208th St. and follow for 0.8 miles until reaching the Jim Creek (JC) yellow gate.

From this gate, follow the JC mainline for 0.8 mile until reaching the power lines. Keep left and continue on the power line road for 1.5 miles. Turn right and follow the JC-22 Rd. for 0.2 mile to the next junction and go left. Drive another 0.2 miles to the next junction and go right. Continue on the JC-22 Rd. for another 1.6 miles to the beginning of Fools Gold Timber Sale. Harvest units are on the left side of the JC-22 mainline.



## TIMBER NOTICE OF SALE

**SALE NAME:** CAMP ROAD

**AGREEMENT NO:** 30-089557

**AUCTION:** June 19, 2013 starting at 10:00 a.m.,  
Northwest Region Office, Sedro Woolley, WA

**COUNTY:** Snohomish

**SALE LOCATION:** Sale located approximately 2 miles northeast of Darrington, WA.

### PRODUCTS SOLD

**AND SALE AREA:** All timber bounded by white timber sale boundary tags, property lines, State Hwy 530 and the SSS-514 Road, except trees marked with blue paint on the bole and root collar, forest products tagged out by yellow leave tree area tags and cedar snags, preexisting dead and down cedar trees and cedar logs in the Unit.

The above described products on part(s) of Sections 6 and 7 all in Township 32 North, Range 10 East, W.M., containing 56 acres, more or less.

**CERTIFICATION:** This sale is certified under the Sustainable Forestry Initiative® program Standard (cert no: BV-SFIS-US09000572)

### ESTIMATED SALE VOLUMES AND QUALITY:

Species	Avg DBH	Ring Count	Total MBF	MBF by Grade								UT
				1P	2P	3P	SM	1S	2S	3S	4S	
Douglas fir	20	8	1,871						1,243	527	98	3
Cottonwood	29		66					45	16			5
Hemlock	12		44							21	23	
Maple	18		26							21	2	3
Red cedar	10		11							6	5	
Birch	13		3								2	1
Sale Total			2,021									

**MINIMUM BID:** \$782,000.00

**BID METHOD:** Sealed Bids

### PERFORMANCE

**SECURITY:** \$100,000.00

**SALE TYPE:** Lump Sum

**EXPIRATION DATE:** September 30, 2014

**ALLOCATION:** Export Restricted

**BID DEPOSIT:** \$78,200.00 or Bid Bond. Said deposit shall constitute an opening bid at the appraised price.

**HARVEST METHOD:** Cable; cable or shovel on sustained slopes 35% or less. Falling and Yarding will not be permitted from November 1 to March 31 unless authorized in writing by the Contract Administrator (THIS PERTAINS TO GROUND-BASED EQUIPMENT ONLY) to reduce soil damage and erosion.

**ROADS:** 19.69 stations of optional construction. 19.69 stations of road to be abandoned if built.

Development of an existing gravel source (SR-18 Gravel Source) at milepost 1.8 of the SR-ML Road will involve clearing, stripping, and processing rock to generate approximately 1,537 cubic yards of gravel ballast. This rock is available at no cost on State land.



## TIMBER NOTICE OF SALE

---

Road construction, road abandonment, and the hauling of rock will not be permitted from November 1 to March 31 unless authorized in writing by the Contract Administrator to reduce soil damage and siltation. The hauling of forest products will not be permitted from November 1 to March 31 unless authorized in writing by the Contract Administrator to reduce soil damage and siltation.

### ACREAGE DETERMINATION

**CRUISE METHOD:** Acres determined by GPS traverse. 79.8 acres gross. 3.4 acres deducted for green tree retention clumps, 16.0 acres deducted for RMZ/WMZ areas, and 3.4 acres deducted for existing road. 57.0 acres net. Cruised using variable plot method. Expansion factor used is 40.00 and 62.5. Sighting height is 4.5 feet. A total of 57 plots were taken.

**FEES:** \$26,778.25 is due on day of sale. \$9.00 per MBF is due upon removal. These are in addition to the bid price.

**SPECIAL REMARKS:** 1. HQ DF noted within the sale area. See cruise for further details (approximately 68 mbf of the above listed DF 2S is deemed high quality by the Department).

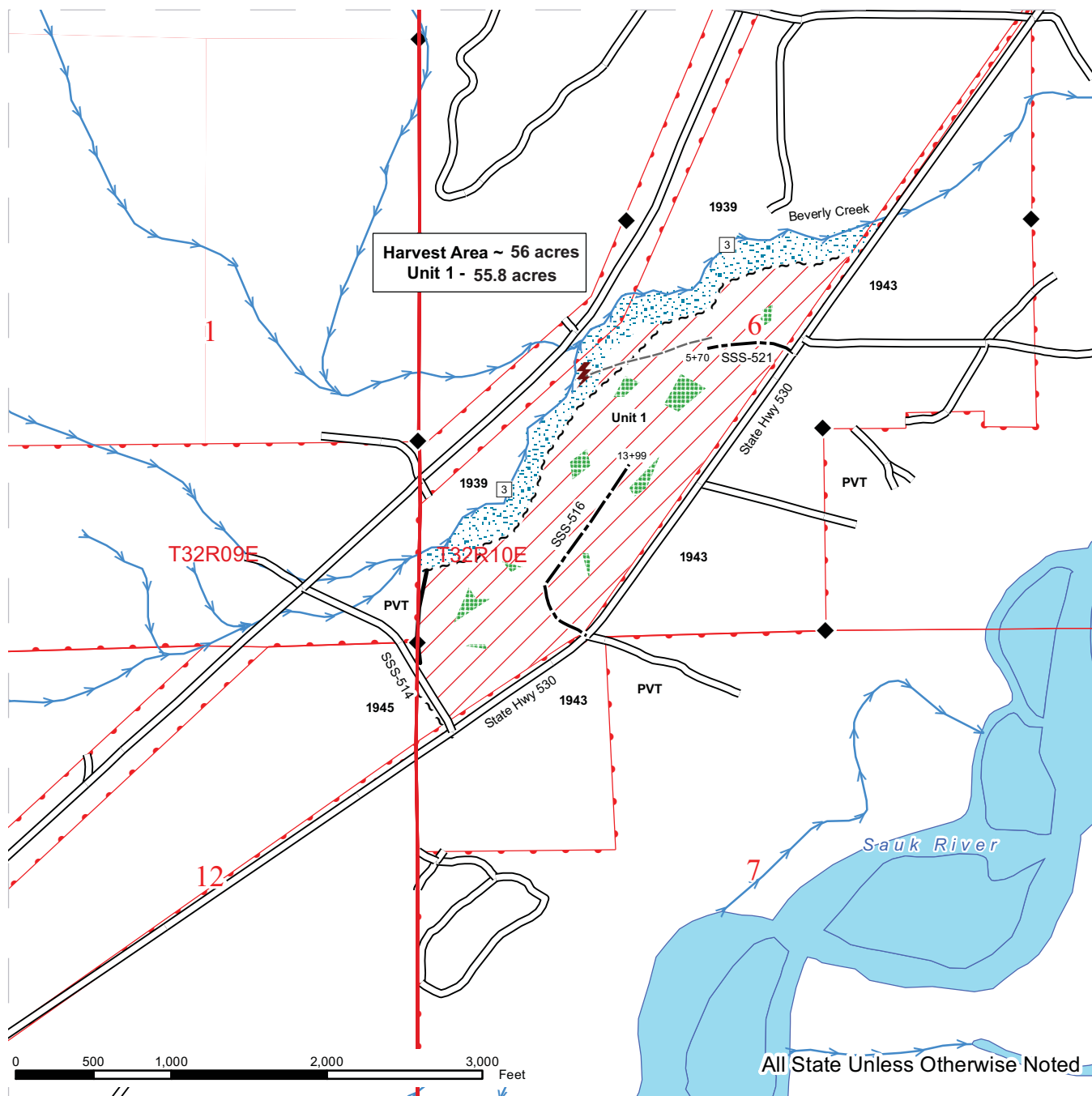
2. When working within one and one-half of a tree length near Washington State Highway 530 any operations (falling and yarding) must have a sign placed well in advance of the actual operation. This must be done on both sides of the operation. Also, there shall be a flagger at the actual operation to direct traffic. This shall be done at the expense of the Purchaser.

3. Further details for the earthen work are available upon request.

# TIMBER SALE MAP

SALE NAME: CAMP ROAD  
 AGREEMENT#: 89557  
 TOWNSHIP(S): T32R10E  
 TRUST(S): State Forest Transfer (1)

REGION: Northwest Region  
 COUNTY(S): SNOHOMISH  
 ELEVATION RGE: 463-489



- |                       |                         |                   |
|-----------------------|-------------------------|-------------------|
| Sale Area             | Sale Boundary Tags      | Streams           |
| Leave Tree Area       | Sale Boundary (no tags) | Survey Corners    |
| Riparian Mgt Zone     | Existing Roads          | Townships         |
| Point of Earthen Work | Optional Construction   | Sections          |
|                       | Old Grades              | DNR Managed Lands |

## DRIVING MAP

**SALE NAME:** CAMP ROAD

**AGREEMENT#:** 89557

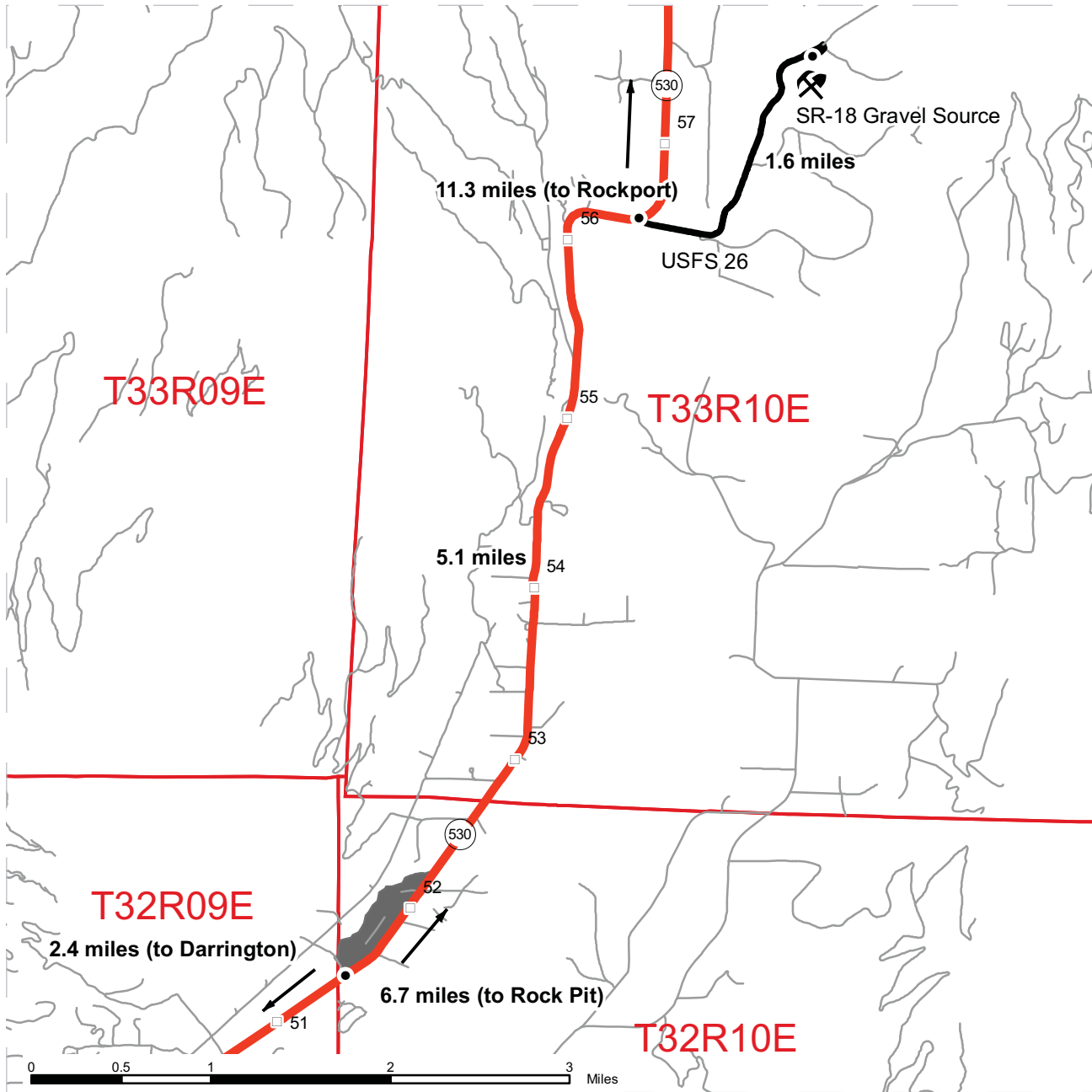
**TOWNSHIP(S):** T32R10E, T33R10E

**TRUST(S):** State Forest Transfer(1), Charitable/Educational/Penal & Reformatory Instit.(6), Normal School(8)

**REGION:** Northwest Region

**COUNTY(S):** SKAGIT, SNOHOMISH

**ELEVATION RGE:** 362-648



- Timber Sale Unit
- Highways
- Other Route
- Haul Route
- Milepost Markers
- Existing Pit
- Distance Indicator

### DRIVING DIRECTIONS:

From Darrington, WA, travel north 2.4 miles on Hwy 530 to DNR road SSS-514, which is on the left. Unit 1 is north of this junction on the left-hand side of Hwy 530. From Rockport, WA, travel south 15.5 miles on Hwy 530 to Beverly Creek. Unit 1 is south of the creek on the right-hand side of the road. Travel south 0.8 miles and take a right on DNR road SSS-514. This road marks the southwest boundary of the sale.



## TIMBER NOTICE OF SALE

**SALE NAME:** NATURAL HAT TRICK

**AGREEMENT NO:** 30-088455

**AUCTION:** June 19, 2013 starting at 10:00 a.m.,  
Northwest Region Office, Sedro Woolley, WA

**COUNTY:** Whatcom

**SALE LOCATION:** Sale located approximately 4 miles north of Kendall, WA.

### PRODUCTS SOLD

**AND SALE AREA:** All timber bounded by white timber sale boundary tags and adjacent young stands, except trees marked with blue paint on the bole and root collar, forest products tagged out by yellow leave tree area tags and cedar snags, preexisting dead and down cedar trees and logs in Unit #1 and Unit #2.

All timber bounded by white timber sale boundary tags, the SU-41 Road and SU-4131 Road, except trees marked with blue paint on the bole and root collar, forest products tagged out by yellow leave tree area tags and cedar snags, preexisting dead and down cedar trees and logs in Unit #3.

All timber bounded by white timber sale boundary tags and adjacent young stands, except trees marked with blue paint on the bole and root collar, forest products tagged out by yellow leave tree area tags and cedar snags, preexisting dead and down cedar trees and logs in Unit #4.

The above described products on part(s) of Sections 25 all in Township 40 North, Range 4 East, Sections 15, 16 and 17 all in Township 40 North, Range 5 East, W.M., containing 86 acres, more or less.

**CERTIFICATION:** This sale is certified under the Sustainable Forestry Initiative® program Standard (cert no: BV-SFIS-US09000572)

### ESTIMATED SALE VOLUMES AND QUALITY:

Species	Avg DBH	Ring Count	Total MBF	MBF by Grade								
				1P	2P	3P	SM	1S	2S	3S	4S	UT
Douglas fir	17	8	1,695			15	118		873	540	144	5
Hemlock	12		599						61	389	138	11
Maple	20		133						85	22	7	19
Red cedar	19		104							82	21	1
Birch	14		82						5	31	37	9
Red alder	13		28							9	15	4
Sale Total			2,641									

**MINIMUM BID:** \$665,000.00

**BID METHOD:** Sealed Bids

### PERFORMANCE

**SECURITY:** \$100,000.00

**SALE TYPE:** Lump Sum

**EXPIRATION DATE:** September 30, 2014

**ALLOCATION:** Export Restricted

**BID DEPOSIT:** \$66,500.00 or Bid Bond. Said deposit shall constitute an opening bid at the appraised price.

**HARVEST METHOD:** Cable; cable or shovel on sustained slopes 35% or less. Falling and Yarding will not be permitted from November 1 to March 31 unless authorized in writing by the Contract



## TIMBER NOTICE OF SALE

---

Administrator (THIS PERTAINS TO GROUND-BASED  
EQUIPMENT ONLY) to reduce soil damage and erosion.

Additional restrictions apply, see Remarks section below.

### **ROADS:**

50.54 stations of required construction. 69.46 stations of optional construction. 69.46 stations of road to be abandoned if built.

Development of an existing hardrock source (Good n Gas Hard Rock Pit) at station 92+25 of the SE-ML Road will involve clearing, stripping, drilling, shooting, and processing rock to generate riprap, shot rock, and 3-inch-minus ballast rock.

Development of an existing hardrock source (Paradise Hard Rock Pit) at station 2+68 of the SU-4124 Road will involve clearing, stripping, drilling, shooting, and processing rock to generate riprap, shot rock, and 3-inch-minus ballast rock.

An estimated total quantity of rock needed for this proposal: 435 cubic yards of riprap and 5,245 cubic yards of ballast rock. This rock is available at no cost on State land.

Road construction, road abandonment, and the hauling of rock will not be permitted from November 1 to March 31 unless authorized in writing by the Contract Administrator to reduce soil damage and siltation. The hauling of forest products will not be permitted from November 1 to March 31 unless authorized in writing by the Contract Administrator to reduce soil damage and siltation.

Additional restrictions apply, see Remarks section below.

### **ACREAGE DETERMINATION**

#### **CRUISE METHOD:**

Acres determined by GPS traverse. 92 acres gross. 6.1 acres deducted for green tree retention and 0.3 acres deducted for existing road. 85.6 acres net. Cruised using variable plot method. Expansion factor used is 40.00, 54.4 and 62.5. Sighting height is 4.5 feet. A total of 68 plots were taken.

### **FEES:**

1. Purchaser shall furnish the State with a check made payable to Arnold and Eileen Theisen in the amount of \$2,439.00 on the day of sale for permit #55-089559, for road use and yarding corridor area.
2. Purchaser shall furnish the State with a check made payable to Sierra Pacific Industries in the amount of \$2,091.00 on day of sale for permit #55-089531, for road use.
3. \$34,993.25 is due on day of sale. \$9.00 per MBF is due upon removal. These are in addition to the bid price.

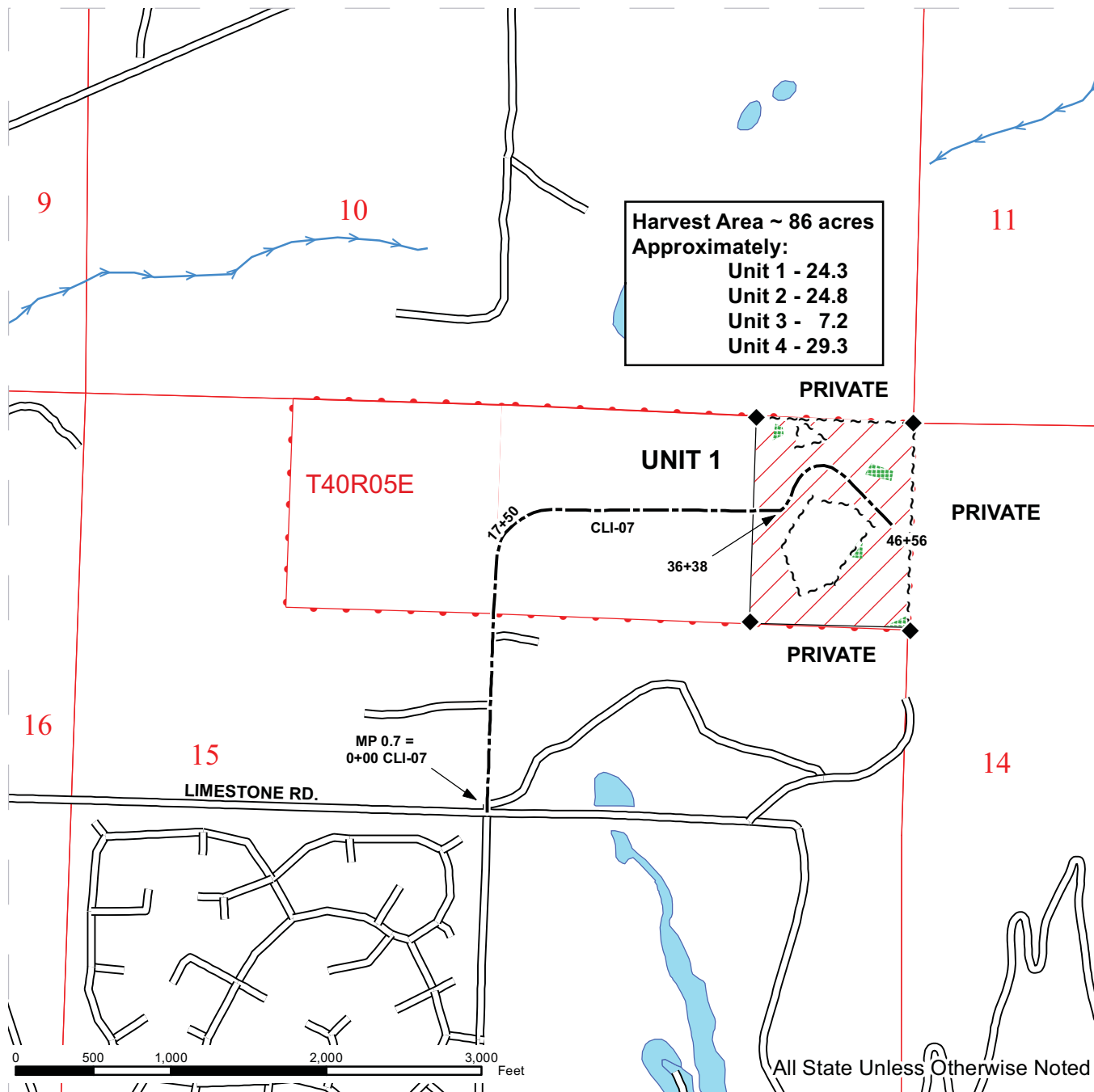
### **SPECIAL REMARKS:**

1. HQ DF noted within the sale area. See cruise for further details (approximately 67 mbf of the above listed DF 2S is deemed high quality by the Department and approximately 118 mbf is deemed high quality DF SM by the Department.
2. Shape files of units available upon request.
3. Yarding or operation of heavy machinery, felling or bucking shall not be permitted during the daily peak activity period from 1 hour before to 2 hours after official sunrise and 1 hour before to 1 hour after official sunset within the critical nesting season of April 1 to August 31 for wildlife within Unit #4 including all of the CSP-27 Road.

# TIMBER SALE MAP

**SALE NAME:** NATURAL HAT TRICK  
**AGREEMENT#:** 88455  
**TOWNSHIP(S):** T40R04E, T40R05E  
**TRUST(S):** State Forest Transfer(1), Common School and Indemnity(3)

**REGION:** Northwest Region  
**COUNTY(S):** WHATCOM  
**ELEVATION RGE:** 495-2053

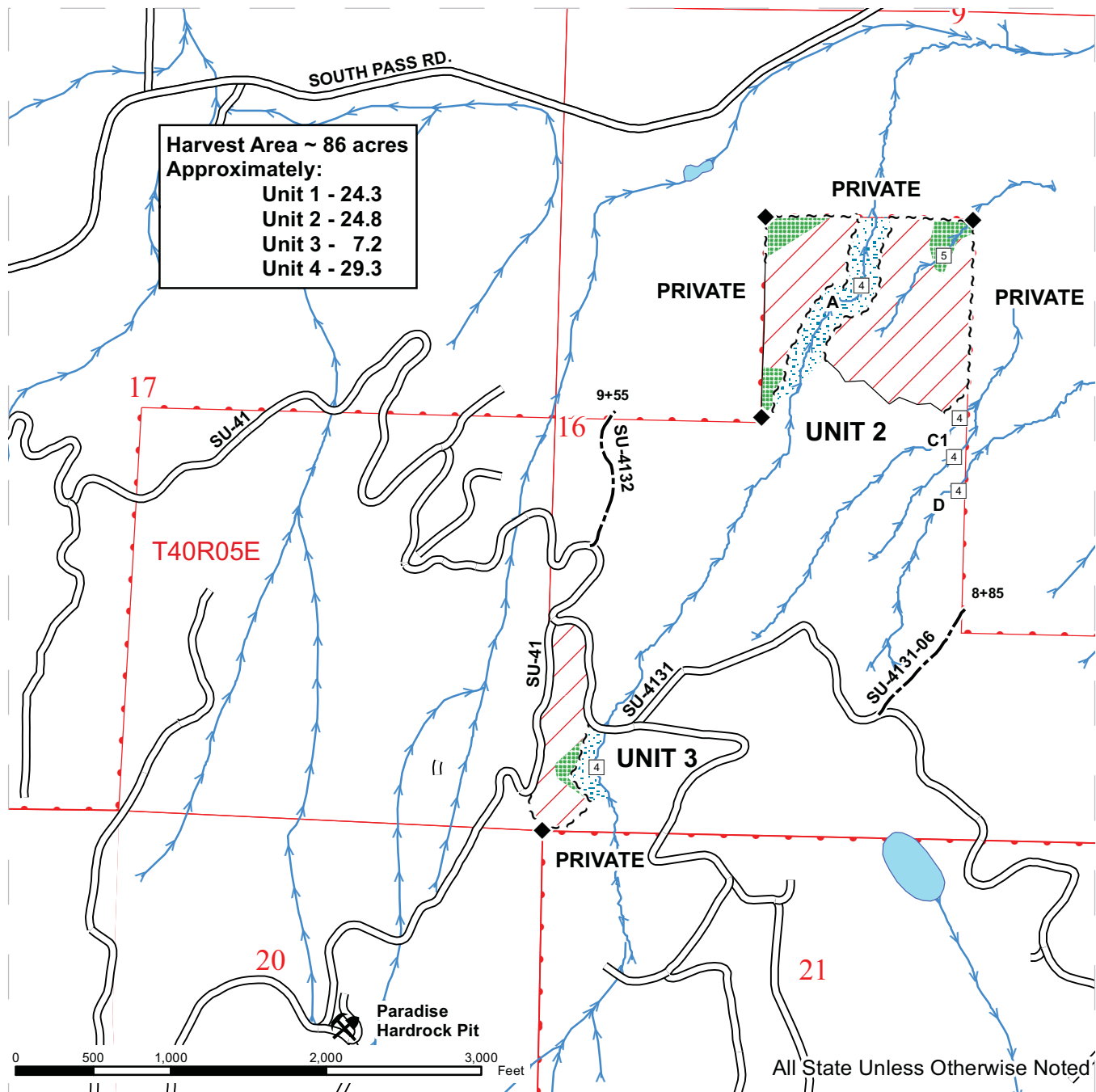


	Sale Area		Sale Boundary Tags		Streams
	Leave Tree Area		Sale Boundary Tags (No Tags)		Stream Type
	Riparian Mgt Zone		Existing Road		Stream Type Break
			Required Construction		Survey Corner
			Optional Construction		Gate
					Rock Pit

# TIMBER SALE MAP

**SALE NAME:** NATURAL HAT TRICK  
**AGREEMENT#:** 88455  
**TOWNSHIP(S):** T40R04E, T40R05E  
**TRUST(S):** State Forest Transfer(1), Common School and Indemnity(3)

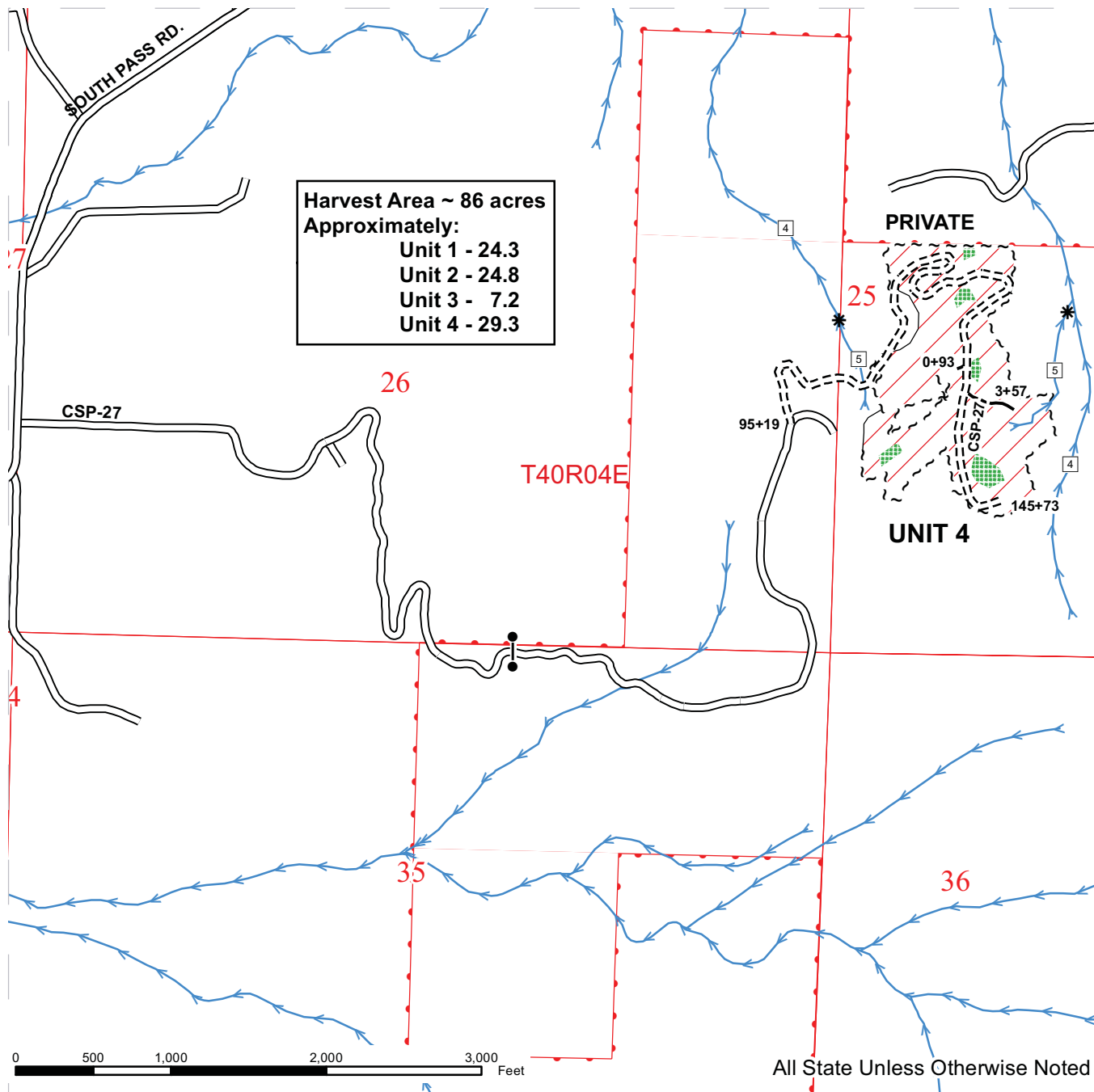
**REGION:** Northwest Region  
**COUNTY(S):** WHATCOM  
**ELEVATION RGE:** 495-2053



# TIMBER SALE MAP

**SALE NAME:** NATURAL HAT TRICK  
**AGREEMENT#:** 88455  
**TOWNSHIP(S):** T40R04E, T40R05E  
**TRUST(S):** State Forest Transfer(1), Common School and Indemnity(3)

**REGION:** Northwest Region  
**COUNTY(S):** WHATCOM  
**ELEVATION RGE:** 495-2053

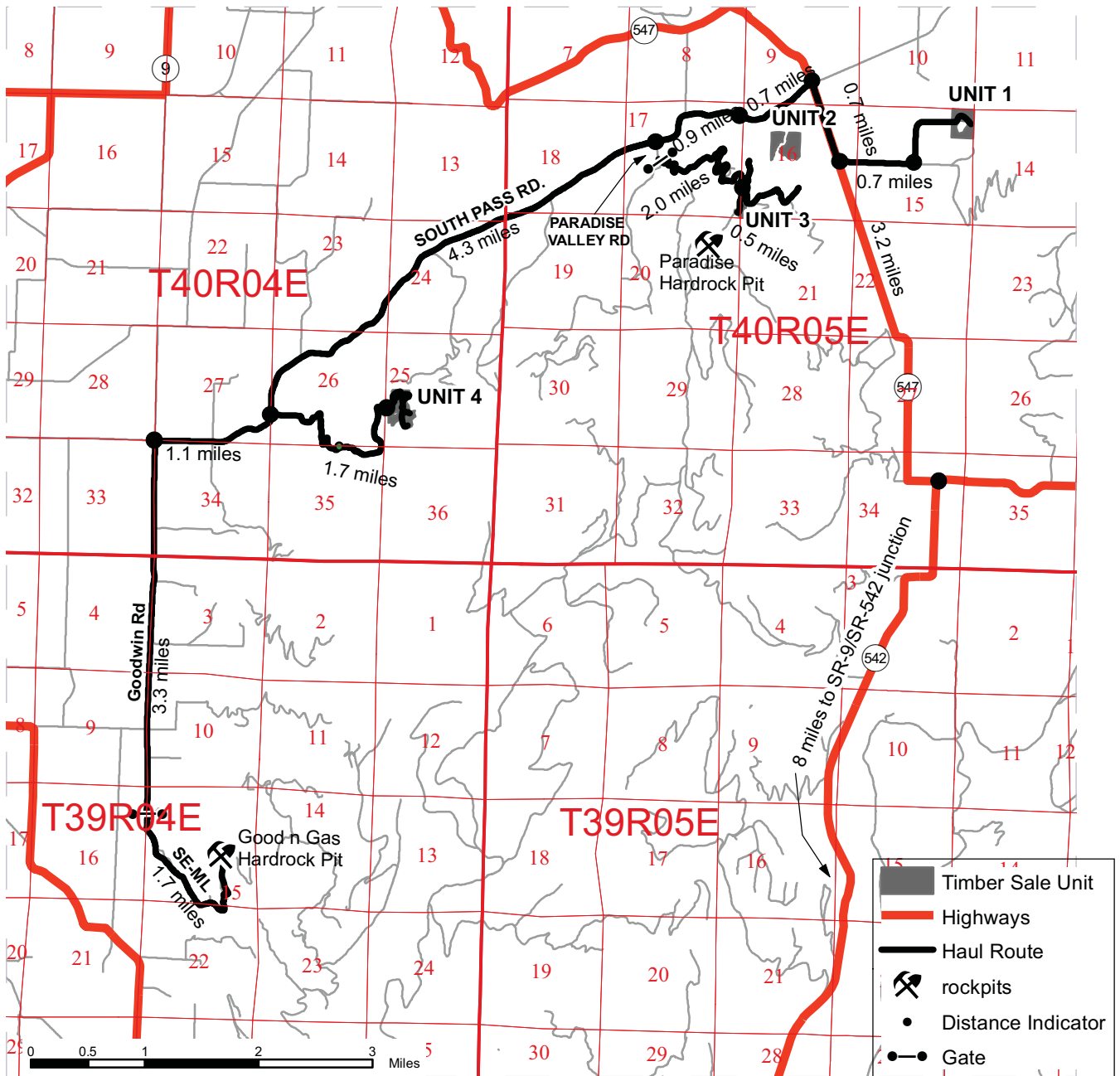


	Sale Area		Sale Boundary Tags		Streams
	Leave Tree Area		Sale Boundary Tags (No Tags)		Stream Type
	Riparian Mgt Zone		Existing Road		Stream Type Break
			Required Construction		Survey Corner
			Optional Construction		Gate
					Rock Pit

## DRIVING MAP

**SALE NAME:** NATURAL HAT TRICK  
**AGREEMENT#:** 88455  
**TOWNSHIP(S):** T40R04E, T40R05E  
**TRUST(S):** State Forest Transfer(1), Common School and Indemnity(3)

**REGION:** Northwest Region  
**COUNTY(S):** WHATCOM  
**ELEVATION RGE:** 495-2053



### DRIVING DIRECTIONS:

**Unit 1:** From the junction of SR 542 and SR 9, travel 8 miles east on SR 542 to Kendall, WA. Follow SR 547 for 3.2 miles to Limestone Rd. Turn right and proceed 0.7 miles to abandoned road on left. Follow the abandoned road on foot for 0.7 miles to unit.

**Unit 2:** From the junction of Limestone Rd and SR547, follow SR 547 0.7 miles north to South Pass Rd. Turn left onto South Pass Road and proceed for 0.7 miles to chain gate on south side of road. Proceed through gate (F1-3) and walk 0.3 miles up skid road to unit.

**Unit 3:** From chain gate on South Pass Rd, proceed 0.9 miles west to Paradise Valley Rd. Turn left and follow paved road to the south and stay left when the pavement ends. Follow road over bridge and proceed for 2.0 miles to unit 3.

**Unit 4:** From Paradise Valley road, head west on South Pass Rd for 4.3 miles and turn left on private driveway. Follow road uphill and through gate (F1-3) for 1.7 miles to end of road. Unit is east of plantation.

**Paradise Pit:** From Unit 3, continue for 0.5 miles south on mainline to the rockpit.

**Good n Gas Pit:** From Unit 4, travel back down to South Pass Rd. Proceed for 1.1 miles west to Goodwin Rd. Go south on Goodwin for 3.3 miles to gate (F1-3). Proceed for 1.7 miles up mainline to rockpit.





## TIMBER NOTICE OF SALE

**SALE NAME:** *LOW COAL*

**AGREEMENT NO:** 30-088967

**AUCTION:** June 19, 2013 starting at 10:00 a.m.,  
Northwest Region Office, Sedro Woolley, WA

**COUNTY:** Whatcom

**SALE LOCATION:** Sale located approximately 3 miles southwest of Kendall, WA.

### PRODUCTS SOLD

**AND SALE AREA:** All timber bounded by white timber sale boundary tags, property lines and the SU-ML Road, except trees marked with blue paint on the bole and root collar, forest products tagged out by yellow leave tree area tags and cedar snags, preexisting dead and down cedar trees and cedar logs in the Unit #1 and 2.

The above described products on part(s) of Sections 4 all in Township 39 North, Range 5 East, W.M., containing 109 acres, more or less.

**CERTIFICATION:** This sale is certified under the Sustainable Forestry Initiative® program Standard (cert no: BV-SFIS-US09000572)

### ESTIMATED SALE VOLUMES AND QUALITY:

Species	Avg DBH	Ring Count	Total MBF	MBF by Grade								UT
				1P	2P	3P	SM	1S	2S	3S	4S	
Douglas fir	17	8	1,066						412	475	175	4
Hemlock	19		235						130	78	26	1
Maple	19		221						107	32	41	41
Red cedar	25		198							180	18	
Red alder	13		149						37	18	85	9
Cottonwood	16		39					12	21		5	1
Birch	13		9								9	
Sale Total			1,917									

**MINIMUM BID:** \$458,000.00

**BID METHOD:** Sealed Bids

### PERFORMANCE

**SECURITY:** \$91,600.00

**SALE TYPE:** Lump Sum

**EXPIRATION DATE:** September 30, 2014

**ALLOCATION:** Export Restricted

**BID DEPOSIT:** \$45,800.00 or Bid Bond. Said deposit shall constitute an opening bid at the appraised price.

**HARVEST METHOD:** Cable; cable or shovel on sustained slopes 35% or less. Falling and Yarding will not be permitted from November 1 to March 31 unless authorized in writing by the Contract Administrator (THIS PERTAINS TO GROUND-BASED EQUIPMENT ONLY) to reduce soil damage and erosion.

**ROADS:** 35.13 stations of required construction. 118.94 stations of required reconstruction. Development of an existing hardrock source (P-1400 Hardrock Pit) at milepost 5.8 of the SU-ML Road will involve drilling, shooting, and processing rock to generate riprap and 3-inch-minus ballast.





## TIMBER NOTICE OF SALE

---

Development of an existing hardrock source (Bummer Hardrock Pit) at milepost 7.4 of the SU-ML Road will involve drilling, shooting, and processing rock to generate riprap and 3-inch-minus ballast.

Use of an existing 2-inch-minus crushed surfacing stockpile (Paradise Hardrock Pit) at milepost 0.1 of the SU-4124 Road for surfacing portions of the SU-ML Road.

An estimated quantity of rock needed for this proposal: 50 cubic yards of riprap and 7,660 cubic yards of ballast rock. This rock is available at no cost on State land.

Road construction, road reconstruction, and the hauling of rock will not be permitted from November 1 to March 31 unless authorized in writing by the Contract Administrator to reduce soil damage and siltation. The hauling of forest products will not be permitted from November 1 to March 31 unless authorized in writing by the Contract Administrator to reduce soil damage and siltation.

### ACREAGE DETERMINATION

**CRUISE METHOD:** Acres determined by GPS traverse. 127.9 acres gross. 10 acres deducted for green tree retention clumps and 8.8 acres deducted for existing road. 109.1 acres net. Cruised using variable plot method. Expansion factor used is 40.00, 54.4 and 62.5. Sighting height is 4.5 feet. A total of 70 plots were taken.

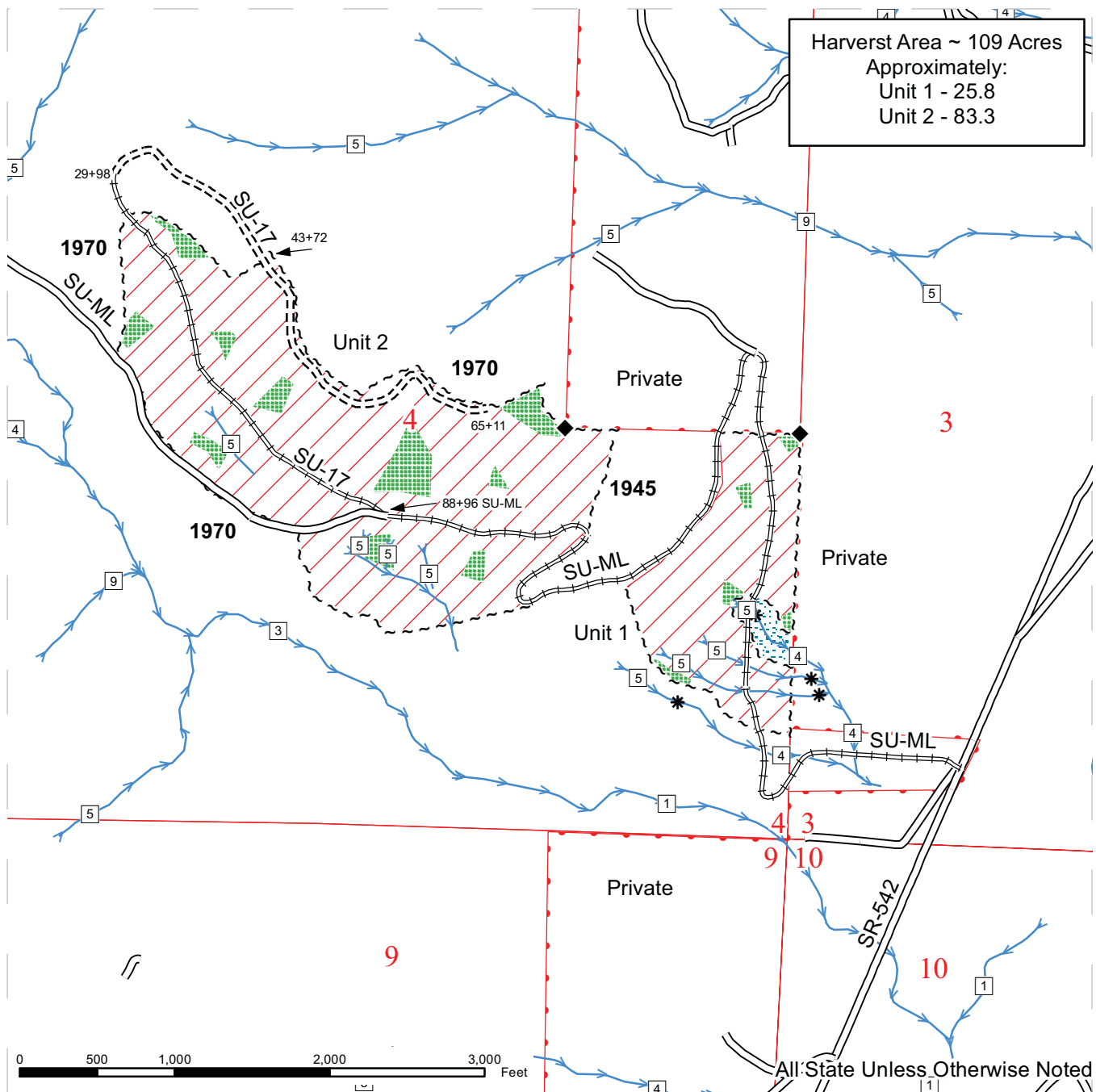
**FEES:** \$25,400.25 is due on day of sale. \$9.00 per MBF is due upon removal. These are in addition to the bid price.

**SPECIAL REMARKS:** None.

# TIMBER SALE MAP

**SALE NAME:** Low Coal  
**AGREEMENT#:** 30-088967  
**TOWNSHIP(S):** T39N R5E  
**TRUST(S):** 03 Common School, 01 State Forest Transfer

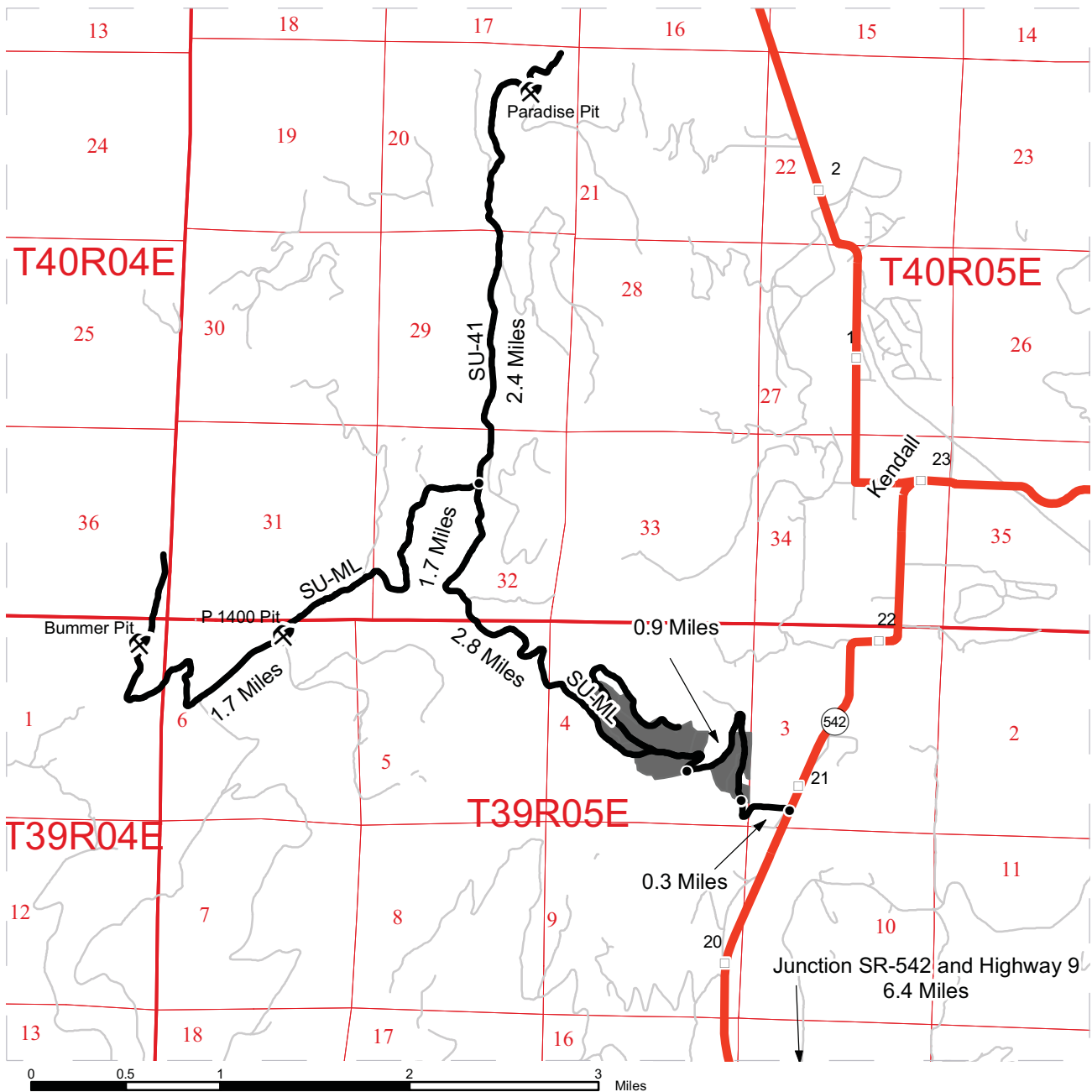
**REGION:** Northwest  
**COUNTY(S):** Whatcom  
**ELEVATION RGE:** 540' - 1630'



## DRIVING MAP

**SALE NAME:** Low Coal  
**AGREEMENT#:** 30-088967  
**TOWNSHIP(S):** T39N R05E  
**TRUST(S):** 03 Common School, 01 State Forest Transfer

**REGION:** Northwest  
**COUNTY(S):** Whatcom  
**ELEVATION RGE:** 540'-1630'



<ul style="list-style-type: none"> <li><span style="display: inline-block; width: 20px; height: 10px; background-color: gray; margin-right: 5px;"></span> Timber Sale Unit</li> <li><span style="display: inline-block; width: 20px; border-bottom: 2px solid red; margin-right: 5px;"></span> Highways</li> <li><span style="display: inline-block; width: 20px; border-bottom: 1px solid gray; margin-right: 5px;"></span> Other Route</li> <li><span style="display: inline-block; width: 20px; border-bottom: 3px solid black; margin-right: 5px;"></span> Haul Route</li> <li><span style="display: inline-block; width: 0; height: 0; border-left: 5px solid transparent; border-right: 5px solid transparent; border-bottom: 8px solid black; margin-right: 5px;"></span> Milepost Markers</li> <li><span style="display: inline-block; width: 0; height: 0; border-left: 5px solid transparent; border-right: 5px solid transparent; border-bottom: 8px solid black; margin-right: 5px;"></span> Distance Indicator</li> <li><span style="display: inline-block; width: 0; height: 0; border-left: 5px solid transparent; border-right: 5px solid transparent; border-bottom: 8px solid black; margin-right: 5px;"></span> Existing Rock Pit</li> </ul>	<p><b>Driving Directions:</b></p> <p>The nearest town is Kendall, Washington. From the junction of SR-542 and Highway 9 travel east for 6.3 miles. Turn left onto the SU-ML and travel 0.3 miles to Unit 1. Continue on the SU-ML for 0.9 miles to Unit 2. From Unit 2 travel 2.8 miles to the junction of the SU-ML and SU-41. Turn right onto the SU-41 and travel 2.4 miles to the Paradise Rock Pit. From the junction of the SU-ML and the SU-41 turn left, and continue on the SU-ML for 1.7 miles to the P1400 Rock Pit. From the P-1400 Rock Pit continue on the SU-ML for 1.7 miles to the Bummer Rock Pit.</p>
-----------------------------------------------------------------------------------------------------------------------------------------------------------------------------------------------------------------------------------------------------------------------------------------------------------------------------------------------------------------------------------------------------------------------------------------------------------------------------------------------------------------------------------------------------------------------------------------------------------------------------------------------------------------------------------------------------------------------------------------------------------------------------------------------------------------------------------------------------------------------------------------------------------------------------------------------------------------------------------------------------------------------------------------------------------------------------------------------------------------------------------------------------------------------------------------------------------------------------------------------------------------	--------------------------------------------------------------------------------------------------------------------------------------------------------------------------------------------------------------------------------------------------------------------------------------------------------------------------------------------------------------------------------------------------------------------------------------------------------------------------------------------------------------------------------------------------------------------------------------------------------------------------



# TIMBER NOTICE OF SALE

**SALE NAME:** *Gunwale Sorts*

**AGREEMENT NO:** *30-089864 - 30-089876*

**AUCTION:** *June 19, 2013*, starting at 10:00 a.m.,  
*Northwest* Region Office, *Sedro-Woolley*, WA.

**COUNTY:** *Whatcom*

**SALE LOCATION:** Sale located approximately *11 miles northeast of Sedro-Woolley, WA.*

## PRODUCTS SOLD

### AND SALE AREA:

All products sold on a delivered log sort basis. All delivered logs from timber, except trees marked with blue paint on the bole and root collar and forest products tagged out by yellow leave tree area tags, meeting the specifications described below, bounded by white timber sale boundary tags and the ED-36 and ED-3610 roads, on parts of Section 1 in Township 36 North, Range 05 East, and Section 36 all in Township 37 North, Range 05 East, W.M., containing 43 acres, more or less as shown on the timber sale map.

## MINIMUM BID AND ESTIMATED LOG SORT VOLUMES:

Agreement #	Sort #	Species and Sort Specifications	Average Log Length	Estimated Volume			Minimum Bid Delivered Prices		Total Appraised Value	Bid Deposit
				mbf	Tons	Tons/mbf (tpm)	\$/mbf	\$/Ton		
30-089864	1	D Fir HQ 12" + SED	30	511	2,811	5.5	\$675.00	-----	\$344,930.00	\$34,493.00
30-089865	2	D Fir Sawlog 5" to 11" SED	N/A	454	2,679	5.9	\$600.00	-----	\$272,400.00	\$27,240.00
30-089866	3	D Fir Sawlog 12" to 19" SED	28	299	1,555	5.2	\$625.00	-----	\$186,880.00	\$18,688.00
30-089867	4	D Fir Sawlog 20" + SED	28	30	144	4.8	\$575.00	-----	\$17,250.00	\$1,725.00
30-089868	5	WW 5"+ SED	28	107	663	6.2	\$525.00	-----	\$56,180.00	\$5,618.00
30-089869	6	R.Cedar Poles 35' +	N/A	19	116	6.1	\$1,300.00	-----	\$24,700.00	\$2,470.00
30-089870	7	R. Cedar Sawlog 5" + SED	26	126	806	6.4	\$1,100.00	-----	\$138,600.00	\$13,860.00
30-089871	8	R. Alder Sawlog 8" to 11" SED	N/A	51	372	7.3	\$625.00	-----	\$31,880.00	\$3,188.00
30-089872	9	R. Alder Sawlog 12"+ SED	24	81	518	6.4	\$680.00	-----	\$55,080.00	\$5,508.00
30-089873	10	B. Maple Sawlog 8"+ SED	24	88	625	7.1	\$420.00	-----	\$36,960.00	\$3,696.00
30-089874	11	B. Cottonwood 12"+ SED	N/A	19	135	7.1	\$185.00	-----	\$3,520.00	\$352.00
30-089875	12	Conifer Utility 2"+	N/A	29	261	9.0	-----	\$25.00	\$6,530.00	\$653.00
30-089876	13	HDWD Utility 2"+	N/A	44	396	9.0	-----	\$25.00	\$9,900.00	\$990.00
<b>Totals</b>				<b>1,858</b>	<b>11,081</b>				<b>\$1,184,810.00</b>	

**TIMBER NOTICE OF SALE**

**CERTIFICATION:** This sale is certified under the Sustainable Forestry Initiative Standard (cert no: BV-SFIS-US09000572) .

**BID METHOD:** Sealed Bids

**UNIT OF MEASURE:** MBF scale/Tonnage scale

**EXPIRATION DATE:** [October 28, 2013](#)

**ALLOCATION:** Export Restricted

**PAYMENT**

**SECURITY:** To be determined by the State as described in Clause P-041 of the Purchaser's Contract.

**BIDDING****PROCEDURES:**

A separate sealed bid and envelope must be submitted for each log sort. Prospective Purchasers may bid on any or all log sorts. On the day of sale the Purchaser must bring their bid deposit up to 10% of their total bid price. Complete bidding procedures and auction information may be obtained from the [Northwest](#) Region Office in [Sedro-Woolley](#), WA. Phone number [360.856.3500](#).

**TIMBER EXCISE****TAX:**

Purchaser must pay the forest excise taxes associated with the log sorts delivered to them. The tax rate for this sale is [4.2%](#). For more information contact the Department of Revenue, Forest Tax Section at 1-800-548-8829.

Taxable Stumpage = Total Delivered Value – (Harvest Cost + Estimated Haul Cost + ARRF).

Use the following for estimating taxable stumpage:

Estimated Harvest Cost = \$([need info](#)).00/mbf* for saw logs , \$([need info](#)).00/mbf* for poles, \$8.00/ton for utility).

Estimated Hauling Services Payment Rate per Ton  
= (Base Rate + Mileage Rate) x (Contractor's hauling bid factor)

Base Rate = \$2.35 per ton

Mileage Rate = ((\$0.16 x C miles) + (\$0.11 x A miles)) x Fuel Index Factor

ARRF = \$22.25 per mbf; \$22.25(tpm) for tonnage

**tpm**= tons per mbf conversion factor (listed per sort in table above).

**CONFIRMATION:** Each sort is subject to confirmation following auction. Sorts will not be confirmed until at least 10 days after auction. Final contract award is contingent upon the State's haul cost analysis. Actual haul route may vary and is subject to change at the State's discretion.

**SPECIAL REMARKS:** The successful Purchaser(s) will be required to purchase logs from the sale area upon delivery to their location specified in the bid submitted. Logs will be delivered to the Purchaser's delivery location by the State's contract harvester. Purchaser is responsible for weighing and scaling costs. All tonnage loads will be weighed and all mbf loads will be scaled at State approved locations. The State reserves the right to determine where logs are authorized to be scaled and weighed.

**[*Note: Harvesting services bid opening is tentatively scheduled for 05/15/13, which will establish the Contractor's hauling bid factor. Fuel Index Factor is indexed quarterly by the State. Log deliveries are anticipated to be from August through September 30, 2013.](#)**



## TIMBER NOTICE OF SALE

---

For more information regarding this log sort sale visit our web site:

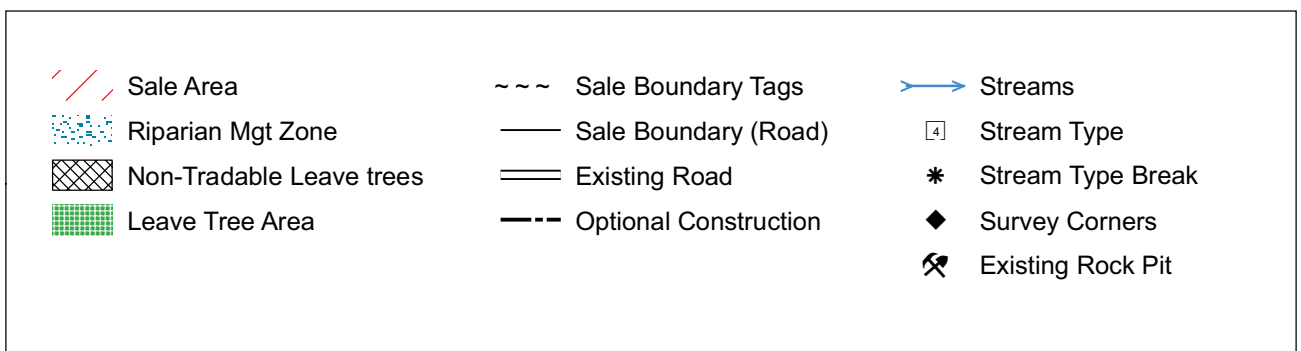
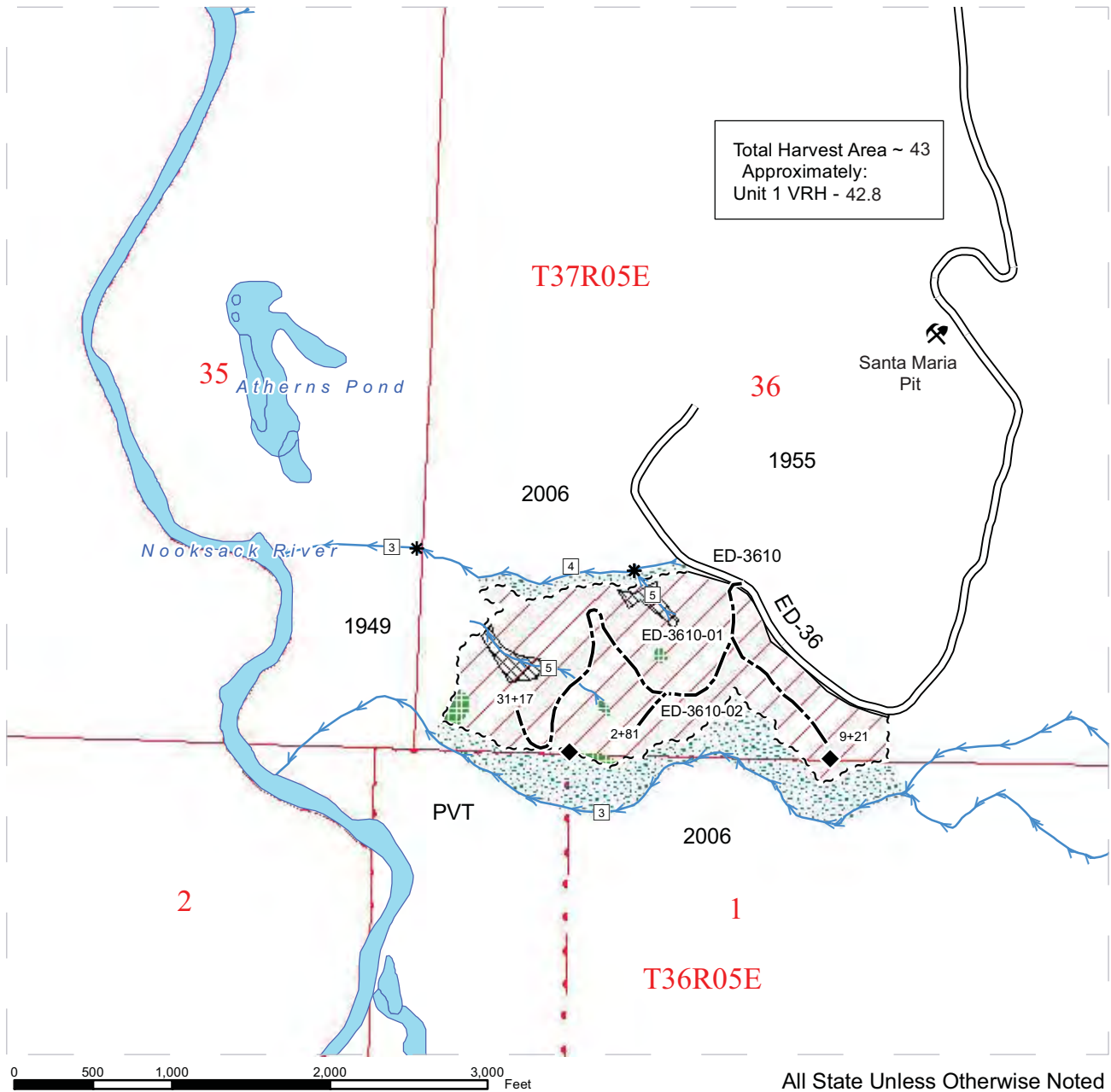
<http://www.dnr.wa.gov/BusinessPermits/Topics/AppraisalPackets/Pages/Home.aspx>. If you have questions call [Theresa Klepl](#) at the [Northwest](#) Region office at [360.856.3500](#) or [Dave Richards](#) at the Product Sales and Leasing Division Office in Olympia at [360.90.1365](#).



# TIMBER SALE MAP

**SALE NAME:** GUNWALE CH  
**AGREEMENT#:** 88453  
**TOWNSHIP(S):** T36R05E, T37R05E  
**TRUST(S):** State Forest Transfer(1), Common School and Indemnity(3)

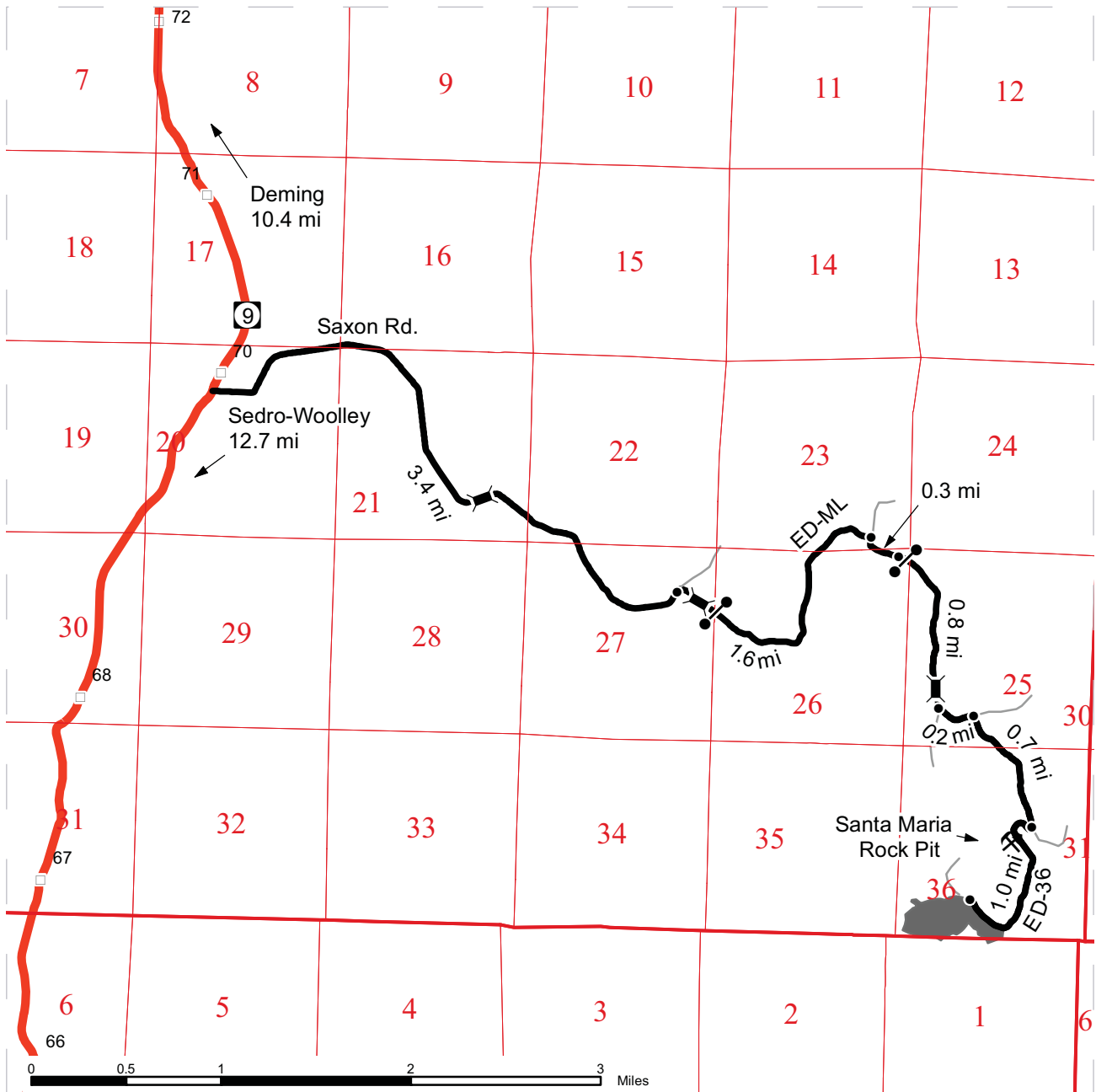
**REGION:** Northwest Region  
**COUNTY(S):** SKAGIT, WHATCOM  
**ELEVATION RGE:** 502-1146



## DRIVING MAP

**SALE NAME:** GUNWALE CH  
**AGREEMENT#:** 88453  
**TOWNSHIP(S):** T36R05E, T37R05E  
**TRUST(S):** State Forest Transfer(1), Common School and Indemnity(3)

**REGION:** Northwest Region  
**COUNTY(S):** SKAGIT, WHATCOM  
**ELEVATION RGE:** 502-1146



- Timber Sale Unit
- Highways
- Other Route
- Haul Route
- Milepost Markers
- Other Map Points**
- Bridge
- Distance Indicator
- Existing Rock Pit
- Gate (Lock Type)

### DRIVING DIRECTIONS:

From the intersection of State Route 9 and State Route 20 in Sedro-Woolley, proceed north on State Route 9 for approximately 12.7 miles until you reach Saxon Road on the right side. Turn onto Saxon Road and continue for 3.4 miles until you reach a Y at the end of the road. Veer right and proceed over the Skookum Creek bridge and continue through the yellow gate (accessible with an F1-3 key) onto the ED-ML. After 1.6 miles, veer right at the Y intersection. At 0.3 miles, you'll reach a white gate that is accessible with an F1-3 key. Continue 1.7 miles on the ED-ML, turn right on the ED-36. Follow the ED-36 1 mile to the new construction of the ED 3610.





## TIMBER NOTICE OF SALE

**SALE NAME:** *CLIPPER SHIP*

**AGREEMENT NO:** 30-089074

**AUCTION:** June 19, 2013 starting at 10:00 a.m.,  
Northwest Region Office, Sedro Woolley, WA

**COUNTY:** Skagit, Whatcom

**SALE LOCATION:** Sale located approximately 11 miles northeast of Sedro-Woolley, WA.

**PRODUCTS SOLD  
AND SALE AREA:**

All timber bounded by white timber sale boundary tags, adjacent young stands and the existing ED-ML and ED-29 roads, except trees marked with blue paint on the bole and root collar, forest products tagged out by yellow leave tree area tags and cedar snags, preexisting dead and down cedar trees and cedar logs in Unit #1.

All timber bounded by white timber sale boundary tags and the existing ED-ML and ED-73 roads, except trees marked with blue paint on the bole and root collar, forest products tagged out with blue special management tags, forest products tagged out by yellow leave tree area tags and cedar snags, preexisting dead and down cedar trees and cedar logs in Unit #2.

All timber as described for removal in Schedule B, located in the WMZ thinning area (beyond blue special management tags up to the white timber sale boundary tags) within Unit #2.

All timber bounded by white timber sale boundary tags and the ED-36 Road in Unit #3.

The above described products on part(s) of Sections 36 all in Township 36 North, Range 6 East, Sections 31 all in Township 37 North, Range 6 East, Sections 25 and 36 all in Township 37 North, Range 5 East, W.M., containing 86 acres, more or less.

**CERTIFICATION:** This sale is certified under the Sustainable Forestry Initiative® program Standard (cert no: BV-SFIS-US09000572)

**ESTIMATED SALE VOLUMES AND QUALITY:**

Species	Avg DBH	Ring Count	Total MBF	Total \$/MBF	MBF by Grade								UT
					1P	2P	3P	SM	1S	2S	3S	4S	
Douglas fir	19	8	2,734	\$322.75				538		1,197	832	156	11
Hemlock	12		519	\$209.00						126	251	135	7
Red alder	13		307	\$327.00						62	154	79	12
Red cedar	16		80	\$760.00							72	8	
Cottonwood	34		29	\$50.00						28			1
Maple	16		10	\$108.00							7	2	1
Sale Total			3,679										

**MINIMUM BID:** \$322.75/MBF (est. value \$1,154,000.00)  
Bids

**BID METHOD:** Sealed

**PERFORMANCE**

**SECURITY:** \$100,000.00

**SALE TYPE:** MBF Scale

**EXPIRATION DATE:** September 30, 2014

**ALLOCATION:** Export Restricted

**BIDDABLE SPECIES:** Douglas fir

## TIMBER NOTICE OF SALE

---

**BID DEPOSIT:** \$115,400.00 or Bid Bond. Said deposit shall constitute an opening bid at the appraised price.

**HARVEST METHOD:** Cable; cable or shovel on sustained slopes 35% or less. Falling and Yarding will not be permitted from November 1 to March 31 unless authorized in writing by the Contract Administrator (THIS PERTAINS TO GROUND-BASED EQUIPMENT ONLY) to reduce soil damage and erosion.

**ROADS:** 25.23 stations of required construction. 103.34 stations of required reconstruction. 12.09 stations of optional construction. 12.09 stations of road to be abandoned if built.

Development of an existing hardrock source (Santa Maria Hardrock Pit) at station 15+00 of the ED-36 Road will involve clearing, stripping, drilling, shooting, and processing rock to generate approximately 40 cubic yards of riprap and approximately 4,680 cubic yards of 3-inch-minus ballast rock. This rock is available at no cost on State land.

Development of an existing hardrock source (Christie Hardrock Pit) at station 182+67 of the CT-ML Road will involve drilling, shooting, and processing rock to generate approximately 2,275 cubic yards of 2-inch-minus crushed surfacing rock. This rock is available at no cost on State land.

Road construction, road reconstruction, road abandonment, and the hauling of rock will not be permitted from November 1 to March 31 unless authorized in writing by the Contract Administrator to reduce soil damage and siltation. The hauling of forest products will not be permitted from November 1 to March 31 unless authorized in writing by the Contract Administrator to reduce soil damage and siltation.

Additional restrictions apply, see Remarks section below.

### ACREAGE DETERMINATION

**CRUISE METHOD:** Acres determined by GPS traverse. 106.1 acres gross. 2.2 acres deducted for green tree retention clumps, 13.2 acres deducted for RMZ/WMZ areas, 1.1 acres deducted for existing road and 1.2 acres deducted for exclusion area. 85.8 acres net. Cruised using variable plot method. Expansion factor used is 40.00 and 62.5. Sighting height is 4.5 feet. A total of 51 plots were taken.

**FEES:** \$48,746.75 is due on day of sale. \$9.00 per MBF is due upon removal. These are in addition to the bid price.

**SPECIAL REMARKS:** HQ DF noted within the sale area. See cruise for further details (approximately 373 mbf of the above listed DF 2S is deemed high quality by the Department).

No "Closed Season Waiver" will be granted for construction, reconstruction, abandonment, rock haul or timber haul. These activities must take place between April 1 and October 31.

**Schedule B**  
**WMZ Thinning**

Unit 2 WMZ removal:

Thin to an average BA of 160 square feet by removing conifer species in the 10-12 inch diameter class.

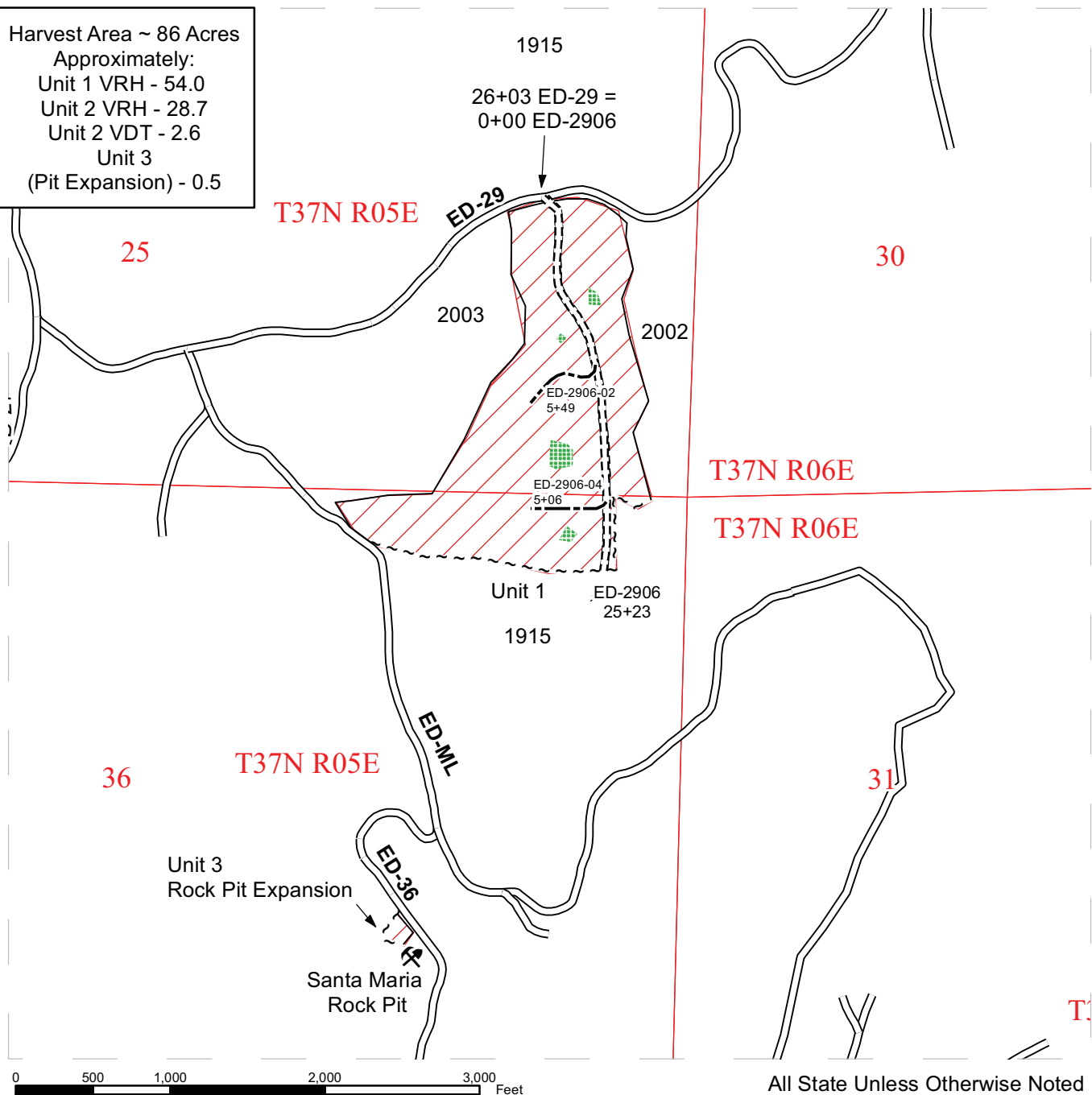


# TIMBER SALE MAP

**SALE NAME:** CLIPPER SHIP  
**AGREEMENT#:** 89074  
**TOWNSHIP(S):** T37R05E, T37R06E, T36R06E  
**TRUST(S):** State Forest Transfer(1), Common School and Indemnity(3)

**REGION:** Northwest Region  
**COUNTY(S):** SKAGIT, WHATCOM  
**ELEVATION RGE:** 1206-2182

Harvest Area ~ 86 Acres  
 Approximately:  
 Unit 1 VRH - 54.0  
 Unit 2 VRH - 28.7  
 Unit 2 VDT - 2.6  
 Unit 3  
 (Pit Expansion) - 0.5

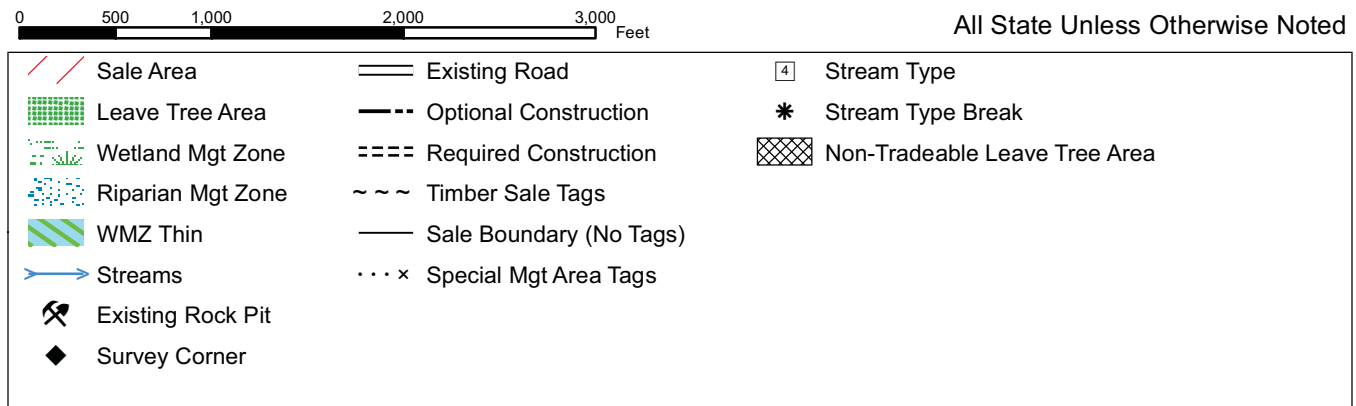
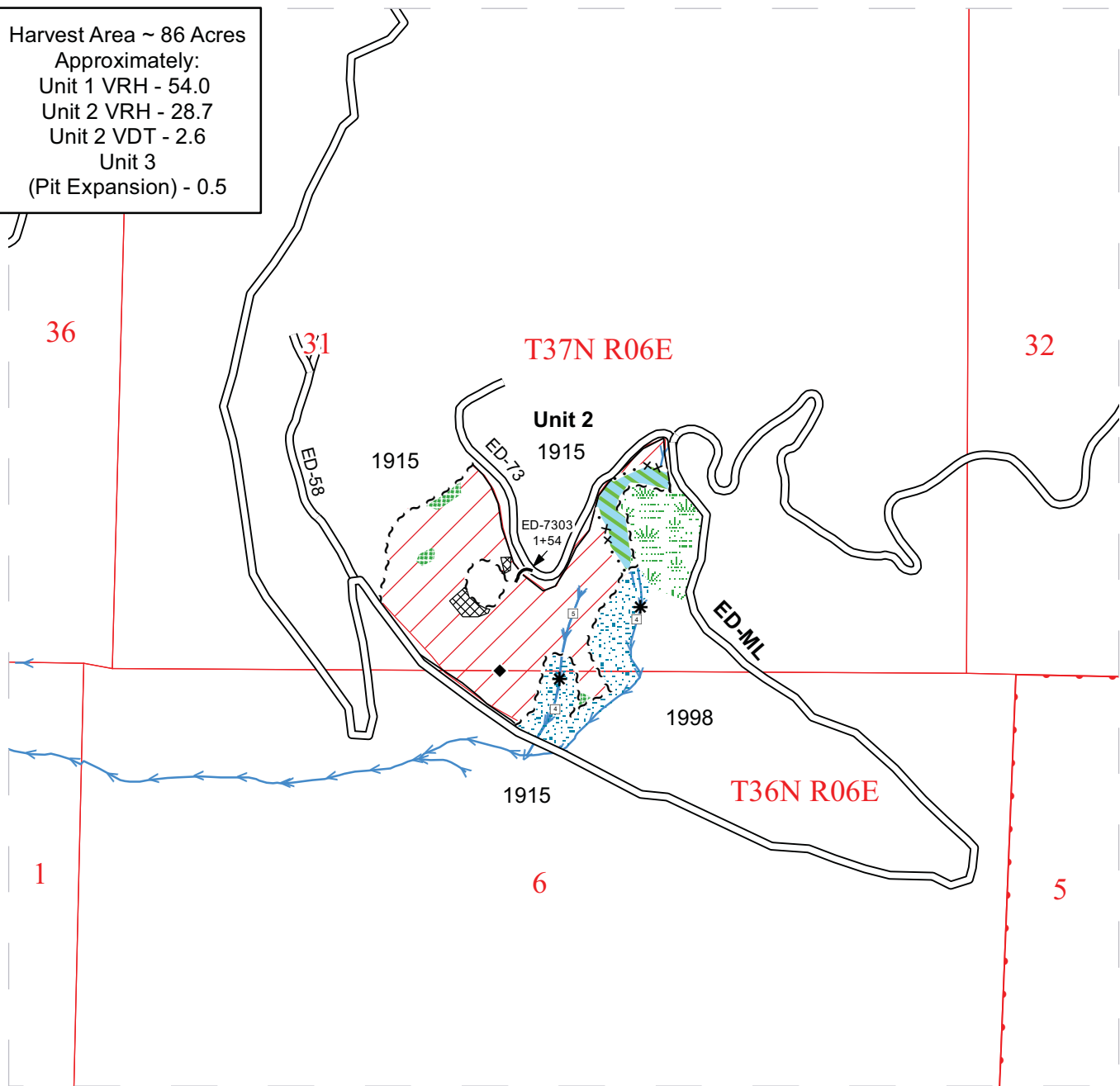


# TIMBER SALE MAP

**SALE NAME:** CLIPPER SHIP  
**AGREEMENT#:** 89074  
**TOWNSHIP(S):** T37R05E, T37R06E, T36R06E  
**TRUST(S):** State Forest Transfer(1), Common School and Indemnity(3)

**REGION:** Northwest Region  
**COUNTY(S):** SKAGIT, WHATCOM  
**ELEVATION RGE:** 1206-2182

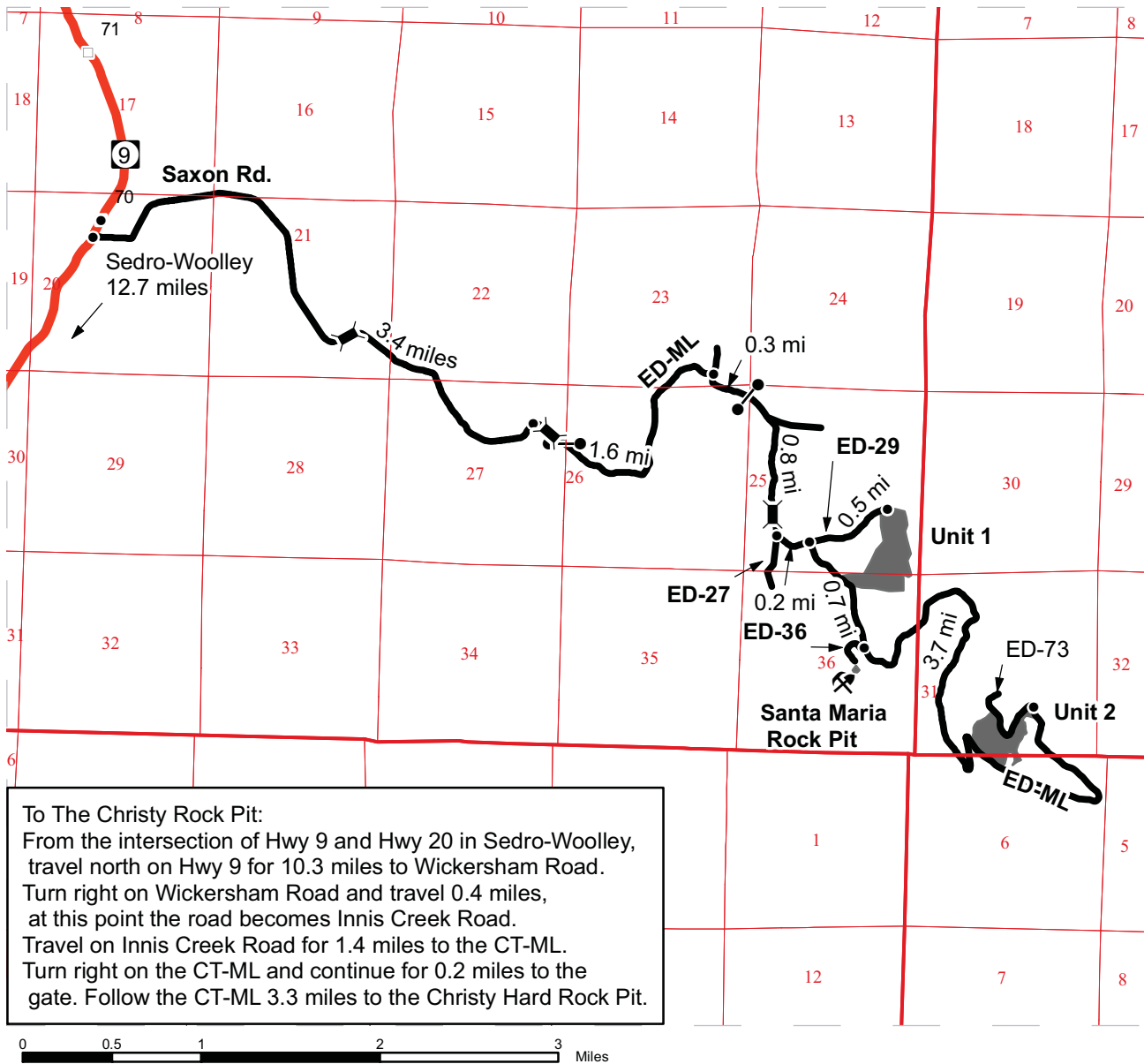
Harvest Area ~ 86 Acres  
 Approximately:  
 Unit 1 VRH - 54.0  
 Unit 2 VRH - 28.7  
 Unit 2 VDT - 2.6  
 Unit 3  
 (Pit Expansion) - 0.5



## DRIVING MAP

**SALE NAME:** CLIPPER SHIP  
**AGREEMENT#:** 89074  
**TOWNSHIP(S):** T37R05E, T37R06E, T36R06E  
**TRUST(S):** State Forest Transfer(1), Common School and Indemnity(3)

**REGION:** Northwest Region  
**COUNTY(S):** SKAGIT, WHATCOM  
**ELEVATION RGE:** 1206-2182



To The Christy Rock Pit:  
 From the intersection of Hwy 9 and Hwy 20 in Sedro-Woolley, travel north on Hwy 9 for 10.3 miles to Wickersham Road. Turn right on Wickersham Road and travel 0.4 miles, at this point the road becomes Innis Creek Road. Travel on Innis Creek Road for 1.4 miles to the CT-ML. Turn right on the CT-ML and continue for 0.2 miles to the gate. Follow the CT-ML 3.3 miles to the Christy Hard Rock Pit.

- Timber Sale Unit
- Other Route
- Haul Route
- Highways
- Milepost Markers
- Bridge
- Distance Indicator
- Existing Rock Pit
- Gate

### DRIVING DIRECTIONS:

#### To Unit 1:

From the intersection of State Route 9 and State Route 20 in Sedro-Woolley, proceed north on State Route 9 for approximately 12.7 miles until you reach Saxon Road on the right side. Turn onto Saxon Road and continue for 3.3 miles until you reach a Y at the end of the road. Veer right and proceed over the Skookum Creek bridge and continue through the yellow gate (accessible with an F1-3 key) onto the ED-ML. After 1.3 miles, veer right at the Y intersection. At 0.3 miles, you'll reach a white gate that is accessible with an F1-3 key. Continue on the ED-ML approximately 0.8 miles to the ED-27/ED-ML intersection. Veer left onto the ED-ML and continue 0.7 miles until you reach new road construction on the right side of the road.

#### To Unit 2:

Follow the same directions as unit 1 to the Y of the ED-27 and ED-ML. Continue up the ED-29 to the left approximately 0.2 miles until you reach the ED-ML/ED-29 and turn right at the ED-ML. Continue approximately 3.7 miles until you reach the intersection on the ED-ML and the ED-73. Veer left on the ED-73 and continue approximately 0.3 miles until you reach the new road construction on the left.

#### To Pit Expansion:

Follow same directions to the Santa Maria Rock Pit and the unit will be adjacent to the rock pit to the north

#### To Santa Maria Rockpit:

At the intersection of the ED-ML and the ED-27, continue 0.7 miles further down the ED-ML until you reach the ED-36 on the west. Continue down this road for 0.25 miles until you reach the existing rockpit.

## TIMBER NOTICE OF SALE

**SALE NAME:** *H-1000 AGAIN THIN*

**AGREEMENT NO:** *30-088340*

**AUCTION:** June 19, 2013 starting at 10:00 a.m.,  
Olympic Region Office, Forks, WA

**COUNTY:** Jefferson

**SALE LOCATION:** Sale located approximately 24 miles southeast of Forks, WA

**PRODUCTS SOLD  
AND SALE AREA:**

All timber as described in Schedule B, bounded by timber sale boundary tags, reprod, and the LS 3+25, H-1060, H-1061, H-1062 and H-1000 Roads; all timber bounded by clearcut boundary tags and timber sale boundary tags shown as clear cut gaps on the timber sale map; all timber bounded by right of way boundary tags, except that title to the timber is not conveyed to the Purchaser unless the road is actually constructed; in no instance shall downed red cedar be removed; all timber that has been on the ground for five years or more shall be left undisturbed and not yarded (five years is defined by more than 1.5 inches of sap rot); on part(s) of Sections 2 and 11 all in Township 26 North, Range 11 West, Sections 35 all in Township 27 North, Range 11 West, W.M., containing 281 acres, more or less.

**CERTIFICATION:** This sale is certified under the Sustainable Forestry Initiative® program Standard (cert no: BV-SFIS-US09000572)

**ESTIMATED SALE VOLUMES AND QUALITY:**

Species	Avg DBH	Ring Count	Total MBF	Total Tons	Price \$/Ton	MBF by Grade								UT
						1P	2P	3P	SM	1S	2S	3S	4S	
Hemlock	9.6	5	1,382	10,502	\$16.25						2	351	1,029	
Douglas fir	11.9	5	483	4,060	\$16.25						3	252	229	
Red alder	9.2		102	776	\$15.00								102	
Spruce	12	3	2	24	\$16.25								2	
Sale Total			1,969	15,362										

**MINIMUM BID:** \$16.25/ton (est. value \$248,000.00)

**BID METHOD:** Sealed Bids

**PERFORMANCE  
SECURITY:**

\$49,600.00

**SALE TYPE:** Tonnage Scale

**EXPIRATION DATE:** October 31, 2015

**ALLOCATION:** Export Restricted

**BIDDABLE SPECIES:** Spruce, Hemlock, Douglas fir

**BID DEPOSIT:** \$24,800.00 or Bid Bond. Said deposit shall constitute an opening bid at the appraised price.

**HARVEST METHOD:** 100% ground method. 30' Equipment limitation zone on any Type 1, 3, 4 or 5 waters. No rubber tired skidders unless approved by the Contract Administrator. As indicated on the timber sale map in the northeastern portion and a small portion in the southwest of the sale area, there will be no operations one hour before to two hours after official sunrise and one hour before to one hour after official sunset from April 1 through August 31 for murrelet restrictions. Falling and Yarding will not be permitted from October 1 to June 30 unless authorized in writing by the Contract Administrator in the southwestern corner of Unit 1 (to the west of the temporary Type 3 stream crossing).

## TIMBER NOTICE OF SALE

---

**ROADS:** 7.92 stations of optional construction. 21.17 stations of optional reconstruction. 81.11 stations of required pre-haul maintenance. 68.44 stations of optional pre-haul maintenance. There are murrelet timing restrictions on the H-1062.4 Road from station 16+90 to 22+05, and on LS 4+40 from station 0+00 to 4+40, with no operations allowed one hour before to two hours after official sunrise and one hour before to one hour after official sunset from April 1 through August 31. All activities regarding road construction and maintenance (including rock haul) of the H-1000_11249 (past station 20+30) and LS 7+92 are subject to the HPA seasonal restrictions for the temporary stream crossing.

### ACREAGE DETERMINATION

**CRUISE METHOD:** Sale acreage was 100% GPS'd. Sale unit was cruised using a variable plot sample.

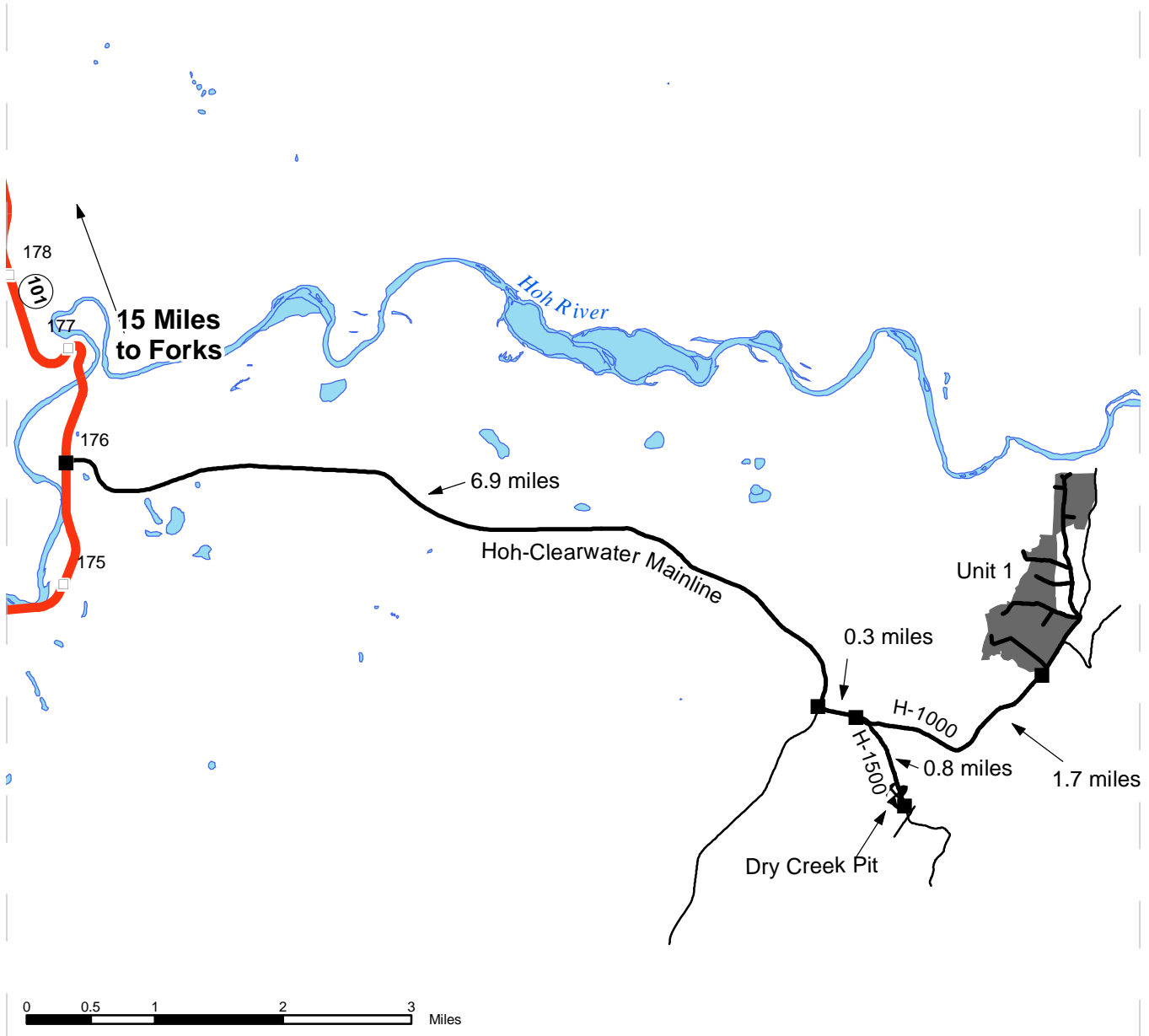
**FEES:** \$26,089.00 is due on day of sale. \$1.15 per ton is due upon removal. These are in addition to the bid price.

**SPECIAL REMARKS:** None.

## DRIVING MAP

**SALE NAME:** H-1000 Again Thin  
**AGREEMENT#:** 30-088340  
**TOWNSHIP(S):** T26N R11W / T27N R11W  
**TRUST(S):** 03 - Common School Trust

**REGION:** Olympic  
**COUNTY(S):** Jefferson  
**ELEVATION RGE:** 381'-642'



- Timber Sale Unit
- Highways
- Main Haul Route
- Other Roads
- Milepost Markers
- Distance Indicator
- Existing Rock Pit
- Open Water

### DRIVING DIRECTIONS:

#### To Unit 1:

From Forks, drive south on SR 101 for 15 miles. Turn left onto the Hoh-Clearwater Mainline. Drive 6.9 miles to the H-1000. Turn left and drive 2.0 miles to Unit 1.

#### To Dry Creek Pit:

Once onto the H-1000, drive 0.3 miles to the H-1500. Turn right and drive 0.8 miles. Turn right and enter the pit.

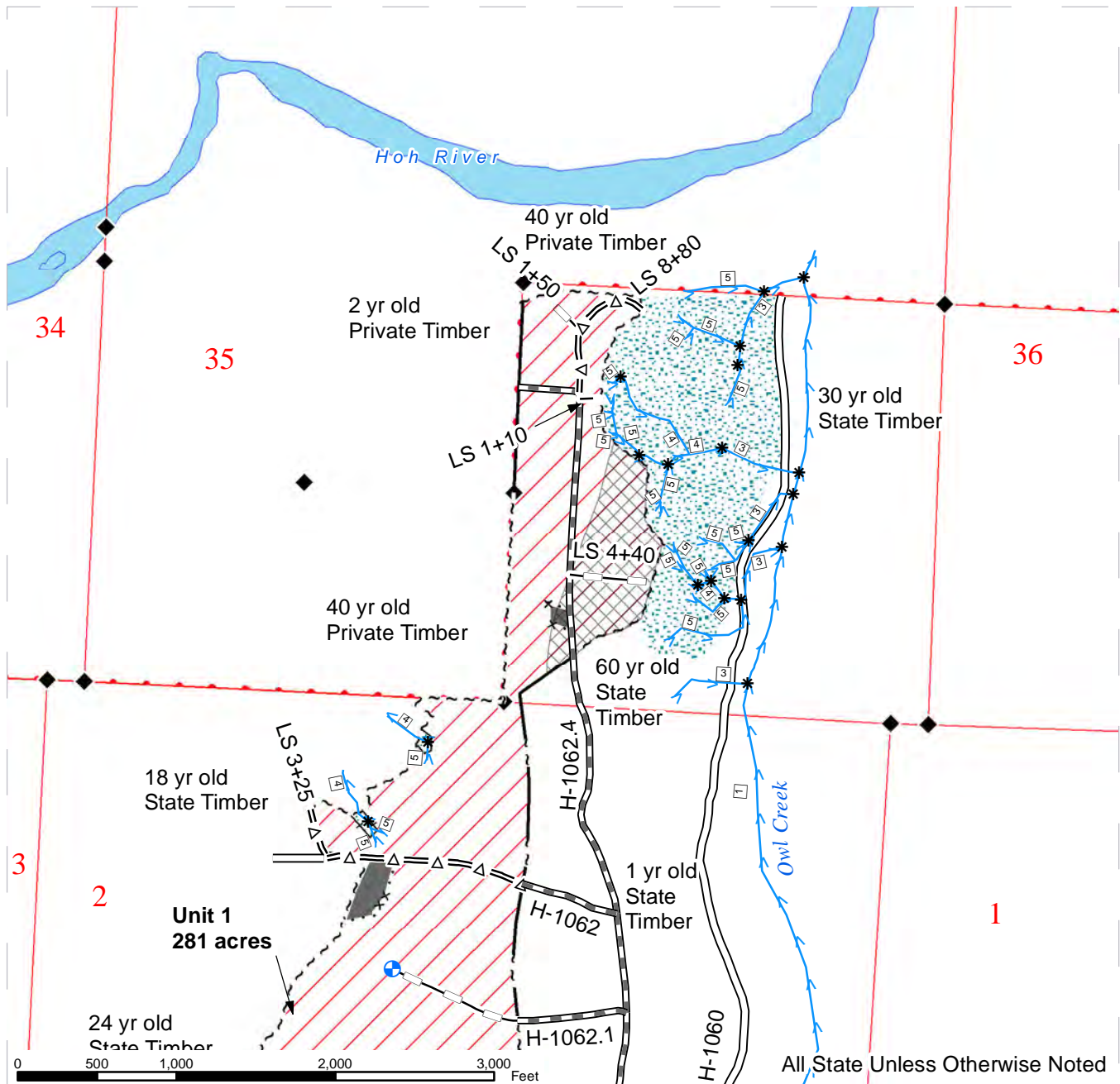




# TIMBER SALE MAP

**SALE NAME:** H-1000 Again Thin  
**AGREEMENT#:** 30-088340  
**TOWNSHIP(S):** T26N R11W / T27N R11W  
**TRUST(S):** 03 - Common School Trust

**REGION:** Olympic  
**COUNTY(S):** Jefferson  
**ELEVATION RGE:** 381' - 642'

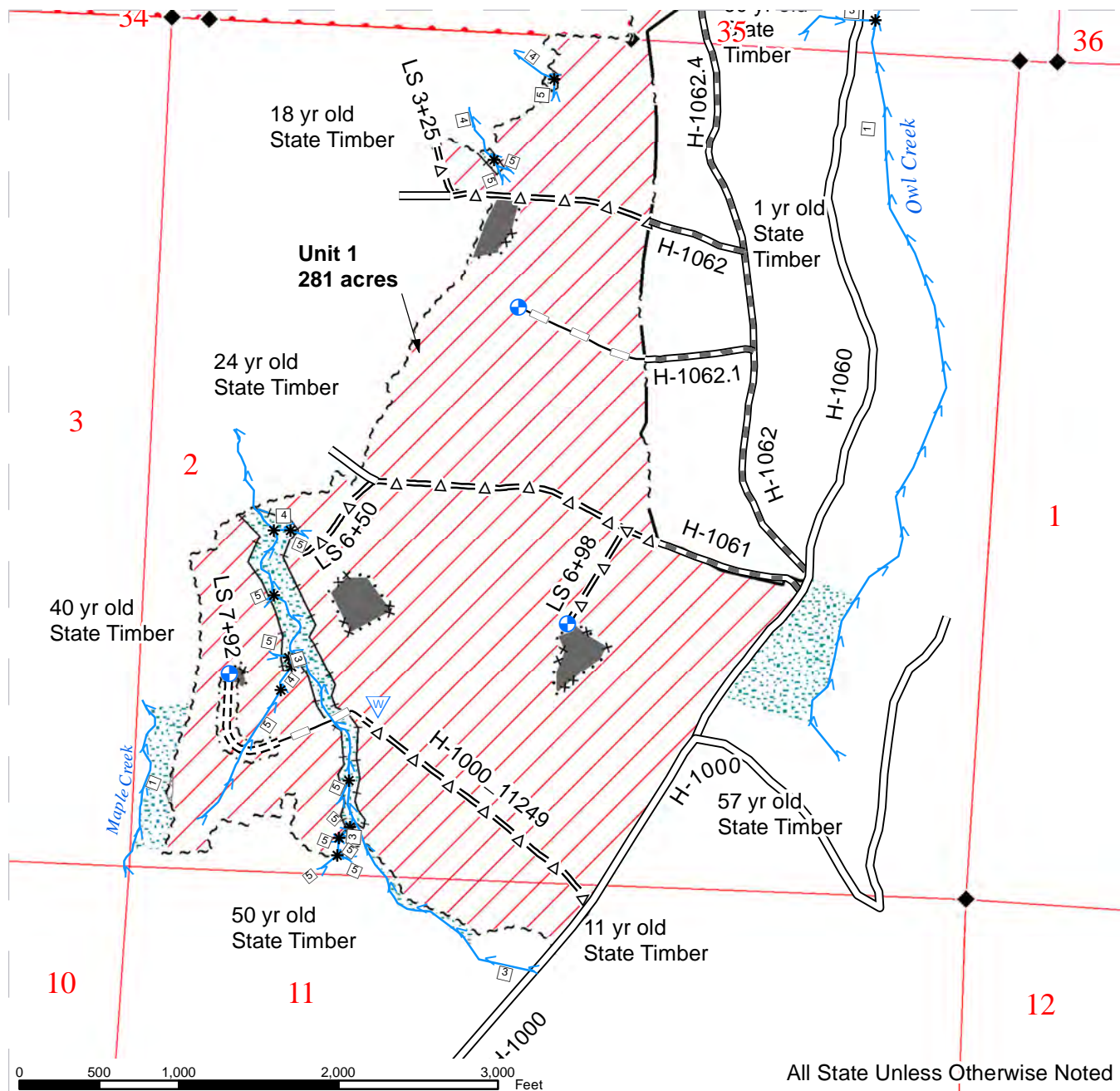


	Ground-based		Timber Sale Boundary Tags		MM Timing Restrictions
	Public Land Survey Sections		Clear Cut Boundary Tags		Existing Road
	DNR Managed Lands		RMZ/Skip Boundary		Optional Construction
	Open Water		Right-of-Way Tags		Optional Pre-haul Maintenance
	Streams		Reprod/Timber Type Change		Optional Reconstruction
	Stream Type		Clear Cut Gap		Required Pre-haul Maintenance
	Stream Type Break		RMZ/Skip		Landing
	Monumented Corners				Waste Area

# TIMBER SALE MAP

**SALE NAME:** H-1000 Again Thin  
**AGREEMENT#:** 30-088340  
**TOWNSHIP(S):** T26N R11W / T27N R11W  
**TRUST(S):** 03 - Common School Trust

**REGION:** Olympic  
**COUNTY(S):** Jefferson  
**ELEVATION RGE:** 381' - 642'



	Ground-based		Timber Sale Boundary Tags		MM Timing Restrictions
	Public Land Survey Sections		Clear Cut Boundary Tags		Existing Road
	DNR Managed Lands		RMZ/Skip Boundary		Optional Construction
	Open Water		Right-of-Way Tags		Optional Pre-haul Maintenance
	Streams		Reprod/Timber Type Change		Optional Reconstruction
	Stream Type		Clear Cut Gap		Required Pre-haul Maintenance
	Stream Type Break		RMZ/Skip		Landing
	Monumented Corners				Waste Area



**State of Washington**  
**Department of Natural Resources**  
**Peter Goldmark, Commissioner of Public Lands**

**SEALED BID FORM**

Sale Name _____ Agreement Number _____

_____ hereby submits the following bid for timber.  
(Print full, legal company name)

_____  
(Street address, City, State, Zip Code)

_____  
(Phone Number)

---

---

**Lump Sum Bid** (Not Including Fees)      \$ _____ **For Total Sale**

**Weight Scale Sale Bid** (Not Including Fees)      \$ _____ / Ton

**Scribner Scale Sale Bid** (Not Including Fees)      \$ _____ / MBF

---

---

**BID DEPOSIT**

**Bid Deposit Amount:** \$ _____

**Bid Deposit Type:**

- ☐ Cash, certified check, cashiers check, or money order  
☐ Per Sale Bid Bond  
☐ Statewide Bid Bond, Number _____
- 
- 

**Within 30 days of confirmation date** the successful bidder agrees to furnish Performance Security acceptable to the State in the amount specified on the Notice of Sale. Performance Security must guarantee performance of all provisions of the contract and payment of any damages caused by operations under the contract or resulting from the successful bidders noncompliance with any rule or law.

**Bidder's Warranty and Bid Signature**

*By signing and submitting this bid as an offer to purchase forest products from the State, the Bidder hereby warrants to the State that they have had an opportunity to fully inspect the sale area and the forest products being sold. Bidder further warrants to the State that they enter this bid based upon their own judgments of the value of the forest products, formed after their own examination and inspection of both the timber sale area and the forest products being sold. Bidder also warrants to the State that they enter this bid without any reliance upon the volume estimates, acreage, appraisals, pre-bid documentation, or any other representation by the Washington State Department of Natural Resources.*

_____ Date _____  
(Signature of Authorized Representative submitting this bid)

_____  
(Print **name and title** of Authorized Representative submitting this bid)

**Note: all sales are subject to confirmation by the Commissioner of Public Lands (Refer 79.15.120)**

## Instructions For Completing Sealed Bid Form

*All bids submitted for the purchase of forest products being sold by the Washington State Department of Natural Resources must have an original signature on behalf of the person or entity submitting the bid, and must be on the form provided in this booklet or a photocopy thereof. The DNR will not accept bids that are not signed, and will not accept bids that are not on the current, approved bid form. All appropriate blanks on bid form must be completed including the bid bond number if the bidder is relying upon a bid bond for bid deposit.*

*For more specific information, contact the appropriate region office.*

---

### In-Person Bids

- A. Sealed bids must be in auction box before 10:00 a.m. on the day of auction at the location specified in the Timber Notice of Sale.
  - B. Sealed bids must be submitted in an envelope with the name of the sale, the bidder's name and the contract number clearly written on the outside of the envelope. The full legal name and business address of the bidder must be inserted where indicated on the form, and must be on the bid bond and timber sale contract. The bid form must be signed by an authorized representative. When a bidder has more than one person authorized to bid, documentation of those persons with signature authority for bidding must accompany the bid or be on file at the region office. Sealed bid envelopes are available at all region offices. One bid per envelope.
  - C. Sealed bid envelopes **must** contain a completed bid form and a bid deposit.
  - D. Sealed bid envelopes **may** contain a check for the Initial Deposit amount and a check for fees.
- 

### Mailed Bids

- A. Bids that are mailed are required to have printed on the outside: "DO NOT OPEN UNTIL SALE DATE. SEALED BID ENCLOSED". The sealed bid envelope(s) will be enclosed inside the mailed-in envelope. Mailed bids must be submitted in an envelope with the name of the sale, the bidder's name and the agreement number clearly written on the outside of the envelope. The full legal name and business address of the bidder must be inserted where indicated on the form, and must be the same on the bid bond and timber sale contract. The Sealed Bid Form must be signed by an authorized representative. When a bidder has more than one person authorized to bid, then documentation of those persons with signature authority for bidding must accompany the bid or be on file at the region office. Mail-in envelopes are available at all region offices. One bid per mailed-in envelope.
  - B. Bids that are mailed will be accepted up to 4:30 p.m. the last business day before the auction by the region office in which the sale is located. Bidders assume the risk for the method of delivery. The DNR assumes no responsibility for any delays caused by any delivery service.
  - C. Sealed bid envelopes **must** contain a completed bid form and a bid deposit.
  - D. Sealed bid envelopes **may** contain a check for the Initial Deposit amount and a check for fees.
- 

### Initial Deposit:

**Lump Sum Sales** - Initial Deposit must equal 10% of the total bid submitted.  
(25% if the bidder is a defaulter as defined under WAC 332-140-300)

**Weight Scale Sales** - Initial Deposit must equal 10% of the bid per ton multiplied by the total sale estimated tonnage. (25% if the bidder is a defaulter as defined under WAC 332-140-300)

**Scribner MBF Scale Sales** - Initial Deposit must equal 10% of the bid per MBF multiplied by the total sale MBF. (25% if the bidder is a defaulter as defined under WAC 332-140-300)

**State of Washington**  
**Department of Natural resources**  
**Peter Goldmark, Commissioner of Public Lands**

**STATEWIDE BID BOND**

Bond Number _____

_____ of _____,  
(Principal's Name) (City, State)

hereinafter called PRINCIPAL, and _____ hereinafter called  
SURETY,

a corporation organized under the laws of the State of _____, and authorized to transact surety business in the State of Washington, as SURETY, are held and firmly bound jointly and severally to the State of Washington, Department of Natural Resources, hereinafter called the STATE, in the sum of \$150,000.00 Dollars, lawful money of the United States of America. The PRINCIPAL binds itself, its heirs, executors, administrators, successors, and assigns, and the SURETY binds itself, its successors, and assigns, all jointly and severally.

This bond shall be governed by the laws of the State of Washington. In the event of a lawsuit involving this bond, a venue shall be proper only in Thurston County Superior Court.

Signed, sealed and dated this _____ day of _____, _____.  
(month) (year)

This statewide bid bond may be used for bidding between the following dates:

Starting:

Ending:

**It Is Hereby Understood and Agreed:**

If PRINCIPAL is an apparent high bidder, PRINCIPAL shall before 4:30 p.m. , on day of sale, pay to the STATE the amount of the initial deposit in the form of a certified check, cashier's check, bank draft, cash or money order, then this agreement shall be void for the sale on which the payment is made; otherwise, it will remain in force.

SURETY will make payment to the STATE within ten days after demand by the STATE if the PRINCIPAL shall fail to make timely payment as described above.

The SURETY may cancel this bond by sending a written notice to the STATE, not less than forty-five days before a cancellation date; liability shall terminate as to acts or omissions of the PRINCIPAL that occur after the cancellation date.

The PRINCIPAL and the SURETY executed this bond on the date first mentioned.

**Principal:** (Above named)

Signature: _____

Name: _____

Title: _____

Address: _____

City: _____  
State & Zip Code

**Surety:** (Above named)

Signature: _____

Name: _____

Title: _____

Address: _____

City: _____  
State & Zip Code

**Surety:** (Local Office of Authorized agent)

Signature: _____

Name: _____

Title: _____

Address: _____

City: _____  
State & Zip Code

Notary or Company Seal in Space Above



## **Instructions for Completing Timber Sale Statewide Bid Bond**

- A. This form is authorized for use as bid guaranty to qualify for bidding on Washington State Department of Natural Resources timber sales.
- B. The Statewide Bid Bond may be used as bid guaranty on more than one timber sale.
- C. The full legal name and business address of the PRINCIPAL must be inserted where indicated and must be the same as will appear on the bidding record and timber sale contract. The bond must be signed by an authorized person. Additionally, the name must be typed or printed below the signature and title must be shown.
- D. The full legal name and business address of the SURETY must be inserted where indicated. The bond must be signed by an authorized person. Additionally, the name must be typed or printed below the signature and the title must be shown.
- E. If the SURETY does not have a Washington State office or resident agent, but is authorized to transact surety business in the State of Washington as SURETY, it may leave this signature block blank.
- F. This form must be received by the Department of Natural Resources, Product Sales and Leasing Division, PO BOX 47016, Olympia, Washington, 98504-7016, ten days in advance of the auction.
- G. **The State reserves the right to reject *incomplete* or *incorrect* bid bond forms, making such forms unacceptable as bid guaranty.**



**State of Washington**  
**Department of Natural Resources**  
**Peter Goldmark, Commissioner of Public Lands**

**Timber Sale Per Sale Bid Bond**

Bond Number _____

_____ of _____, hereinafter called PRINCIPAL, and _____, hereinafter called SURETY, a corporation organized under the laws of the State of _____ and authorized to transact surety business in the State of Washington, as SURETY, are held and firmly bound jointly and severally to the State of Washington, Department of Natural Resources, hereinafter called the STATE, in the sum of \$_____ Dollars, lawful money of the United States of America. The PRINCIPAL binds itself, its heirs, executors, administrators, successors, and assigns, and the SURETY binds itself, its successors, and assigns, all jointly and severally.

This bond shall be governed by the laws of the State of Washington. In the event of a lawsuit involving this bond, venue shall be proper only in Thurston County Superior Court.

Signed, sealed, and dated this _____ day of _____, 20 _____.

**BID IDENTIFICATION:**

SALES NAME(S)	REQUIRED DEPOSIT	AGREEMENT NUMBER(S)

**DATE OF BID:** _____

**It Is Hereby Understood and Agreed:**

*If* PRINCIPAL is the high bidder on the sale(s) identified above and, within ten (10) days of the day of sale, transmits cash, certified check, cashier's check, bank draft or money order, payable to the STATE, in the amount of the bid guaranty required by the terms of the Notice of Sale, *then* this obligation shall be void; *otherwise*, it shall remain in force.

SURETY will make payment to the STATE within ten (10) days after demand by the STATE whenever the PRINCIPAL shall fail to make timely payment as described above.

IN WITNESS WHEREOF: the PRINCIPAL and the SURETY have caused this bond to be executed on the date first mentioned.

**SECOND OFFICER:**

Signature: _____

Name: _____

Title: _____

**PRINCIPAL:** (Above Named)

Signature: _____

Name: _____

Title: _____

**SURETY:** (Local Office of Authorized Agent)

Signature: _____

Name: _____

Title: _____

Address: _____

City: _____

State & Zip: _____

**SURETY:** (Above Named)

Signature: _____

Name: _____

Title: _____

Address: _____

City: _____

State & Zip _____

**NOTARY OR COMPANY SEAL IN THE SPACE ABOVE**

## Instructions for Completing Timber Sale PerSale (s) Bid Bond

- A. This form is authorized for use as bid guaranty to qualify for bidding on Washington State Department of Natural Resources timber sales.
- B. The Timber Sale Per Sale Bid Bond may be used as bid guaranty on more than one timber sale auction held the same date at the same location.
- C. The full legal name and business address of the PRINCIPAL must be the same as will appear on the bidding record and timber sale contract. The bond must be signed by an authorized person, the name typed or printed, and title shown. If PRINCIPAL is a corporation, a second officer must sign in the space to the left of the signature of the officer executing for the PRINCIPAL.
- D. The full legal name and business address of the SURETY must be inserted where indicated. The bond must be signed by an authorized person. Additionally, the name must be typed or printed below the signature and the title must be shown. If this person is not an officer of the corporation, evidence of authority must be submitted.
- E. If the SURETY does not have a Washington State office or resident agent, but is authorized to transact surety business in the State of Washington as Surety, it may leave the local office signature block blank.
- F. The date of the bid bond must not be later than the auction date.
- G. **The State reserves the right to reject incomplete or *incorrect* bid bond forms, making such forms unacceptable as guaranty.**



STATE OF WASHINGTON  
DEPARTMENT OF NATURAL RESOURCES  
**Peter Goldmark, Commissioner of Public Lands**

**LOG SORT SEALED BID FORM**

Sale Name _____ Agreement Number _____ Date _____

_____ hereby submits the following bid for delivered logs.  
(Print Company Name)

_____  
(Print Name Authorized Company Representative)

Telephone Number _____  
(Contact for bid result notification)

_____  
(Street Address)

_____  
(City, State and Zip)

Agreement Number	Sort Number	<b><u>Delivered Logs Bid Amount</u></b> (fill in one only)	
		<b>\$ / MBF</b>	<b>\$ / ton</b>

**Bid Deposit Amount**    \$ _____

**Bid Deposit Type:**    ☐ Cash, Certified Check, Cashiers Check, or Money Order  
                                  ☐ Per Sale Bid Bond  
                                  ☐ Statewide Bid Bond, Number _____

The successful bidder agrees to furnish payment security acceptable to the State in the amount as described in clause P-041 of the Purchaser's contract prior to log delivery and at a date to be determined by the State.

**Bidder's Warranty and Bid Signature**

*By signing and submitting this bid as offer to purchase forest products from the State, the Bidder hereby warrants to the State that they have had an opportunity to fully inspect the sale area and the forest products being sold. Bidder further warrants to the State that they enter this bid based solely upon their own judgment of the value of the forest products, formed after their own examination and inspection of both the timber sale area and the forest products being sold. Bidder also warrants to the State that they enter this bid without any reliance upon the volume estimates, acreage estimates, appraisals, pre-bid documentation, or any other representation by the State Department of Natural Resources.*

_____  
(Signature of Authorized Representative submitting this bid)

_____  
(Date of Signature)

_____  
(Print name and title of Authorized Representative submitting this bid)

**NOTES:** A separate bid form is required for each log sort bid and must be delivered in a separate envelope. Photocopies of this bid form may be used. Each photocopy must have original signatures. Final contract award is contingent upon the State's haul cost analysis. Actual haul route may vary and is subject to change at the State's discretion. All sales are subject to confirmation by the Commissioner of Public Lands as per RCW 79.15.100.



## LOG SORT SEALED BID SUPPLEMENTAL INFORMATION FORM

_____  
(Print Company Name)

_____  
(Sale Name)

_____  
(Agreement Number)

_____  
(Sort Number)

_____  
(email: optional for DNR production report distribution)

### **Log Manufacturing Specifications:**

**Sawlog sorts:** Enter two or more preferred log lengths for each log length range below

**Peeler sorts:** Enter one or more preferred log length for each log length range below

**Ponderosa pine sorts:** Enter one or more preferred log length for each log length range below

**Pole sorts (Distribution):** Enter three or more lengths. Attach preferred manufacturing information.

**Pole sorts (Transmission):** Enter six or more lengths. Attach preferred manufacturing information.

**Tonnage sorts:** See bid form instructions for required log lengths. Enter additional custom lengths as desired.

<b>Log Length Ranges</b>	<b>Bidder's Preferred Log Lengths</b> (Log lengths exclude trim)
<b>12 ft. through 20 ft.</b>	
<b>22 ft. through 30 ft.</b>	
<b>32 ft. through 40 ft.</b>	
<b>Distribution Poles – 35 ft. through 55 ft.</b>	
<b>Transmission Poles – 60 ft.+</b>	

### **Additional Log or Pole Length Information:**

To provide additional preferred cutting information you may attach a separate sheet or "Cutting card".

### **Log Delivery Information:**

#### **1) Designate the point of delivery and address (must be a street address)**

_____  
(Location Name)

_____  
(Street Address)

_____  
(City, State and Zip)

#### **2) Designate the state approved Scaling and Weighing facilities closest to the point of delivery as needed.**

##### **Scaling Location Information**

_____  
(Scaling Location Name)

_____  
(Third Party Scaling Organization)

_____  
(Scaling Location Street Address)

_____  
(Scaling Location City, State and Zip)

##### **Weighing Location Information**

_____  
(Weighing Location Name)

_____  
(Weighing Location Owner)

_____  
(Weighing Location Street Address)

_____  
(Weighing Location City, State and Zip)

**Final contract award is contingent upon the State's haul cost analysis. Actual haul route may vary and is subject to change at the State's discretion. Additional terms or conditions requested by the bidder on or attached to the Log Sort Sealed Bid or Supplemental Information Forms are informational only and non-binding.**

## **Instructions for Completing the Log Sort Sealed Bid and Supplemental Information Forms.**

All bids submitted for the purchase of forest products being sold by the Washington State Department of Natural Resources must have an original signature on behalf of the person or entity submitting the bid, and must be on the form(s) provided in this booklet or a photocopy thereof. The DNR will not accept bids that are not signed, and will not accept bids that are not on the current, approved bid form. All appropriate blanks including Agreement Number, Sort Number, Bid amount (per mbf or ton as appropriate for the sort), Bid deposit amount and type. Signatures and date on bid form must be completed including the bid bond number if bidder is relying upon a bid bond for bid deposit.

Bids may not be accepted if a completed **‘Log Sort Sealed Bid Supplemental Information Form’** is not included with the approved **‘Log Sort Sealed Bid Form’**.

**Required log lengths for tonnage sorts:** Preferred log lengths for tonnage sawlog sorts shall include the following plus any additional lengths identified on the Bid Supplemental Information form:

Species Type	Preferred Lengths
Conifer Sorts	16', 20', 24', 26', 32', 40'
Hardwood Sorts	18', 20', 26', 28', 30', 36', 38', 40'

For more specific information, contact the appropriate region office.

### **In-Person Bids**

- A. Sealed bids must be in auction box or auction envelope before 10:00 a.m. on the day of sale at the location specified in the notice of sale.
- B. Sealed bids must be submitted in an envelope with the name of the sale, the bidder's name and the contract agreement number clearly written on the outside of the envelope. The full legal name and business address of the bidder must be inserted where indicated on the form, and must be the same as the name on the bid bond and timber sale contract. The bid form must be signed by an authorized person. When a bidder has more than one person authorized to bid, then documentation of those persons with signature authority for bidding must accompany the bid or be on file at the region office. Sealed bid envelopes are available at all region offices. One bid per envelope, please.
- C. Sealed bid envelopes must contain the following:
  1. A completed Log Sort Sealed Bid form;
  2. A completed Supplemental Information form; and
  3. A bid deposit

### **Mailed Bids**

- A. Mail-in bid envelopes are required to have printed on the outside: "DO NOT OPEN UNTIL SALE DATE. SEALED BID ENCLOSED." The sealed bid envelope(s) will be enclosed inside the mailed-in envelope. Mailed bids must be submitted in an envelope with the name of the sale, the bidder's name and the agreement number clearly written on the outside of the envelope. The full legal name and business address of the bidder must be inserted where indicated on the form, and must be the same on the bid bond and timber sale contract. The bid form must be signed by an authorized person. When a bidder has more than one person authorized to bid, then documentation of those persons with signature authority for bidding must accompany the bid or be on file at the region office. Mail-in envelopes are available at all region offices. One bid per mailed-in envelope, please.
- B. Mail-in or otherwise delivered bids will be accepted up to 4:30 p.m. the last business day before the auction by the region office in which the sale is located. Bidders assume the risk for the method of delivery they chose. The DNR assumes no responsibility for any delays caused by any delivery service.
- C. Sealed bid envelopes must contain the following:
  1. A completed **‘Log Sort Sealed Bid Form’**;
  2. A completed **‘Log Sort Sealed Bid Supplemental Information Form’** and;
  3. A bid deposit



# Department of Natural Resources Region Offices

## Olympia Headquarters

1111 Washington St. SE  
MS 47000  
Olympia, WA 98504-7000  
(360) 902-1000  
[www.dnr.wa.gov](http://www.dnr.wa.gov)

## Product Sales &

### Leasing Division

1111 Washington St. S.E.  
MS 47014  
Olympia, WA 98504-7014  
(360) 902-1340

## South Puget Sound Region

950 Farman Ave. N.  
Enumclaw, WA 98022-9282  
(360) 825-1631

## Pacific Cascade Region

601 Bond Road  
PO Box 280  
Castle Rock, WA 98611-0280  
(360) 577-2025

## Southeast Region

713 Bowers Road  
Ellensburg, WA 98926-9301  
(509) 925-8510

## Northwest Region

919 N. Township St.  
Sedro Woolley,  
WA 98284-9384  
(360) 856-3500

## Olympic Region





411 Tillicum Lane  
Forks, WA 98331-9271  
(360) 374-2800

## Northeast Region

225 S. Silke Road  
PO Box 190  
Colville, WA 99114-0190  
(509) 684-7474



## DNR REGIONS

-  DNR Region Boundaries
-  County Boundaries
-  DNR Region Office
-  Olympia Headquarters



WASHINGTON STATE DEPARTMENT OF  
**Natural Resources**



For more information about how public lands  
are managed visit DNR's web page at  
[www.dnr.wa.gov](http://www.dnr.wa.gov)

Fire, Burn Ban Information and Region Offices  
Toll Free: 1-800-527-3305 General TTY: 7-1-1



PRINTED ON RECYCLED PAPER. DNR COMMUNICATIONS, MARCH 2013.



WASHINGTON STATE DEPARTMENT OF  
**Natural Resources**

1111 WASHINGTON ST SE  
MS 47014  
OLYMPIA WA 98504-7014

[www.dnr.wa.gov](http://www.dnr.wa.gov)

For alternate formats  
of this document,  
Call (360) 902-1000  
TRS: 7-1-1

PRINTED IN THE USA ON RECYCLED PAPER

