Washington State Department of Natural Resources (DNR)

Bidder's/Purchaser's Inspection of Sale Area and Forest Products

Acreage estimates and volume estimates contained within each timber notice of sale and each timber sale contract are made only for administrative and identification purposes. Except as expressly provided by the timber sale contract, the purchaser shall be responsible for paying the entire purchase price, even if the actual acreage or timber volume varies from the estimated quantity or volume shown.

All prospective bidders have the opportunity and are expected to inspect the sale area and the forest products located thereon. Bidders shall not rely on any representations by the State including, but not limited to, acreage estimates, volume estimates, appraisal or prebid documentation. The successful bidder/purchaser will further warrant that they have entered the timber sale contract without any reliance upon the DNR's volume estimates, acreage estimates, appraisals, pre-bid documentation, or any other representation by the DNR.

Any timber sale contract arising out of these public auctions will require the successful purchaser to warrant that they are entering the timber sale contract based solely upon their own judgment of the value of the forest products, formed after their own examination and inspection of both the timber sale area and the forest products being sold.

Exclusion and Disclaimer of Warranties

The PARTIES AGREE that the IMPLIED WARRANTIES OF MERCHANTABILITY AND FITNESS FOR A PARTICULAR PURPOSE, and ALL OTHER WARRANTIES EXPRESS OR IMPLIED, ARE EXCLUDED from this transaction, and shall not apply to the goods sold. For example, THE FOLLOWING SPECIFIC MATTERS ARE NOT WARRANTED, and are EXCLUDED from this transaction:

- a. *The merchantability of the forest products*. The use of the term "merchantable" in any document is not intended to vary the foregoing.
- b. The condition of the forest products. All forest products will be conveyed "AS IS."
- c. *The acreage contained within any sale area*. Any acreage descriptions appearing in the timber notices of sale, timber sale contract, timber sale map or other documents are estimates only, provided solely for administrative and identification purposes.
- d. *The volume, quality, or grade of the forest products*. The descriptions of the forest products to be conveyed are estimates only, made solely for administrative and identification purposes.
- e. The correctness of any soil or surface conditions, presale construction appraisals, investigations, and all other pre-bid documents prepared by or for the State. These documents have been prepared for the State's appraisal purposes only.
- f. That the sale area is free from threatened or endangered species, or their habitat. The State is not responsible for any interferences with forestry operations that result from the presence of any threatened or endangered species, or the presence of their habitat, within the sale area.
- g. That the forestry operations to be performed under this contract will be free from regulatory actions by governmental agencies. The State is not responsible for actions to enforce regulatory laws, such as the Washington Forest Practices Act (Chapter 76.09 RCW), taken by the Department of Natural Resources or any other agency that may affect the operability of these timber sales.
- h. Items contained in any other documents prepared for or by the State.

Please also see timber sale contract clause G-060 for further information.

BIDDING PROCEDURES FOR TIMBER AUCTIONS

The general requirements that follow are a part of all Timber Notices of Sale to be auctioned by the Department of Natural Resources (DNR).

General Information

The State reserves the right to waive minor irregularities and the right to reject any or all bids.

- A. This book contains the timber notices of sale and maps for each timber sale scheduled to be auctioned. More specific information can be obtained by contacting the appropriate region office at the number listed on the back cover of this book.
- B. The timber notice of sale is a summary of sale information. For more specific information, interested parties are encouraged to view the Appraisal Packets on the DNR Internet Site @ www.dnr.wa.gov, this will take you directly to the Product Sales Section. The Appraisal Packets contain **DRAFT** copies of the timber notice of sale, map, contract, road plan, cruise data, precruise and cruise narrative, Forest Practices Application (FPA), Hydraulics Project Approval (HPA).
- C. The sale preview packets may be obtained at no charge for individual sales by visiting the appropriate region office.
- D. Timber sale contracts contain extensive terms and conditions that will be binding upon successful high bidders. Each bidder should carefully review all terms contained in the appropriate **DRAFT** timber sale contract prior to bidding on a sale, and should review the final contract prior to signing. **DRAFT** timber sale contracts are contained in the preview and presales packets and are available upon request at the respective region office.
- E. Sales advertised in this book have not been approved by the Board of Natural Resources and are subject to the Board's approval before they will be sold. The Board meets and approves sales approximately six weeks prior to auction. All sales are subject to confirmation by the DNR under RCW 79.15.120.
- F. The State does not guarantee the accuracy of any information contained herein pertaining to particular sales. Therefore, all prospective purchasers are expected to make their own independent inspections and appraisals prior to bidding.
- G. If any conflict exists between the information in the Timber Notice of Sale, timber sale map, sale preview packets and that in the timber sale contract, the signed contract will prevail.
- H. Timber sales are subject to the Washington State Forest Excise Tax (RCW Chapter 84.33).
- I. Within 30 days of sale confirmation, the apparent high bidder will provide to the State the Performance Security specified on each Notice of Sale.
- J. Each DNR region office has information about sales offered in that region. For further information, contact the respective DNR region office. Region office addresses and telephone numbers appear on the back cover of this booklet.
- K. The purchaser assumes the responsibility for any costs associated with extra maintenance or repair levied by a county for any county road used by the purchaser.

BIDDING PROCEDURES FOR TIMBER AUCTIONS (Continued)

Bidding Process

- A. All timber will be auctioned using the sealed bid method.
- B. Bids submitted on day of auction must be in the bid box at the specified auction location before 10:00 a.m. The respective DNR region office must receive mailed bids by 4:30 p.m., on the last business day before the auction. Bidders assume all risk for the method of delivery.
- C. The DNR has the right to reject bid forms that are completed incorrectly. All bid forms must have an original signature on behalf of the person or entity submitting the bid, and must be on the form provided in this booklet or a photocopy thereof. Revised documents are not permissible. Bidding instructions are on the back of the Sealed Bid Form. A bid deposit must be included in the sealed bid envelope unless using a Timber Sale Statewide Bid Bond.
- D. All bids must include the completed Sealed Bid Form and bid deposit.
- E. Bids will be opened in each respective region in the order in which sales appear in the Public Auction Sale of Timber book (alphabetically by county and by agreement number).
- F. If a tie bid occurs, the names of the tie bidders will be placed in a hat and the successful bidder will be determined by a drawing.
- G. The apparent high bidder on a particular sale will have the option of withdrawing additional sealed bids submitted for any remaining sales to be auctioned. The apparent high bidder must exercise this option within two minutes after the apparent high bidder is announced.

Auction Time and Location

Auctions will start at 10:00 a.m. and close at 4:00 p.m. on the date and at the location specified in each Timber Notice of Sale.

Bid Deposits

- A. Required bid deposits are listed on each Timber Notice of Sale.
- B. Bid deposits must be in the form of cash, certified check, cashiers' check, money order or bid bond.
- C. Bid bonds may be either a Timber Sale Statewide Bid Bond or a Timber Sale Per Sale Bid Bond.
- D. All bid deposits shall be submitted by the person or entity submitting the bid and made payable to the Department of Natural Resources. **Third party deposits will not be accepted**.

Timber Sale Per Sale Bid Bonds

- A. The Per Sale Bid Bond shall guarantee payment of the bid deposit within ten days of auction.
- B. The balance between the bid bond and the Initial Deposit payment is due by 4:30 p.m., on the day of auction.
- C. Additional forms and instructions for a Per sale Bid Bond are available at any DNR region office.

Timber Sale Statewide Bid Bond

- A. Statewide Bid Bonds shall guarantee payment of the Initial Deposit on any statewide timber sale while the bond is in effect.
- B. The Statewide Bid Bond must be received by the Department of Natural Resources, Product Sales & Leasing Division, PO BOX 47016, Olympia, Washington, 98504-7016, ten days in advance of the auction date. The bond shall be in the amount of \$150,000.00.
- C. The bidder must supply a list of persons authorized to bid using the bond. Bid bonds are subject to approval by the Department of Natural Resources.
- D. Successful bidders using a Statewide Bid Bond must pay the total Initial Deposit payment (10 percent of the total bid price) by 4:30 p.m. on the day of auction.
- E. A Statewide Bid Bond cannot be used to secure the Initial Deposit payment due the day of auction.
- F. Additional forms and instructions for a statewide bid bond are available at any DNR region office.

Payments

The initial deposit for a sale is 10% of the total bid value as submitted by the apparent high bidder (25% if the bidder is a defaulter as defined under WAC 332-140-300) and never less than \$5,000.00 for lump sum sales. For Lump Sum sales appraised at less than \$5,000.00, the entire bid value is due on day of auction.

- a. Apparent high bidders using cash, certified check, cashiers' check or money order as a bid deposit must pay the total Initial Deposit amount by 4:30 p.m. on auction day.
- b. Apparent high bidders using a Timber Sale Per Sale Bid Bond as a bid deposit must pay the difference between the bid deposit and the total initial deposit by 4:30 p.m., on the day of auction. The bid bond amount must be replaced with a certified check, cashier's check, bank draft, cash, money order, or wire transfer within ten days of the auction.
- c. Apparent high bidders using a Timber Sale Statewide Bid Bond must pay the entire Initial Deposit amount by 4:30 p.m. on the day of auction.

Fees due on the day of sale must be paid by 4:30 p.m.

All payments must be in the form of a certified check, cashier's check, bank draft, cash, money order or wire transfer.

Eligibility to Bid

In order to bid on State timber sales you must be:

- 18 years of age (or have a co-signer who meets the eligibility requirements),
- Licensed to do business in the State of Washington,
- Eligible to bid on Export Restricted timber, and
- Capable of meeting all contract obligations.

Authorized Representatives

Companies may only use authorized representatives or company officers to bid on State sales, sign State documents or sign checks. A list of authorized representatives and their specific authorities must be submitted in writing to the Department of Natural Resources Product Sales & Leasing Division, PO BOX 47016, Olympia, Washington, 98504-7016, ten days in advance of the auction. A company owner or officer must sign this submittal.

State of Washington Department of Natural Resources Doug Sutherland, Commissioner of Public Lands

SEALED BID FORM

Sale Name	Agreem	ent Number
(Print full, legal company name)	hereby subn	nits the following bid for timber.
(Street address, City, State, Zip Code)	(Phor	ne Number)
<u>Lump Sum Bid</u> (Not Including Fees)	\$	For Total Sale
Weight Scale Sale Bid (Not Including Fees)	\$	/ Ton
Scribner Scale Sale Bid (Not Including Fees)	\$	/ MBF
BID DEPOSIT		
Bid Deposit Amount: \$Bid Deposit Type:		
 Cash, certified check, cashiers check, Per Sale Bid Bond Statewide Bid Bond, Number 	·	
The Successful Bidder agrees to furnish, within Security acceptable to the State in the amount security must guarantee performance of all predamages caused by operations under the continuous noncompliance with any rule or law.	specified on the	e Notice of Sale. Performance contract and payment of any
Bidder's Warranty and Bid Signature		
By signing and submitting this bid as an offer to Bidder hereby warrants to the State that they had area and the forest products being sold. Bidder this bid based upon their own judgments of the own examination and inspection of both the til sold. Bidder also warrants to the State that the volume estimates, acreage, appraisals, pre-bid of the Washington State Department of Natural Re	ive had an opport of further warra walue of the for mber sale area y enter this bid locumentation,	ortunity to fully inspect the sale ints to the State that they enter est products, formed after their and the forest products being without any reliance upon the
		Date
(Signature of Authorized Representative submitting th	.1s b1d)	
(Print name and title of Authorized Representative su	ıbmitting this bid)

Note: all sales are subject to confirmation by the Commissioner of Public Lands (Refer to RCW 79.15.120)

Instructions For Completing Sealed Bid Form

All bids submitted for the purchase of forest products being sold by the Washington State Department of Natural Resources must have an original signature on behalf of the person or entity submitting the bid, and must be on the form provided in this booklet or a photocopy thereof. The DNR will not accept bids that are not signed, and will not accept bids that are not on the current, approved bid form. All appropriate blanks on bid form must be completed including the bid bond number if the bidder is relying upon a bid bond for bid deposit.

For more specific information, contact the appropriate region office.

In-Person Bids

- A. Sealed bids must be in auction box before 10:00 a.m. on the day of auction at the location specified in the Timber Notice of Sale.
- B. Sealed bids must be submitted in an envelope with the name of the sale, the bidder's name and the contract number clearly written on the outside of the envelope. The full legal name and business address of the bidder must be inserted where indicated on the form, and must be on the bid bond and timber sale contract. The bid form must be signed by an authorized representative. When a bidder has more than one person authorized to bid, documentation of those persons with signature authority for bidding must accompany the bid or be on file at the region office. Sealed bid envelopes are available at all region offices. One bid per envelope.
- C. Sealed bid envelopes <u>must</u> contain a completed bid form and a bid deposit.
- D. Sealed bid envelopes <u>may</u> contain a check for the Initial Deposit amount and a check for fees.

Mailed Bids

- A. Bids that are mailed are required to have printed on the outside: "DO NOT OPEN UNTIL SALE DATE. SEALED BID ENCLOSED". The sealed bid envelope(s) will be enclosed inside the mailed-in envelope. Mailed bids must be submitted in an envelope with the name of the sale, the bidder's name and the agreement number clearly written on the outside of the envelope. The full legal name and business address of the bidder must be inserted where indicated on the form, and must be the same on the bid bond and timber sale contract. The Sealed Bid Form must be signed by an authorized representative. When a bidder has more than one person authorized to bid, then documentation of those persons with signature authority for bidding must accompany the bid or be on file at the region office. Mail-in envelopes are available at all region offices. One bid per mailed-in envelope.
- B. Bids that are mailed will be accepted up to 4:30 p.m. the last business day before the auction by the region office in which the sale is located. Bidders assume the risk for the method of delivery. The DNR assumes no responsibility for any delays caused by any delivery service.
- C. Sealed bid envelopes must contain a completed bid form and a bid deposit.
- D. Sealed bid envelopes <u>may</u> contain a check for the Initial Deposit amount and a check for fees.

Initial Deposit:

Lump Sum Sales - Initial Deposit must equal 10% of the total bid submitted. (25% if the bidder is a defaulter as defined under WAC 332-140-300)

Weight Scale Sales - Initial Deposit must equal 10% of the bid per ton multiplied by the total sale estimated tonnage. (25% if the bidder is a defaulter as defined under WAC 332-140-300)

Scribner MBF Scale Sales - Initial Deposit must equal 10% of the bid per MBF multiplied by the total sale MBF. (25% if the bidder is a defaulter as defined under WAC 332-140-300)

State of Washington Department of Natural resources Doug Sutherland, Commissioner of Public Lands

STATEWIDE BID BOND

Bond Number	
(Principal's Name)	of, (City, State)
	hereinafter called SURETY,
business in the State of Washington, as SV of Washington, Department of Natural Re Dollars, lawful money of the United State	the State of, and authorized to transact surety URETY, are held and firmly bound jointly and severally to the State sources, hereinafter called the STATE, in the sum of \$150,000.00 is of America. The PRINCIPAL binds itself, its heirs, executors, and the SURETY binds itself, its successors, and assigns, all jointly
This bond shall be governed by the laws of bond, a venue shall be proper only in Thu	of the State of Washington. In the event of a lawsuit involving this rston County Superior Court.
Signed, sealed and dated this day o	of
This statewide bid bond may be used for b	(month) (year) bidding between the following dates:
Starting:	
Ending:	
STATE the amount of the initial deposit is	r, PRINCIPAL shall before 4:30 p.m., on day of sale, pay to the n the form of a certified check, cashier's check, bank draft, cash or void for the sale on which the payment is made; otherwise, it will
SURETY will make payment to the STAT shall fail to make timely payment as described to the state of the state	TE within ten days after demand by the STATE if the PRINCIPAL ribed above.
	ending a written notice to the STATE, not less than forty-five days erminate as to acts or omissions of the PRINCIPAL that occur after
The PRINCIPAL and the SURETY execu	ated this bond on the date first mentioned.
Principal: (Above named)	Surety: (Above named)
Signature:	Signature:
Name:	Name:
Title:	Title:
Address:	Address:
City: State & Zip C	City:ode State & Zip Code
Surety: (Local Office of Authorized age	
Signature:	
Name:	
Title:	
Address:	
City:	Notary or Company Seal in Space
Above State & Zip	Notary of Company Sear in Space

Instructions For Completing Timber Sale Statewide Bid Bond

- A. This form is authorized for use as bid guaranty to qualify for bidding on Washington State Department of Natural Resources timber sales.
- B. The Statewide Bid Bond may be used as bid guaranty on more than one timber sale.
- C. The full legal name and business address of the PRINCIPAL must be inserted where indicated and must be the same as will appear on the bidding record and timber sale contract. The bond must be signed by an authorized person. Additionally, the name must be typed or printed below the signature and title must be shown.
- D. The full legal name and business address of the SURETY must be inserted where indicated. The bond must be signed by an authorized person. Additionally, the name must be typed or printed below the signature and the title must be shown.
- E. If the SURETY does not have a Washington State office or resident agent, but is authorized to transact surety business in the State of Washington as SURETY, it may leave this signature block blank.
- F. This form must be received by the Department of Natural Resources, Product Sales and Leasing Division, PO BOX 47016, Olympia, Washington, 98504-7016, ten days in advance of the auction.
- G. The PRINCIPAL must submit a list of authorized bidders with the Statewide Bid Bond Form.
- H. <u>The State reserves the right to reject incomplete or incorrect bid bond forms, making such forms unacceptable as bid guaranty.</u>

State of Washington Department of Natural Resources Doug Sutherland, Commissioner Of Public Lands

Timber Sale Per Sale Bid Bond

Bond Number		
of	harainaftar called DDINGID	I and
hereinafter called SURETY, a corporation authorized to transact surety business in t severally to the State of Washington, Dep \$Dollars, lawful heirs, executors, administrators, successor jointly and severally.	he State of Washington, as SURETY, partment of Natural Resources, hereina money of the United States of American	e of and are held and firmly bound jointly and fter called the STATE, in the sum of a. The PRINCIPAL binds itself, its
This bond shall be governed by the laws of venue shall be proper only in Thurston Co		nt of a lawsuit involving this bond,
Signed, sealed, and dated thisday o	f, 20	
BID IDENTIFICATION:		
SALES NAME(S)	REQUIRED DEPOSIT	AGREEMENT NUMBER(S)
DATE OF BID:		
cash, certified check, cashier=s check, ba guaranty required by the terms of the Not force. SURETY will make payment to the STA' PRINCIPAL shall fail to make timely pay IN WITNESS WHEREOF: the PRINCIP mentioned.	TE within ten (10) days after demand lyment as described above.	be void; otherwise, it shall remain in by the STATE whenever the
SECOND OFFICER:	PRINCIPAL	: (Above Named)
Signature:	_ Signature:	
Name:	Name:	
Title:	Title:	
	Address: _	
SURETY: (Local Office of Authorized Ag	ent) City:	
Signatura		State & Zip:
Signature:		
Name:Title:		Above Named)
Address:		
City:		
State & Zip:		
r .		
)

NOTARY OR COMPANY SEAL IN THE SPACE ABOVE

Instructions For Completing Timber Sale PerSale (8) Bid Bond

- A. This form is authorized for use as bid guaranty to qualify for bidding on Washington State Department of Natural Resources timber sales.
- B. The Timber Sale Per Sale Bid Bond may be used as bid guaranty on more than one timber sale auction held the same date at the same location.
- C. The full legal name and business address of the PRINCIPAL must be the same as will appear on the bidding record and timber sale contract. The bond must be signed by an authorized person, the name typed or printed, and title shown. If PRINCIPAL is a corporation, a second officer must sign in the space to the left of the signature of the officer executing for the PRINCIPAL.
- D. The full legal name and business address of the SURETY must be inserted where indicated. The bond must be signed by an authorized person. Additionally, the name must be typed or printed below the signature and the title must be shown. If this person is not an officer of the corporation, evidence of authority must be submitted.
- E. If the SURETY does not have a Washington State office or resident agent, but is authorized to transact surety business in the State of Washington as Surety, it may leave the local office signature block blank.
- F. The date of the bid bond must not be later than the auction date.
- G. <u>The State reserves the right to reject incomplete or incorrect bid bond forms, making such forms unacceptable as guaranty.</u>

Summary Report of All Sales for the Month of January 2008

Board Sales County Clallam Clallam Clallam Clallam	Region Olympic Olympic Olympic Olympic	Agree # 77388 79350 80935 81048	Sale Name HIGHWAY ALDER TYEE RETURNS D-2000 CLEANUP PBS	Volume 1,904 3,358 1,726 2,061	Value \$861,000.00 \$525,000.00 \$348,000.00 \$317,000.00
Clark Clark	Pacific Cascade Pacific Cascade	80590 81456	HAPPY DANCE BIGGIN	4,868 10,883	\$891,000.00 \$3,383,000.00
Cowlitz	Pacific Cascade	81023	CAMP 16	4,216	\$1,368,000.00
Grays Harbor	Pacific Cascade	81480	SILVER SPRINGS	6,500	\$1,671,000.00
King	South Puget	78976	SOGGY BOTTOM	4,368	\$1,158,000.00
Lewis	Pacific Cascade	81246	GUNSMOKE THINNING	3,895	\$271,000.00
Pacific Lewis	Pacific Cascade	81296	FAT ALBERT	6,942	\$1,671,000.00
Pacific	Pacific Cascade	81245	NIGHTSHIFT	6,489	\$1,266,000.00
Skagit Whatcom	Northwest	79551	SHERWOOD THIN	2,729	\$293,000.00
Skagit	Northwest	80512	DEER PEAK PC	4,100	\$468,000.00
Skagit	Northwest	80822	FORTE	4,661	\$1,389,000.00
Skagit	Northwest	81065	BLAIR DAY	3,945	\$1,372,000.00
Snohomish	Northwest	79554	TRIPPING HARDWOOD	1,281	\$371,000.00
Snohomish	Northwest	80582	PORKCHOP	9,105	\$1,746,000.00
Whatcom	Northwest	80885	WHITE CHANTERELLE	1,280	\$438,000.00
			Total	84,311	======= \$19,807,000.00
Region Sales					
County	Region	Agree #	Sale Name	Volume	<u>Value</u>
Clallam	Olympic	81452	STRAITS VIEW BLOWDOWN 2007		\$53,000.00
Clallam	Olympic	81570	P-1600 BLOW	3,210	\$225,000.00
Pierce	South Puget	81521	PICK UP STICKS BLOWDOWN	751	\$144,000.00
Snohomish	Northwest	81025	SCOTTY	457	\$121,000.00
Snohomish	Northwest	81066	Berry View Salvage PC	194	\$38,000.00
			Total	4,855	======= \$581,000.00

TIMBER NOTICE OF SALE

WASHINGTON STATE DEPARTMENT OF **Natural Resources**

SALE NAME: HIGHWAY ALDER **AGREEMENT NO**: 30-077388

AUCTION: January 30, 2008 starting at 10:00 a.m., **COUNTY:** Clallam

Olympic Region Office, Forks, WA

SALE LOCATION: Sale located approximately 20 miles west of Port Angeles, WA

PRODUCTS SOLD

AND SALE AREA: All timber bounded by timber sale boundary tags and State Highway 112, except trees

marked with blue paint or leave tree area boundary tags in Units #1, #2 and #4; all timber bounded by timber sale boundary tags, and State Highway 112, except trees marked with blue paint or leave tree area boundary tags in Unit #3; all timber bounded by timber sale boundary tags, leave tree area boundary tags, State Highway 112 and a logged area, except trees marked with blue paint or bounded by leave tree area tags in Unit #5; all timber bounded by timber sale boundary tags and a logged area, except trees marked with blue paint or bounded by leave tree area tags in Unit #6; on part(s) of Sections 31 all in

Township 31 North, Range 9 West, W.M., containing 67 acres, more or less.

ESTIMATED SALE VOLUMES AND QUALITY:

	Avg I	Ring	Total	Total MBF by Grade									
Species	DBH C	ount	MBF		1P	2P	3P	SM	1S	2S	3S	4S	UT
Red alder	15.8		1,155						137	248	236	534	
Douglas fir	18.4	6	330							228	82	20	
Hemlock	14.4	6	232							112	94	26	
Red cedar	22.6		125								114	11	
Spruce	20.8		55							37	15	3	
Maple	24.3		4								3	1	
Grand fir	12		3								3		
Sale Total			1,904										

MINIMUM BID: \$861,000.00 **BID METHOD:** Sealed Bids

PERFORMANCE

SECURITY: \$100,000,00 SALE TYPE: Lump Sum

EXPIRATION DATE: October 31, 2009 **ALLOCATION: Export Restricted**

BID DEPOSIT: \$86,100.00 or Bid Bond. Said deposit shall constitute an opening bid at the appraised

price.

HARVEST METHOD: Cable or shovel methods for Units 1 - 5. Cable, shovel or tracked skidder methods for

Unit #6. No equipment allowed to cross typed streams or live waters except at designated crossings. Falling and Yarding will not be permitted from November 1 to

April 30 unless authorized in writing by the Contract Administrator.

ROADS: 12.31 stations of required construction. 19.71 stations of optional construction. 147.94

stations of required pre-haul maintenance. Purchaser maintenance on the PA-S-2500, PA-S-2550 and PA-S-2551 Roads, all newly constructed roads associated with this sale, and all roads used for rock reclamation. Designated maintenance on the PA-I-2600 Road. The operation of heavy equipment in the Place Road pit will be restricted from April 1 through August 31. Restrictions are one hour before to two hours after official sunrise and one hour before to one hour after official sunset. No operation of road construction equipment will be allowed on weekends or State recognized holidays unless authority to do so is granted in writing by the Contract Administrator. Road construction will not be permitted from November 1 to April 30 unless authorized in writing by the Contract Administrator. The hauling of forest products will not be permitted from November 1 to April 30 unless authorized in writing by the Contract Administrator.

ACREAGE DETERMINATION

CRUISE METHOD: Units were 100% ground traversed. Error of closures were Unit 1 - 1:669, Unit 2 - 1:95,

Unit 3 - 1:153, Unit 4 - 1:2646, Unit 5 - 1:248, and Unit 6 - 1:154. Units were cruised using a variable plot sample with a BAF of 54.44F on a 220 x 220 foot grid for Units 1

and 2; a BAF of 62.50F on a 220 x 220 foot grid for Units 3, 4, 5 and 6.

FEES: At least two weeks prior to beginning road operations, Purchaser must provide the Dept.

of Natural Resources a \$300.00 cashier's check made payable to the Dept. of

Transportation, for payment of road approach permits. \$25,228.00 is due on day of sale.

\$9.00 per MBF is due upon removal. These are in addition to the bid price.

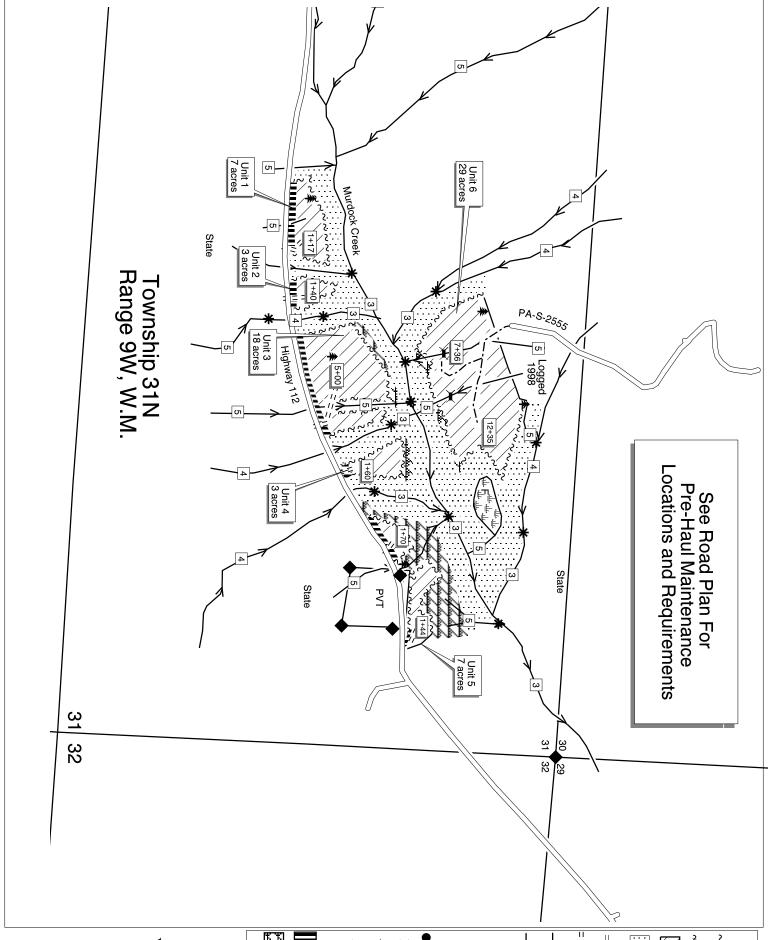
This sale is on lands certified under the Sustainable Forestry Initiative® program. www.aboutsfi.org




TIMBER NOTICE OF SALE

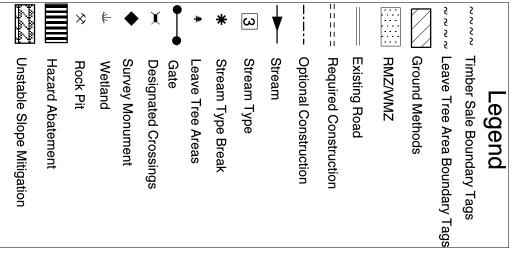
SPECIAL REMARKS: Hazard Abatement requirements are located along portions of Units 1, 2, 3, 4 and 5. Place Pit is behind a locked gate. Contact the Olympic Region's Dispatch Center at 360-374-6131 to obtain a AA-1 key.

SALE NAME: HIGHWAY ALDER
AGREEMENT NO: 30-077388 COUNTY(S): Clallam
TRUST(S): Forest Board Transfer





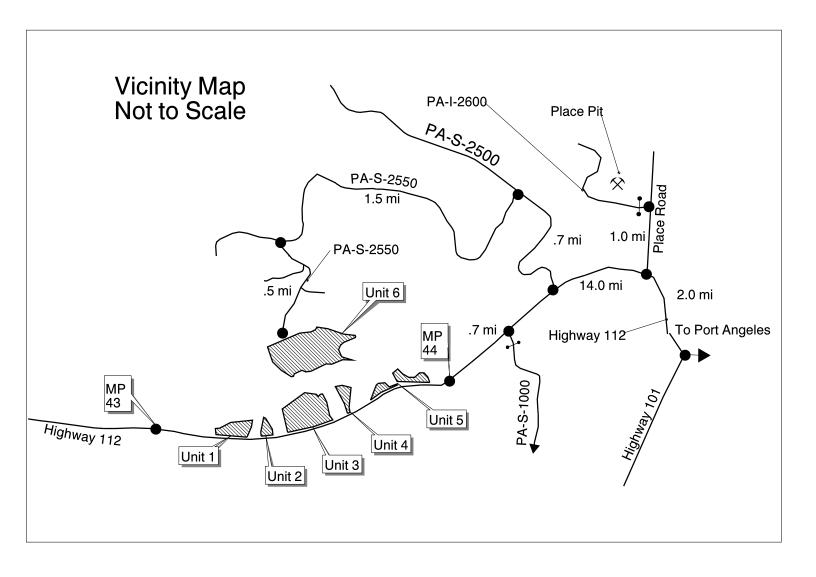
Drawn By: M. Helms
Date: August 18, 2005
Scale: 1'' = 1000'
500 0 500 Feet



HIGHWAY ALDER **SALE NAME:**

Olympic 30-077388 AGREEMENT NO: **COUNTY(S):** Clallam TRUST(S): Forest Board Transfer

REGION:



Drawn By: M. Helms August 19, 2005 Date:

TIMBER NOTICE OF SALE

_

Natural Resources

SALE NAME: TYEE RETURNS AGREEMENT NO: 30-079350

AUCTION: January 30, 2008 starting at 10:00 a.m., COUNTY: Clallam

Olympic Region Office, Forks, WA

SALE LOCATION: Sale located approximately 7 miles northeast of Forks, WA

PRODUCTS SOLD

AND SALE AREA: All timber, except leave trees marked with blue paint, bounded by timber sale boundary

tags, the T-1100 road, and the T-1000 road in Units #1 and #2; all timber, except leave trees marked with blue paint, bounded by timber sale boundary tags, the T-1000 road, and the T-1030 road in Unit #3; all timber, except leave trees marked with blue paint or bounded out by leave tree area tags, bounded by timber sale boundary tags, the T-1100 road and the T-1030 road in Unit #4; all timber, except leave trees marked with blue paint, bounded by timber sale boundary tags, the T-1100 road, and a property line in Unit #5; all timber, except leave trees marked with blue paint, bounded by timber sale boundary tags, the T-1170 road and the T-1170-37 road in Unit #6; all timber, except leave trees marked with blue paint or bounded out by leave tree area tags, bounded by timber sale boundary tags, the T-1200 road, the T-1200-850 road, the T-1000 road, a property line, and an unnamed spur in Unit #7 on part(s) of Sections 4, 5, 6 and 9 all in

Township 29 North, Range 13 West, W.M., containing 71 acres, more or less.

ESTIMATED SALE VOLUMES AND QUALITY:

	Avg F	Ring	Total Tot	al			N	IBF by	Grad	e			
Species	DBH Co	ount	MBF \$/ME	F	1P	2P	3P	SM	1 S	2S	3S	4S	UT
Hemlock	19.2	6	2,696 \$171.0	00				193		1,254	1,062	187	
Spruce	24.9	6	414 \$200.0	00				16		289	101	8	
Douglas fir	18.7	6	142 \$288.0	00						61	74	7	
Red alder	12.4		97 \$783.0	00						7	13	77	
Silver fir	21.5		9 \$171.0	00						6	2	1	
Sale Total			3,358										

MINIMUM BID: \$171.00/MBF (est. value \$525,000.00) BID METHOD: Sealed Bids

PERFORMANCE

SECURITY: \$100,000.00 SALE TYPE: MBF Scale

EXPIRATION DATE: October 31, 2010 **ALLOCATION:** Export Restricted

BIDDABLE SPECIES: Hemlock

BID DEPOSIT: \$52,500.00 or Bid Bond. Said deposit shall constitute an opening bid at the appraised

price.

HARVEST METHOD: Shovel and Cable methods. Lateral yarding capabilities and intermediate supports will be

needed in cable portions of the sale area. Ground based harvesting will be restricted to shovel only on slopes less than 30%. Due to deep soils in the area of this proposal, no dozers or other skidding equipment will be allowed. Shovel Yarding will not be permitted from October 15 to April 30 unless authorized in writing by the Contract Administrator and in addition, no harvest activities will be allowed in Units 3 and 4

between September 15 and June 15.

ROADS: 1.00 stations of required construction. 12.62 stations of optional construction. 3.83 miles

of required pre-haul maintenance and .51 miles of optional pre-haul maintenance. Purchaser maintenance on the T-1030, T-1100, T-1170, and T-1200 roads. Designated maintenance on other roads used. This sale requires the installation of a 108" x 78' fish passage pipe - see road plan for details. Rock haul, pre-haul maintenance and Road construction will not be permitted from October 15 to April 30 unless authorized in writing by the Contract Administrator. The hauling of forest products will not be permitted from September 15 to June 15 unless authorized in writing by the Contract

Administrator in Units 3 and 4.

ACREAGE DETERMINATION

CRUISE METHOD: Sale area was 100% GPS traversed. Sale area was cruised using a variable plot sample

with a BAF of 54.44F on a 220 x 220 foot grid for Units #1 - 6, and a BAF of 46.94F on

a 220 x 220 foot grid for Unit #7.

FEES: \$44,500.00 is due on day of sale. \$9.00 per MBF is due upon removal. These are in

addition to the bid price.

This sale is on lands certified under the Sustainable Forestry Initiative® program. www.aboutsfi.org



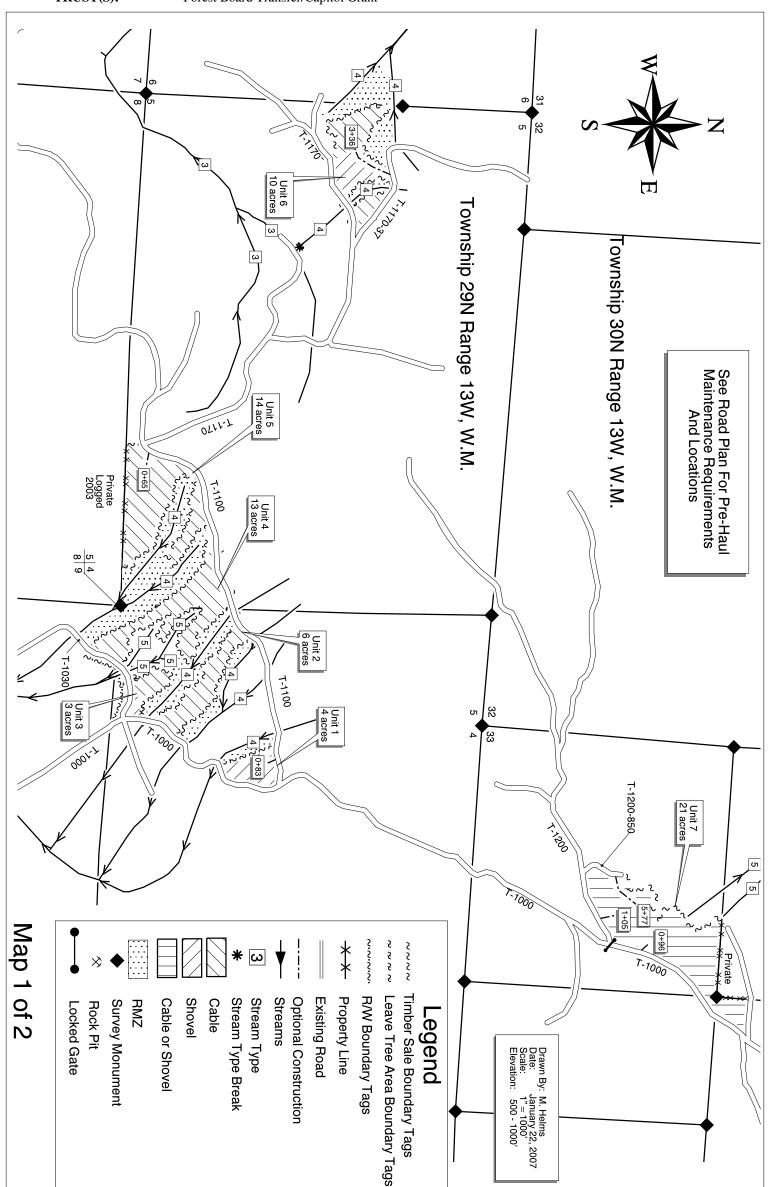
TIMBER NOTICE OF SALE

SPECIAL REMARKS: There are locked gates located on the T-1000/T-1200 Junction, and Mary Clark and Loop Tavern Pits. Contact the Olympic Region's Dispatch Center, at 360-374-6131, to obtain a AA-1 key.

TIMBER SALE MAP

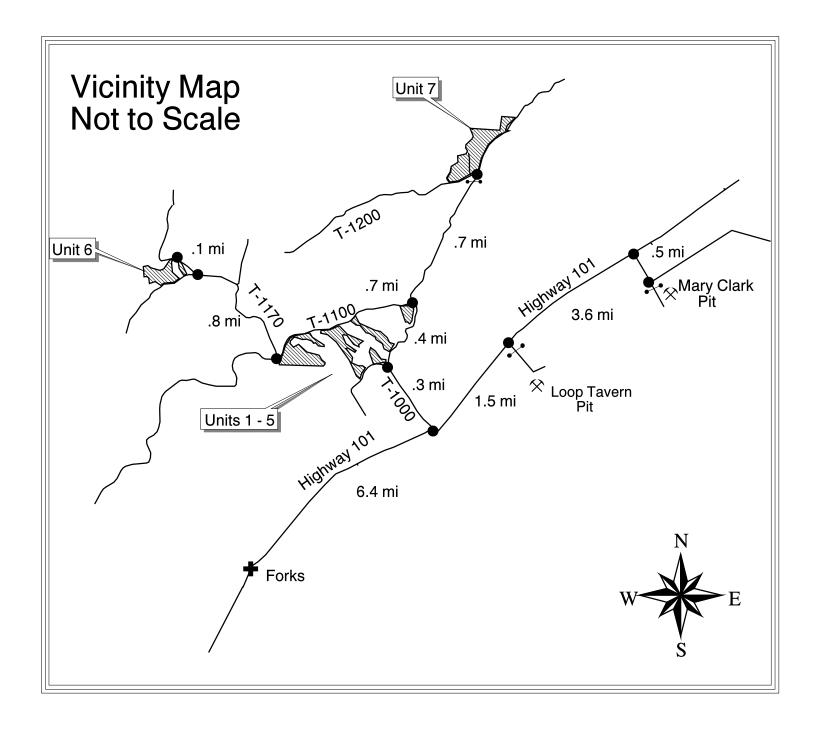
SALE NAME: TYEE RETURNS
AGREEMENT NO: 30-079350
TRUST(S): Forest Board Transfer/Capitol Grant

REGION: Olympic
COUNTY(S): Clallam



SALE NAME: TYEE RETURNS REGION: Olympic AGREEMENT NO: 30-079350 COUNTY(S): Clallam

AGREEMENT NO: 30-079350 COUNTY(S): Clalla TRUST(S): Forest Board Transfer/Capitol Grant



Drawn By: M. Helms Date: January 22, 2007

TIMBER NOTICE OF SALE

Washington state department of Natural Resources

SALE NAME: D-2000 CLEANUP AGREEMENT NO: 30-080935

AUCTION: January 30, 2008 starting at 10:00 a.m., COUNTY: Clallam

Olympic Region Office, Forks, WA

SALE LOCATION: Sale located approximately 10 miles north of Forks, WA

PRODUCTS SOLD

AND SALE AREA: All timber bounded by timber sale boundary tags and the D-2000_29 Road, except trees

marked with blue paint in Unit #1; all timber bounded by timber sale boundary tags, the D-2000 Road, the D-2700 Road and the D-2800 Road, except trees marked with blue paint in Unit #2 on part(s) of Sections 10 and 11 all in Township 29 North, Range 14

West, W.M., containing 102 acres, more or less.

ESTIMATED SALE VOLUMES AND QUALITY:

	Avg l	Ring	Total										
Species	DBH C	ount	MBF		1P	2P	3P	SM	1 S	2S	3S	4S	UT
Hemlock	11.4	4	691							8	509	173	
Douglas fir	17	4	615							200	349	66	
Spruce	15.8	4	378							149	194	35	
Red alder	8.6		42									42	
Sale Total			1,726										

MINIMUM BID: \$348,000.00 BID METHOD: Sealed Bids

PERFORMANCE

SECURITY: \$69,600.00 SALE TYPE: Lump Sum

EXPIRATION DATE: April 30, 2010 **ALLOCATION:** Export Restricted

BID DEPOSIT: \$34,800.00 or Bid Bond. Said deposit shall constitute an opening bid at the appraised

price.

HARVEST METHOD: Cable and/or ground based methods

ROADS: 1.55 stations of optional construction. 18.70 stations of optional pre-haul maintenance.

Purchaser maintenance on the D-2700, D-2800 and D-2000_29 Roads. Designated maintenance on all other roads used. Rock haul and Road construction will not be permitted from November 15 to April 15 unless authorized in writing by the Contract

Administrator.

ACREAGE DETERMINATION

CRUISE METHOD: Sale area was 100% GPS'd. Sale area was cruised using a variable plot sample with a

BAF of 40.00F on a 330 x 210 foot grid.

FEES: \$22,870.00 is due on day of sale. \$9.00 per MBF is due upon removal. These are in

addition to the bid price.

SPECIAL REMARKS: There is a gate on the Loop Tavern Pit. Contact the Olympic Region Dispatch Center at

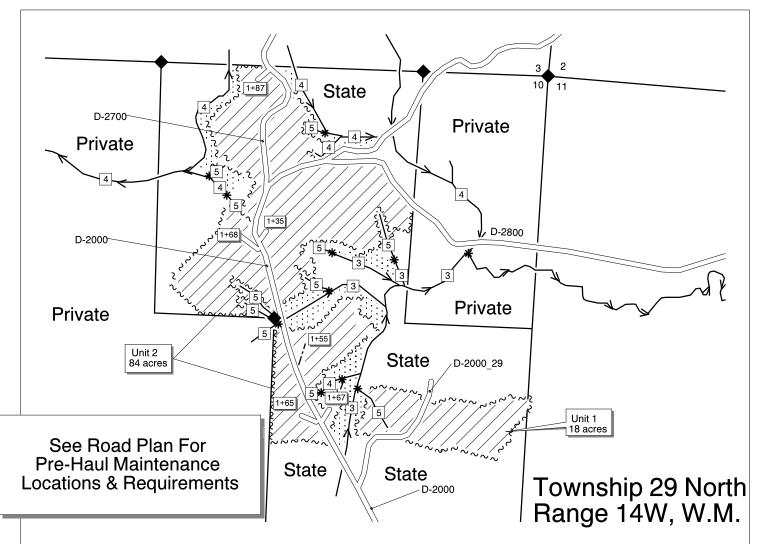
360-374-6131, to obtain a AA-1 key.

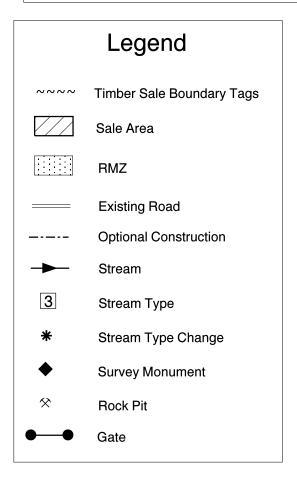
TIMBER SALE MAP

SALE NAME: D-2000 CLEANUP AGREEMENT NO: 30-080935

TRUST(S): Forest Board Transfer

REGION: Olympic COUNTY(S): Clallam

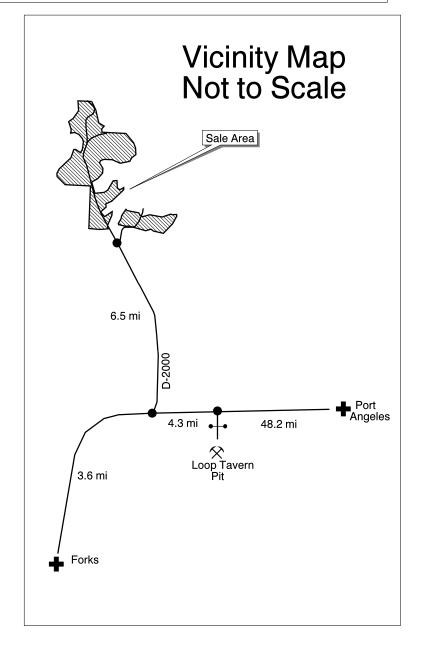




Drawn By: M. Helms
Date: May 10, 2007
Scale: 1'' = 1000'

500 0 500 Feet

Elevation: 0 - 500'



SALE NAME: PBS AGREEMENT NO: 30-081048

AUCTION: January 30, 2008 starting at 10:00 a.m., COUNTY: Clallam

Olympic Region Office, Forks, WA

SALE LOCATION: Sale located approximately 9 miles northwest of Forks, WA

PRODUCTS SOLD

AND SALE AREA: All timber bounded by timber sale boundary tags, the T-1100, T-1180, and the T-1182

Roads, except trees marked with blue paint in Unit #1; all timber bounded by timber sale boundary tags and the T-1000 Road, except trees marked with blue paint in Unit #2 on part(s) of Sections 7 and 8 all in Township 29 North, Range 13 West, Sections 27, 28 and 34 all in Township 30 North, Range 13 West, W.M., containing 98 acres, more or

less

ESTIMATED SALE VOLUMES AND QUALITY:

	Avg]	Ring	Total			N	ИВF by	Grade	2			
Species	DBH C	ount	MBF	1P	2P	3P	SM	1 S	2S	3S	4S	UT
Hemlock	13.1	5	978						211	545	222	
Douglas fir	16.7	4	682						106	492	83	
Spruce	13.7	4	324						112	151	61	
Red alder	10.4		68							6	62	
Silver fir	11.8		9							7	2	
Sale Total			2,061									

MINIMUM BID: \$317,000.00 BID METHOD: Sealed Bids

PERFORMANCE

SECURITY: \$63,400.00 SALE TYPE: Lump Sum

EXPIRATION DATE: October 31, 2009 **ALLOCATION:** Export Restricted

BID DEPOSIT: \$31,700.00 or Bid Bond. Said deposit shall constitute an opening bid at the appraised

price.

HARVEST METHOD: Shovel and cable. Ground base harvesting restricted to shovel only due to deep soils. No

dozers or other skidding equipment allowed and no shovel operations on slopes over 30%. Shovel Yarding will not be permitted from November 1 to April 30 unless

authorized in writing by the Contract Administrator.

ROADS: 1.25 stations of required reconstruction. 9.11 stations of optional construction. 294.62

stations of required pre-haul maintenance. 7.76 stations of optional pre-haul maintenance. Purchaser maintenance on the T-1100 Road from MP 1.25 through the sale area, the T-1180 Road, the T-1000 Road through the sale area, and all new construction. The hauling of forest products will not be permitted from November 1 to April 30 unless

authorized in writing by the Contract Administrator.

ACREAGE DETERMINATION

CRUISE METHOD: Sale area was 100% GPS'd. Sale area was cruised using a variable plot sample with a

BAF of 46.94F on a 330 x 200 foot grid for Unit #1 and a BAF of 40.00F/46.94F on a

330 x 200 foot grid for Unit #2.

FEES: \$27,308.00 is due on day of sale. \$9.00 per MBF is due upon removal. These are in

addition to the bid price.

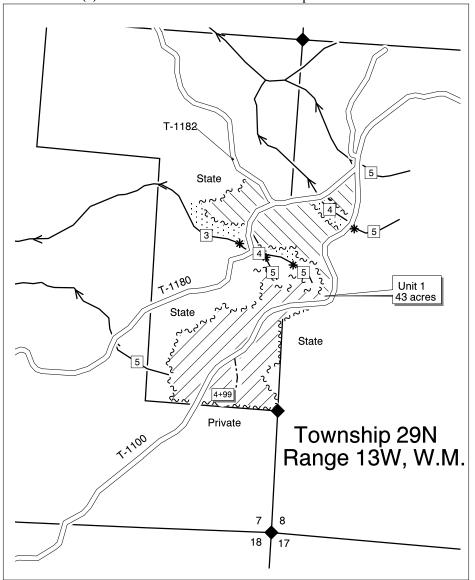
SPECIAL REMARKS: There are locked gates on the T-1000 Road and to the Mary Clark and Loop Tavern Pits -

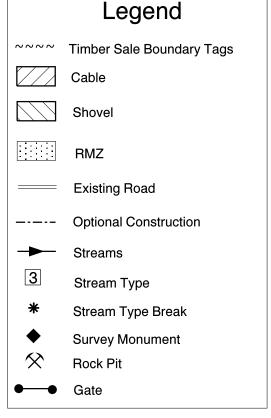
contact the Olympic Region Dispatch Center at 360-374-6131 to obtain a AA-1 key.

TIMBER SALE MAP

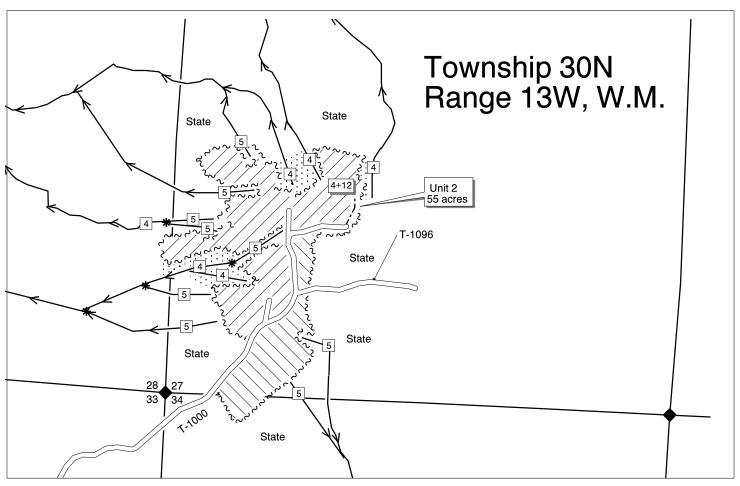
SALE NAME: PBS REGION: Olympic AGREEMENT NO: 30-081048 COUNTY(S): Clallam

TRUST(S): Forest Board Transfer/Capitol





See Road Plan For Pre-Haul Maintenance Locations and Requirements



Drawn By: M. Helms
Date: August 22, 2007
Scale: 1'' = 1000'

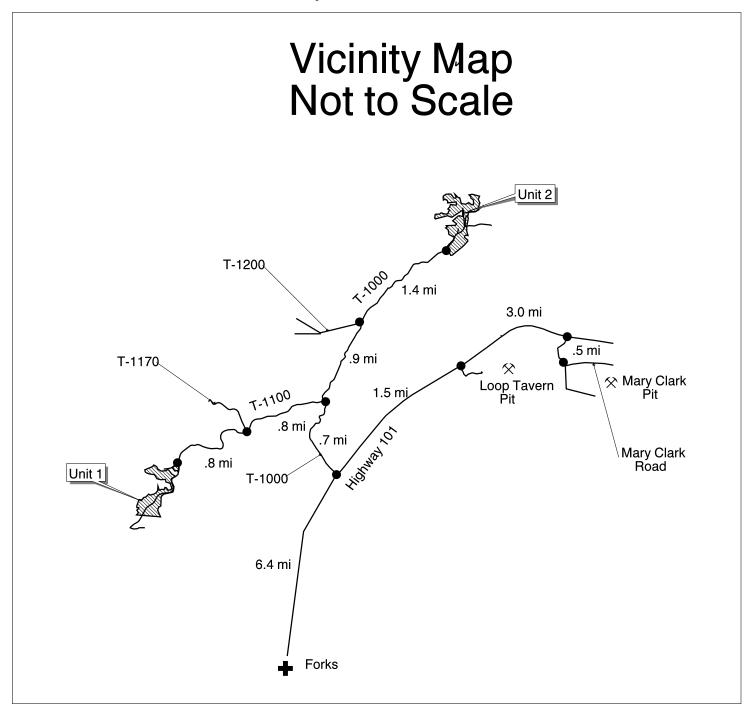
500 0 500 Feet

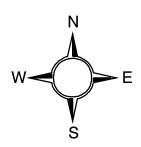
Elevation: 500 - 1000'



SALE NAME: PBS REGION: Olympic AGREEMENT NO: 30-081048 COUNTY(S): Clallam

TRUST(S): Forest Board Transfer/Capitol





Drawn By: M. Helms Date: August 22, 2007

TIMBER NOTICE OF SALE

WASHINGTON STATE DEPARTMENT OF Natural Resources

SALE NAME: HAPPY DANCE AGREEMENT NO: 30-080590

AUCTION: January 31, 2008 starting at 10:00 a.m., COUNTY: Clark

Pacific Cascade Region Office, Castle Rock, WA

SALE LOCATION: Sale located approximately 12 miles Northeast of Washougal, WA

PRODUCTS SOLD

AND SALE AREA: All timber, except trees marked with blue paint, trees bounded out by leave tree area tags,

down timber greater than 36 inches diameter, snags and western redcedar, bounded by the following: timber sale boundary tags, reprod, orange painted trees, and the L-1552 and L-1560 roads in Unit #1; timber sale boundary tags, reprod, the L-1500 and L-1550 roads in Unit #2 on part(s) of Sections 1, 2, 11 and 12 all in Township 2 North, Range 4 East, Sections 27, 28, 29, 34, 35 and 36 all in Township 3 North, Range 4 East, W.M.,

containing 166 acres, more or less.

ESTIMATED SALE VOLUMES AND QUALITY:

	Avg I	Ring	Total	Total	MBF by Grade								
Species	DBH C	ount	MBF	\$/MBF	1P	2P	3P	SM	1S	2S	3S	4S	UT
Douglas fir	17.7	9	3,492	\$217.50				33		2,248	1,031	180	
Hemlock	17.3	9	1,220	\$95.00						645	460	115	
Noble fir	18.5		128	\$95.00						86	29	13	
Silver fir	51		24	\$95.00						11	11	2	
Red alder	11		4	\$406.00								4	
Sale Total			4,868										

MINIMUM BID: \$217.50/MBF (est. value \$891,000.00) BID METHOD: Sealed Bids

PERFORMANCE

SECURITY: \$100,000.00 SALE TYPE: MBF Scale

EXPIRATION DATE: December 31, 2009 **ALLOCATION:** Export Restricted

BIDDABLE SPECIES: Douglas fir

BID DEPOSIT: \$89,100.00 or Bid Bond. Said deposit shall constitute an opening bid at the appraised

price.

HARVEST METHOD: Cable and ground-based harvesting equipment with ground-based harvesting equipment

(shovel, tracked skidder) being restricted to slopes of 35% or less during dry soil conditions. See Clause H-140 and Schedule L for further harvesting specifications. Yarding will not be permitted from October 1 to May 31 unless authorized in writing by

the Contract Administrator, this applies to tracked skidding only.

ROADS: 23.99 stations of required construction. 25.65 stations of required reconstruction. 15.42

stations of optional construction. 508.50 stations of required Pre-haul Maintenance. 27.74 stations of abandonment. 11.67 stations of deactivation. Rock is available at no charge from the State's Jackson Pass Rock Pit located in Sections 11 and 12, Township 02 North, Range 04 East, W.M. Rock for roads under this contract may also be obtained from the existing State Jackson Pass Stockpile located in Sections 11 and 12, Township 02 North, Range 04 East, W.M. Purchaser shall remove no more than 4,018 cubic yards of 2½ INCH MINUS CRUSHED rock from this existing stockpile. Purchaser shall manufacture 10,852 cubic yards of 1¼ INCH MINUS CRUSHED rock from the Jackson Pass Rock Pit. The Purchaser shall stockpile 3,100 cubic yards of 1¼ INCH MINUS CRUSHED at the Jackson Pass Rock Pit, as specified by District Engineer. Purchaser shall furnish and install a 20 foot wide permanent steel gate mounted on steel gateposts at Station 0+20 on the Jackson Pass Access Road. Road construction will not be permitted from October 15 to April 15 unless authorized in writing by the Contract Administrator.

ACREAGE DETERMINATION

CRUISE METHOD: The sale acres were determined by GPS. The sale area was cruised using a variable plot

cruise method. Harvesting activities are estimated to be approximately 35% ground-

based and 65% cable harvesting.

FEES: \$50,000.00 is due on day of sale. \$11.98 per MBF is due upon removal. These are in

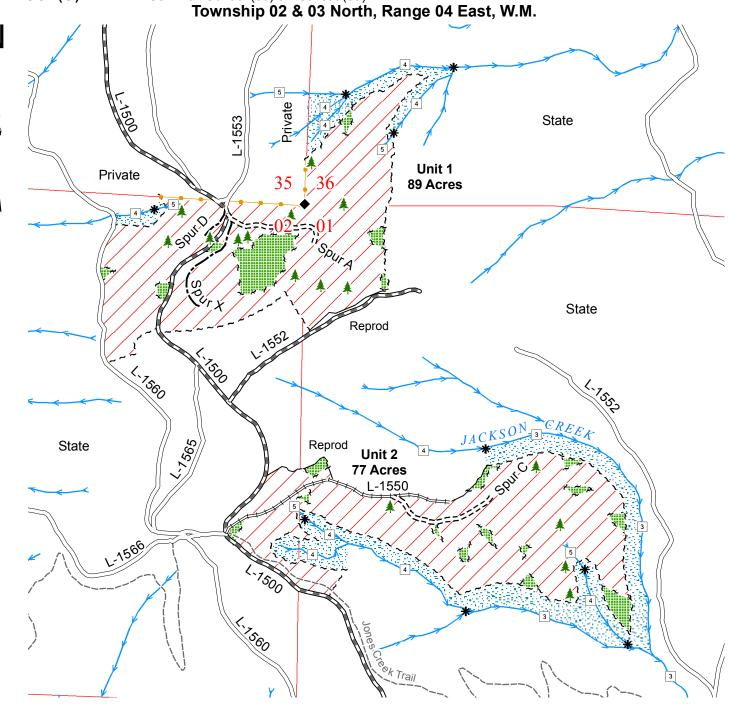
addition to the bid price.

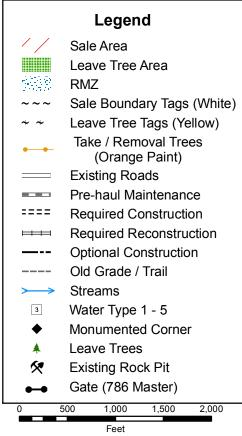
SPECIAL REMARKS: Recreation trails shall be posted, closed, and re-routed during harvest operations. The

Jones Creek Trail shall be temporarily re-routed to the L-1500 just south of the proposed

area for the duration of harvest activities.

SALE NAME: HAPPY DANCE REGION: Pacific Cascade AGREEMENT NO: 30-080590 COUNTY(S): Clark TRUST(S): Common School (03) & Escheat (09)



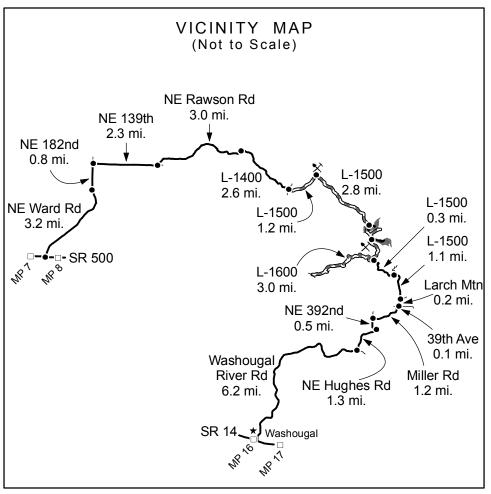


Drawn By: Shawn B. & Jared L.

Date: March 5, 2007

Scale: 1" = 1000'

Elevation: 1,320ft. - 2,680ft.



TIMBER NOTICE OF SALE

WASHINGTON STATE DEPARTMENT OF Natural Resources

SALE NAME: BIGGIN AGREEMENT NO: 30-081456

AUCTION: January 31, 2008 starting at 10:00 a.m., COUNTY: Clark

Pacific Cascade Region Office, Castle Rock, WA

SALE LOCATION: Sale located approximately 8 miles east of Battle Ground

PRODUCTS SOLD

AND SALE AREA: All timber, except trees tagged out with leave tree area boundary tags, leave trees marked

with blue paint, snags and pre-existing downed wood debris greater than 36 inches in diameter, bounded by the following: timber sale boundary tags and special management tags in Unit #1; timber sale boundary tags and the L-1441 and L-1443 roads in Unit #2; timber sale boundary tags, special management tags and the L-1413 road in Unit #3; all timber marked with orange paint located between the special management tags and the timber sale boundary tags for the riparian management areas within Unit #1 and #3; all timber bounded by right-of-way boundary tags on part(s) of Sections 6, 7, 8 and 17 all in Township 3 North, Range 4 East, Sections 1 and 12 all in Township 3 North, Range 3 East, Sections 31 all in Township 4 North, Range 4 East, Sections 36 all in Township 4

North, Range 3 East, W.M., containing 282 acres, more or less.

ESTIMATED SALE VOLUMES AND QUALITY:

	Avg I	Ring	Total	Total MBF by Grade									
Species	DBH C	ount	MBF		1P	2P	3P	SM	1S	2S	3S	4S	UT
Douglas fir	21.9	9	10,662					351	7	,907	2,066	338	
Red alder	10.6		147								8	139	
Hemlock	17.1	8	74							30	37	7	
Sale Total			10,883										

MINIMUM BID: \$3,383,000.00 BID METHOD: Sealed Bids

PERFORMANCE

SECURITY: \$100,000.00 SALE TYPE: Lump Sum

EXPIRATION DATE: October 31, 2010 **ALLOCATION:** Export Restricted

BID DEPOSIT: \$338,300.00 or Bid Bond. Said deposit shall constitute an opening bid at the appraised

price.

HARVEST METHOD: Cable and ground-based harvesting equipment with ground-based harvesting equipment

being restricted to slopes of 35% or less during dry soil conditions. See Clause H-140 and Schedule L for further Harvesting Specifications. A detailed felling and yarding plan shall be required prior to any harvest activities and approved in writing by the Contract Administrator. Yarding will not be permitted from October 1 to May 31 unless

authorized in writing by the Contract Administrator, this applies to tracked skidding only.

ROADS: 116.27 stations of required construction. 6.07 stations of required reconstruction. 41.37

stations of optional construction. 328.94 stations of required pre-haul maintenance. 69.79 stations of road abandonment, if road is built. Rock for construction,

reconstruction, and/or pre-haul maintenance under this contract may be obtained at no cost to the Purchaser from the Spotted Deer rock pit located in Section 12, Township 3 North, Range 3 East. 2½ INCH MINUS CRUSHED rock specified in the ROCK LIST under this contract may be obtained from an existing stockpile in the Spotted Deer rock pit. Construction of the L-1445 road (58+53 to 63+48) is required to access harvest Unit 1. Purchaser will be required to construct this portion of the L-1445 road, harvest all the timber that is accessed by the road, and abandon the road all in the same calendar year between July 1 and September 30. Any damage to any road resulting from any harvest operations will be repaired at the Purchasers expense unless authorized by the Contract Administrator. Road construction will not be permitted from October 15 to April 15

unless authorized in writing by the Contract Administrator.

ACREAGE DETERMINATION

CRUISE METHOD: The sale acres were determined by GPS. The sale area was cruised using a variable plot

cruise method. Harvesting activities are estimated to be approximately 85% ground-

based and 15% cable harvesting.

FEES: \$50,000.00 is due on day of sale. \$17.66 per MBF is due upon removal. These are in

addition to the bid price.

SPECIAL REMARKS: Intermediate supports may be required to prevent soil rutting in Units #2 and #3 off the

L-1446 and L-1415 roads. Trees to be topped or fallen within the RMZ thinning are

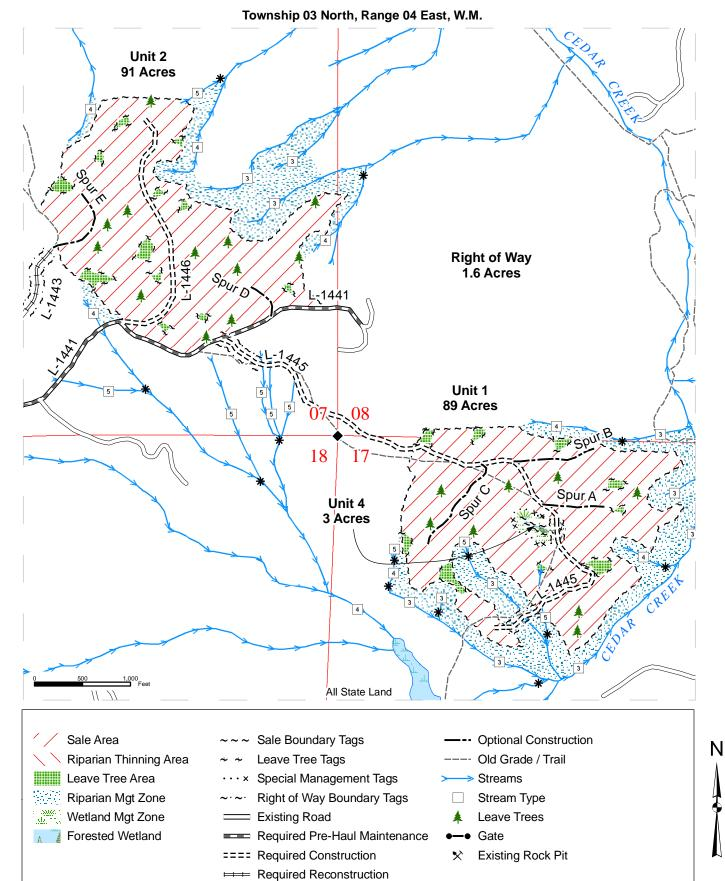
This sale is on lands certified under the Sustainable Forestry Initiative® program. www.aboutsfi.org

TIMBER NOTICE OF SALE



marked with a blue T or F respectively. See driving map for gate locations. Gate keys may be obtained from the Pacific Cascade Region office.

SALE NAME: BIGGIN
AGREEMENT#: 30-081456
TRUST(S): State Fores BIGGIN REGION: Pacific Cascade 30-081456 COUNTY(S): Clark State Forest Board Transfer (01), Common School (03), & Capitol Grant (07)ELEVATION RGE: 1,120ft. - 2,040ft.



Prepared By: Shawn B. Date: October 15, 2007 Page: 1 of 2

Wetland Mgt Zone

Forested Wetland

SALE NAME: BIGGIN REGION: Pacific Cascade COUNTY(S): Clark TRUST(S): State Forest Board Transfer (01), Common School (03), & Capitol Grant (07) ELEVATION RGE: 1,120ft. - 2,040ft.

Township 03 & 04 North, Range 03 & 04 East, W.M. State Unit 3 State 91 Acres 36 T04N 31 T04N T03N 01 06 Private State State ~ Sale Boundary Tags - Optional Construction Sale Area Old Grade / Trail Riparian Thinning Area Leave Tree Tags Leave Tree Area Special Management Tags Streams Riparian Mgt Zone Right of Way Boundary Tags Stream Type

Prepared By: Shawn B. Date: October 15, 2007 Page: 2 of 2

Required Pre-Haul Maintenance

Leave Trees

Existing Rock Pit

Gate

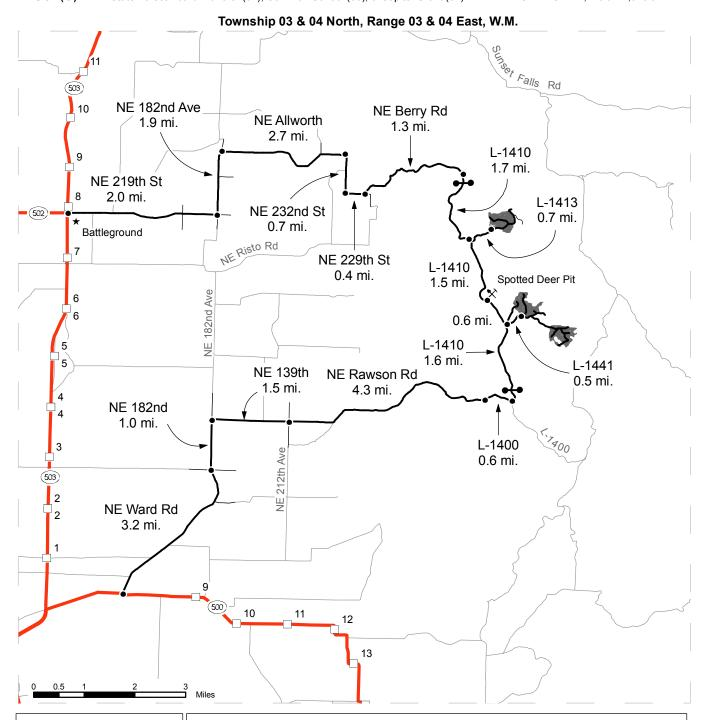
= Existing Road

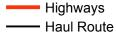
==== Required Construction

Required Reconstruction

BIGGIN Pacific Cascade SALE NAME: **REGION:** AGREEMENT#: 30-081456
TRUST(S): State Fores

State Forest Board Transfer (01), Common School (03), & Capitol Grant (07) ELEVATION RGE: 1,120ft. - 2,040ft.





- Milepost
- Off Ramp
- **Distance Indicator**
- Gate (786 Master)
- R Rock Pit

DRIVING DIRECTIONS:

From State Route 500 (milepost 7.5), turn Northeast onto NE Ward Road and follow for 3.2 miles Road becomes NE 182nd; continue for 1.0 miles

Turn right (east) onto NE 139th St for 1.5 miles

Road becomes NE Rawson Rd; continue for 4.3 miles Road becomes the L-1400; continue for 0.6 miles

Turn left (north) onto the L-1410 (gate) and follow for 1.6 miles

Units 1 & 2: Turn right (east) onto the L-1441 and follow for 0.5 miles to Unit 2 No current vehicle access to Unit 1 (follow flagged road to be built)

Unit 3: Continue on the L-1410 for 2.1 miles

Turn right (east) onto the L-1413 and follow for 0.7 miles

Date: October 15, 2007

Prepared By: Shawn B.

Ν

TIMBER NOTICE OF SALE

SALE NAME: CAMP 16

AGREEMENT NO: 30-081023

WASHINGTON STATE DEPARTMENT OF **Natural Resources**

AUCTION: January 31, 2008 starting at 10:00 a.m., COUNTY: Cowlitz Pacific Cascade Region Office, Castle Rock, WA

SALE LOCATION: Sale located approximately 20 miles east of Woodland, WA

PRODUCTS SOLD

AND SALE AREA: All timber, except leave trees marked with blue paint or tagged out with yellow leave tree

area boundary tags, snags and down timber existing on the day of sale greater than 36 inches in diameter, bounded by the following: timber sale boundary tags, reprod and private property boundary in Unit #1; timber sale boundary tags, reprod, private property boundary and the N-6600 road in Unit #2; timber sale boundary tags, reprod, private property boundary and the N-6600A and N-6600A1 roads in Unit #3 on part(s) of Sections 15, 16 and 22 all in Township 6 North, Range 3 East, W.M., containing 118

acres, more or less.

ESTIMATED SALE VOLUMES AND QUALITY:

	Total	Total MBF by Grade											
Species	DBH Count		MBF		1P	2P	3P	SM	1 S	2S	3S	4S	UT
Douglas fir	20.8	8	3,944					75	2	2,615	1,115	139	
Red alder	13.8		117							21	16	80	
Hemlock	15.6	9	94							53	32	9	
Cottonwood	36.3		58							55		3	
Maple	10		3									3	
Sale Total			4,216										

MINIMUM BID: \$1,368,000.00 BID METHOD: Sealed Bids

PERFORMANCE

SECURITY: \$100,000.00 SALE TYPE: Lump Sum

EXPIRATION DATE: October 31, 2009 **ALLOCATION:** Export Restricted

BID DEPOSIT: \$136,800.00 or Bid Bond. Said deposit shall constitute an opening bid at the appraised

price.

HARVEST METHOD: Cable and ground-based harvesting equipment with ground-based harvesting equipment

being resticted to slopes of 35% and less during dry soil conditions. See Clause H-140 and Schedule L for further harvest specifications. No yarding through leave tree areas unless approved by contract administrator. A detailed felling and yarding plan shall be required prior to any harvest activities and approved in writing by the Contract Administrator. Yarding will not be permitted from October 1 to April 30 unless authorized in writing by

the Contract Administrator, this applies to tracked skidding only.

ROADS: 34.74 stations of optional construction. 34.74 stations of road abandonment. Rock is

available at no charge from the State's N-6600A1 road pit located in Section 16, Township 6 North, Range 3 East, W.M. Any damage to any road resulting from any harvest operations will be repaired at the Purchasers expense unless authorized by the Contract Administrator. Road construction will not be permitted from October 15 to

April 15 unless authorized in writing by the Contract Administrator.

ACREAGE DETERMINATION

CRUISE METHOD: The sale acres were determined by GPS. The sale area was cruised using a variable plot

cruise method. Harvesting activities are estimated to be approximately 75% ground-

based and 25% cable harvesting.

FEES: \$50,000.00 is due on day of sale. \$10.39 per MBF is due upon removal. These are in

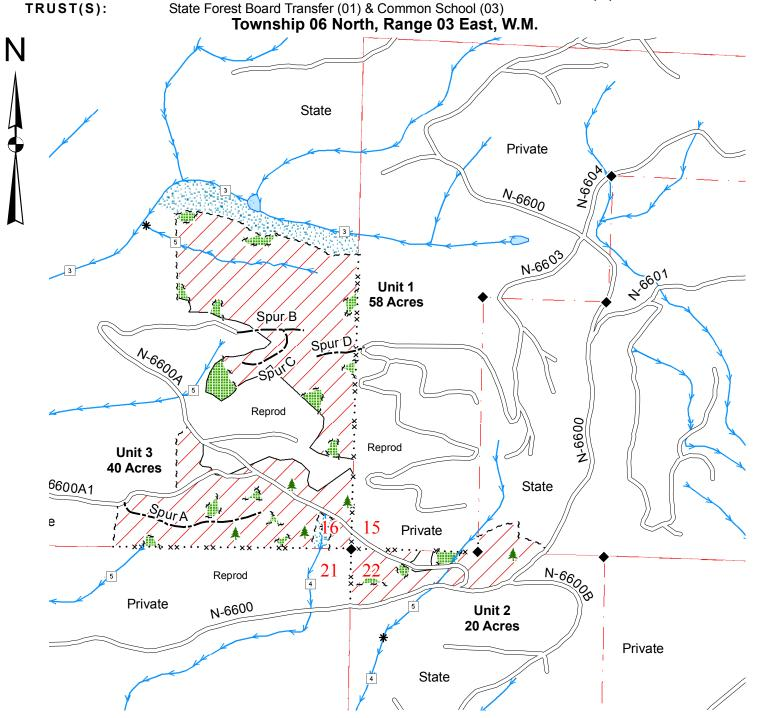
addition to the bid price.

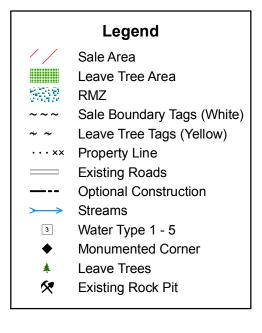
SPECIAL REMARKS: None.

SALE NAME: CAMP 16

AGREEMENT NO: 30-081023

COUNTY(S): Cowlitz

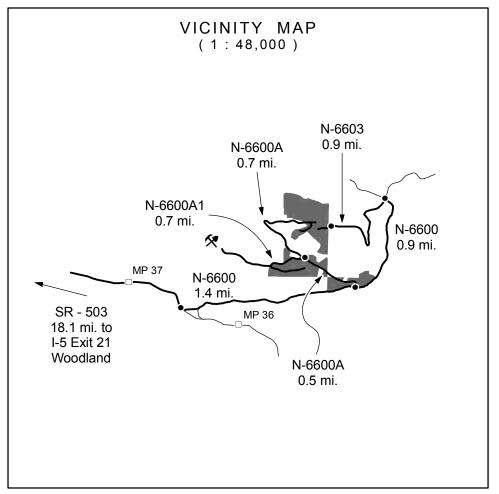






Drawn By: Shawn B. & Corey W.

Date: May 7, 2007 Scale: 1" = 1000' Elevation: 1,400ft. - 2,040ft.



TIMBER NOTICE OF SALE

WASHINGTON STATE DEPARTMENT OF **Natural Resources**

SALE NAME: SILVER SPRINGS AGREEMENT NO: 30-081480

AUCTION: January 31, 2008 starting at 10:00 a.m., **COUNTY:** Grays Harbor

Pacific Cascade Region Office, Castle Rock, WA

SALE LOCATION: Sale located approximately 4 miles southwest of Porter, WA

PRODUCTS SOLD

AND SALE AREA: All timber, except leave trees tagged out with yellow leave tree area boundary tags, leave

trees marked with yellow paint, snags (where operationally feasible), pre-existing stumps and down timber existing 5 years prior to the day of sale, bounded by the following: timber sale boundary tags and the Q-Line and Q-2000 roads in Unit #1; timber sale boundary tags and a fenced private property boundary in Unit #2; timber sale boundary tags in Unit #3; all timber bounded by right-of-way boundary tags on part(s) of Sections 5, 9, 16 and 26 all in Township 16 North, Range 5 West, Sections 24 all in Township 17

North, Range 5 West, W.M., containing 208 acres, more or less.

ESTIMATED SALE VOLUMES AND QUALITY:

	Avg R	Ring	Total	Total			N	IBF by	Grade	e			
Species	DBH Co	ount	MBF	\$/MBF	1P	2P	3P	SM	1 S	2S	3S	4S	UT
Douglas fir	19.9	6	4,116	\$230.00			36	228		2,542	1,156	154	
Red alder	13.1		1,199	\$472.00					21	130	388	660	
Maple	13.9		705	\$35.00						146	223	336	
Red cedar	16		208	\$564.00						30	130	48	
Grand fir	34.5		141	\$61.00						133	7	1	
Hemlock	9.2	6	94	\$61.00							54	40	
Spruce	41	5	37	\$61.00						15	22		
Sale Total			6,500										

MINIMUM BID: \$230/MBF (est. value \$1,671,000.00) **BID METHOD:** Sealed Bids

PERFORMANCE

SALE TYPE: SECURITY: \$100,000.00 MBF Scale

EXPIRATION DATE: October 31, 2010 **ALLOCATION: Export Restricted**

BIDDABLE SPECIES: Douglas fir

\$167,100.00 or Bid Bond. Said deposit shall constitute an opening bid at the appraised **BID DEPOSIT:**

price.

HARVEST METHOD: Cable and shovel harvesting equipment with shovel harvesting equipment being restricted

to slopes of 35% and less during dry soil conditions. See Clause H-140 and Schedule L for further Harvest Specifications. A detailed felling and yarding plan shall be required prior to any harvest activities and approved in writing by the Contract Administrator. Yarding will not be permitted from September 30 to May 1 unless authorized in writing

by the Contract Administrator, this applies to tracked skidding only.

ROADS: 129.42 stations of required construction. 111.10 stations of optional construction. 22.45

stations of required pre-haul maintenance. 87.76 stations of road deactivation. 23.34 stations of heavy road abandonment. Rock is available at no cost to the Purchaser from two State pits; the Cedarville Quarry located in Section 26, Township 16 North, Range 5 West and Upper Lytle Quarry located in Section 24, Township 17 North, Range 5 West, W.M. Rock for construction under this contract may be obtained from any commercial source as approved in writing by the Contract Administrator. Any damage to any road resulting from any harvest operations will be repaired at the Purchasers expense unless authorized by the Contract Administrator. Road construction will not be permitted from September 30 to May 1 unless authorized in writing by the Contract Administrator. The hauling of forest products will not be permitted from September 30 to May 1 unless authorized in writing by the Contract Administrator on the Q-Line road in all Units.

ACREAGE DETERMINATION

CRUISE METHOD: Acreage was determined by GPS. Cruise was completed using variable plot cruise

methods. Harvesting activities are estimated to be 80% cable and 20% ground-based

harvesting.

FEES: The Purchaser is required to pay the Port Blakely Tree Farm L.P. a fee of \$4,442.00 for

> the Right-of-Way agreement, including a \$3,000.00 refundable security deposit. This consideration is due upon execution between the Purchaser and the State. \$50,000.00 is due on day of sale. \$14.56 per MBF is due upon removal. These are in addition to the bid

price.

This sale is on lands certified under the Sustainable Forestry Initiative® program. www.aboutsfi.org

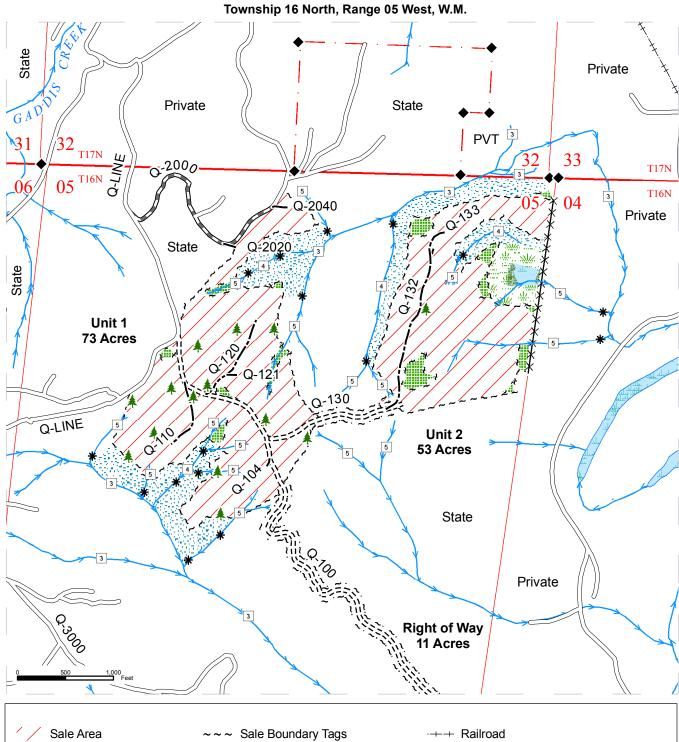
TIMBER NOTICE OF SALE

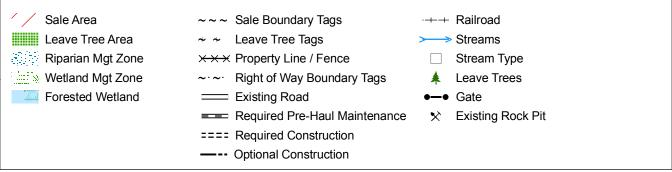


SPECIAL REMARKS: No operations, except timber haul, shall occur on the Q-100 road from station 45+00 to Station 66+00 within the northern spotted owl critical nesting season March 1 to August 31. Intermediate support may be required to prevent soil rutting in Unit #2. Mid-spans and swing trees may be needed in conjunction with equipment. See driving map for gate locations. Gate keys may be obtained from the Pacific Cascade Region office.

SALE NAME: SILVER SPRINGS
AGREEMENT#: 30-081840
TRUST(S): Common School (03) & Normal School (08)

REGION: Pacific Cascad COUNTY(S): Grays Harbor ELEVATION RGE: 80ft. - 760ft. Pacific Cascade





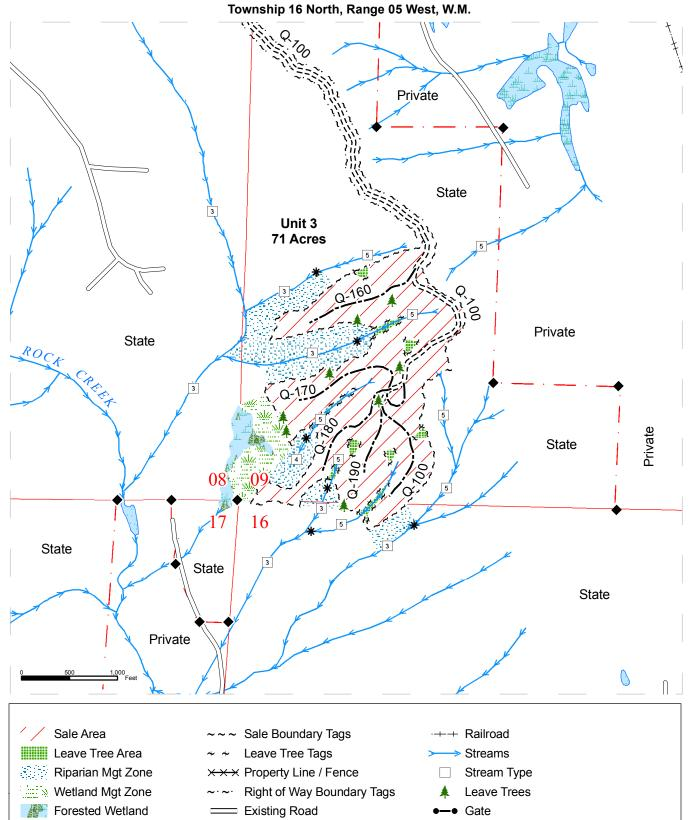
Prepared By: Shawn B.

Creation Date: July 19, 2007

Modification Date: July 19, 2007

SALE NAME: SILVER SPRINGS
AGREEMENT#: 30-081840
TRUST(S): Common School (03) & Normal School (08)

REGION: Pacific Cascad COUNTY(S): Grays Harbor ELEVATION RGE: 80ft. - 760ft. Pacific Cascade



Prepared By: Shawn B.

Creation Date: July 19, 2007

Required Pre-Haul Maintenance

==== Required Construction --- Optional Construction

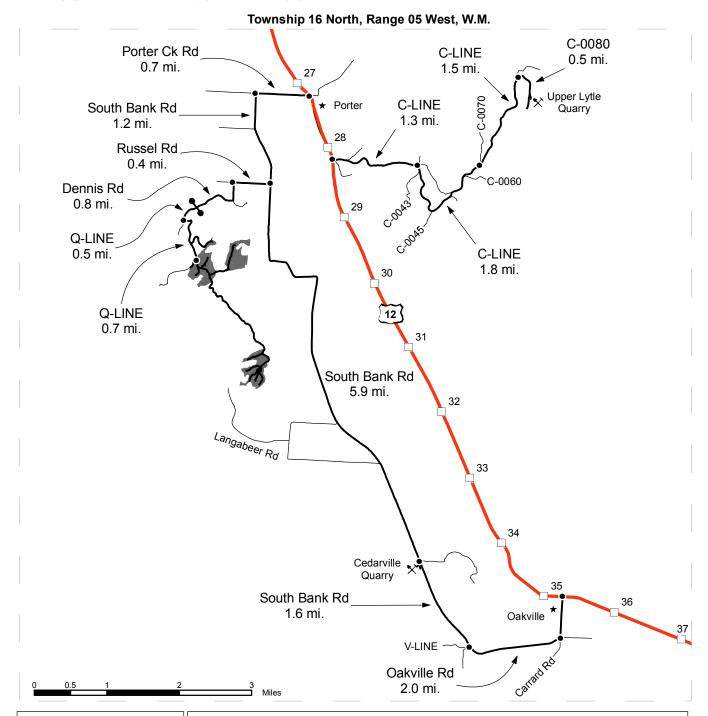
Modification Date: July 19, 2007

★ Existing Rock Pit

SALE NAME: SILVER SPRINGS AGREEMENT#: Not defined.

TRUST(S): Common School (03) Normal School (08)

REGION: Pacific Cascade COUNTY(S): Grays Harbor ELEVATION RGE: 80ft. - 760ft.



Highways
Haul Route

☐ Milepost

△ Off Ramp

• Distance Indicator

Gate (786 Master)

Rock Pit

DRIVING DIRECTIONS:

From US Highway 12 (milepost 27.2), turn West onto Porter Creek Road and follow for 0.7 miles Turn left (south) onto South Bank Road for 1.2 miles Turn right (west) onto Russel Road for 0.4 miles Turn left (south) onto Dennis Road for 0.8 miles to gate

Continue through gate on the Q-LINE for 0.5 miles Turn left (east) onto the Q-LINE for 0.7 miles to Unit 1

No current road acces to Unit 2

Unit 3 can be accessed via Langabeer Road for viewing only (no haul)

Modification Date: July 20, 2007

TIMBER NOTICE OF SALE

WASHINGTON STATE DEPARTMENT OF **Natural Resources**

SALE NAME: SOGGY BOTTOM **AGREEMENT NO**: 30-078976

AUCTION: January 29, 2008 starting at 10:00 a.m., COUNTY: King

South Puget Sound Region Office, Enumclaw, WA

SALE LOCATION: Sale located approximately 8 miles northeast of Duvall

PRODUCTS SOLD

AND SALE AREA: All timber bounded by white timber sale boundary tags, and the ST-5200 Road and

logged areas, except those trees marked with yellow leave tree area tags in Unit #1; all timber bounded by white timber sale boundary tags, and logged areas, except those trees marked with blue paint in Unit #2; all trees marked with red paint in the Wetland Management Zone outside of Unit #2; all timber bounded by orange right of way boundary tags, on part(s) of Sections 23 and 24 all in Township 26 North, Range 7 East, Sections 5 and 6 all in Township 26 North, Range 8 East, W.M., containing 91 acres,

more or less.

ESTIMATED SALE VOLUMES AND QUALITY:

	Avg	Ring	Total			N	IBF by	Grade	;			
Species	DBH C	Count	MBF	1P	2P	3P	SM	1 S	2S	3S	4S	UT
Hemlock	13.8	10	2,144						630	1,163	351	
Douglas fir	18.4	7	1,325			8	57		863	342	55	
Red cedar	13.1		782							618	164	
Cottonwood	26.5		54						46		8	
Red alder	16.3		44						18	7	19	
Maple	10.7		16						3		13	
Spruce	12		3								3	
Sale Total			4,368									

MINIMUM BID: \$1,158,000.00 **BID METHOD:** Sealed Bids

PERFORMANCE

SALE TYPE: SECURITY: \$100,000.00 Lump Sum

EXPIRATION DATE: October 31, 2009 **ALLOCATION: Export Restricted**

BID DEPOSIT: \$115,800.00 or Bid Bond. Said deposit shall constitute an opening bid at the appraised

price.

HARVEST METHOD: Tracked ground based equipment on slopes 35 percent and less. Cable equipment on

slopes greater than 35 percent in Unit #1 as shown on the timber sale map. Yarding may be restricted during wet weather conditions if excessive rutting occurs in the opinion of the Contract Administrator. If Purchaser elects to shovel log, shovel logging shall be in accordance with the attached Schedule A which is part of the contract. Falling and Yarding will not be permitted from November 1 to May 31 unless authorized in writing by the Contract Administrator, nor at all on weekends or state recognized holidays, unless

approved in writing by the Contract Administrator.

ROADS: 1.00 stations of required reconstruction. 51.51 stations of optional construction. 8.46

stations of optional reconstruction. 564.92 stations of required pre-haul maintenance. 18.99 stations of abandonment, if constructed. Cross section designs are available at the South Puget Sound Region office upon request. Purchaser maintenance on the ST-5200 from Drunken Charlie Rock Pit to station 211+85, 5245, 5255, 5255-1, 5255-2, 5255-3, 5270, and 5280 Roads, and Spur 100. Designated maintenance on all other roads used. Road construction will not be permitted from November 1 to May 31 unless authorized in writing by the Contract Administrator, nor at all on weekends or state recognized holidays unless approved in writing by the Contract Administrator. The hauling of forest products will not be permitted from November 1 to May 31 unless authorized in writing

by the Contract Administrator, nor at all on weekends or state recognized holidays, unless

approved in writing by the Contract Administrator.

ACREAGE DETERMINATION

CRUISE METHOD: Acreage was determined by traversing boundaries with a hand compass and laser. Unit #1

was cruised using a variable plot sample with a BAF of 54.45 on a 200x400 foot grid. Unit #2 was cruised using a variable plot sample with a BAF of 40 on a 200x200 foot grid. Right of way acreage was 100% cruised. 192 trees in WMZ were cruised using

Individual Tree Sampling.

FEES: \$57,876.00 is due on day of sale. \$9.00 per MBF is due upon removal. These are in

addition to the bid price.

This sale is on lands certified under the Sustainable Forestry Initiative® program. www.aboutsfi.org



TIMBER NOTICE OF SALE

SPECIAL REMARKS: Purchaser must furnish and install a 96 inch aluminized steel culvert as described in the Road Plan to replace a fish passage barrier. An HPA has been applied for the culvert replacement. Purchaser shall furnish and install a gate on the Stossel Road at the King/Snohomish County line matching the specifications and design contained in the Road Plan. King County may require maintenance activities at the Purchaser's expense on Stossel Creek Road. This sale has 100 feet of Extreme Hazard Abatement in Unit #2 along Stossel Creek County Road. High value forest products may be present according to the cruise. Trees to be removed in the Wetland Management Zone in Unit #2 are marked with red paint. Fish barrier removal and bridge installation on the Dog Hair Timber Sale on the ST-5200 Road may effect access. See clause H-140 H) for further

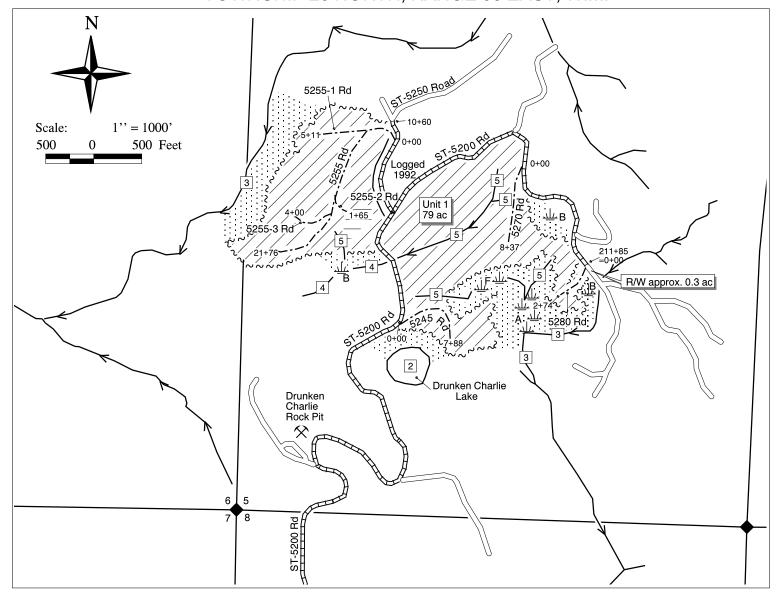
TIMBER SALE MAP

SALE NAME: SOGGY BOTTOM REGION: SOUTH PUGET SOUND

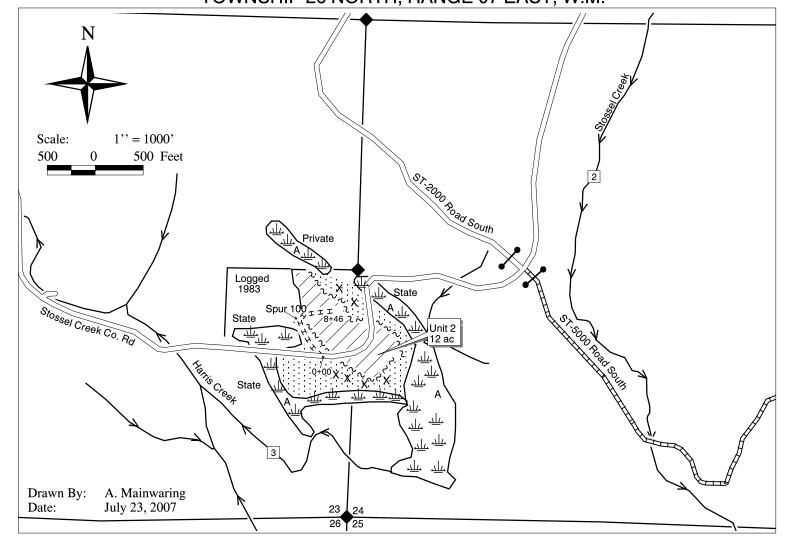
AGREEMENT NO: 30-078976 COUNTY(S): KING

TRUST(S): FOREST BOARD TRANSFER (01), COMMON SCHOOL (03), CAPITOL (07) & NORMAL SCHOOL (08)

MAP 1 OF 2 TOWNSHIP 26 NORTH, RANGE 08 EAST, W.M.



TOWNSHIP 26 NORTH, RANGE 07 EAST, W.M.



TIMBER SALE MAP

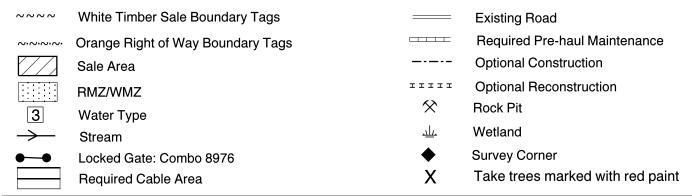
SALE NAME: SOGGY BOTTOM REGION: SOUTH PUGET SOUND

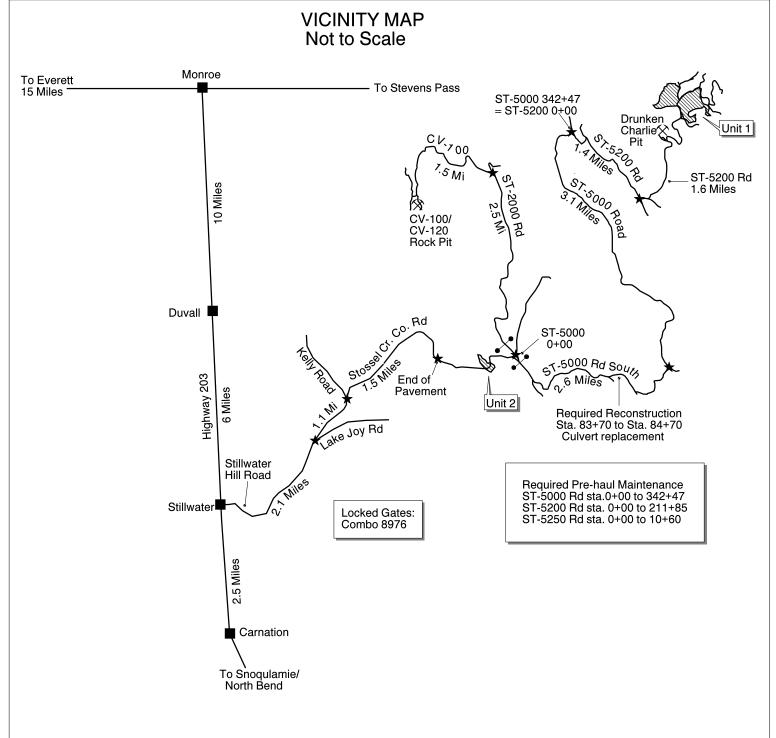
AGREEMENT NO: 30-078976 COUNTY(S): KING

TRUST(S): FOREST BOARD TRANSFER (01), COMMON SCHOOL (03), CAPITOL (07) & NORMAL SCHOOL (08)

MAP 2 OF 2

LEGEND FOR MAP 1 OF 2





Drawn By: A. Mainwaring Date: July 23, 2007

TIMBER NOTICE OF SALE



SALE NAME: GUNSMOKE THINNING AGREEMENT NO: 30-081246

AUCTION: January 31, 2008 starting at 10:00 a.m., COUNTY: Lewis, Pacific

Pacific Cascade Region Office, Castle Rock, WA

SALE LOCATION: Sale located approximately 5 miles west of Pe Ell, WA

PRODUCTS SOLD

AND SALE AREA: All timber, as described in Schedule A, except pre-existing stumps and pre-existing down

timber existing 3 years prior to the day of sale, bounded by the following: pink flagging and the RCP-100 road in Unit #1; pink flagging and the RCP Mainline road in Unit #2; pink flagging and the RCP-900 road in Unit #3; pink flagging and the N-2000 road in Unit #4; pink flagging in Unit #5; pink flagging and the N-1300 road in Unit #6; all timber within the clearing and grubbing limits as specified in the Road Plan on part(s) of Sections 3 all in Township 12 North, Range 6 West, Sections 6 all in Township 12 North, Range 5 West, Sections 34, 35 and 36 all in Township 13 North, Range 6 West, Sections 31 and 32 all in Township 13 North, Range 5 West, W.M., containing 750 acres, more or

less

ESTIMATED SALE VOLUMES AND QUALITY:

	Avg]	Ring	Total	Total	Price			N	ИВF by	Grade				
Species	DBH C	ount	MBF	Tons	\$/Ton	1P	2P	3P	SM	1 S	2S	3S	4S	UT
Douglas fir	10.2	6	3,876	23,916	\$10.90						2	2,195 1	,681	
Red alder	9.4		19	139	\$74.50							10	9	
Sale Total			3,895	24,055										

MINIMUM BID: \$10.90/ton (est. value \$271,000.00) BID METHOD: Sealed Bids

PERFORMANCE

SECURITY: \$54,200.00 SALE TYPE: Tonnage Scale

EXPIRATION DATE: October 31, 2010 **ALLOCATION:** Export Restricted

BIDDABLE SPECIES: Douglas fir

BID DEPOSIT: \$27,100.00 or Bid Bond. Said deposit shall constitute an opening bid at the appraised

price.

HARVEST METHOD: Cable and ground-based harvesting equipment with ground-based harvesting equipment

being restricted to slopes of 35% and less during dry soil conditions. See Clause H-140 and Schedule L for further harvest specifications. Any timber harvest within two tree lengths of the BPA right-of-way will require at least one-week advance notice to the BPA Line Maintenance office in Olympia. All timber shall be yarded and hauled within 30 days of being felled. 48 hour advance notice is required prior to starting new fallers on this sale. Road right-of-ways will only be cut for those roads constructed for use during harvest operations; all road right-of-ways not cut for road construction shall be thinned following the

all road right-of-ways not cut for road construction shall be thinned following the specifications in Schedule A. A detailed felling and yarding plan shall be required prior to any harvest activities and approved in writing by the Contract Administrator.

ROADS: 3.68 stations of required construction. 3.40 stations of required reconstruction. 49.51

stations of optional construction. 66.42 stations of optional reconstruction. 147.35 stations of required pre-haul maintenance. 18.77 stations of road abandonment, if road is built. Rock is available at no charge to the Purchaser from the Walville Pit located in Section 23, Township 13 North, Range 6 West, W.M. Rock for construction or reconstruction under this contract may be obtained from any commercial source as approved in writing by the Contract Administrator. Road construction and reconstruction is in close proximity to elevated utilities. Purchaser is responsible for all notification and liabilities associated with the utilities and its right-of-way. On the Powerline Road West, a gate will be supplied by the State and is available at the Cedar Creek Correction Facility located in Section 11, Township 16 North, Range 4 West, W.M. Purchaser shall transport the gate to the installation site and install the gate. Each post of the gate shall be anchored by 6 cubic yards of concrete. Any damage to any road resulting from any harvest operations will be repaired at the Purchasers expense unless authorized by the Contract Administrator. Road construction will not be permitted from September 30 to July 1

unless authorized in writing by the Contract Administrator.

ACREAGE DETERMINATION

CRUISE METHOD: Unit acres were determined by GPS and the sale was cruised using a variable plot

method. Harvesting activities are estimated to be 15% cable and 85% ground-based

harvesting.

This sale is on lands certified under the Sustainable Forestry Initiative® program. www.aboutsfi.org

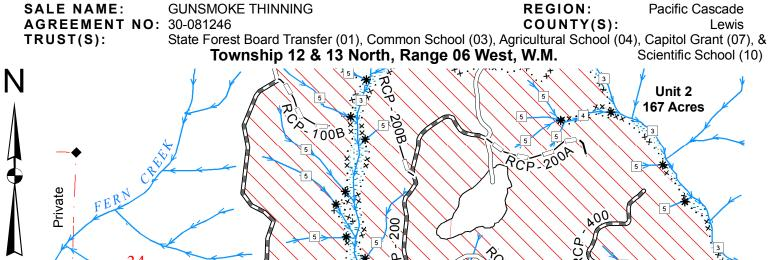
WASHINGTON STATE DEPARTMENT OF Natural Resources

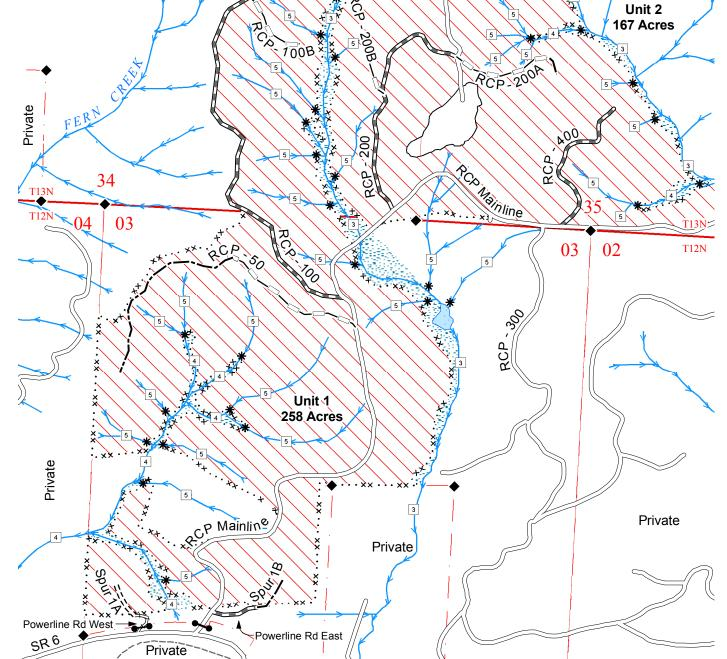
TIMBER NOTICE OF SALE

FEES: \$50,000.00 is due on day of sale. \$1.46 per ton is due upon removal. These are in

addition to the bid price.

SPECIAL REMARKS: See vicinity map for gate locations. Gate keys may be obtained from the Pacific Cascade Region office.





Legend Thinning Area RMZSale Boundary (Pink Ribbon) **Existing Roads** Pre-haul Maintenance Required Construction Required Reconstruction **Optional Construction** Optional Reconstruction Designated Skid Trail Streams 3 Water Type 1 - 5 Monumented Corner Leave Trees Existing Rock Pit Gate (PCP 1-1)

Drawn By: Shawn B. August 7, 2007 Date: 1" = 1000' Scale: 500ft. - 1,400ft. Elevation:

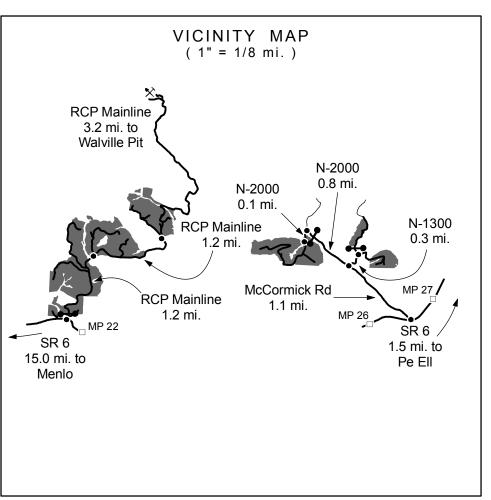
1,000

Feet

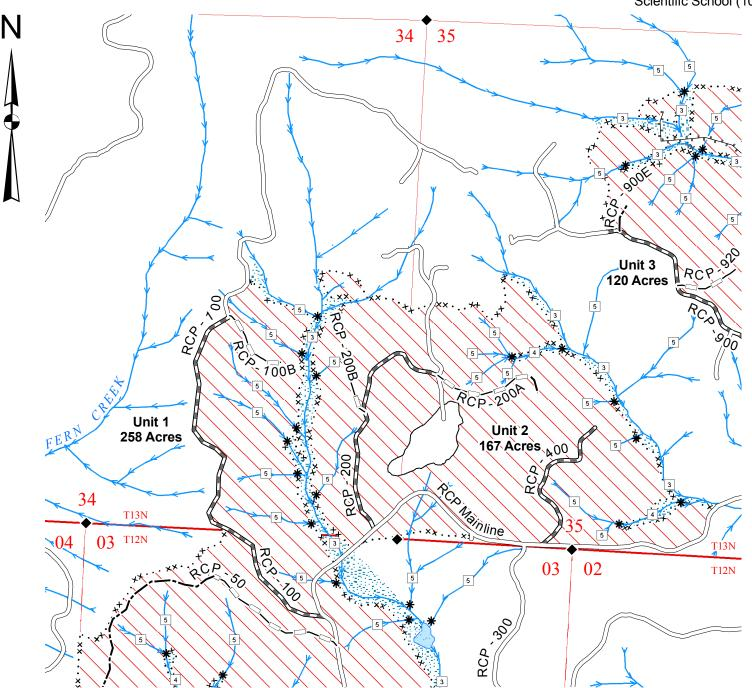
1,500

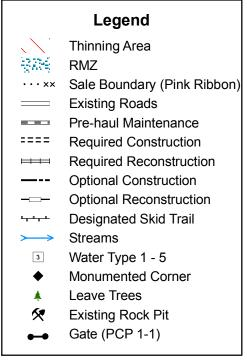
2,000

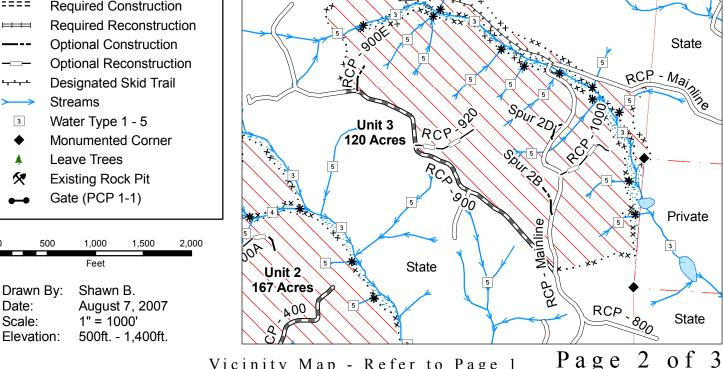
500



GUNSMOKE THINNING Pacific Cascade SALE NAME: **REGION: AGREEMENT NO:** 30-081246 COUNTY(S): State Forest Board Transfer (01), Common School (03), Agricultural School (04), Capitol Grant (07), & TRUST(S): Scientific School (10)

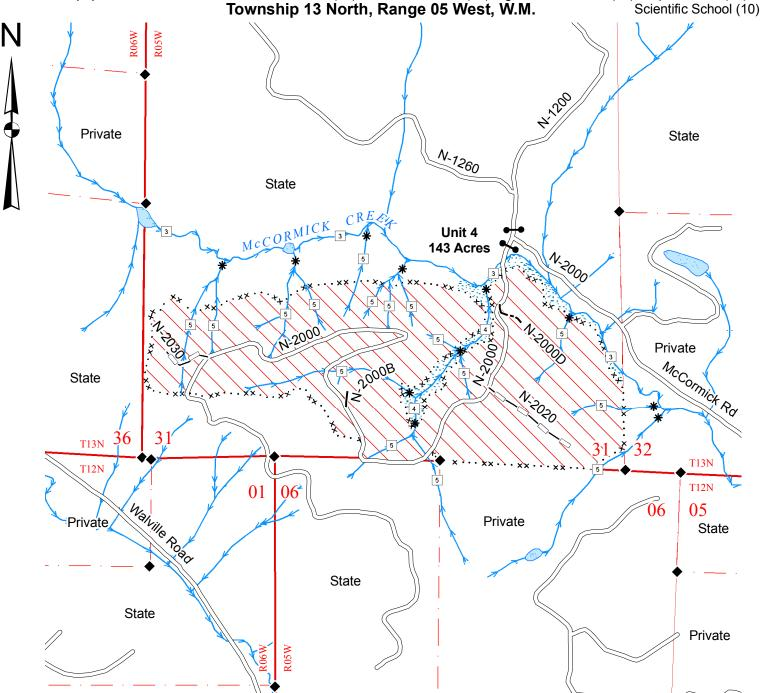


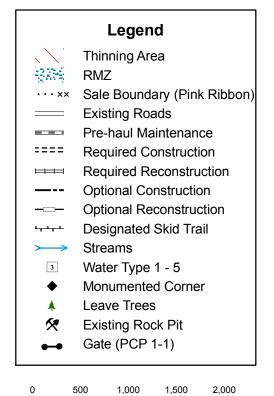




Township 13 North, Range 06 West, W.M. 26

SALE NAME: GUNSMOKE THINNING REGION: Pacific Cascade
AGREEMENT NO: 30-081246 COUNTY(S): Lewis
TRUST(S): State Forest Board Transfer (01), Common School (03), Agricultural School (04), Capitol Grant (07), &
Township 13 North, Range 05 West, W.M. Scientific School (10)





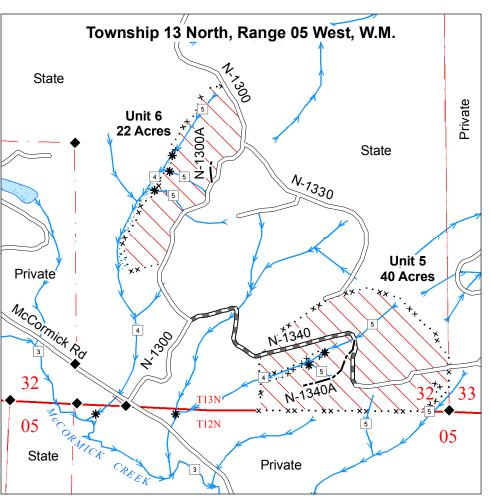
Drawn By: Shawn B.

Date: August 7, 2007

Scale: 1" = 1000'

Elevation: 500ft. - 1,400ft.

Feet



Vicinity Map - Refer to Page 1 Page 3 of 3

SALE NAME: FAT ALBERT AGREEMENT NO: 30-081296

AUCTION: January 31, 2008 starting at 10:00 a.m., COUNTY: Lewis

Pacific Cascade Region Office, Castle Rock, WA

SALE LOCATION: Sale located approximately 12 miles southwest of Mossyrock, WA

PRODUCTS SOLD

AND SALE AREA: All timber, except leave trees bound out with yellow leave tree area tags or marked with

blue paint, snags and pre-existing down timber existing 2 years prior to the day of sale, bounded by the following: timber sale boundary tags and private property reprod in Unit #1; timber sale boundary tags, reprod and private property reprod in Unit #2; timber sale boundary tags and reprod in Unit #3; timber sale boundary tags and the W-532 road in Unit #4; timber sale boundary tags and pink flagging in the Wetland Management Zone (WMZ) adjacent to Unit #4 on part(s) of Sections 26, 28 and 35 all in Township 11

North, Range 2 East, W.M., containing 122 acres, more or less.

ESTIMATED SALE VOLUMES AND QUALITY:

	Avg I	Ring	Total			N	IBF by	Grade	e			
Species	DBH C	ount	MBF	1P	2P	3P	SM	1S	2S	3S	4S	UT
Douglas fir	19.7	9	6,213				88		4,076	1,726	323	
Hemlock	14.4	9	497						146	301	50	
Red alder	11.3		100							27	73	
Maple	9.9		92								92	
Spruce	15		22						13	6	3	
Red cedar	18.2		18							14	4	
Sale Total			6,942									

MINIMUM BID: \$1,671,000.00 BID METHOD: Sealed Bids

PERFORMANCE

SECURITY: \$100,000.00 SALE TYPE: Lump Sum

EXPIRATION DATE: October 31, 2009 **ALLOCATION:** Export Restricted

BID DEPOSIT: \$167,100.00 or Bid Bond. Said deposit shall constitute an opening bid at the appraised

price.

HARVEST METHOD: Cable and ground-based harvesting equipment with tracked ground-based harvesting

equipment being restricted to slopes of 40% and less during dry soil conditions. Where applicable, pre-bunching with ground-based equipment is permissible on cable harvesting settings. The area designated as WMZ adjacent to Unit #4 is to be thinned to a basal area of 120; leave trees have been pre-marked with blue paint within the WMZ. See Clause H-140 and Schedule L for further harvest requirements. Shovel Yarding will not be permitted from September 30 to May 1 unless authorized in writing by the Contract Administrator.

ROADS: 27.95 stations of required construction. 4.61 stations of optional construction. 148.39

stations of required pre-haul maintenance. 8.21 stations of road abandonment, if road is built. Required abandonment of a portion of the W-532 road includes the removal of a culvert over a type 3 stream, see Road Plan. Rock for construction and pre-haul maintenance under this contract may be obtained at no charge to the Purchaser from the State's W-520 pit located in Section 28, Township 11 North, Range 2 East, W.M. Rock for construction or pre-haul maintenance under this contract may be obtained from any commercial source as approved in writing by the Contract Administrator. The Purchaser shall stockpile an additional 5,000 cubic yards of 2 INCH rock truck measure. This additional rock shall be stockpiled at the W-520 pit as approved in writing by the Contract Administrator. Road construction will not be permitted from September 30 to

May 1 unless authorized in writing by the Contract Administrator.

ACREAGE DETERMINATION

CRUISE METHOD: The sale acres were determined by GPS. The sale area was cruised using a variable plot cruise method. Harvesting activities are estimated to be approximately 55% ground-

based and 45% cable harvesting.

FEES: \$50,000.00 is due on day of sale. \$15.05 per MBF is due upon removal. These are in

addition to the bid price.

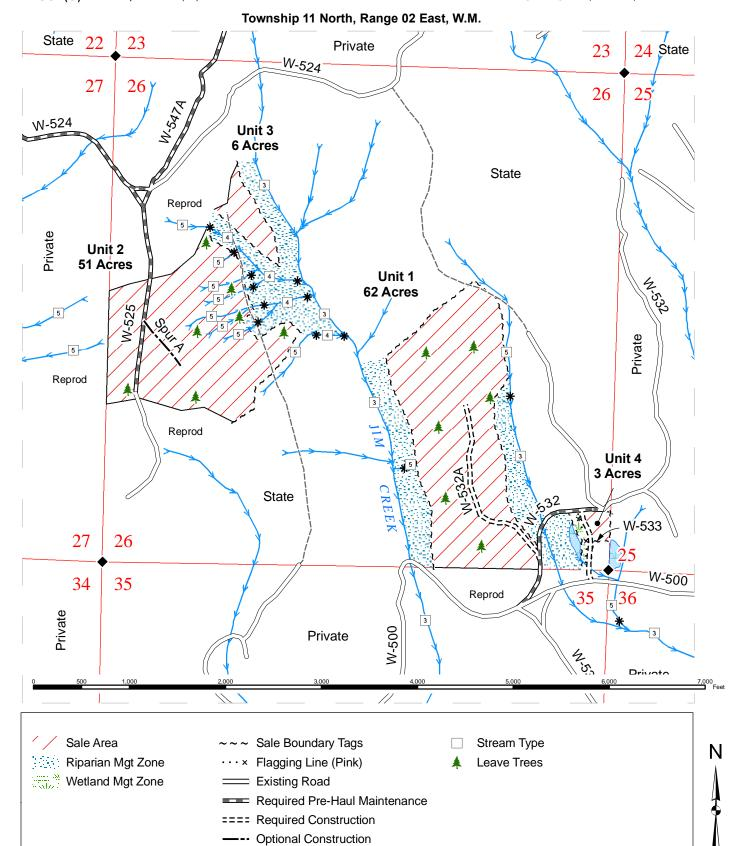
SPECIAL REMARKS: Purchaser shall abate dust in front of and for 200 feet before and after each residence

while hauling on the W-540 road. No operations shall occur on any weekends, State recognized holidays, or from 7 p.m. to 7 a.m. on weekdays. See driving map for gate locations. Gate keys may be obtained from the Pacific Cascade Region office.

 SALE NAME:
 FAT ALBERT
 REGION:
 Pacific Cascade

 AGREEMENT#:
 30-081296
 COUNTY(S):
 Lewis

 TRUST(S):
 Capitol Grant (07)
 ELEVATION RGE:
 1,080ft. - 1,760ft.



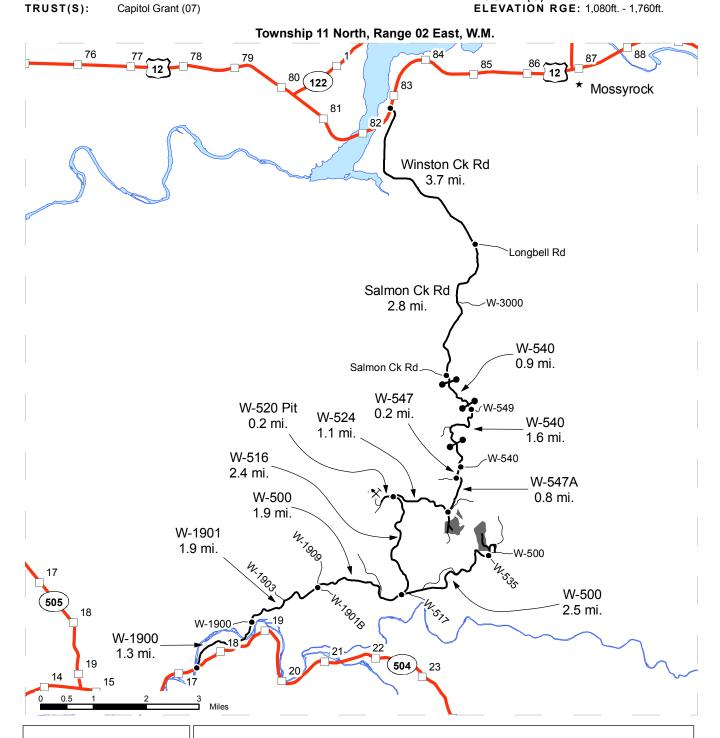
Prepared By: Shawn B.

Creation Date: July 20, 2007

---- Old Grade / Trail
---- Streams

Modification Date: July 20, 2007

FAT ALBERT Pacific Cascade SALE NAME: **REGION:** AGREEMENT#: 03-081296



Highways **Haul Route**

Milepost

Off Ramp

Distance Indicator

Gate (Weyco)

R Rock Pit

DRIVING DIRECTIONS:

From US Highway 12 (milepost 82.8), turn East onto Winston Creek Road and follow for 3.7 miles Road name changes to Salmon Creek Road - Continue following for 2.8 miles

Turn left (southeast) onto the W-540 (gate) for 0.9 miles

Continue through second gate and veer right (south) following the W-540 for 1.6 miles (gate along road) Turn right (south) onto the W-547 for 0.2 miles

Turn left (southeast) onto the W-547A for 0.8 miles

Unit 2 & 3: At intersection head straight (south) onto the W-525 for 0.1 miles Unit 1 & 4: Turn right (west) on the W-524 for 1.1 miles Turn left (southeast) onto the W-516 for 2.4 miles

Turn left (east) onto the W-500 2.5 miles

Prepared By: Shawn B.

Creation Date: July 20, 2007

Modification Date: July 20, 2007

TIMBER NOTICE OF SALE SALE NAME: NIGHTSHIFT

AGREEMENT NO: 30-081245

COUNTY: Pacific

WASHINGTON STATE DEPARTMENT OF **Natural Resources**

Pacific Cascade Region Office, Castle Rock, WA

SALE LOCATION: Sale located approximately 12 miles northwest of Pe Ell, WA

January 31, 2008 starting at 10:00 a.m.,

PRODUCTS SOLD

AUCTION:

AND SALE AREA: All timber, except leave trees marked with blue paint, pre-existing stumps and pre-

existing down timber existing 2 years prior to the day of sale, bounded by the following: timber sale boundary tags in Unit #1; timber sale boundary tags and reprod in Unit #2; all timber bounded by right-of-way tags on part(s) of Sections 22, 23 and 27 all in Township

13 North, Range 6 West, W.M., containing 137 acres, more or less.

ESTIMATED SALE VOLUMES AND QUALITY:

	Avg I	Ring	Total			N	ЛВF by	Grade				
Species	DBH C	ount	MBF	1P	2P	3P	SM	1 S	2S	3S	4S	UT
Douglas fir	17.5	9	4,520					2	2,414	1,826	280	
Hemlock	12.3	9	1,426						402	613	411	
Red alder	13.3		430						80	139	211	
Spruce	16.5	8	113						60	34	19	
Sale Total			6,489									

MINIMUM BID: \$1,266,000.00 BID METHOD: Sealed Bids

PERFORMANCE

SECURITY: \$100,000.00 SALE TYPE: Lump Sum

EXPIRATION DATE: October 31, 2009 **ALLOCATION:** Export Restricted

BID DEPOSIT: \$126,600.00 or Bid Bond. Said deposit shall constitute an opening bid at the appraised

price.

HARVEST METHOD: Cable and shovel harvesting equipment with shovel harvesting equipment being restricted

to slopes of 35% and less. See clause H-140 and Schedule L for further harvest requirements.

ROADS: 58.19 stations of optional construction. 88.41 stations of required pre-haul maintenance.

2.72 stations of road abandonment, if road is built. Rock is available at no charge to the Purchaser from the Walville Quarry pit on State land located in Section 23, Township 13 North, Range 6 West, W.M. Rock for construction under this contract may be obtained from any commercial source as approved in writing by the Contract Administrator. Purchaser shall drill, shoot and crush a minimum of 4,221 cubic yards truck measure of 2½ INCH MINUS CRUSHED rock, of which, 3,000 cubic yards truck measure is to be stockpiled at the Walville Quarry pit and a minimum of 1,221 yards shall be used as road surfacing material as per the Road Plan. Any damage to any road resulting from any harvest operations will be repaired at the Purchasers expense unless authorized by the Contract Administrator. Road construction will not be permitted from September 30 to

July 1 unless authorized in writing by the Contract Administrator.

ACREAGE DETERMINATION

CRUISE METHOD: The sale acres were determined by GPS. The sale area was cruised using a variable plot

cruise method. Harvesting activities are estimated to be approximately 10% ground-

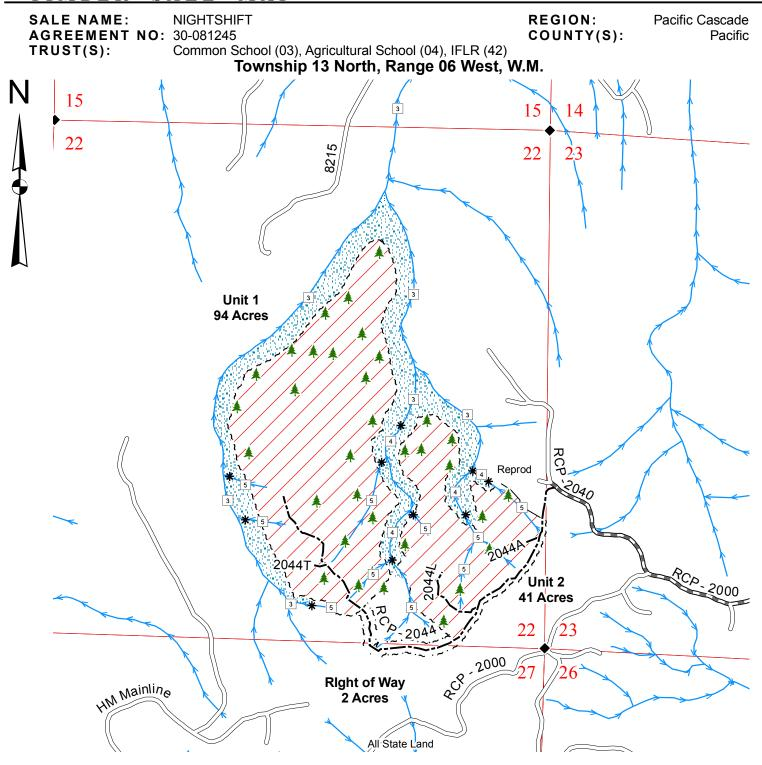
based and 90% cable harvesting.

FEES: \$50,000.00 is due on day of sale. \$14.54 per MBF is due upon removal. These are in

addition to the bid price.

SPECIAL REMARKS: Intermediate support may be required to prevent soil rutting in Unit #1 off all roads. Full

suspension is required on all slopes greater than 70%.





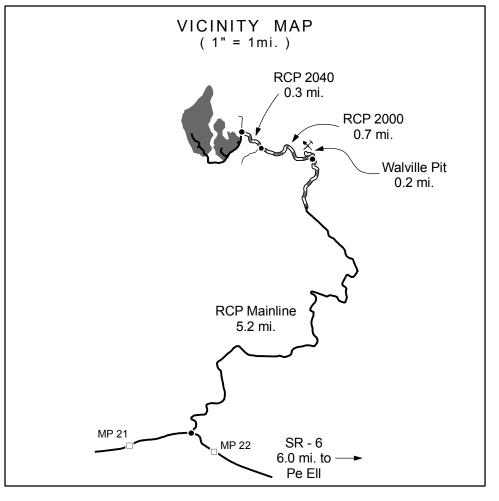
Drawn By: Shawn B. & Josh W.
Date: October 9, 2007
Scale: 1" = 1000'
Elevation: 1,300ft. - 2,400ft.

1,020

1,530

2,040

510



SALE NAME: SHERWOOD THIN AGREEMENT NO: 30-079551

AUCTION: January 28, 2008 starting at 10:00 a.m., COUNTY: Skagit, Whatcom

Northwest Region Office, Sedro Woolley, WA

SALE LOCATION: Sale located approximately 15 miles northwest of Sedro-Woolley

PRODUCTS SOLD AND SALE AREA:

A: All timber, except leave trees described in Schedule B, in the designated thinning area in Units 1 and 2, bounded by white timber sale boundary tags and young stands. All timber,

except trees marked with blue paint and forest products tagged out by yellow leave tree tags, in the designated regeneration area in Unit 1, bounded by white timber sale boundary tags, blue special management tags and young stands. All timber bounded by orange right of way tags, except that the title to the timber within the orange right of way tags is not conveyed to the Purchaser unless the road segment is constructed. The above described products on part(s) of Sections 1, 2, 3, 4 and 9 all in Township 36 North,

Range 4 East, Sections 35 and 36 all in Township 37 North, Range 4 East, W.M.,

containing 305 acres, more or less.

ESTIMATED SALE VOLUMES AND QUALITY:

	Avg I	Ring	Total	Total	Price			N	IBF by	Grade	;			
Species	DBH C	ount	MBF	Tons	\$/Ton	1P	2P	3P	SM	1 S	2S	3S	4S	UT
Douglas fir	14	5	1,270	9,391	\$7.35						123	749	398	
Hemlock	11	5	853	7,132	\$7.35						18	337	498	
Red alder	11		518	3,416	\$49.00						10	101	407	
Silver fir	12		77	600	\$7.35							14	63	
Birch	8		9	1	\$49.00								9	
Cottonwood	7		2	9	\$2.00								2	
Sale Total			2,729	20,549										

MINIMUM BID: \$7.35/ton (est. value \$293,000.00) BID METHOD: Sealed Bids

PERFORMANCE

SECURITY: \$58,600.00 **SALE TYPE:** Tonnage Scale

EXPIRATION DATE: September 30, 2009 **ALLOCATION:** Export Restricted

BIDDABLE SPECIES: Douglas fir

BID DEPOSIT: \$29,300.00 or Bid Bond. Said deposit shall constitute an opening bid at the appraised

price.

HARVEST METHOD: Cable; cable or rubber-tired forwarder on slopes 35% or less. In addition, yarding by

tracked equipment with lead end suspension shall be allowed east of the AL-23 Road in Unit #1. Cutting and yarding in the small wood thinning portion of the timber sale will not be permitted during the bark slippage season unless authorized in writing by the Contract Administrator. This season is estimated to run from April 1 to July 15 but will vary dependent on weather conditions. If permission is granted to operate during the bark slippage season the purchaser will be required to provide a plan outlining mitigation measures. Falling and Yarding will not be permitted from November 1 to March 31 unless authorized in writing by the Contract Administrator (THIS PERTAINS TO

GROUND-BASED YARDING ONLY) to reduce soil damage and erosion.

ROADS: 27.32 stations of required construction. 52.93 stations of required reconstruction. 76.38

stations of optional construction. 76.38 stations of road to be abandoned if built.

Development of an existing hardrock source at station 199+25 of the AL-ML Road will involve drilling, shooting, and processing rock to generate approximately 4,500 cubic yards of riprap and 3-inch-minus ballast.

Use of the existing 3-inch-minus ballast stockpiles in the pit at station 199+25 of the AL-ML Road.

Use of the existing 2-inch-minus surfacing stockpile in the pit at station 199+25 of the AL-ML Road. Use of this stockpile is limited to the quantities as specified in this road plan. The hauling of forest products will not be permitted from November 1 to March 31 unless authorized in writing by the Contract Administrator to reduce soil damage and siltation.

ACREAGE DETERMINATION

This sale is on lands certified under the Sustainable Forestry Initiative® program. www.aboutsfi.org



TIMBER NOTICE OF SALE

CRUISE METHOD:

Acres determined by GPS traverse. 325.2 acres gross. Acreage deducted for green tree retention clump and RMZ 25-foot core buffer. 304.7 acres net (including r/w). Cruised using variable plot method in Unit #1 Regen; and fixed plot in Unit #2 and #1. Expansion factor used is 40.00 for VP and 1/20 for FP. Sighting height is 4.5 feet. Grid size plot spacing is 300x300 feet for Unit #1 Regen; 400 x 200 feet Units #1 and #2. Plot ratio cruise count is Cruised All.

FEES: \$36,159.25 is due on day of sale. \$1.20 per ton is due upon removal. These are in

addition to the bid price.

SPECIAL REMARKS: Clearcut Area=24 Acres; Thinning Area=281 Acres

Intermediate supports may be necessary on this sale.

Utility price for P-024 Clause is \$2.00 per Ton.

Sherwood Thin Prescription

Sherwood Thin Prescription

Designated Leave Trees:

	Trees per acre	Spacing (feet)	Diameter Limits (inches)	Down Woody Debris
Unit 1	100 - 105	21 X 21	17	35
Unit 2	105 - 110	20 X 20	16	135

Unit 1:

- Leave 100 to 105 trees per acre (tpa) across entire unit with an average spacing of approximately 21 feet by 21 feet.
- Leave all conifers greater than 17 inches diameter breast height (dbh), unless the trees are severely deformed as defined below or need to be removed for corridors.
- Cut a total of 35 conifers for down woody debris recruitment. These trees should be cut within 25 feet of the boundary tags for all type 4 streams, and should be of a similar diameter as other cut and yarded trees. These trees should be felled toward the stream channel where feasible and should be proportionally distributed across all type 4 streams.

Unit 2:

- Leave 105 to 110 tpa across entire unit with an average spacing of approximately 20 feet by 20 feet.
- Leave all conifers greater than 16 inches dbh, unless the trees are severely deformed as defined below or need to be removed for corridors.
- Cut a total of 135 conifers for down woody debris recruitment. These trees should be cut within 25 feet of the boundary tags for all type 4 streams, and should be of a similar diameter as other cut and yarded trees. These trees should be felled toward the stream channel where feasible and should be proportionally distributed across all type 4 streams.

All Units:

- Leave all western red cedar.
- If no conifers exist, hardwood species must be used to fulfill the spacing requirements. If conifers do exist, remove all hardwoods.
- Openings created by felling trees shall not exceed 30 feet between leave trees. If openings in the stand exceed this distance, sufficient trees shall be left on the perimeter of the opening to maintain the appropriate trees per acre.

Leave Tree Definition

Leave trees in the unit will be selected by comparing their characteristics with other trees in the stand. Leave trees will be the best trees from the largest diameter classes available and evenly distributed over the landscape.

Preferred leave tree species in order of preference are:

- 1. Western Red Cedar (no cut except for corridors)
- 2. Douglas-fir
- 3. Western Hemlock
- 4. Pacific Silver Fir
- 5. Big Leaf Maple

Best tree definition is having the following characteristics:

- Fullest and most vigorous crowns
- Free of disease, major defect and damage
- Best form: tallest tree, straightest boles, and smallest limb diameters

Deformed tree:

A tree that has forked tops, broken tops, or severe cat faces (bark removed on more than half the circumference of the tree).

Ground-based Yarding Corridors:

Corridors are limited to 14 feet wide (including rub trees) and no less than 75 feet apart as measured from the center of the corridor. Where possible, corridors should be located in a manner to minimize the damage to or removal of leave trees.

Cable Yarding Corridors:

Corridors are limited to 12 feet wide (including rub trees) and no less than 100 feet apart as measured from the center of the corridor. Where possible, corridors should be located in a manner to minimize the damage to or removal of leave trees. Landing will be located to provide for parallel yarding corridors whenever possible. When radial yarding corridors are required from a central landing, the distance between yarding corridors must be no closer than 100 feet where the corridor leaves the unit as measured from the center of the corridor.

Compliance:

A 1/20 acre fixed radius plot (26.3 feet) will also be measured to determine trees per acre. The number of trees in a plot will be multiplied by 20 to determine the trees per acre for that plot. The average of all plots in a unit will determine the trees per acre for that unit. Only trees greater than or equal to 6.5" DBH will be measured.

Unit divisions for assessment of damage: Per contract clauses H-012 and D-040.

Unit 1 Three compartments are delineated for assessment of damage. These are marked on the supplemental map to the Contract Administrator and labeled as 1A, 1B, and 1C.

Unit 2 Three compartments are delineated for assessment of damage. These are marked on the supplemental map to the Contract Administrator and labeled as 2A, 2B, and 2C.

Certification of Fallers and Yarder Operators (additional requirements beyond those outlined in the H-011)

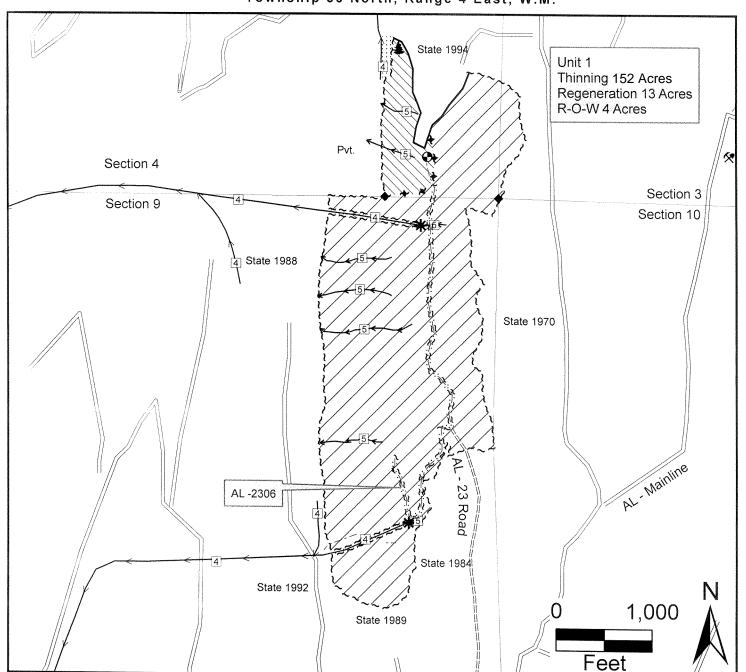
The contract administrator and faller/harvest operator will jointly review the take tree selection criteria as outlined in Schedule B of the sale contract. In conjunction with the Contract administrator, the faller/ harvest operator will mark a designated area as a test plot within the sale area boundary. Satisfactory thinning of the test plot completes the certification process. Certifications will be issued to individuals when they demonstrate to the Contract administrator their ability to perform within the requirements set forth in the contract.

SALE NAME: Sherwood Imii AGREEMENT NO: 30-079551 01 - Forest Transfer

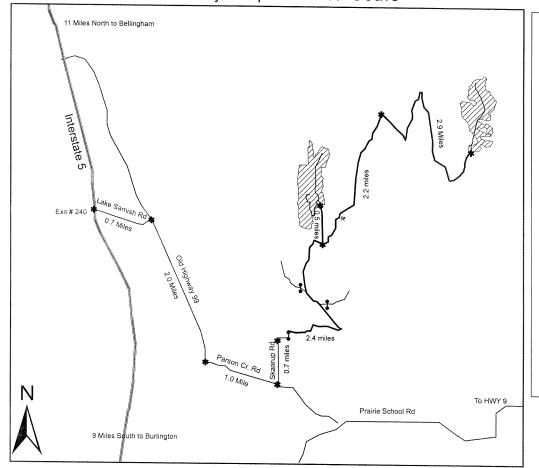
04 - Agricultural

REGION: Northwest COUNTY(S): Skagit

Township 36 North, Range 4 East, W.M.



Vicinity Map - Not to Scale





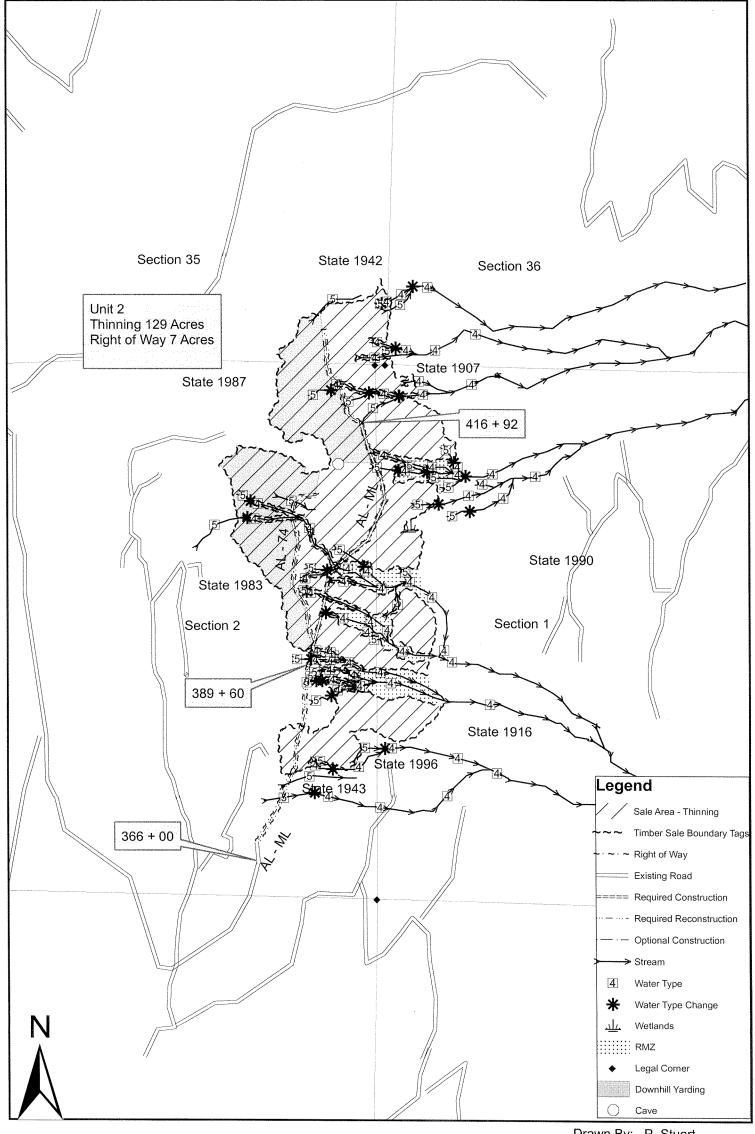
Drawn By: P. Stuart

November 30th, 2006 Date:

1" = 1000' Scale: Elevation: 1300 - 1600'

SALE NAME: Sherwood Thin AGREEMENT NO:30-079551
TRUST(S): 01 - Forest Transfer O4 - Agricultural Township 36 North, Range 4 East, W.M.
Township 37 North, Range 4 East, W.M.

REGION: COUNTY(S): Northwest Skagit



Drawn By: P. Stuart Date: February 23, 2007 Elevation: 2400 - 3200 ft.

1,000 0

Feet

TIMBER NOTICE OF SALE

Natural Resources

SALE NAME: DEER PEAK PC **AGREEMENT NO**: 30-080512

AUCTION: January 28, 2008 starting at 10:00 a.m., **COUNTY:** Skagit

Northwest Region Office, Sedro Woolley, WA

SALE LOCATION: Sale located approximately 13 miles northeast of Arlington

PRODUCTS SOLD

AND SALE AREA: All timber designated for removal as described in Schedule B bounded by white timber

sale boundary tags, the BD-55 Road, the BD-5503 Road, and property lines, except trees marked with yellow paint on the bole and root collar, and dead and downed cedar, in Unit #1. All timber designated for removal as described in Schedule B bounded by white timber sale boundary tags, the BD-55 Road, and property lines, except trees marked with yellow paint on the bole and root collar, and dead and downed cedar, in Unit #2. All timber bounded by orange right-of-way tags, except that title to the timber within the right-of-way boundary tags is not conveyed to the Purchaser unless the road segment is actually constructed. The above described products on part(s) of Sections 6 and 7 all in Township 33 North, Range 7 East, Sections 1 all in Township 33 North, Range 6 East,

W.M., containing 192 acres, more or less.

ESTIMATED SALE VOLUMES AND QUALITY:

	Avg I	Ring	Total	Total	Price	MBF by Grade
Species	DBH C	_	MBF	Tons	\$/Ton	1P 2P 3P SM 1S 2S 3S 4S UT
Hemlock	13	6	3,629	29,215	\$9.70	768 1,853 1,008
Red alder	12		246	1,812	\$80.00	50 80 116
Silver fir	18	6	146	990	\$9.70	60 70 16
Douglas fir	24	6	42	235	\$36.00	29 12 1
Red cedar	18		37	283	\$77.00	34 3
Sale Total			4,100	32,535		

MINIMUM BID: \$9.7/ton (est. value \$468,000.00) **BID METHOD:** Sealed Bids

PERFORMANCE

SECURITY: \$93,600.00 **SALE TYPE:** Tonnage Scale

EXPIRATION DATE: September 30, 2009 **ALLOCATION: Export Restricted**

BIDDABLE SPECIES: Silver fir, Hemlock combined.

BID DEPOSIT: \$46,800.00 or Bid Bond. Said deposit shall constitute an opening bid at the appraised

Cable; cable or shovel on slopes 25% or less. Falling and Yarding will not be permitted HARVEST METHOD:

> from November 1 to March 31 unless authorized in writing by the Contract Administrator (THIS PERTAINS TO GROUND-BASED EQUIPMENT ONLY) to reduce soil damage

and erosion.

ROADS: 44.54 stations of required construction. 19.30 stations of optional construction. 19.30

stations of road to be abandoned if built.

Development of an existing hardrock source (BR-4611 Hard Rock Pit) at milepost 1.1 of the BR-46 Road will involve clearing, stripping, drilling, shooting, and processing rock to generate approximately 1,887 cubic yards of riprap and approximately 7,290 cubic yards

of 3-inch-minus ballast rock. This rock is available at no cost on State.

Road construction, road abandonment, and the hauling of rock will not be permitted from November 1 to March 31 unless authorized in writing by the Contract Administrator to reduce soil damage and siltation. The hauling of forest products will not be permitted from November 1 to March 31 unless authorized in writing by the Contract Administrator to reduce soil damage and siltation.

ACREAGE DETERMINATION

CRUISE METHOD: Acres determined by GPS traverse. 192.7 acres gross. 1.1 acres deducted for existing

road. 191.6 acres net. Cruised using variable plot method. Expansion factor used is 54.45. Sighting height is 4.5 feet. Grid size plot spacing is 300 feet apart along the right of way in Units #1 CC and #2 CC and 500 X 200 feet in Units #1 PC and #2 PC. Plot ratio cruise count is Cruised All in Units #1 CC and #2 CC and Cruised All Take in Units #1 PC and #2 PC. 9 plots were taken in Unit #1 PC, 9 plots were taken in Unit #1 CC, 8 plots were taken in Unit #2 CC, and 31 plots taken in Unit #2 PC, for a total of 57 plots.

This sale is on lands certified under the Sustainable Forestry Initiative[®] program. www.aboutsfi.org



TIMBER NOTICE OF SALE

FEES: \$54,325.00 is due on day of sale. \$1.14 per ton is due upon removal. These are in

addition to the bid price.

SPECIAL REMARKS: (1) Intermediate supports may be necessary in Unit #2. (2) This sale requires the girdling of 93 trees, marked with double bands of yellow paint on the bole. (3) Utility price for P-

024 Clause is \$2.00 per Ton.

Schedule B Deer Peak PC Thinning Prescription

Unit 1:

- Cut all Hardwoods
- Cut WH 6 to 13 inches DBH
- Cut PSF 6 to 14 inches DBH
- An additional 945 trees may be removed from Unit 1. These additional trees must meet the following criteria: 1) must be western hemlock, 2) must be between 14" and 21" DBH, 3) must be double-stemmed trees where the double stem originates within the first 32' log. If trees that meet this criteria are removed from the corridors, they will not count toward the total number allowed for removal.

Unit 2:

- Cut all Hardwoods
- Cut WH 6 to 13 inches DBH
- Cut PSF 6 to 14 inches DBH
- An additional 1,304 trees may be removed from Unit 2. These additional trees must meet the following criteria: 1) must be western hemlock, 2) must be between 14" and 21" DBH, 3) must be double-stemmed trees where the double stem originates within the first 32' log. If trees that meet this criteria are removed from the corridors, they will not count toward the total number allowed for removal.

Special Thinning Conditions:

- In areas where thinning is not necessary, i.e., prescription is met, do not put in yarding corridors.
- If optional construction is not built, purchaser is not authorized to remove the right of way timber. This must be identified by the purchaser and agreed upon in advance by the Contract Administrator.
- The number of additional trees described above represents the maximum allowed. Operational constraints or other considerations may prohibit removal. Additional trees shall not be cut if their removal creates an opening greater than 40 feet between leave trees.
- Corridors must be pre-marked and approved by the Contract Administrator prior to falling.
- Additional trees that will be removed shall be pre-marked by the operator and approved by the Contract Administrator prior to falling. The cut stump of each tree 14" and above that is removed shall be tagged by the Purchaser with tags provided by the State. Corridors will not be approved until all additional trees tributary to each setting are marked and approved.

Cable corridors: Landings will be located to provide for parallel yarding corridors whenever possible. All corridors will be field located by the Purchaser and approved by the Contract Administrator prior to falling. Where possible, minimize the number of streams that will be crossed with each corridor. Removal of wood from corridors that cross multiple streams or that would require yarding parallel to streams within the 100' riparian management zone will not be approved. Corridors will be limited to 12-feet including rub trees. Corridors will be at least 100 feet apart when parallel as measured from the center of the corridors. When radial yarding corridors are necessary from a central landing, the distance between yarding corridors must be no closer than 100 feet where the corridor leaves the unit as measured from the center of the corridors. Where possible corridors should be located in a manner to minimize the damage to or removal of leave trees. When corridors are field located, only leave trees within 3 – 5 feet of the center of the corridor should be removed prior to yarding. Following completion of yarding of each corridor, rub trees within 6 feet of the center of the corridor may be felled and yarded to the landing. It is not required to remove all leave trees from the 12-foot corridor.

Ground-based corridors: Ground-based yarding corridors will be limited to 14 feet including rub trees and no less than 70 feet apart as measured from the center of each corridor. All corridors will be field located and approved by the Contract Administrator prior to falling. Where possible, corridors should be located in a manner to minimize the damage to or removal of leave trees. No ground-based yarding will take place on slopes greater than 25%. Ground-based yarding equipment and corridors are prohibited within 25' of the inner zone of the riparian management zone. Trees felled along the inner zone must be felled into the unit and not into the inner zone.

Compartments for assessment of damage Per contract clauses H-012 and D-040.

- A In Unit 1 from BD-5507 road south to unit boundary.
- B In Unit 1 from BD-5507 north to unit boundary.
- C In Unit 2 from BD-5509 south to unit boundary.
- D In Unit 2 from BD5509 north to unit boundary.

Down wood and snag recruitment: Trees marked with yellow bands have been designated for riparian habitat enhancement and are to treated as listed in the chart below:

	Girdle	Leave for future snag/down wood recruitment
	(double yellow bands)	(single yellow band)
Unit 1	24	94
Unit 2	69	185

Certification of Fallers and Yarder Operators (additional requirements beyond those outlined in H-011)

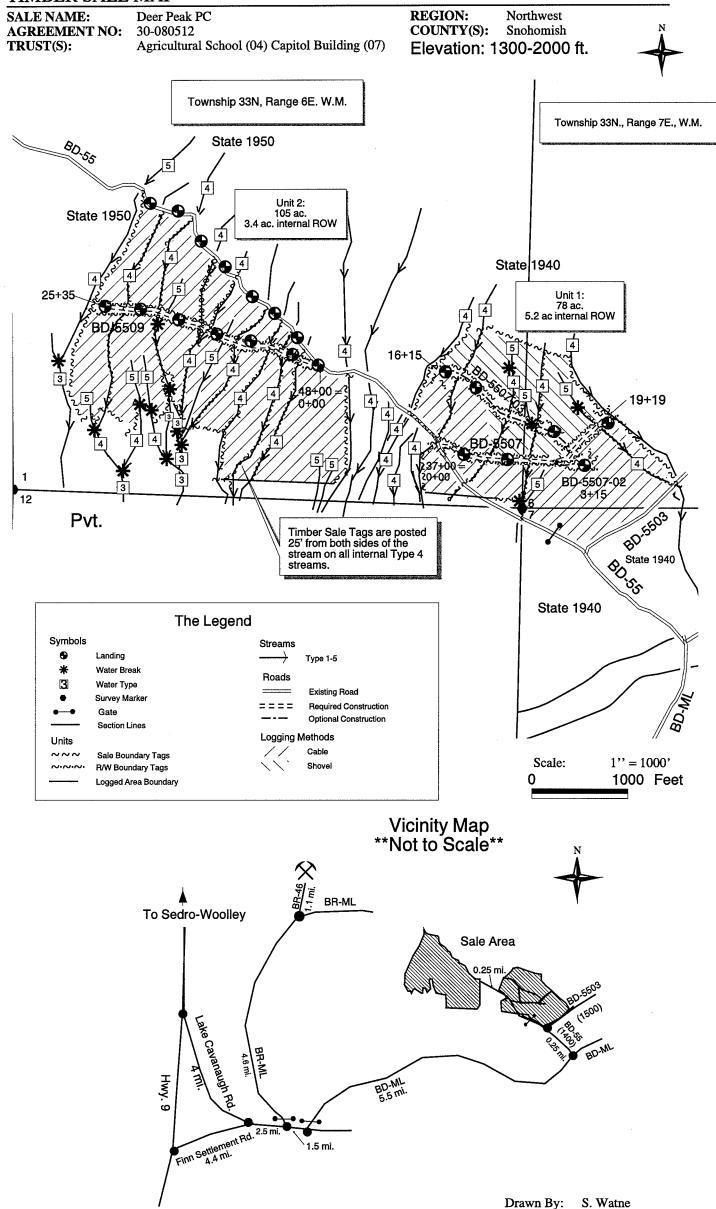
The Contract Administrator and faller/harvester operator will jointly review the take tree selection criteria as outlined in Schedule B of the sale contract.

In conjunction with the Contract Administrator, the faller/harvest operator will mark a designated area as a test plot within the sale area boundary. Satisfactory thinning of the test plot completes the certification process.

Certifications will be issued to individuals when they demonstrate to the Contract Administrator their ability to perform within the requirements set forth in the contract.

Permission to deviate in any manner from this prescription must be approved in writing by the Contract Administrator.

To Arlington



Date:

February 12, 2007

SALE NAME: FORTE AGREEMENT NO: 30-080822

AUCTION: January 28, 2008 starting at 10:00 a.m., COUNTY: Skagit

Northwest Region Office, Sedro Woolley, WA

SALE LOCATION: Sale located approximately 16 miles northeast of Arlington

PRODUCTS SOLD

AND SALE AREA: All timber bounded by white timber sale boundary tags and young stands, except trees

marked with blue paint on the bole and root collar, forest products tagged out by yellow leave tree area tags, and forest products tagged out by blue special management tags, in

Unit #1 (Unit #1 collectively labeled #1A, #1B, and #1C).

All timber bounded by white timber sale boundary tags, the BC-ML Road, the BC-42 Road, the BC-4210-15 Road, and young stands, except trees marked with blue paint on the bole and root collar, forest products tagged out by yellow leave tree area tags, in Unit

#2 (Unit #2 collectively labeled #2A, #2B, #2C and #2D).

All timber designated for removal as described in Schedule B. All timber bounded by orange right of way tags. The above described products on part(s) of Sections 29, 30, 31 and 32 all in Township 33 North, Range 7 East, W.M., containing 142 acres, more or

less.

ESTIMATED SALE VOLUMES AND QUALITY:

Avg Ring			Total	MBF by Grade									
Species	DBH Count		MBF		1P	2P	3P	SM	1S	2S	3S	4S	UT
Hemlock	15	6	2,404						1	,177	893	334	
Douglas fir	23	6	900					77		634	162	27	
Red alder	11		711							43	192	476	
Red cedar	14		646								498	148	
Sale Total			4,661										

MINIMUM BID: \$1,389,000.00 BID METHOD: Sealed Bids

PERFORMANCE

SECURITY: \$100,000.00 SALE TYPE: Lump Sum

EXPIRATION DATE: October 31, 2010 **ALLOCATION:** Export Restricted

BID DEPOSIT: \$138,900.00 or Bid Bond. Said deposit shall constitute an opening bid at the appraised

price.

HARVEST METHOD: Cable; cable or shovel on slopes 25% or less. Falling and Yarding will not be permitted

from November 1 to June 1 unless authorized in writing by the Contract Administrator (THIS PERTAINS TO GROUND-BASED EQUIPMENT ONLY) to reduce soil

damage and siltation.

ROADS: 11.63 stations of required reconstruction. 77.96 stations of optional construction. 18.94

stations of optional reconstruction. 96.90 stations of road to be abandoned if built.

Development of an existing hardrock Source (BC-2010) at milepost 0.95 of the BC-20 road will involve clearing, stripping, drilling, shooting, and processing rock to generate approximately 391 cubic yards of riprap and approximately 9,081 cubic yards of 3-inch-

minus ballast. This rock is available at no cost on State land.

Construction of a 35-foot span gravel decked log stringer bridge on the BC-37 road. Stringers for bridge construction shall come from within the timber sale boundaries.

Road construction, road reconstruction, road abandonment, and the hauling of rock will not be permitted from November 1 to March 31 unless authorized in writing by the Contract Administrator to reduce soil damage and siltation. The hauling of forest products will not be permitted from November 1 to March 31 unless authorized in writing by the Contract Administrator to reduce soil damage and siltation.

ACREAGE DETERMINATION

CRUISE METHOD: Acres determined by GPS traverse. 146.2 acres gross. 4.3 acres deducted for green tree

retention clumps. 141.9 acres net. Cruised using variable plot method. Expansion factor used is 40.00 in Unit # 1C WMZ; 54.45 in Units # 1A, 1B, 1C, and 2. Sighting height is 4.5 feet. Grid size plot spacing is 400 x 200 feet in Units # 1A, 1B, and 1C; 300x 300 in Units # 1C WMZ and 2. Plot ratio cruise count is 1:1 in Units #1B, 1C and 2; 1:2 in Unit #1A; and cruised all in 1C WMZ. 18 plots were taken in Unit #1A, 11 plots were taken

This sale is on lands certified under the Sustainable Forestry Initiative® program. www.aboutsfi.org



in Unit #1B, 4 plots were taken in Unit #1C, 6 plots were taken in Unit #1C WMZ, and 31 plots taken in Unit #2, for a total of 70 plots.

FEES: \$61,758.25 is due on day of sale. \$9.00 per MBF is due upon removal. These are in

addition to the bid price.

TIMBER NOTICE OF SALE

SPECIAL REMARKS: Timing restriction for marble murrelet will be implemented for harvesting and equipment

operation within 1/4 mile of Unit 1A i.e., no activities will be allowed one hour before and

two hours after dawn and dusk from April 1 through August 31.

Schedule B Forte WMZ Prescription

Unit1A WMZ:

Prescription is for area behind (east of) blue management tags.

Cutting prescription: Cut all RA

Cut WH 8-16" dbh.

- There are no marked trees to cut; follow prescription.
- Limit ground-based corridors to 14 feet wide, including rub trees and minimum of 75 feet apart.

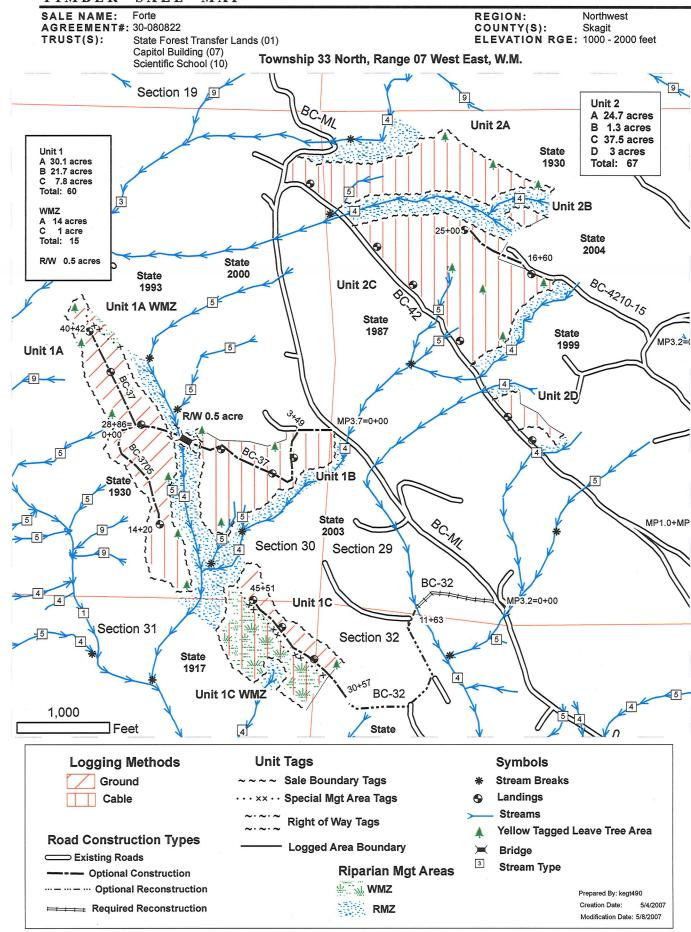
Unit 1C WMZ:

Prescription is for the area behind (west of) the blue management tags.

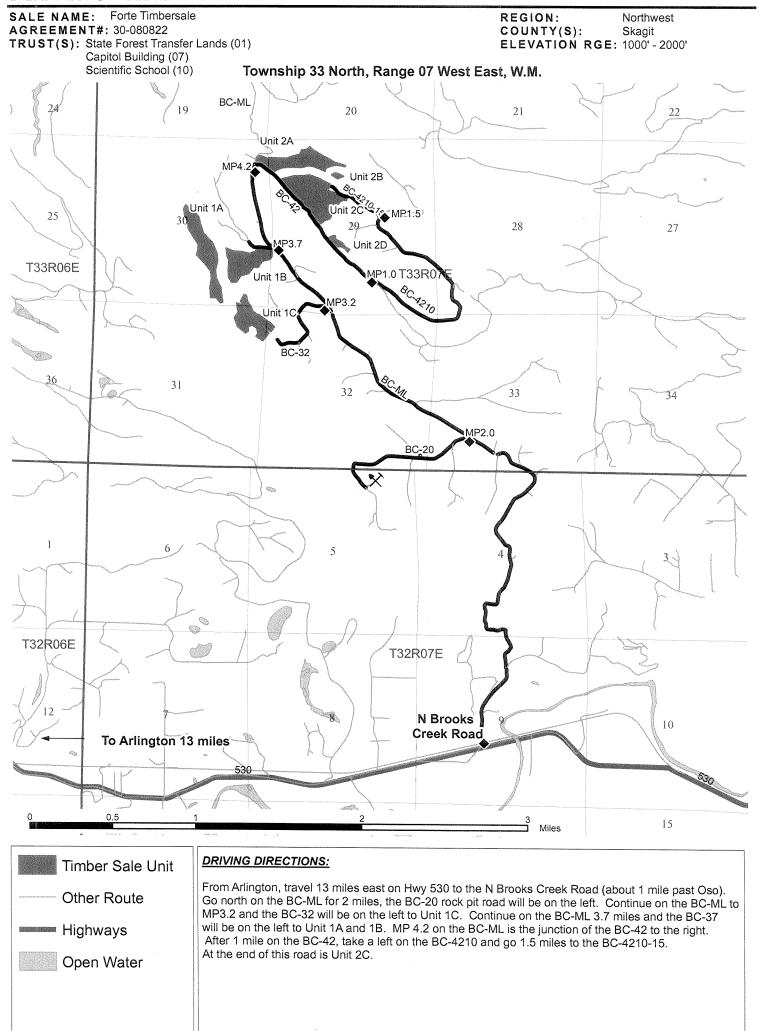
Cutting prescription:

Cut cable corridors a maximum of 12 feet wide, including rub trees. Cut all RA.

- There are no marked trees to cut; follow prescription.
- The corridors are estimated to be about 1.5 to 1.8 acres.



N



Prepared By: K. Egtvedt

Creation Date: 5/21/07

Modification Date: 5/21/07

SALE NAME: BLAIR DAY

AGREEMENT NO: 30-081065

AUCTION: January 28, 2008 starting at 10:00 a.m., COUNTY: Skagit

Northwest Region Office, Sedro Woolley, WA

SALE LOCATION: Sale located approximately 16 miles southeast of Sedro-Woolley

PRODUCTS SOLD

AND SALE AREA: All timber bounded by white timber sale boundary tags, LC-ML and LC-18 road, and

plantation edge, except dead and downed cedar stumps, logs and snags, trees marked with blue paint on the bole and root collar and forest products tagged out by yellow leave tree area tags on part(s) of Sections 34 all in Township 35 North, Range 6 East, W.M.,

containing 105 acres, more or less.

ESTIMATED SALE VOLUMES AND QUALITY:

	Avg]	Ring	Total	Total MBF by Grade									
Species	DBH C	ount	MBF		1P	2P	3P	SM	1 S	2S	3S	4S	UT
Douglas fir	15	8	1,173				93	242		424	281	133	
Red alder	15.4		1,075							443	255	377	
Hemlock	13.3	8	966							386	395	185	
Red cedar	14.7		658								530	128	
Maple	15.2		73							17		56	
Sale Total			3,945										

MINIMUM BID: \$1,372,000.00 BID METHOD: Sealed Bids

PERFORMANCE

SECURITY: \$100,000.00 SALE TYPE: Lump Sum

EXPIRATION DATE: September 30, 2009 **ALLOCATION:** Export Restricted

BID DEPOSIT: \$137,200.00 or Bid Bond. Said deposit shall constitute an opening bid at the appraised

price.

HARVEST METHOD: Cable; cable or shovel on slopes 25% or less. Ground Based Yarding will not be

permitted from November 1 to March 31 unless authorized in writing by the Contract Administrator (THIS PERTAINS TO GROUND-BASED EQUIPMENT ONLY) to

reduce soil damage and erosion.

ROADS: 60.10 stations of required construction. 78.60 stations of required reconstruction. 15.90

stations of existing road to be abandoned. 60.10 stations of road to be abandoned if built.

Development of an existing hardrock source at station 31.60 of the LC-05 Road and the LC-2706 hardrock pit will involve clearing, stripping, drilling, shooting, and processing rock to generate approximately 720 cubic yards of rip rap and approximately 2,640 cubic

yards of 3-inch-minus ballast. This rock is available at no cost on State land.

Road construction and the hauling of rock will not be permitted from November 1 to March 31 unless authorized in writing by the Contract Administrator to reduce soil damage and siltation. The hauling of forest products will not be permitted from November 1 to March 31 unless authorized in writing by the Contract Administrator to

reduce soil damage and siltation.

ACREAGE DETERMINATION

CRUISE METHOD: Acres determined by GPS traverse. 110.7 acres gross. 5.3 acres deducted for green tree

retention clumps. 105.4 acres net. Cruised using variable plot method. Expansion factor used is 54.45. Sighting height is 4.5 feet. Grid size plot spacing is 400 x 200 for all units. Plot ratio cruise count is 1:1 in Units #1 and #2. 46 plots were taken in Unit #1, 3 in

Unit#1-B, and 6 plots taken in Unit #2, for a total of 55 plots.

FEES: \$52,280.25 is due on day of sale. \$9.00 per MBF is due upon removal. These are in

addition to the bid price.

SPECIAL REMARKS: None.

TIMBER SALE MAP

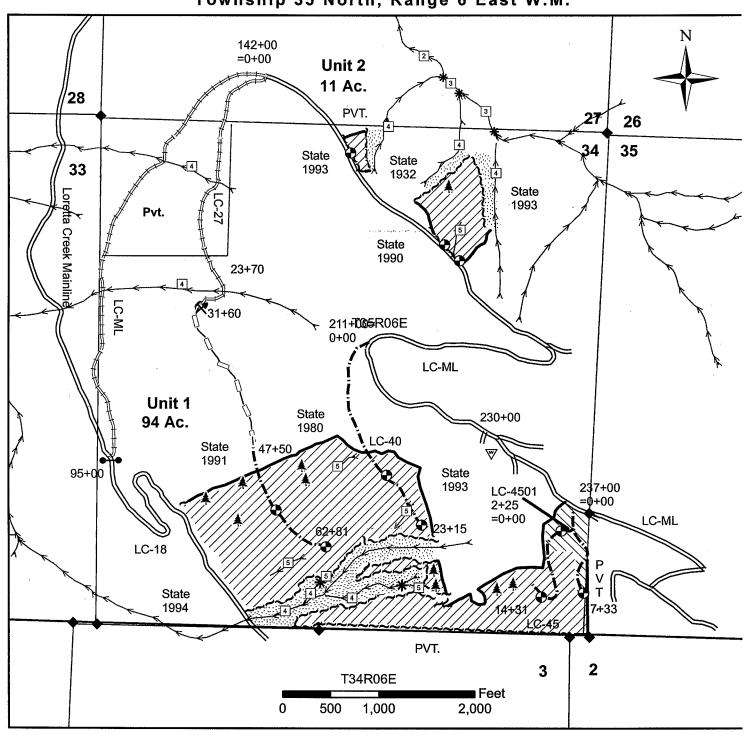
SALE NAME:

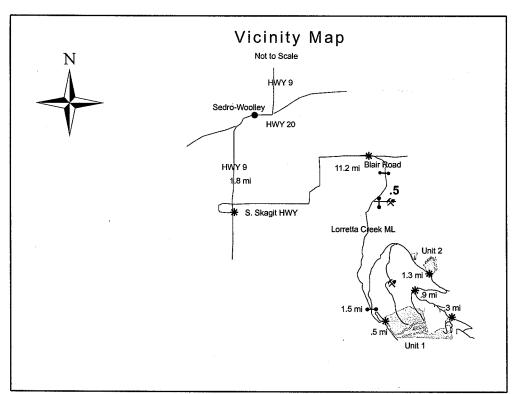
Blair Day

AGREEMENT NO: TRUST(S):

Township 35 North, Range 6 East W.M.

Northwest **REGION:** COUNTY(S): Skagit 30-81065 **ELEVATION: 800'-2000'** 01 Forest Board Transfer





Drawn By: Michael A. Heaney

Date: Scale: 06/18/2007 1" = 1000'

Legend

Sale Boundary tags Logged Area Boundary

Roads

Existing

Required Reconstruction **Optional Construction**

Optional Reconstruction

Streams



Logging Methods

Shovel /// Cable

Symbols

2 Water Type

Tagged Leave Tree Areas

Landing

Water Type Break

Survey Monument

Rock Pit Gate Waste Area SALE NAME: TRIPPING HARDWOOD AGREEMENT NO: 30-079554

AUCTION: January 28, 2008 starting at 10:00 a.m., COUNTY: Snohomish

Northwest Region Office, Sedro Woolley, WA

SALE LOCATION: Sale located approximately 5 miles northeast of Sultan

PRODUCTS SOLD AND SALE AREA:

All timber (also to include cedar salvage of dead and down cedar, cedar stumps and cedar logs, specifically located within 30 feet of each side of the centerline of the WF-36, WF-3602, WF-3602-03 roads) bounded by white timber sale boundary tags, blue special management tags and the WF-ML Road, except trees marked with blue paint on the bole and root collar, and all other cedar snags, down cedar logs, and cedar stumps, forest products tagged out by yellow leave tree area tags, and forest products tagged out by blue special management tags, in Unit #1.

All hardwood bounded by white timber sale boundary tags and white management unit tags, except for 2 bigleaf maple per acre marked with blue paint on the bole and root collar, in Unit RMU #1 and RMU #2.

All timber which has a blue special management tag and is marked with orange paint at the root collar located along the western and southern boundaries of Unit #1.

All timber which has a white management unit tag and is marked with orange paint at the root collar located along the eastern boundary of RMU #1.

All timber which has a white management unit tag and is marked with orange paint at the root collar located along the northern and eastern boundary of RMU #2. The above described products on part(s) of Sections 29 and 32 all in Township 28 North, Range 9 East, W.M., containing 56 acres, more or less.

ESTIMATED SALE VOLUMES AND QUALITY:

	Avg]	Ring	Total			Ν	IBF by	Grade	;			
Species	DBH C	ount	MBF	1P	2P	3P	SM	1S	2S	3S	4S	UT
Douglas fir	17	6	611						389	178	44	
Red alder	14		446						145	116	185	
Cottonwood	20		73	8				35	9		21	
Maple	15		57							29	28	
Hemlock	17	6	56						40	8	8	
Red cedar	18		38							36	2	
Sale Total			1,281									

MINIMUM BID: \$371,000.00 BID METHOD: Sealed Bids

PERFORMANCE

SECURITY: \$74,200.00 SALE TYPE: Lump Sum

EXPIRATION DATE: September 30, 2009 **ALLOCATION:** Export Restricted

BID DEPOSIT: \$37,100.00 or Bid Bond. Said deposit shall constitute an opening bid at the appraised

price.

HARVEST METHOD: Cable; cable or shovel on slopes 25% or less. Falling and Yarding will not be permitted

from November 1 to March 31 unless authorized in writing by the Contract Administrator (THIS PERTAINS TO GROUND-BASED EQUIPMENT ONLY) to reduce soil damage

and erosion.

ROADS: 19.27 stations of required construction. 1.00 stations of required reconstruction. 20.78

stations of optional construction. 20.78 stations of road to be abandoned if built.

Development of an existing hardrock source (WF-28 Hardrock Pit) at station 151.00 of the WF-ML road will involve clearing, stripping, drilling, shooting, and processing rock to generate approximately 35 cubic yards of riprap and approximately 3,205 cubic yards of 3-inch-minus ballast. This rock is available at no cost on State land in Section 31, Township 28 North, Range 9 East, W.M.

A gate and lock box has been fabricated at Indian Ridge Treatment Center near Arlington. Purchaser shall be required to transport and install the gate and lock box to the installation site.

This sale is on lands certified under the Sustainable Forestry Initiative® program. www.aboutsfi.org

TIMBER NOTICE OF SALE



Road construction, road reconstruction, road abandonment, and the hauling of rock will not be permitted from November 1 to March 31 unless authorized in writing by the Contract Administrator to reduce soil damage and siltation. The hauling of forest products will not be permitted from November 1 to March 31 unless authorized in writing by the Contract Administrator to reduce soil damage and siltation.

ACREAGE DETERMINATION

CRUISE METHOD: Acres determined by GPS traverse. 58.9 acres gross. 3.3 acres deducted for green tree

retention clumps. 55.6 acres net. Cruised using variable plot method. Expansion factor used is 54.45 on all species except RA and 40.00 for RA. Sighting height is 4.5 feet. Grid size plot spacing is 240 x 200 feet in Unit #1 and RMUs. Plot ratio cruise count is 1:1 in Unit #1 and cruised all in the RMUs. 48 plots were taken in Unit #1, and 3 plots taken in

the RMUs, for a total of 51 plots.

FEES: \$16,973.25 is due on day of sale. \$9.00 per MBF is due upon removal. These are in

addition to the bid price.

SPECIAL REMARKS: A property line between DNR, State Parks, and private property forms a boundary of this

sale. The last take trees on DNR land are demarcated with blue special management tags.

TIMBER SALE MAP Tripping Hardwood 30-079554 SALE NAME: **REGION:** Northwest AGREEMENT NO: COUNTY(S): ELEVATION: Snohomish TRUST(S): Forest Board Transfer (01) 440-800 feet Township 28 North, Range 09 East Sections 29 & 32 **State 2003** 29 30 **State 1998** 32 31 Unit # 1 52 Acres **State 1930 State 1993** RMU # 1 5 Net Acres Tripping Hardwood Timber Sale 56 Acres RMU # 2 2 Net Acres State Parks **State 2003** Private 1000 0 1000 Feet <u>31</u> 32 32 .egend Units ~~~~ Sale Boundary Tags White Management Unit Boundary Tags Vicinity Map Logged Area Boundary **Symbols** (Not to scale) 3 Water Type **Survey Monuments** Landing WF-29 Leave Tree Area Hardrock Rockpit Gate WF-ML Water Type Break Roads Required Construction **Existing Road** 2.7 mi. Optional Construction Designated Skid Trail **Logging Methods** 1.6 mi. Highway 2 to Sultan

Streams

WMZ

No Harvest RMZ

Type 1-5

Drawn By: **Aaron Fox** Date: June 26, 2006 Scale: 1" = 1000

32

SALE NAME: PORKCHOP AGREEMENT NO: 30-080582

AUCTION: January 28, 2008 starting at 10:00 a.m., COUNTY: Snohomish

Northwest Region Office, Sedro Woolley, WA

SALE LOCATION: Sale located approximately 14 miles south of Granite Falls

PRODUCTS SOLD

AND SALE AREA: All timber bounded by white timber sale boundary tags and blue special management area boundary tags, except trees within the areas tagged out and designated as WMZ or

RMZ on the timber sale map, trees marked with blue paint on the bole and root collar and

forest products tagged out by yellow leave tree area tags in Units 1 and 2.

All timber as described for removal in Schedule B located in the WMZ and RMZ areas

tagged out by blue special management tags within the Units 1 and 2.

All timber bounded by orange right of way tags. The above described products on part(s) of Sections 19, 20 and 21 all in Township 29 North, Range 8 East, W.M., containing 164

acres, more or less.

ESTIMATED SALE VOLUMES AND QUALITY:

	Avg I	Ring	Total			N	IBF by	Grade				
Species	DBH C	ount	MBF	1P	2P	3P	SM	1S	2S	3S	4S	UT
Hemlock	14	8	5,861					2	2,237	2,917	707	
Douglas fir	23	8	1,797				209		1,081	452	55	
White fir	21		1,095						785	272	38	
Red cedar	12		318							248	70	
Cottonwood	18		20						18		2	
Red alder	9		14								14	
Sale Total			9,105									

MINIMUM BID: \$1,746,000.00 BID METHOD: Sealed Bids

PERFORMANCE

SECURITY: \$100,000.00 SALE TYPE: Lump Sum

EXPIRATION DATE: September 30, 2010 **ALLOCATION:** Export Restricted

BID DEPOSIT: \$174,600.00 or Bid Bond. Said deposit shall constitute an opening bid at the appraised

price.

HARVEST METHOD: Cable and Ground based equipment. Cable; cable or shovel on slopes 25% or less.

Falling and Yarding will not be permitted from October 15 to May 1 unless authorized in

writing by the Contract Administrator.

ROADS: 113.55 stations of road construction. 48.48 stations of road reconstruction. 16.77

stations of temporary construction to be abandoned if built.

Rock for road construction will be taken from the existing CH-0101, CH-41 and the EK-6505-07 hard rock pits. Development will involve clearing, stripping, drilling, shooting,

and processing rock to generate approximately 388 cubic yards of rip rap and approximately 2,884 cubic yards of (bank run gravel, 3-inch-minus) ballast. This rock is

available at no cost on State lands.

Road construction, road reconstruction, and the hauling of rock will not be permitted from November 1 to March 31 unless authorized in writing by the Contract

Administrator. The hauling of forest products will not be permitted from November 1 to March 31 unless authorized in writing by the Contract Administrator to reduce soil

damage and siltation.

ACREAGE DETERMINATION

CRUISE METHOD:

Acres were determined by GPS and hand traverse in Units #1, #2, RMZ's, and WMZ's, and by hand traverse in right of ways. 169.4 acres gross. 4.7 acres were deducted for leave tree clumps, leaving 164.7 acres net. Sale was cruised using variable plot method. Expansion factor used was 54.45. Sighting height was 4.5 feet. Cruise intensity for Units #1 and #2 was 1:3, while all plots were cruised in the WMZ's. All western redcedar were cruised on each plot throughout the sale. Grid size plot spacing for the sale was 400 X 200. A minor boundary adjustment occurred on the RMZ buffer in Unit 2 in late October per direction from Forest Practices. This is estimated to have reduced the unit by approximately 1.1 acres. The volume and acreage has not been removed from the sale

This sale is on lands certified under the Sustainable Forestry Initiative[®] program. www.aboutsfi.org



TIMBER NOTICE OF SALE

volume and acreage listed above. An updated traverse map for this unit is available at the NW Region Office.

FEES:

(1) Purchaser shall furnish a check to the State made payable to City of Everett in the amount of \$5,963.00, on the day of sale for permit #55-081431. (2) \$81,958.25 is due on day of sale. \$9.00 per MBF is due upon removal. These are in addition to the bid

SPECIAL REMARKS: None.

Schedule B Porkchop WMZ & RMZ Thinning Prescription

Thinning Prescription; Unit #1

No RMZ thinning will occur as all RMZ buffers are no-harvest buffers. The WMZ thinning activity will be a "thinning from below" retaining the most dominant trees on the site. The residual basal area shall average 170 square feet. In any given area the basal area shall not be less than 150 square feet. Leave trees will be selected by comparing their characteristics with other trees in the stand. The best leave trees will have the following characteristics (in descending order of importance):

- 1) Free of disease, major defect and damage.
- 2) Largest diameters and greatest height.
- 3) Fullest and most vigorous crown.
- 4) Best form (tallest tree, straightest bole, smallest limb diameter).

The preferred species for retention (in descending order of preference) are as follows:

- 1) Douglas-fir
- 2) Western hemlock
- 3) Pacific Silver fir

Thinning Prescription; Unit #2

The WMZ thinning activity will be a "thinning from below" retaining the most dominant trees on the site. The residual basal area shall average 170 square feet. In any given area the basal area shall not be less than 150 square feet and not more than 180 square feet. Residual tree spacing shall be varied to preserve trees of good form and vigor with the largest diameter and height. All trees over 16 inches d.b.h. as measured 4.5 feet above the ground, Western red cedar and Sitka Spruce shall be left unless permission to cut is granted by the Contract Administrator. Leave trees will be selected by comparing their characteristics with other trees in the stand. The best leave trees will have the following characteristics (in descending order of importance):

- 1) Free of disease, major defect and damage.
- 2) Largest diameters and greatest height.
- 3) Fullest and most vigorous crown.
- 4) Best form (tallest tree, straightest bole, smallest limb diameter).

The preferred species for retention (in descending order of preference) are as follows:

- 1) Douglas-fir
- 2) Western hemlock
- 3) Pacific Silver fir

No western red cedar, or Sitka spruce shall be cut unless permission is granted by Contract Administrator for yarding corridors.

Riparian Management Zone (RMZ) special attributes:

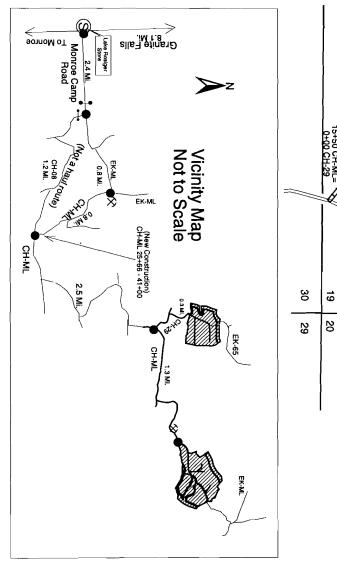
- Commercial thinning of RMZs shall follow the WMZ prescription as outlined above.
- No trees shall be harvested nor equipment be within 50 feet of the tagged boundary with the exception of designated road &/or tractor crossing locations.
- 3 trees per RMZ acre shall be selected from the first 25 to 50 feet outside the "No-harvest" 25-foot zone (marked with white "Timber Sale Boundary tags") and felled towards the typed water to serve as down wood (DW) as designated by the following table and 2 trees per RMZ acre shall be topped at no less than 20' or double-girdled:

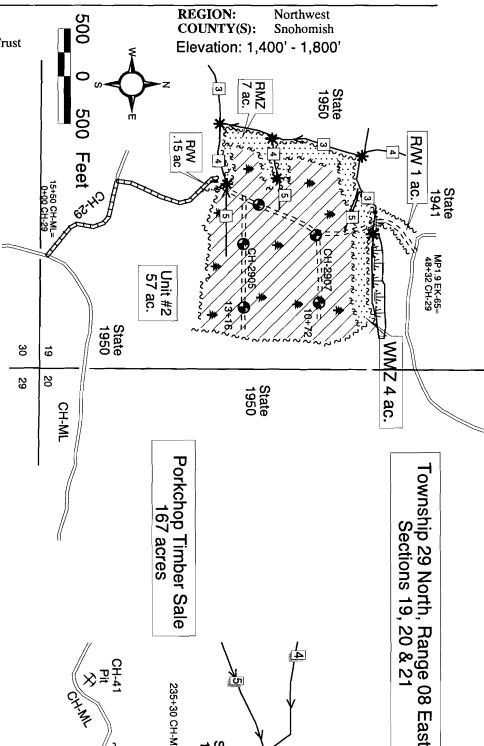
TREES TO BE FELLED FOR DOWN WOOD (DW)

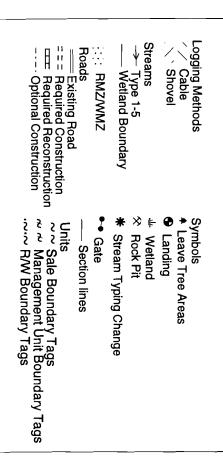
Stream	Average Distance	Acceptable	Preferred Species	DW DBH
Type	between Down Wood	Distance Range	as DW	Range
	Trees			
Type 3	50'	30 – 70'	 Douglas-fir Western hemlock 	12-16" DBH
Type 4	90'	60 – 120'	 Douglas-fir Western hemlock 	12-16" DBH

- DW trees shall not count towards the basal area per acre target.
- DW trees and snag retention are not required along the WMZ on the northern boundary.

TIMBER SALE MAP SALE NAME: Porkchop AGREEMENT NO: 30-80582 TRUST(S): 01 Forest Board Trust

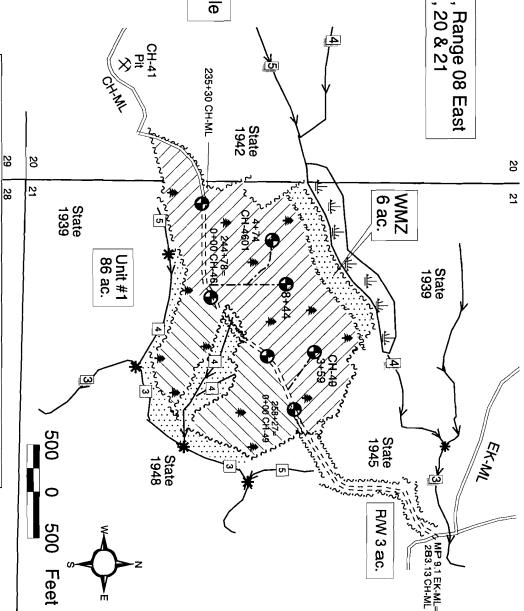






Drawn By: B. Date: Ju Scale: 1'

B. Bernhagen July 19, 2007 1" = 1000'



TIMBER NOTICE OF SALE

SALE NAME: WHITE CHANTERELLE AGREEMENT NO: 30-080885

WASHINGTON STATE DEPARTMENT OF **Natural Resources**

AUCTION: January 28, 2008 starting at 10:00 a.m., COUNTY: Whatcom

Northwest Region Office, Sedro Woolley, WA

SALE LOCATION: Sale located approximately 7 miles east of Bellingham

PRODUCTS SOLD

AND SALE AREA: All timber bounded by white timber sale tags and the CC-ML Road, except trees marked

with blue paint on the bole and root collar, cedar snags, cedar stumps, dead and down cedar logs, and forest products tagged out by yellow leave tree area tags. All timber bounded by orange right of way tags. The above described products on part(s) of Sections 3 and 4 all in Township 37 North, Range 4 East, W.M., containing 38 acres,

more or less.

ESTIMATED SALE VOLUMES AND QUALITY:

Avg I	Ring	Total	Total MBF by Grade									
DBH C	ount	MBF		1P	2P	3P	SM	1 S	2S	3S	4S	UT
17	6	672					41		326	240	65	
16		300							129	96	75	
17		112								80	32	
16		102							54	25	23	
13	6	83							11	46	26	
9		11									11	
		1,280										
	DBH C 17 16 17 16 13	16 17 16 13 6	DBH Count MBF 17 6 672 16 300 17 112 16 102 13 6 83 9 11	DBH Count MBF 17 6 672 16 300 17 112 16 102 13 6 83 9 11	DBH Count MBF 1P 17 6 672 16 300 17 112 16 102 13 6 83 9 11	DBH Count MBF 1P 2P 17 6 672 16 300 17 112 16 102 13 6 83 9 11	DBH Count MBF 1P 2P 3P 17 6 672 16 300 17 112 16 102 13 6 83 9 11	DBH Count MBF 1P 2P 3P SM 17 6 672 16 300 17 112 16 102 13 6 83 9 11	DBH Count MBF 1P 2P 3P SM 1S 17 6 672 16 300 17 112 16 102 13 6 83 9 11	DBH Count MBF 1P 2P 3P SM 1S 2S 17 6 672 41 326 16 300 129 17 112 54 13 6 83 11 9 11 11	DBH Count MBF 1P 2P 3P SM 1S 2S 3S 17 6 672 41 326 240 16 300 129 96 17 112 80 16 102 54 25 13 6 83 11 46 9 11 46 11 46	DBH Count MBF 1P 2P 3P SM 1S 2S 3S 4S 17 6 672 41 326 240 65 16 300 129 96 75 17 112 80 32 16 102 54 25 23 13 6 83 11 46 26 9 11 11 11 11

MINIMUM BID: \$438,000.00 BID METHOD: Sealed Bids

PERFORMANCE

SECURITY: \$87,600.00 SALE TYPE: Lump Sum

EXPIRATION DATE: September 30, 2008 **ALLOCATION:** Export Restricted

BID DEPOSIT: \$43,800.00 or Bid Bond. Said deposit shall constitute an opening bid at the appraised

price.

HARVEST METHOD: Cable; cable or shovel on slopes 25% or less. Falling and Yarding will not be permitted

from November 1 to March 31 unless authorized in writing by the Contract Administrator (THIS PERTAINS TO GROUND-BASED EQUIPMENT ONLY) to reduce soil damage

and erosion.

ROADS: 9.72 stations of required construction. 20.57 stations of optional construction. 20.57

stations of road to be abandoned if built.

Development of an existing gravel source (S-1100 Pit) at milepost 0.4 of the S-1100 road will involve processing rock to generate approximately 330 cubic yards of gravel surfacing. This rock is available at no cost on State land in Sec. 1, T39N, R5E, W.M. Activities at the pit between December 01 and February 15 may occur only during daylight hours from one hour after sunrise to one hour before sunset. This restriction is a condition of the Hatchery/Bear Creek Roost Bald Eagle Management Plan

Development of an existing hardrock (CC – 2001 Pit) source at milepost 0.1 of the CC-20 road will involve clearing, stripping, and processing rock to generate approximately 34 cubic yards of riprap and approximately 2383 cubic yards of 3-inch-minus ballast. This rock is available at no cost on State land in Sec. 19, T37N, R5E, W.M.

Road construction, road abandonment, and the hauling of rock will not be permitted from November 1 to March 31 unless authorized in writing by the Contract Administrator to reduce soil damage and siltation. The hauling of forest products will not be permitted from November 1 to March 31 unless authorized in writing by the Contract Administrator to reduce soil damage and siltation.

ACREAGE DETERMINATION

CRUISE METHOD: Acres determined by GPS, and compass and laser hand traverse. 38.4 acres gross. 0.7

acres deducted for green tree retention clumps. 37.7 acres net. Cruised using variable plot method. Expansion factor used is 54.45. Sighting height is 4.5 feet. Grid size plot spacing

is 200 x 150 feet in the Unit. Plot ratio cruise count is 1:1. 50 plots were taken.

FEES: \$16,960.00 is due on day of sale. \$9.00 per MBF is due upon removal. These are in

addition to the bid price.

This sale is on lands certified under the Sustainable Forestry Initiative® program. www.aboutsfi.org



TIMBER NOTICE OF SALE SPECIAL REMARKS: None.

SALE NAME: STRAITS VIEW BLOWDOWN 2007 AGREEMENT NO: 30-081452

AUCTION: January 30, 2008 starting at 10:00 a.m., COUNTY: Clallam

Olympic Region Office, Forks, WA

SALE LOCATION: Sale located approximately 14 miles south of Port Angeles, WA for Unit 1 and 8 miles

south of Port Angeles for Units 2 and 3

PRODUCTS SOLD

AND SALE AREA: All timber bounded by timber sale boundary tags, the PA-H-1000 Road, and a logged

area, except trees marked with blue paint in Unit #1; all timber bounded by timber sale boundary tags and the PA-F-1000 Road, except tree marked with blue paint in Unit #2; all orange marked take trees in Unit #3 on part(s) of Sections 29, 32 and 36 all in Township 30 North, Range 6 West, W.M., containing 9 acres, more or less.

ESTIMATED SALE VOLUMES AND QUALITY:

	Avg Ring	Total	Total	Price			N	∕IBF by	Grade				
Species	DBH Count	MBF	Tons	\$/Ton	1P	2P	3P	SM	1 S	2S	3S	4S	UT
Douglas fir	12.3	114	854	\$22.75						31	56	27	
Hemlock	11.1	107	937	\$22.75						13	62	32	
Red cedar	10.6	18	126	\$87.00						1	10	7	
Grand fir	19.7	2	19	\$22.75						1	1		
Red alder	15	2	24	\$52.00							1	1	
Sale Total		243	1,960										

MINIMUM BID: \$22.75/ton (est. value \$53,000.00) BID METHOD: Sealed Bids

PERFORMANCE

SECURITY: \$10,600.00 SALE TYPE: Tonnage Scale

EXPIRATION DATE: April 30, 2008 ALLOCATION: Export Restricted

BIDDABLE SPECIES: Hemlock, Grand fir, and Douglas fir combined.

BID DEPOSIT: \$5,300.00 or Bid Bond. Said deposit shall constitute an opening bid at the appraised

price.

HARVEST METHOD: Shovel or cable methods. Falling and Yarding will not be permitted from October 31 to

May 31 unless authorized in writing by the Contract Administrator. Falling within one tree length of the PA-H-1000 Road in Unit 1 will not be permitted on weekends, state

recognized holidays or after 4:30pm on weekdays.

ROADS: Purchaser maintenance on the PA-F-1000 and H-1000 Roads. Designated maintenance

on other roads used. The hauling of forest products will not be permitted from October

31 to May 31 unless authorized in writing by the Contract Administrator.

ACREAGE DETERMINATION

CRUISE METHOD: Sale area was 100% GPS'd.

FEES: \$3,220.00 is due on day of sale. \$1.12 per ton is due upon removal. These are in addition

to the bid price.

SPECIAL REMARKS: There are locked gates located on the PA-H-1000, at the junction of the PA-H-1000 and

Little River Road and at the junction of the PA-F-1000 and Baker Farm County Road.

Contact the Olympic Region's Dispatch Center to obtain a AA-1 key.

TIMBER SALE MAP

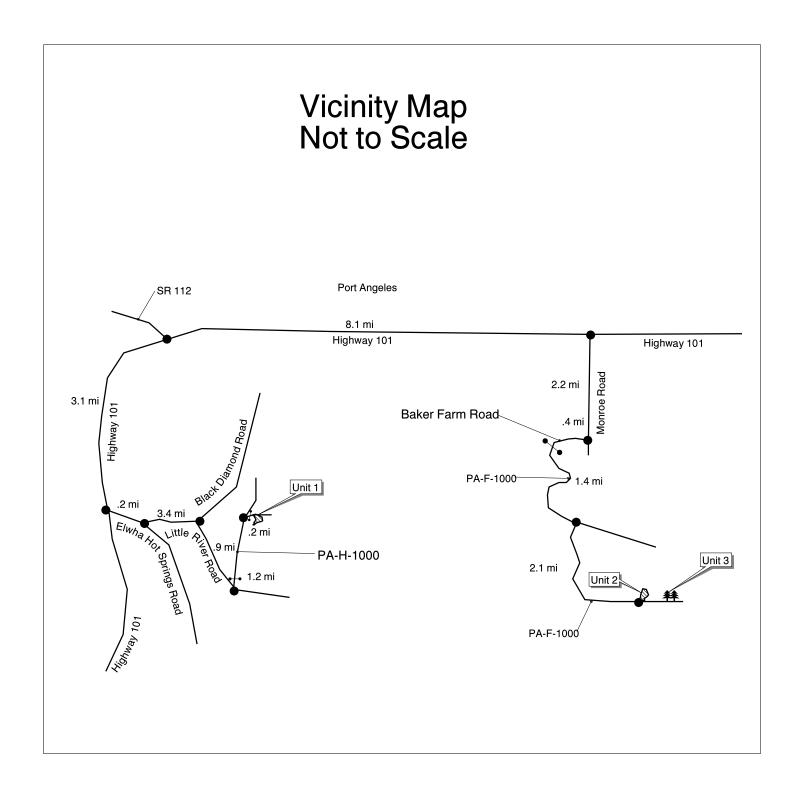
STRAITS VIEW BLOWDOWN 2007 30-081452 **SALE NAME: REGION:** Olympic AGREEMENT NO: **COUNTY(S):** Clallam TRUST(S): Forest Board Transfer/Common School Township 30N Range 6W, W.M. Legend Timber Sale Boundary Tags Shovel or Cable **Existing Road** Stream 3 Stream Type PA-H-1050 **Survey Monument** Orange Marked Take Trees PA-H-1000 PA-F-1000 Gate 32 33 Unit 1 4 acres All Surrounding Ownership Is State Land Unit 2 5 acres Unit 3 Marked Take Trees .1 acre Township 30N Range 6W, W.M. Logged 2003 35 36

Elevation: 2000 - 3000'

STRAITS VIEW BLOWDOWN 2007 30-081452 **SALE NAME:**

AGREEMENT NO:

TRUST(S): Forest Board Transfer/Common School **REGION:** Olympic **COUNTY(S):** Clallam



Drawn By: M. Helms October 10, 2007 Date:

Elevation: 2000-3000'

TIMBER NOTICE OF SALE

WASHINGTON STATE DEPARTMENT OF Natural Resources

SALE NAME: P-1600 BLOW **AGREEMENT NO**: 30-081570

AUCTION: January 30, 2008 starting at 10:00 a.m., COUNTY: Clallam

Olympic Region Office, Forks, WA

SALE LOCATION: Sale located approximately 6 miles west of Clallam Bay, WA

PRODUCTS SOLD

AND SALE AREA: All timber bounded by timber sale boundary tags, the P-1610 Road, and a logged area

except trees marked with pink paint in Unit #1; all timber bounded by special

management unit boundary tags, timber sale boundary tags, the P-1621 Road, and the P-1620 Road, except trees described in Schedule B in Unit #2; all downed timber bounded by timber sale boundary tags, special management unit boundary tags, and the P-1620N Road, except standing timber and trees marked with blue paint in Unit #3; 11 orange painted take trees outside the sale boundary adjacent to the southwest boundary of Unit #1 and 80 orange painted take trees outside the sale boundary adjacent to the south boundary of Unit #2 on part(s) of Sections 6 all in Township 31 North, Range 12 West, Sections 1 and 2 all in Township 31 North, Range 13 West, W.M., containing 90 acres,

more or less.

ESTIMATED SALE VOLUMES AND QUALITY:

	Avg I	Ring	Total	Total	MBF by Grade									
Species	DBH C	ount	MBF	\$/MBF		1P	2P	3P	SM	1S	2S	3S	4S	UT
Hemlock	19.2	8	2,787	\$56.50					100		1,429	1,036	223	
Douglas fir	21.1	8	409	\$151.00					1		258	124	26	
Red alder	14		9	\$388.00									9	
Red cedar	15		5	\$489.00								3	2	
Sale Total			3,210											

MINIMUM BID: \$56.5/MBF (est. value \$225,000.00) BID METHOD: Sealed Bids

PERFORMANCE

SECURITY: \$45,000.00 SALE TYPE: MBF Scale

EXPIRATION DATE: October 31, 2008 **ALLOCATION:** Export Restricted

BIDDABLE SPECIES: Hemlock

BID DEPOSIT: \$22,500.00 or Bid Bond. Said deposit shall constitute an opening bid at the appraised

price.

HARVEST METHOD: 90% cable and 10% ground based. Areas of the sale may require lateral yarding

capabilities and intermediate supports. Ground based will be limited to the ridge tops on ground less than 30% slope. Tracked equipment will be equivalent to a D-5 or less and must suspend one end of logs off ground while yarding to minimize soil disturbance. No rubber tired skidders will be allowed. Ground Based Yarding will not be permitted from November 1 to April 30 unless authorized in writing by the Contract Administrator.

ROADS: 8.55 stations of required reconstruction. 135.45 stations of optional pre-haul

maintenance. Rock hauling and road construction will not be permitted from November 1

to April 30 unless authorized in writing by the Contract Administrator.

ACREAGE DETERMINATION

CRUISE METHOD: Sale area was 100% GPS'd. Sale area was cruised using a variable plot sample with a

BAF of 62.50F on a 330 x 330 foot grid in Unit #1; a full plot sample

FEES: \$43,752.00 is due on day of sale. \$9.00 per MBF is due upon removal. These are in

addition to the bid price.

SPECIAL REMARKS: There is a locked gate located at the Mary Clark Pit - Contact the Olympic Region's

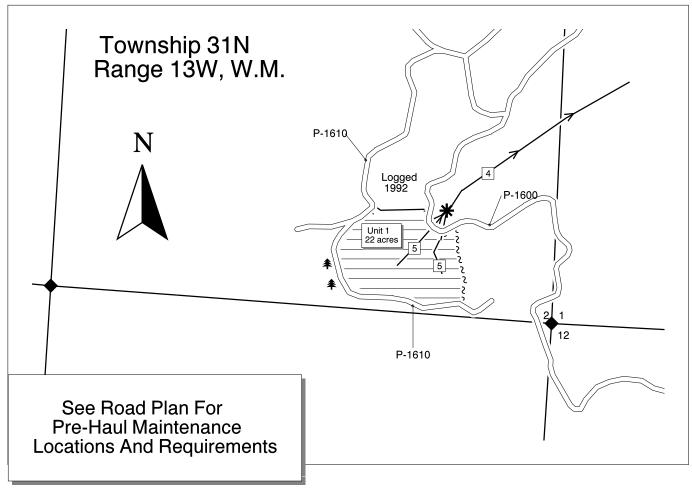
Dispatch Center to obtain a AA-1 key.

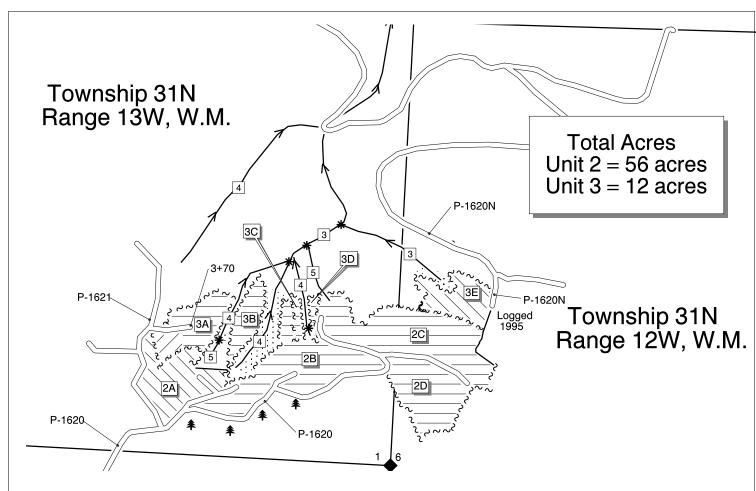
TIMBER SALE MAP

SALE NAME: P-1600 BLOW AGREEMENT NO: 30-081570

TRUST(S): Forest Board Transfer

REGION: Olympic **COUNTY(S):** Clallam



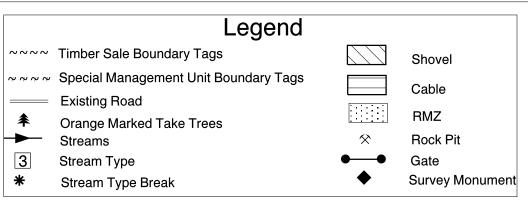


Map 1 of 2

Drawn By: M. Helms
Date: October 12, 2007
Scale: 1'' = 1000'

500 0 500 Feet

Elevation: 0 - 500'



SALE NAME: PICK UP STICKS BLOWDOWN AGREEMENT NO: 30-081521

AUCTION: January 29, 2008 starting at 10:00 a.m., COUNTY: Pierce

South Puget Sound Region Office, Enumclaw, WA

SALE LOCATION: Sale located approximately 7 miles northeast of Elbe

PRODUCTS SOLD

AND SALE AREA: All timber bounded by white timber sale boundary tags, and logged areas, except those

trees marked with blue paint, on part(s) of Sections 9, 10 and 15 all in Township 15

North, Range 5 East, W.M., containing 18 acres, more or less.

ESTIMATED SALE VOLUMES AND QUALITY:

	Avg Ring	Total Total	MBF by Grade								
Species	DBH Count	MBF \$/MBF	1P	2P	3P	SM	1 S	2S	3 S	4S	UT
Hemlock	15.5	547 \$167.00				9		286	216	36	
Douglas fir	16.2	194 \$264.00				4		122	54	14	
Silver fir	17.7	7 \$166.00				2		1	4		
Red cedar	35	3 \$511.00							3		
Sale Total		751									

MINIMUM BID: \$167/MBF (est. value \$144,000.00) BID METHOD: Sealed Bids

PERFORMANCE

SECURITY: \$28,800.00 SALE TYPE: MBF Scale

EXPIRATION DATE: August 31, 2008 **ALLOCATION:** Export Restricted

BIDDABLE SPECIES: Hemlock

BID DEPOSIT: \$14,400.00 or Bid Bond. Said deposit shall constitute an opening bid at the appraised

price.

HARVEST METHOD: Ground based equipment on slopes 40 percent and less; may require winching trees from

steeper ground onto ground less than or equal to 40 percent. Cable equipment on slopes greater than 40 percent. Ground based yarding may be restricted during wet weather conditions if excessive rutting occurs in the opinion of the Contract Administrator. If Purchaser elects to shovel log, shovel logging shall be in accordance with the Shovel Logging Specifications as identified in Schedule A, which is part of this contract.

ROADS: 9.25 stations of optional construction. 4.65 stations of abandonment, if constructed.

Cross section designs are available at the South Puget Sound Region office upon request. Purchaser maintenance on the 62 Road and Spur 20. Designated maintenance on all other roads used. Road construction will not be permitted from January 1 to May 31 unless authorized in writing by the Contract Administrator, nor at all on weekends or state recognized holidays unless approved in writing by the Contract Administrator. The hauling of forest products will not be permitted from January 1 to May 31 unless authorized in writing by the Contract Administrator, nor at all on weekends or state recognized holidays unless approved in writing by the Contract Administrator.

ACREAGE DETERMINATION

CRUISE METHOD: Acreage was determined by traversing boundaries with a GPS. Unit was cruised using a

variable plot sample with a BAF of 54.45.

FEES: \$9,951.00 is due on day of sale. \$9.00 per MBF is due upon removal. These are in

addition to the bid price.

SPECIAL REMARKS: This is a blowdown sale. Only blown down trees will be taken; all standing green trees,

and hard snags will be retained where they are not posing a risk to the safety of the harvesting operations. These trees will be retained either individually or in clumps, depending on the arrangement of the standing trees and snags. Additionally, two down trees per acre, with a minimum DBH of 12", will be retained as wildlife trees, for a total

of 36 trees, scattered evenly throughout the blowdown area.

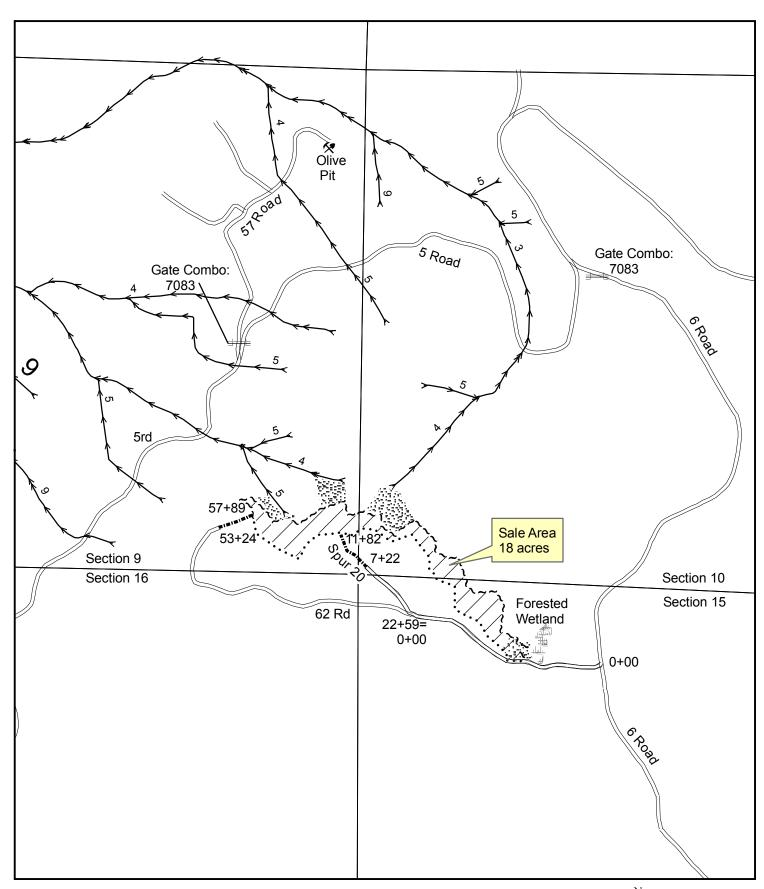
Pick Up Sticks Blowdown Agreement No. 30-081521 SALE NAME: AGREEMENT NO: TRUST(S):

State Forest Board Transfer (01), CEP & RI (06)

MAP 1 OF 2 TOWNSHIP 15 NORTH, RANGE 5 EAST, W.M. REGION: COUNTY(S):

South Puget Sound

Pierce



Legend

White Timber Sale Boundary Tags

Logged Area Boundary

Existing Road

New Construction

Stream with water type

Sale Area



RMZ/WMZ

Wetland

Ø Rock Pit

Gate 10' Contours



Drawn By: M. Bell

August 01, 2007 Date: 1" = 1000' Scale:

3250 ft. Elevation:

500

1,000

2,000

3,000 Feet SALE NAME: AGREEMENT NO: TRUST(S): Pick Up Sticks Blowdown

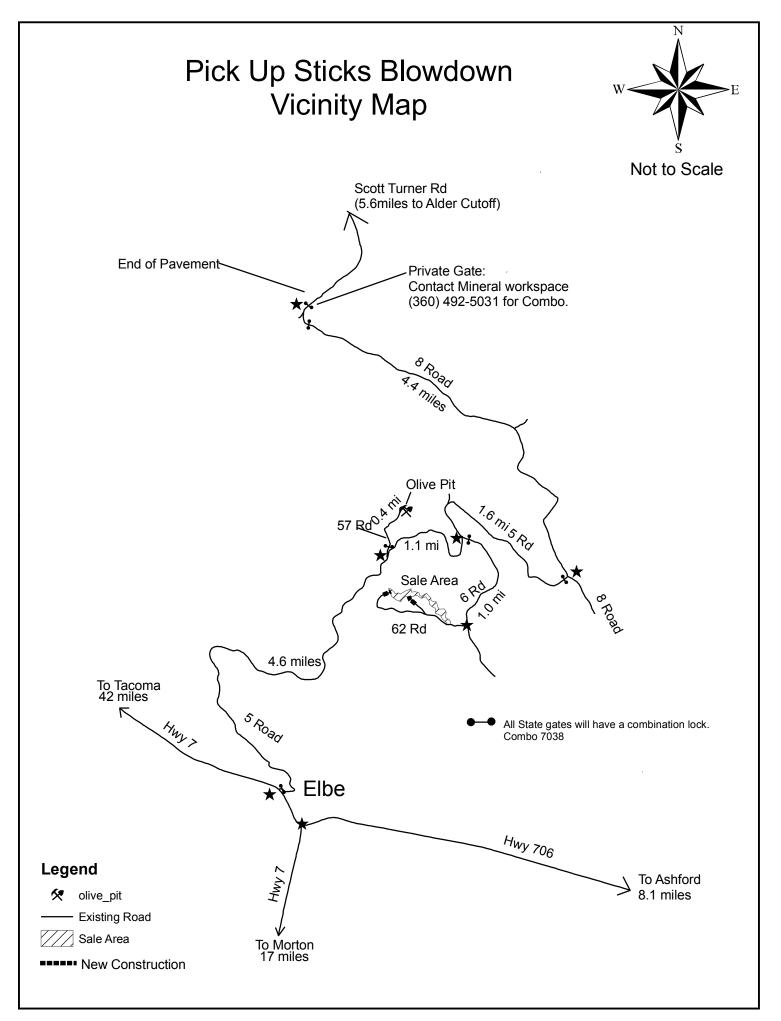
Agreement No. 30-081521

State Forest Board Transfer (01), CEP & RI (06)

REGION: COUNTY(S): South Puget Sound

Pierce

MAP 2 OF 2



Drawn By: M. Bell

August 01, 2007 Date: Scale:

No Scale

SALE NAME: SCOTTY **AGREEMENT NO**: 30-081025

AUCTION: January 28, 2008 starting at 10:00 a.m., **COUNTY:** Snohomish

Northwest Region Office, Sedro Woolley, WA

SALE LOCATION: Sale located approximately 4 miles southeast of Granite Falls

PRODUCTS SOLD

AND SALE AREA: All timber (which shall include cedar snags, logs and stumps) bounded by white timber

sale tags, property lines and orange right of way tags, except forest products tagged out by yellow leave tree tags on part(s) of Sections 22 all in Township 30 North, Range 7

East, W.M., containing 6 acres, more or less.

ESTIMATED SALE VOLUMES AND QUALITY:

	Avg I	Ring	Total	Total MBF by Grade									
Species	DBH Count		MBF		1P	2P	3P	SM	1S	2S	3S	4S	UT
Douglas fir	26	8	296					87		144	55	10	
Hemlock	16	8	154							73	66	15	
Red cedar	12		5								4	1	
Red alder	13		1									1	
Maple	17		1								1		
Sale Total			457										

MINIMUM BID: \$121,000.00 **BID METHOD:** Sealed Bids

PERFORMANCE

\$24,200.00 SALE TYPE: **SECURITY:** Lump Sum

ALLOCATION: Export Restricted EXPIRATION DATE: August 31, 2008

BID DEPOSIT: \$12,100.00 or Bid Bond. Said deposit shall constitute an opening bid at the appraised

price.

HARVEST METHOD: Cable; cable or shovel on slopes 25% or less. Falling and Yarding will not be permitted

from November 1 to March 31 unless authorized in writing by the Contract

Administrator(THIS PERTAINS TO GROUND-BASED EQUIPMENT ONLY) to

reduce soil damage and erosion.

ROADS: 2.07 stations of optional construction. 2.07 stations of road to be abandoned if built.

> Use of existing stockpiles of 3-inch-minus ballast and riprap from an existing hardrock source (SZ-03 Hardrock Pit) at milepost 0.3 of the SZ-ML Road. This rock is available

at no cost on State land.

Road construction, road abandonment, and the hauling of rock will not be permitted from November 1 to March 31 unless authorized in writing by the Contract Administrator to reduce soil damage and siltation. The hauling of forest products will not be permitted from November 1 to March 31 unless authorized in writing by the Contract Administrator

to reduce soil damage and siltation.

ACREAGE DETERMINATION

CRUISE METHOD: Acres determined by GPS traverse. 10.0 acres gross. 3.7 acres deducted for WMZ buffer.

6.3 acres net. Cruised using ITS method. Sighting height is 4.5 feet.

FEES: \$6,055.25 is due on day of sale. \$9.00 per MBF is due upon removal. These are in

addition to the bid price.

SPECIAL REMARKS: A wetland management zone (WMZ) is located in the east part of the sale. No trees in

the WMZ are to be harvested.

TIMBER SALE MAP **SALE NAME:** Scotty 30-081025 **REGION:** Northwet AGREEMENT NO: COUNTY(S): Snohomish ELEVATION: 700-900 Feet TRUST(S): 01 Forest Board Transfer N Township 30 North Range Q7 East Section 22 Harvest Area=6 Acres Approximately: **Unit 5.7** R/W 0.6 State SZ-03 Hardrock Pit **Private 1980** Private. 1980 2+07 Private 1930 Sec. 22 Sec. 21 R/W Sec. 28 Sec. 27 **Private Sand** & Gravel Pit 1000 0 1000 Feet Legend Roads Existing Road ---- Optional Construction - Wetland Boundary ─ Wetland Vicinity Map ::::: WMZ Not To Scale **Units** ~~~ Sale Boundary Tags ~~~ R/W Boundary Tags Logged Area Boundary **Granite Falls** | | | Sale Area 1.9 Miles Westel Lake Road ☆ Rock Pit Landing **Leave Tree Area SZ-03** Hardrock Pit/ Sale Area 0.8 Mile Sand/Gravel Private Pit 0.2 Mile Drawn By: G. Anderson July 26, 2007 Date: Scale: 1" = 1000

TIMBER NOTICE OF SALE

Natural Resources

SALE NAME: Berry View Salvage PC **AGREEMENT NO**: 30-081066

AUCTION: January 28, 2008 starting at 10:00 a.m., **COUNTY:** Snohomish

Northwest Region Office, Sedro Woolley, WA

SALE LOCATION: Sale located approximately 11 miles by road, northeast of Arlington

PRODUCTS SOLD

AND SALE AREA: All timber as described for removal in Schedule B bounded by white timber sale tags,

existing road and young stands, except cedar snags/existing previously downed cedar logs on part(s) of Sections 7 all in Township 32 North, Range 6 East, W.M., containing

28 acres, more or less.

ESTIMATED SALE VOLUMES AND QUALITY:

MBF by Grade Avg Ring Total Total DBH Count MBF \$/MBF UT 1P 2P 1S **3S 4S** Species 3P SM2S176 \$205.00 Douglas fir 16 6 77 78 21 Hemlock 14 18 \$126.00 11 6 1 Sale Total 194

MINIMUM BID: \$205/MBF (est. value \$38,000.00) **BID METHOD:** Sealed Bids

PERFORMANCE

SECURITY: \$7,600.00 **SALE TYPE:** MBF Scale

EXPIRATION DATE: August 1, 2008 **ALLOCATION: Export Restricted**

BIDDABLE SPECIES: Douglas fir

BID DEPOSIT: \$3,800.00 or Bid Bond. Said deposit shall constitute an opening bid at the appraised

price.

HARVEST METHOD: Cable; cable or shovel on slopes less than 35%. Falling and Yarding will not be

permitted from November 1 to March 31 unless authorized in writing by the Contract Administrator (THIS PERTAINS TO GROUND-BASED EQUIPMENT ONLY) to reduce soil damage and erosion. Cutting and yarding will not be permitted during the bark slippage season unless authorized in writing by the Contract Administrator. This season is estimated to run from April 1 to July 15 but will vary depending on weather conditions. If permission is granted to operate during the bark slippage season the purchaser will be required to provide a plan outlining mitigation measures.

ROADS: No Road Plan. See Contract Schedule R: Road Maintenance Specifications. The hauling

of forest products will not be permitted from November 1 to March 31 unless authorized

in writing by the Contract Administrator to reduce soil damage and erosion.

ACREAGE DETERMINATION

CRUISE METHOD: Acres determined by photo delineation. 28 acres net. Cruised using variable plot method.

Expansion factor used is 40.00. Sighting height is 4.5 feet. Grid size plot spacing is 100

apart. Plot ratio cruise count is cruised all. 10 plots were taken.

FEES: \$2,570.50 is due on day of sale. \$9.00 per MBF is due upon removal. These are in

addition to the bid price.

SPECIAL REMARKS: Utility price for P-021 Clause is \$20.00 per MBF.

Schedule B **Berry View Salvage PC Prescription**

All hardwoods, all downed, preexisting damaged (as defined in H-012 clause), and leaning (greater than 20 degrees) conifer (prior to commencement of operations) and snags within the sale area, as approved by the Contract Administrator, or as additionally approved by the Contract Administrator.

YARDING REQUIREMENTS:

Minimum front end suspension.

Cable corridors:

Corridors will be limited to 14-feet including rub trees. Corridors will be at least 100 feet apart when measured from the center of the corridors. When radial yarding corridors are required from a central landing, the distance between yarding corridors must be no closer than 100 feet where the corridor leaves the unit as measured from the center of the corridors. Where possible, corridors should be located in a manner to minimize the damage to or removal of leave trees. When corridors are field located, only leave trees within 6 feet of the center of the corridor should be removed prior to yarding. Following completion of yarding of each corridor, rub trees within 8 feet of the center of the corridor may be felled and yarded to the landing. It is not required to remove all leave trees from the 14-foot corridor.

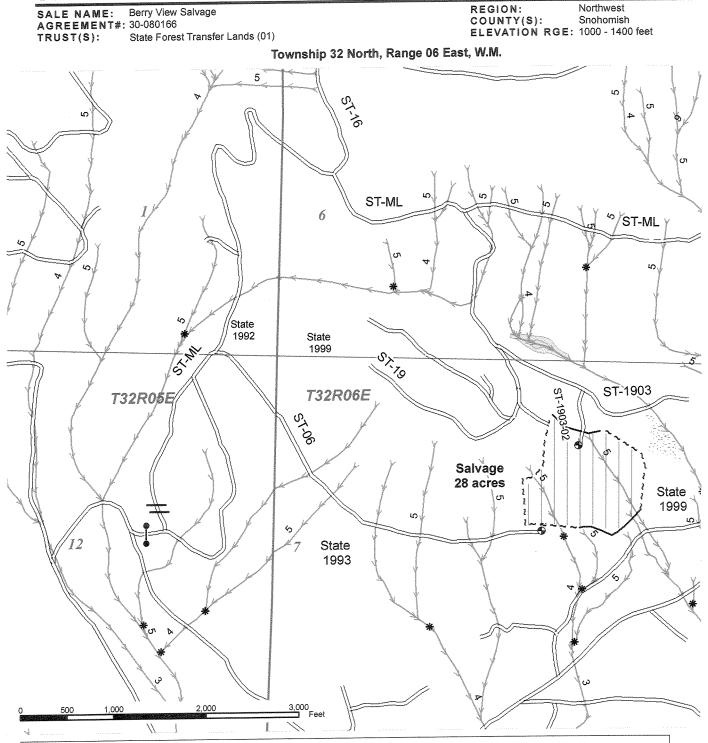
Use old corridors from Vale View Thinning where possible.

Ground yarding corridors:

Corridors are limited to 14 feet wide (including rub trees) and no less than 70 feet apart as measured from the center of the corridor. Where possible, corridors should be located in a manner to minimize the damage to or removal of leave trees. No ground yarding will take place on slopes greater than 35%.

State Forest Transfer Lands (01)

REGION: Northwest
COUNTY(S): Snohomish
ELEVATION RGE: 1000 - 1400 feet



Unit Tags

Logging Methods

Sale Area

~~~~ Timbersale Tags

**Plantation Boundary** 

Riparian Mgt Areas

RMZ

**Road Construction Types** 

Existing Roads

**Symbols** 

Stream Breaks

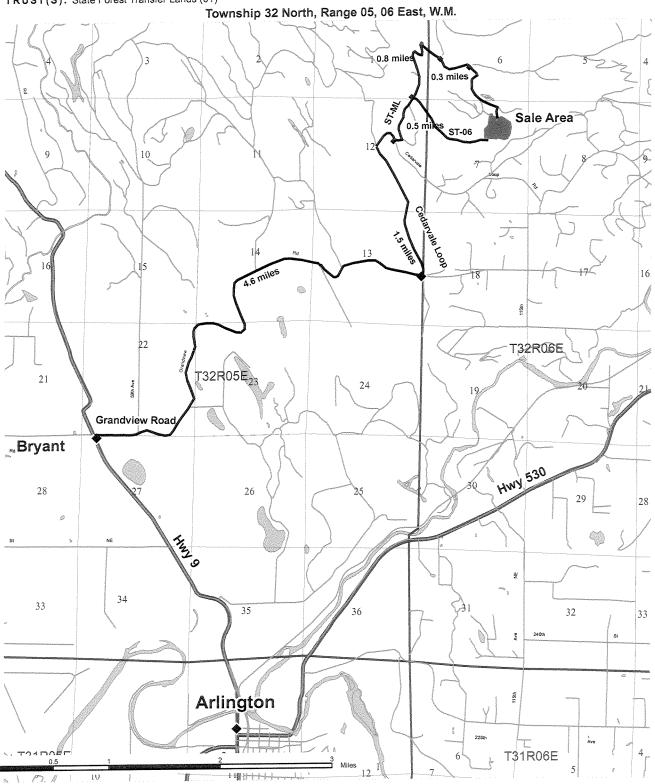
Landings Streams

5 Stream Type

Prepared By: kegt490 Creation Date: 5/4/2007 Modification Date: 5/8/2007

SALE NAME: Berry View Salvage
AGREEMENT#: 30-080166
TRUST(S): State Forest Transfer Lands (01)

ELEVATION RGE: 1000' - 1400'



Timber Sale Unit

#### DRIVING DIRECTIONS:

From Arlington, travel 3.3 miles north on Hwy 9 to the Bryant Store. Turn east (right) onto Grandview Road and go about 4.6 miles. Turn left on Cedarvale Loop Road and go about 1.5 miles to the GATE. Turn left onto the SH-1000, go through the GATE and about 0.5 miles the SH-1010 intersection is to the right. Continue on the SH-1000 another 0.8 miles to the SH1100 intersection. Turn right, go 0.3 miles to the SH-1120. Turn right onto the SH-1128 and the sale is at the end of the road.

Prepared By: K. Egiver Creation Date: 5/21/07 Modification Date: 5/21