



Public Auction Sale of Timber

Book 882

.....
August 2009



WASHINGTON STATE DEPARTMENT OF
Natural Resources

Peter Goldmark - Commissioner of Public Lands

Caring for
your natural resources ...
now and forever

IMPORTANT NOTICES

Natural Resources (DNR)

Governmental Regulatory Actions or Orders

The purchaser assumes the risk of liabilities related to regulatory actions or orders by any government agency that may affect the operability of these timber sales. Such regulatory actions or orders include, but are not limited to, actions taken pursuant to the State Forest Practices Act, Chapter 76.09 RCW, and the Federal Endangered Species Act, 16 U.S.C. §§ 1531-1544. Please see timber sale contract clauses G-066 and G-220 for further information.

Threatened and Endangered Species

DNR cannot verify the presence or absence of **any** threatened or endangered species that may affect the operability of the timber sale. Purchasers must rely on their own assessments.

Export Restricted

All timber purchased under these state DNR contracts shall not be exported outside of the United States until the timber has been processed. Purchasers shall not violate any of the prohibitions in WAC 240-15-015 (relating to the prohibitions on export and substitution), WAC 240-15-025 (relating to reporting requirements), and WAC 240-15-030 (relating to enforcement). If purchasers knowingly violate WAC 240-15-015, purchasers shall be barred from bidding on or purchasing export restricted timber as provided.

Cover photos

Timber Sales in this book are from state trust lands, managed to help build K-12 public schools, state universities, colleges, prisons, mental hospitals, the state Capitol; and to support local services in many counties.

Top left: State Forest Lands are managed to provide revenue to the counties in which they are located such as the Pacific County Courthouse in South Bend, Washington. Northwest Bridge Company of Portland, Oregon completed construction of the courthouse building in June of 1911. One unusual feature of the historic building is an "art glass dome" that crowns the structure. The courthouse is listed on the National Register of Historic Places.
Photo: DNR/Tom Heller

Bottom left: Grade school students learn from high school students in the North Mason School District during Students in the Watershed day in the Tahuya State Forest trust lands. **Photo:** DNR/Staff

Right: Landscape view of DNR managed trust lands in western Washington. **Photo:** DNR/Staff



Certification Opportunities for DNR Timber Purchasers

Certified forests are grown to an approved set of standards which demonstrate environmentally responsible, socially beneficial, and economically viable management practices that promote responsible stewardship and sustainable forestry. This unique commitment to sustainable forestry recognizes that forest landowners play a critical role in ensuring the long-term health and sustainability of our forests.

Forest Stewardship Council (FSC) is an independent, non-profit organization that promotes responsible management of the world's working forests through the development of forest management standards, a voluntary certification system, and trademarks that provide recognition and value to products bearing the FSC label in the marketplace. FSC standards ensure forestry is practiced in an environmentally responsible, socially beneficial, and economically viable way.

Sustainable Forestry Initiative® (SFI) is an independent non-profit organization internationally endorsed and accepted around the world. The SFI program is based on the premise that responsible environmental behavior and sound business decisions can co-exist. Its three-chamber Board of Directors governs all aspects of the SFI program, with equal representation from the environmental, economic and social sectors.

Currently, all Department of Natural Resources (DNR)-managed forested state trust lands in Washington State are certified under the Sustainable Forestry Initiative® (SFI) Standard. Lands within DNR's South Puget Habitat Conservation Plan Planning Unit, located within parts of King, Pierce, Thurston, Lewis, Kitsap, and Mason counties, are dually certified under the Forest Stewardship Council Pacific Coast Regional Standard (FSC) and the SFI Standard.

Certification under each standard (FSC and SFI) involves an inspection audit of the landowner's forest management activities by an independent third-party accredited team to verify that it meets specified forest management principles. If the forest unit complies with the specific standard, the landowner receives a certificate of conformance characterizing their forests as "green." Both standards encourage integration of perpetual growing and harvesting of trees with strong measures to protect wildlife, plants, soil, water, and air quality. Both standards provide a seal of approval that forests certified under these principles are well-managed. The global marketplace recognizes and endorses multiple forest certification standards. Each standard has individual market niches. By being dually certified, DNR can maximize its customer base and provide choices to the consumer.



Forest Stewardship Council

DNR's FSC Certificate number is: BV-FM / COC-080501

DNR-managed forested state trust lands within the South Puget Habitat Conservation Plan Planning Unit (map below), located within parts of King, Pierce, Thurston, Lewis, Kitsap, and Mason counties, are certified as being in compliance with the Forest Stewardship Council Pacific Coast Regional Standard, which would make that planning unit dually certified under both the FSC and SFI Standards.

To learn more about chain-of-custody and demonstrating that your timber is derived from a responsibly managed forest and/or desires of becoming a "program participant" in the FSC Program and use the Licensed Marks, visit www.fscus.org.

To learn more about DNR timber sales certified under this standard, please visit www.dnr.wa.gov.

Forest Stewardship Council owns all right, title, and interest in and to the Forest Stewardship Council Program Marks.



SUSTAINABLE FORESTRY INITIATIVE

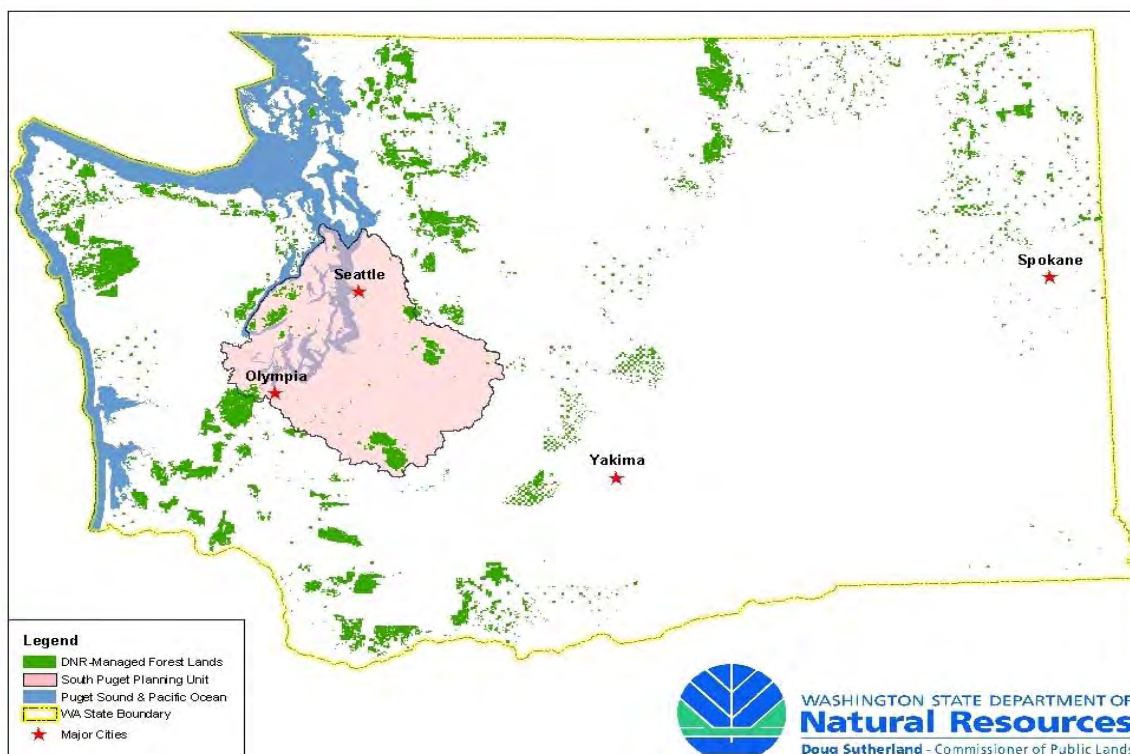
DNR's SFI Certificate number is: 164041

All DNR-managed forested state trust lands across the state have been certified as being in compliance with the 2005-2009 Sustainable Forestry Initiative® Program.

To learn more about chain-of-custody and demonstrating that your timber is derived from a responsibly managed forest and/or desires of becoming a "program participant" in the SFI Program and use the Licensed Marks, visit www.sfiprogram.org.

To learn more about DNR timber sales certified under this standard, please visit www.dnr.wa.gov.

Sustainable Forestry Initiative, Inc. owns all right, title, and interest in and to the Sustainable Forestry Initiative® (SFI) Program group of service marks and collective membership marks.



To learn more about certification on DNR-managed forested state trust lands, visit <http://www.dnr.wa.gov/BusinessPermits/TimberSales> or contact the following:

Timber Sales and Marketing:

Jon Tweedale, Product Sales & Leasing Assistant Division Manager, 360-902-1733, jon.tweedale@dnr.wa.gov
David Bergvall, Product Sales & Leasing Marketing Supervisor, 360-880-5895, david.bergvall@dnr.wa.gov
Steve Teitzel, Product Sales & Leasing-Operations, 360-902-1741, steve.teitzel@dnr.wa.gov

Certification Audit Process and Implementation:

Allen Estep, Land Management Forest Certification Program Lead, 360-902-2898, allen.estep@dnr.wa.gov
Lislie Sayers, Land Management Forest Certification Coordinator, 360-902-2896, lisliesayers@dnr.wa.gov

Washington State Department of Natural Resources (DNR)

Bidder's/Purchaser's Inspection of Sale Area and Forest Products

Acreage estimates and volume estimates contained within each timber notice of sale and each timber sale contract are made only for administrative and identification purposes. Except as expressly provided by the timber sale contract, the purchaser shall be responsible for paying the entire purchase price, even if the actual acreage or timber volume varies from the estimated quantity or volume shown.

All prospective bidders have the opportunity and are expected to inspect the sale area and the forest products located thereon. Bidders shall not rely on any representations by the State including, but not limited to, acreage estimates, volume estimates, appraisal or pre-bid documentation. The successful bidder/purchaser will further warrant that they have entered the timber sale contract without any reliance upon the DNR's volume estimates, acreage estimates, appraisals, pre-bid documentation, or any other representation by the DNR.

Any timber sale contract arising out of these public auctions will require the successful purchaser to warrant that they are entering the timber sale contract based solely upon their own judgment of the value of the forest products, formed after their own examination and inspection of both the timber sale area and the forest products being sold.

Exclusion and Disclaimer of Warranties

The PARTIES AGREE that the IMPLIED WARRANTIES OF MERCHANTABILITY AND FITNESS FOR A PARTICULAR PURPOSE, and ALL OTHER WARRANTIES EXPRESS OR IMPLIED, ARE EXCLUDED from this transaction, and shall not apply to the goods sold. For example, THE FOLLOWING SPECIFIC MATTERS ARE NOT WARRANTED, and are EXCLUDED from this transaction:

- a. *The merchantability of the forest products.* The use of the term “merchantable” in any document is not intended to vary the foregoing.
- b. *The condition of the forest products.* All forest products will be conveyed “AS IS.”
- c. *The acreage contained within any sale area.* Any acreage descriptions appearing in the timber notices of sale, timber sale contract, timber sale map or other documents are estimates only, provided solely for administrative and identification purposes.
- d. *The volume, quality, or grade of the forest products.* The descriptions of the forest products to be conveyed are estimates only, made solely for administrative and identification purposes.
- e. *The correctness of any soil or surface conditions, presale construction appraisals, investigations, and all other pre-bid documents prepared by or for the State.* These documents have been prepared for the State’s appraisal purposes only.
- f. *That the sale area is free from threatened or endangered species, or their habitat.* The State is not responsible for any interferences with forestry operations that result from the presence of any threatened or endangered species, or the presence of their habitat, within the sale area.

g. *That the forestry operations to be performed under this contract will be free from regulatory actions by governmental agencies.* The State is not responsible for actions to enforce regulatory laws, such as the Washington Forest Practices Act (Chapter 76.09 RCW), taken by the Department of Natural Resources or any other agency that may affect the operability of these timber sales.

h. Items contained in any other documents prepared for or by the State.

Please also see timber sale contract clause G-060 for further information.

BIDDING PROCEDURES FOR TIMBER AUCTIONS

The general requirements that follow are a part of all Timber Notices of Sale to be auctioned by the Department of Natural Resources (DNR).

General Information

The State reserves the right to waive minor irregularities and the right to reject any or all bids.

A. This book contains the timber notices of sale and maps for each timber sale scheduled to be auctioned. More specific information can be obtained by contacting the appropriate region office at the number listed on the back cover of this book.

B. The timber notice of sale is a summary of sale information. For more specific information, interested parties are encouraged to view the Appraisal Packets on the DNR Internet Site @ www.dnr.wa.gov, this will take you directly to the Product Sales Section. The Appraisal Packets contain **DRAFT** copies of the timber notice of sale, map, contract, road plan, cruise data, precruise and cruise narrative, Forest Practices Application (FPA), Hydraulics Project Approval (HPA).

C. The sale preview packets may be obtained at no charge for individual sales by visiting the appropriate region office.

D. Timber sale contracts contain extensive terms and conditions that will be binding upon successful high bidders. Each bidder should carefully review all terms contained in the appropriate **DRAFT** timber sale contract prior to bidding on a sale, and should review the final contract prior to signing. **DRAFT** timber sale contracts are contained in the preview and presales packets and are available upon request at the respective region office.

E. Sales advertised in this book have not been approved by the Board of Natural Resources and are subject to the Board's approval before they will be sold. The Board meets and approves sales approximately six weeks prior to auction. All sales are subject to confirmation by the DNR under RCW 79.15.120.

F. The State does not guarantee the accuracy of any information contained herein pertaining to particular sales. Therefore, all prospective purchasers are expected to make their own independent inspections and appraisals prior to bidding.

G. If any conflict exists between the information in the Timber Notice of Sale, timber sale map, sale preview packets and that in the timber sale contract, the signed contract will prevail.

H. Timber sales are subject to the Washington State Forest Excise Tax (RCW Chapter 84.33).

I. Within 30 days of sale confirmation, the apparent high bidder will provide to the State the Performance Security specified on each Notice of Sale. The successful bidder also agrees to return a signed contract to the State within 30 days of confirmation. Failure to provide a signed contract to the state within 30 days of confirmation may result in a loss of bidder's rights to the products sold and forfeiture of initial deposit moneys.

J. Each DNR region office has information about sales offered in that region. For further information, contact the respective DNR region office. Region office addresses and telephone numbers appear on the back cover of this booklet.

K. The purchaser assumes the responsibility for any costs associated with extra maintenance or repair levied by a county for any county road used by the purchaser.

BIDDING PROCEDURES FOR TIMBER AUCTIONS (Continued)

Bidding Process

- A. All timber will be auctioned using the sealed bid method.
- B. Bids submitted on day of auction must be in the bid box at the specified auction location before 10:00 a.m. The respective DNR region office must receive mailed bids by 4:30 p.m., on the last business day before the auction. Bidders assume all risk for the method of delivery.
- C. The DNR has the right to reject bid forms that are completed incorrectly. *All bid forms must have an original signature on behalf of the person or entity submitting the bid, and must be on the form provided in this booklet or a photocopy thereof. Revised documents are not permissible.* Bidding instructions are on the back of the Sealed Bid Form. A bid deposit must be included in the sealed bid envelope unless using a Timber Sale Statewide Bid Bond.
- D. All bids must include the completed Sealed Bid Form and bid deposit.
- E. Bids will be opened in each respective region in the order in which sales appear in the Public Auction Sale of Timber book (alphabetically by county and by agreement number).
- F. If a tie bid occurs, the names of the tie bidders will be placed in a hat and the successful bidder will be determined by a drawing.
- G. For sales offered on a stumpage basis, the apparent high bidder on a particular sale will have the option of withdrawing additional sealed bids submitted for any remaining sales to be auctioned. The apparent high bidder must exercise this option within two minutes after the apparent high bidder is announced. This option is not available for sales offered on a delivered basis.

Auction Time and Location

Auctions will start at 10:00 a.m. and close at 4:00 p.m. on the date and at the location specified in each Timber Notice of Sale.

Bid Deposits

- A. Required bid deposits are listed on each Timber Notice of Sale.
 - B. Bid deposits must be in the form of cash, certified check, cashiers' check, money order or bid bond.
 - C. Bid bonds may be either a Timber Sale Statewide Bid Bond or a Timber Sale Per Sale Bid Bond.
 - D. All bid deposits shall be submitted by the person or entity submitting the bid and made payable to the Department of Natural Resources. **Third party deposits will not be accepted.**
-

Timber Sale Per Sale Bid Bonds

- A. The Per Sale Bid Bond shall guarantee payment of the bid deposit **within ten days of auction.**
- B. The balance between the bid bond and the Initial Deposit payment is due by 4:30 p.m., **on the day of auction.**
- C. Additional forms and instructions for a Per sale Bid Bond are available at any DNR region office.

Timber Sale Statewide Bid Bond

- A. Statewide Bid Bonds shall guarantee payment of the Initial Deposit on any statewide timber sale while the bond is in effect.
- B. The Statewide Bid Bond must be received by the Department of Natural Resources, Product Sales & Leasing Division, PO BOX 47016, Olympia, Washington, 98504-7016, ten days in advance of the auction date. The bond shall be in the amount of \$150,000.00.
- C. The bidder must supply a list of persons authorized to bid using the bond. Bid bonds are subject to approval by the Department of Natural Resources.
- D. Successful bidders using a Statewide Bid Bond must pay the total Initial Deposit payment (10 percent of the total bid price) **by 4:30 p.m. on the day of auction.**
- E. A Statewide Bid Bond cannot be used to secure the Initial Deposit payment due the day of auction.
- F. Additional forms and instructions for a statewide bid bond are available at any DNR region office.

Payments

The initial deposit for a sale is 10% of the total bid value as submitted by the apparent high bidder (25% if the bidder is a defaulter as defined under WAC 332-140-300) and never less than \$5,000.00 for lump sum sales. For Lump Sum sales appraised at less than \$5,000.00, the entire bid value is due on day of auction.

- a. Apparent high bidders using cash, certified check, cashiers' check or money order as a bid deposit must pay the total Initial Deposit amount by 4:30 p.m. on auction day.
- b. Apparent high bidders using a Timber Sale Per Sale Bid Bond as a bid deposit must pay the difference between the bid deposit and the total initial deposit by 4:30 p.m., on the day of auction. The bid bond amount must be replaced with a certified check, cashier's check, bank draft, cash, money order, or wire transfer within ten days of the auction.
- c. Apparent high bidders using a Timber Sale Statewide Bid Bond must pay the entire

Initial Deposit amount by 4:30 p.m. on the day of auction.

Fees due on the day of sale must be paid by 4:30 p.m.

All payments must be in the form of a certified check, cashier's check, bank draft, cash, money order or wire transfer.

Eligibility to Bid

In order to bid on State timber sales you must be:

- 18 years of age (or have a co-signer who meets the eligibility requirements),
- Licensed to do business in the State of Washington,
- Eligible to bid on Export Restricted timber, and
- Capable of meeting all contract obligations.

Authorized Representatives

Companies may only use authorized representatives or company officers to bid on State sales, sign State documents or sign checks. A list of authorized representatives and their specific authorities must be submitted in writing to the Department of Natural Resources Product Sales & Leasing Division, PO BOX 47016, Olympia, Washington, 98504-7016, ten days in advance of the auction. A company owner or officer must sign this submittal.

State of Washington
Department of Natural Resources
Peter Goldmark, Commissioner of Public Lands

SEALED BID FORM

Sale Name _____ Agreement Number _____

_____ hereby submits the following bid for timber.
(Print full, legal company name)

(Street address, City, State, Zip Code)

(Phone Number)

Lump Sum Bid (Not Including Fees) \$ _____ **For Total Sale**

Weight Scale Sale Bid (Not Including Fees) \$ _____ / **Ton**

Scribner Scale Sale Bid (Not Including Fees) \$ _____ / **MBF**

BID DEPOSIT

Bid Deposit Amount: \$ _____

Bid Deposit Type:

- ☐ Cash, certified check, cashiers check, or money order
☐ Per Sale Bid Bond
☐ Statewide Bid Bond, Number _____
-
-

Within 30 days of confirmation date the successful bidder agrees to furnish Performance Security acceptable to the State in the amount specified on the Notice of Sale. Performance Security must guarantee performance of all provisions of the contract and payment of any damages caused by operations under the contract or resulting from the successful bidders noncompliance with any rule or law.

Bidder's Warranty and Bid Signature

By signing and submitting this bid as an offer to purchaser forest products from the State, the Bidder hereby warrants to the State that they have had an opportunity to fully inspect the sale area and the forest products being sold. Bidder further warrants to the State that they enter this bid based upon their own judgments of the value of the forest products, formed after their own examination and inspection of both the timber sale area and the forest products being sold. Bidder also warrants to the State that they enter this bid without any reliance upon the volume estimates, acreage, appraisals, pre-bid documentation, or any other representation by the Washington State Department of Natural Resources.

_____ Date _____
(Signature of Authorized Representative submitting this bid)

(Print **name and title** of Authorized Representative submitting this bid)

Note: all sales are subject to confirmation by the Commissioner of Public Lands (Refer 79.15.120)

Instructions For Completing Sealed Bid Form

All bids submitted for the purchase of forest products being sold by the Washington State Department of Natural Resources must have an original signature on behalf of the person or entity submitting the bid, and must be on the form provided in this booklet or a photocopy thereof. The DNR will not accept bids that are not signed, and will not accept bids that are not on the current, approved bid form. All appropriate blanks on bid form must be completed including the bid bond number if the bidder is relying upon a bid bond for bid deposit.

For more specific information, contact the appropriate region office.

In-Person Bids

- A. Sealed bids must be in auction box before 10:00 a.m. on the day of auction at the location specified in the Timber Notice of Sale.
 - B. Sealed bids must be submitted in an envelope with the name of the sale, the bidder's name and the contract number clearly written on the outside of the envelope. The full legal name and business address of the bidder must be inserted where indicated on the form, and must be on the bid bond and timber sale contract. The bid form must be signed by an authorized representative. When a bidder has more than one person authorized to bid, documentation of those persons with signature authority for bidding must accompany the bid or be on file at the region office. Sealed bid envelopes are available at all region offices. One bid per envelope.
 - C. Sealed bid envelopes **must** contain a completed bid form and a bid deposit.
 - D. Sealed bid envelopes **may** contain a check for the Initial Deposit amount and a check for fees.
-

Mailed Bids

- A. Bids that are mailed are required to have printed on the outside: "DO NOT OPEN UNTIL SALE DATE. SEALED BID ENCLOSED". The sealed bid envelope(s) will be enclosed inside the mailed-in envelope. Mailed bids must be submitted in an envelope with the name of the sale, the bidder's name and the agreement number clearly written on the outside of the envelope. The full legal name and business address of the bidder must be inserted where indicated on the form, and must be the same on the bid bond and timber sale contract. The Sealed Bid Form must be signed by an authorized representative. When a bidder has more than one person authorized to bid, then documentation of those persons with signature authority for bidding must accompany the bid or be on file at the region office. Mail-in envelopes are available at all region offices. One bid per mailed-in envelope.
 - B. Bids that are mailed will be accepted up to 4:30 p.m. the last business day before the auction by the region office in which the sale is located. Bidders assume the risk for the method of delivery. The DNR assumes no responsibility for any delays caused by any delivery service.
 - C. Sealed bid envelopes **must** contain a completed bid form and a bid deposit.
 - D. Sealed bid envelopes **may** contain a check for the Initial Deposit amount and a check for fees.
-

Initial Deposit:

Lump Sum Sales - Initial Deposit must equal 10% of the total bid submitted.
(25% if the bidder is a defaulter as defined under WAC 332-140-300)

Weight Scale Sales - Initial Deposit must equal 10% of the bid per ton multiplied by the total sale estimated tonnage. (25% if the bidder is a defaulter as defined under WAC 332-140-300)

Scribner MBF Scale Sales - Initial Deposit must equal 10% of the bid per MBF multiplied by the total sale MBF. (25% if the bidder is a defaulter as defined under WAC 332-140-300)

State of Washington
Department of Natural resources
Peter Goldmark, Commissioner of Public Lands

STATEWIDE BID BOND

Bond Number _____

_____ of _____,
(Principal's Name) (City, State)

hereinafter called PRINCIPAL, and _____ hereinafter called
SURETY,

a corporation organized under the laws of the State of _____, and authorized to transact surety business in the State of Washington, as SURETY, are held and firmly bound jointly and severally to the State of Washington, Department of Natural Resources, hereinafter called the STATE, in the sum of \$150,000.00 Dollars, lawful money of the United States of America. The PRINCIPAL binds itself, its heirs, executors, administrators, successors, and assigns, and the SURETY binds itself, its successors, and assigns, all jointly and severally.

This bond shall be governed by the laws of the State of Washington. In the event of a lawsuit involving this bond, a venue shall be proper only in Thurston County Superior Court.

Signed, sealed and dated this _____ day of _____, _____.
(month) (year)

This statewide bid bond may be used for bidding between the following dates:

Starting:

Ending:

It Is Hereby Understood and Agreed:

If PRINCIPAL is an apparent high bidder, PRINCIPAL shall before 4:30 p.m., on day of sale, pay to the STATE the amount of the initial deposit in the form of a certified check, cashier's check, bank draft, cash or money order, then this agreement shall be void for the sale on which the payment is made; otherwise, it will remain in force.

SURETY will make payment to the STATE within ten days after demand by the STATE if the PRINCIPAL shall fail to make timely payment as described above.

The SURETY may cancel this bond by sending a written notice to the STATE, not less than forty-five days before a cancellation date; liability shall terminate as to acts or omissions of the PRINCIPAL that occur after the cancellation date.

The PRINCIPAL and the SURETY executed this bond on the date first mentioned.

Principal: (Above named)

Signature: _____

Name: _____

Title: _____

Address: _____

City: _____
State & Zip Code

Surety: (Above named)

Signature: _____

Name: _____

Title: _____

Address: _____

City: _____
State & Zip Code

Surety: (Local Office of Authorized agent)

Signature: _____

Name: _____

Title: _____

Address: _____

City: _____
State & Zip Code

Notary or Company Seal in Space Above

Instructions for Completing Timber Sale Statewide Bid Bond

- A. This form is authorized for use as bid guaranty to qualify for bidding on Washington State Department of Natural Resources timber sales.
- B. The Statewide Bid Bond may be used as bid guaranty on more than one timber sale.
- C. The full legal name and business address of the PRINCIPAL must be inserted where indicated and must be the same as will appear on the bidding record and timber sale contract. The bond must be signed by an authorized person. Additionally, the name must be typed or printed below the signature and title must be shown.
- D. The full legal name and business address of the SURETY must be inserted where indicated. The bond must be signed by an authorized person. Additionally, the name must be typed or printed below the signature and the title must be shown.
- E. If the SURETY does not have a Washington State office or resident agent, but is authorized to transact surety business in the State of Washington as SURETY, it may leave this signature block blank.
- F. This form must be received by the Department of Natural Resources, Product Sales and Leasing Division, PO BOX 47016, Olympia, Washington, 98504-7016, ten days in advance of the auction.
- G. The PRINCIPAL must submit a list of authorized bidders with the Statewide Bid Bond Form.
- H. **The State reserves the right to reject *incomplete or incorrect* bid bond forms, making such forms unacceptable as bid guaranty.**

State of Washington
Department of Natural Resources
Peter Goldmark, Commissioner of Public Lands

Timber Sale Per Sale Bid Bond

Bond Number _____

_____ of _____, hereinafter called PRINCIPAL, and _____, hereinafter called SURETY, a corporation organized under the laws of the State of _____ and authorized to transact surety business in the State of Washington, as SURETY, are held and firmly bound jointly and severally to the State of Washington, Department of Natural Resources, hereinafter called the STATE, in the sum of \$_____Dollars, lawful money of the United States of America. The PRINCIPAL binds itself, its heirs, executors, administrators, successors, and assigns, and the SURETY binds itself, its successors, and assigns, all jointly and severally.

This bond shall be governed by the laws of the State of Washington. In the event of a lawsuit involving this bond, venue shall be proper only in Thurston County Superior Court.

Signed, sealed, and dated this _____ day of _____, 20 _____.

BID IDENTIFICATION:

SALES NAME(S)	REQUIRED DEPOSIT	AGREEMENT NUMBER(S)

DATE OF BID: _____

It Is Hereby Understood and Agreed:

If PRINCIPAL is the high bidder on the sale(s) identified above and, within ten (10) days of the day of sale, transmits cash, certified check, cashier's check, bank draft or money order, payable to the STATE, in the amount of the bid guaranty required by the terms of the Notice of Sale, *then* this obligation shall be void; *otherwise*, it shall remain in force.

SURETY will make payment to the STATE within ten (10) days after demand by the STATE whenever the PRINCIPAL shall fail to make timely payment as described above.

IN WITNESS WHEREOF: the PRINCIPAL and the SURETY have caused this bond to be executed on the date first mentioned.

SECOND OFFICER:

Signature: _____

Name: _____

Title: _____

PRINCIPAL: (Above Named)

Signature: _____

Name: _____

Title: _____

SURETY: (Local Office of Authorized Agent)

Signature: _____

Name: _____

Title: _____

Address: _____

City: _____

State & Zip: _____

SURETY: (Above Named)

Signature: _____

Name: _____

Title: _____

Address: _____

City: _____

State & Zip _____

NOTARY OR COMPANY SEAL IN THE SPACE ABOVE

Instructions for Completing Timber Sale PerSale (s) Bid Bond

- A. This form is authorized for use as bid guaranty to qualify for bidding on Washington State Department of Natural Resources timber sales.
- B. The Timber Sale Per Sale Bid Bond may be used as bid guaranty on more than one timber sale auction held the same date at the same location.
- C. The full legal name and business address of the PRINCIPAL must be the same as will appear on the bidding record and timber sale contract. The bond must be signed by an authorized person, the name typed or printed, and title shown. If PRINCIPAL is a corporation, a second officer must sign in the space to the left of the signature of the officer executing for the PRINCIPAL.
- D. The full legal name and business address of the SURETY must be inserted where indicated. The bond must be signed by an authorized person. Additionally, the name must be typed or printed below the signature and the title must be shown. If this person is not an officer of the corporation, evidence of authority must be submitted.
- E. If the SURETY does not have a Washington State office or resident agent, but is authorized to transact surety business in the State of Washington as Surety, it may leave the local office signature block blank.
- F. The date of the bid bond must not be later than the auction date.
- G. **The State reserves the right to reject incomplete or *incorrect* bid bond forms, making such forms unacceptable as guaranty.**

STATE OF WASHINGTON
DEPARTMENT OF NATURAL RESOURCES
Peter Goldmark, Commissioner of Public Lands

LOG SORT SEALED BID FORM

Sale Name _____ Agreement Number _____ Date _____.

_____ hereby submits the following bid for delivered logs.
(Print Company Name)

_____ Telephone Number _____
(Print Name Authorized Company Representative) (Contact for bid result notification)

(Street Address)

(City, State and Zip)

Agreement Number	Sort Number	<u>Delivered Logs Bid Amount</u> (fill in one only)	
		\$ / MBF	\$ / ton

Bid Deposit Amount \$ _____

Bid Deposit Type: ☐ Cash, Certified Check, Cashiers Check, or Money Order
 ☐ Per Sale Bid Bond
 ☐ Statewide Bid Bond, Number _____

The successful bidder agrees to furnish payment security acceptable to the State in the amount as described in clause P-041 of the Purchaser's contract prior to log delivery and at a date to be determined by the State.

Bidder's Warranty and Bid Signature

By signing and submitting this bid as offer to purchase forest products from the State, the Bidder hereby warrants to the State that they have had an opportunity to fully inspect the sale area and the forest products being sold. Bidder further warrants to the State that they enter this bid based solely upon their own judgment of the value of the forest products, formed after their own examination and inspection of both the timber sale area and the forest products being sold. Bidder also warrants to the State that they enter this bid without any reliance upon the volume estimates, acreage estimates, appraisals, pre-bid documentation, or any other representation by the State Department of Natural Resources.

(Signature of Authorized Representative submitting this bid)

(Date of Signature)

(Print name and title of Authorized Representative submitting this bid)

NOTES: A separate bid form is required for each log sort bid and must be delivered in a separate envelope. Photocopies of this bid form may be used. Each photocopy must have original signatures. Final contract award is contingent upon the State's haul cost analysis. Actual haul route may vary and is subject to change at the State's discretion. All sales are subject to confirmation by the Commissioner of Public Lands as per RCW 79.15.100.

LOG SORT SEALED BID SUPPLEMENTAL INFORMATION FORM

(Print Company Name)

(Sale Name)

(Agreement Number)

(Sort Number)

(email: optional for DNR production report distribution)

Log Manufacturing Specifications:

Sawlog sorts: Enter two or more preferred log lengths for each log length range below

Peeler sorts: Enter one or more preferred log length for each log length range below

Ponderosa pine sorts: Enter one or more preferred log length for each log length range below

Pole sorts (Distribution): Enter 3 lengths. Attach preferred manufacturing information.

Pole sorts (Transmission): Enter 6 lengths. Attach preferred manufacturing information.

Tonnage sorts: See bid form instructions for required log lengths. Enter additional custom lengths as desired.

Log Length Ranges	Bidder's Preferred Log Lengths (Log lengths exclude trim)
12 ft. through 20 ft.	
22 ft. through 30 ft.	
32 ft. through 40 ft.	
Distribution Poles – 35 ft. through 55 ft.	
Transmission Poles – 60 ft.+	

Additional Log or Pole Length Information:

To provide additional preferred cutting information you may attach a separate sheet or "Cutting card".

Log Delivery Information:

1) Designate the point of delivery and address (must be a street address)

(Location Name)

(Street Address)

(City, State and Zip)

2) Designate the state approved Weighing and Scaling facility closest to the point of delivery.

(Location Name)

(Street Address)

(City, State and Zip)

Final contract award is contingent upon the State's haul cost analysis. Actual haul route may vary and is subject to change at the State's discretion. Additional terms or conditions requested by the bidder on or attached to the Log Sort Sealed Bid or Supplemental Information Forms are informational only and non-binding.

Instructions for Completing the Log Sort Sealed Bid and Supplemental Information Forms.

All bids submitted for the purchase of forest products being sold by the Washington State Department of Natural Resources must have an original signature on behalf of the person or entity submitting the bid, and must be on the form(s) provided in this booklet or a photocopy thereof. The DNR will not accept bids that are not signed, and will not accept bids that are not on the current, approved bid form. All appropriate blanks including Agreement Number, Sort Number, Bid amount (per mbf or ton as appropriate for the sort), Bid deposit amount and type. Signatures and date on bid form must be completed including the bid bond number if bidder is relying upon a bid bond for bid deposit.

Bids may not be accepted if a completed '**Log Sort Sealed Bid Supplemental Information Form**' is not included with the approved '**Log Sort Sealed Bid Form**'.

Required log lengths for tonnage sorts: Preferred log lengths for tonnage sawlog sorts shall include the following plus any additional lengths identified on the Bid Supplemental Information form:

Species Type	Preferred Lengths
Conifer Sorts	16', 20', 24', 26', 32', 40'
Hardwood Sorts	18', 20', 26', 28', 30', 36', 38', 40'

For more specific information, contact the appropriate region office.

In-Person Bids

- A. Sealed bids must be in auction box or auction envelope before 10:00 a.m. on the day of sale at the location specified in the notice of sale.
- B. Sealed bids must be submitted in an envelope with the name of the sale, the bidder's name and the contract agreement number clearly written on the outside of the envelope. The full legal name and business address of the bidder must be inserted where indicated on the form, and must be the same as the name on the bid bond and timber sale contract. The bid form must be signed by an authorized person. When a bidder has more than one person authorized to bid, then documentation of those persons with signature authority for bidding must accompany the bid or be on file at the region office. Sealed bid envelopes are available at all region offices. One bid per envelope, please.
- C. Sealed bid envelopes must contain the following:
 1. A completed Log Sort Sealed Bid form;
 2. A completed Supplemental Information form; and
 3. A bid deposit

Mailed Bids

- A. Mail-in bid envelopes are required to have printed on the outside: "DO NOT OPEN UNTIL SALE DATE. SEALED BID ENCLOSED." The sealed bid envelope(s) will be enclosed inside the mailed-in envelope. Mailed bids must be submitted in an envelope with the name of the sale, the bidder's name and the agreement number clearly written on the outside of the envelope. The full legal name and business address of the bidder must be inserted where indicated on the form, and must be the same on the bid bond and timber sale contract. The bid form must be signed by an authorized person. When a bidder has more than one person authorized to bid, then documentation of those persons with signature authority for bidding must accompany the bid or be on file at the region office. Mail-in envelopes are available at all region offices. One bid per mailed-in envelope, please.
- B. Mail-in or otherwise delivered bids will be accepted up to 4:30 p.m. the last business day before the auction by the region office in which the sale is located. Bidders assume the risk for the method of delivery they chose. The DNR assumes no responsibility for any delays caused by any delivery service.
- C. Sealed bid envelopes must contain the following:
 1. A completed '**Log Sort Sealed Bid Form**';
 2. A completed '**Log Sort Sealed Bid Supplemental Information Form**' and;
 3. A bid deposit



Summary Report of All Sales for the Month of August 2009

Board Sales

<u>County</u>	<u>Region</u>	<u>Agree #</u>	<u>FSC</u>	<u>Sale Name</u>	<u>Volume</u>	<u>Value</u>
Clallam	Olympic	83200		SOMETHING ELSE	5,288	\$518,000.00
Clark	Pacific Cascade	84261		BERRY NICE	5,395	\$585,000.00
Cowlitz	Pacific Cascade	84317		CHICKEN LITTLE	3,617	\$596,000.00
Skagit	Northwest	83252		SNOWLINE	3,490	\$290,000.00
Thurston	Pacific Cascade	84327		THOR	3,423	\$500,000.00
			Total		=====	=====
					21,213	\$2,489,000.00

Region Sales

<u>County</u>	<u>Region</u>	<u>Agree #</u>	<u>FSC</u>	<u>Sale Name</u>	<u>Volume</u>	<u>Value</u>
Clallam	Olympic	84302		HIGH N DRY	1,237	\$94,000.00
Grays Harbor	Pacific Cascade	84498		STOCK PILE	211	\$34,000.00
Jefferson	Olympic	84300		MAINSAIL	1,125	\$100,000.00
Spokane	Northeast	84162		BEETLE ROCK FIT SORTS	1,620	\$420,463.75
Whatcom	Northwest	82123		LOST SARR	2,003	\$166,000.00
			Total		=====	=====
					6,196	\$814,463.75



TIMBER NOTICE OF SALE

SALE NAME: *SOMETHING ELSE*

AGREEMENT NO: 30-083200

AUCTION: August 26, 2009 starting at 10:00 a.m.,
Olympic Region Office, Forks, WA

COUNTY: Clallam

SALE LOCATION: Sale located approximately 11 miles northeast of Port Angeles, WA

**PRODUCTS SOLD
AND SALE AREA:**

All timber except trees marked with blue paint or bounded out by leave tree area tags, bounded by timber sale boundary tags, logged areas, and property lines in Unit #1; all timber except trees marked with blue paint or bounded out by leave tree area tags, bounded by timber sale boundary tags and logged areas in Unit #2; all timber except trees marked with blue paint, bounded by timber sale boundary tags and property lines in Unit #3; all timber except trees marked with blue paint, bounded by timber sale boundary tags, property lines and the PA-I-1000 Road in Unit #4; all timber bounded by right of way boundary tags on part(s) of Sections 15, 16, 19, 20 and 21 all in Township 30 North, Range 7 West, W.M., containing 184 acres, more or less.

CERTIFICATION: This sale is certified under the Sustainable Forestry Initiative Standard (cert no: 164041)

ESTIMATED SALE VOLUMES AND QUALITY:

Species	Avg DBH	Ring Count	Total MBF	MBF by Grade								UT
				1P	2P	3P	SM	1S	2S	3S	4S	
Douglas fir	20.2	10	3,395				262		1,992	972	169	
Hemlock	14.6	9	902						411	304	187	
Red cedar	15.1		394						103	174	117	
Red alder	12.5		224							116	108	
Grand fir	27.5		166				8		135	23		
Maple	14.4		164						41	100	23	
Cottonwood	24.7		39	6				11	12		10	
Spruce	25	6	4								4	
Sale Total			5,288									

MINIMUM BID: \$518,000.00

BID METHOD: Sealed Bids

PERFORMANCE

SECURITY: \$100,000.00

SALE TYPE: Lump Sum

EXPIRATION DATE: December 31, 2010

ALLOCATION: Export Restricted

BID DEPOSIT: \$51,800.00 or Bid Bond. Said deposit shall constitute an opening bid at the appraised price.

HARVEST METHOD: Ground - 92% and Cable 8%. Shovel and tracked skidders will only be permitted to operate during dry weather. Tracked skidder shall be limited to D-6 equivalent or less. Feller bunchers will be allowed when operation are not otherwise restricted and when weather permits. During restriction periods only hand falling will be allowed. Shovels with throwing tongs will also be permitted. For marbled murrelet protection, heavy equipment operations in timber harvest Unit 3 and the PA-1000 Road from station 29+30 to 120+40, PA-I-1406 and Place Pit shall not operate from one hour before to two hours after official sunrise or from one hour before to one hour after official sunset from April 1 to August 31. Ground Based Yarding will not be permitted from November 1 to April 30 unless authorized in writing by the Contract Administrator.

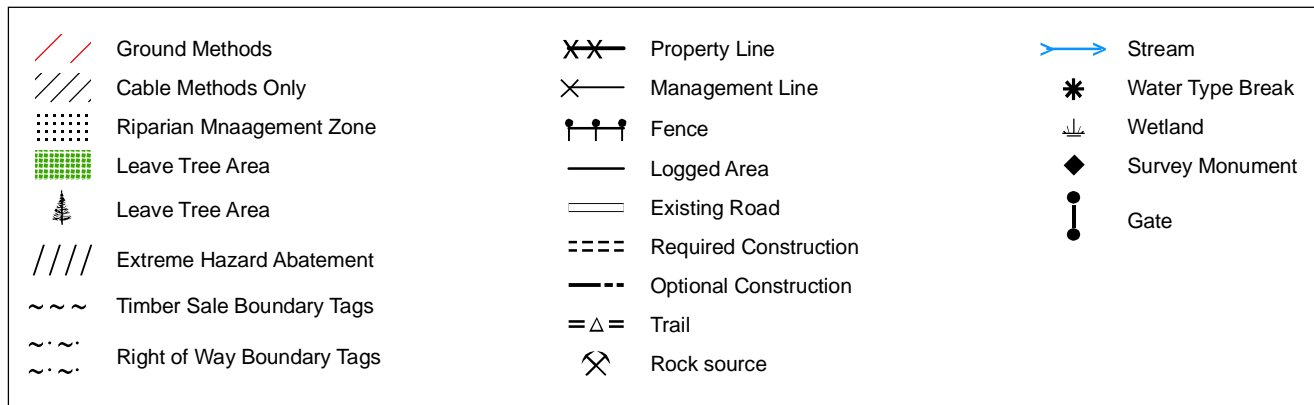
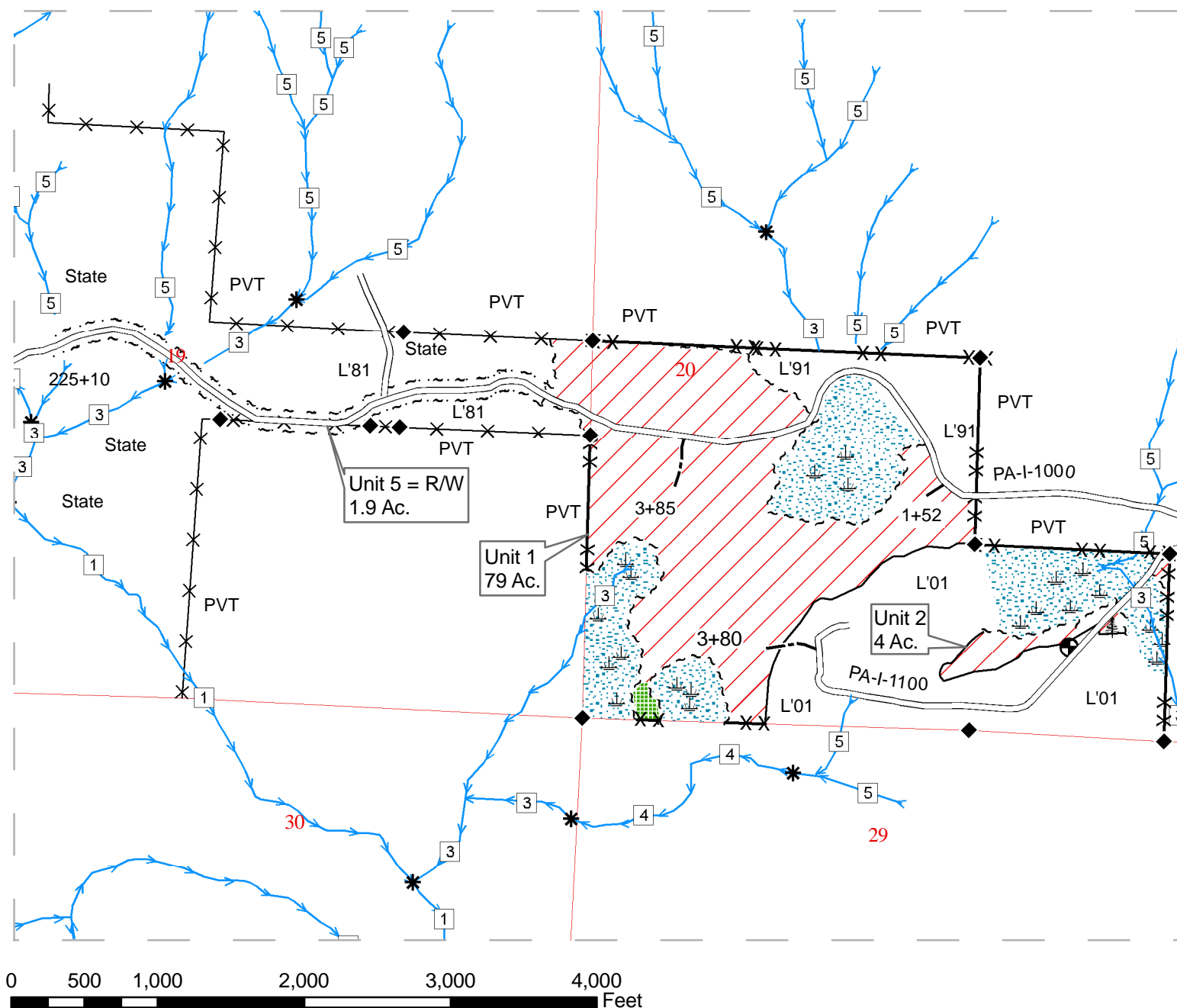
TIMBER NOTICE OF SALE

- ROADS:** 9.40 stations of required construction. 90.20 stations of required reconstruction. 23.15 stations of optional construction. 155.38 stations of required pre-haul maintenance. 31.39 stations of optional pre-haul maintenance. Purchaser maintenance on all new construction, reconstruction and pre/post-haul maintenance roads. 37.82 stations of required abandonment. Rock haul, maintenance, reconstruction and Road construction will not be permitted from November 1 to April 30 unless authorized in writing by the Contract Administrator; Additional restrictions include: reconstruction and maintenance of the PA-I-1000 between stations 184+50 to 225+10 shall not be permitted from October 1 to May 31. No operation of road construction, reconstruction, or maintenance equipment, or right of way falling will be allowed on weekends or State recognized holidays. The hauling of forest products will not be permitted from October 1 to May 31 unless authorized in writing by the Contract Administrator for timber located in the right of way between stations 184+50 to 225+1010.
- ACREAGE DETERMINATION**
- CRUISE METHOD:** Sale acreage was 30% photo traversed and 70% GPS'd. Sale units were cruised using a variable plot sample with a BAF of 40.00F on a 180 x 360 foot grid for Unit #1, #3 and Unit #4, a BAF of 40.00F on a 300 foot @254 degree plot for Unit #2
- FEES:** On day of sale, Purchaser must provide the DNR with a cashier's check in the amount of \$516.76 made payable to Green Crow for a Road Use Permit. \$70,066.00 is due on day of sale. \$9.00 per MBF is due upon removal. These are in addition to the bid price.
- SPECIAL REMARKS:** There are locked gates located on the PA-I-1000 and PA-I-2600 Roads - contact the Olympic Region Dispatch Center at 360-374-2800 to obtain a AA-1 Key. There are hazard abatement requirements in Unit #4.

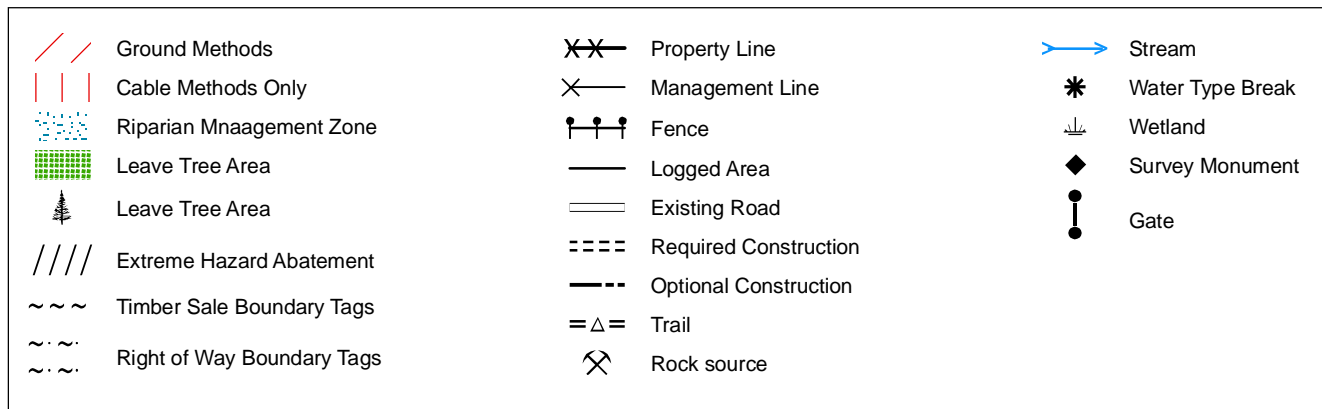
TIMBER SALE MAP

SALE NAME: Something Else
AGREEMENT NO: 30-083200
TOWNSHIP(S): T30R7W
TRUST(S): Forest Board Transfer (01)

REGION: Olympic
COUNTY(S): Clallam
ELEVATION RGE: 600 Feet



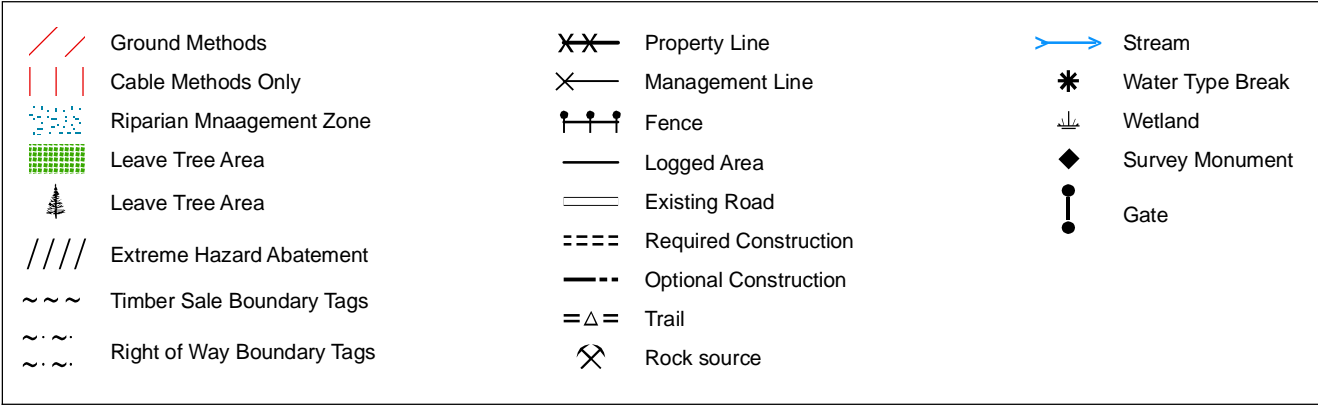
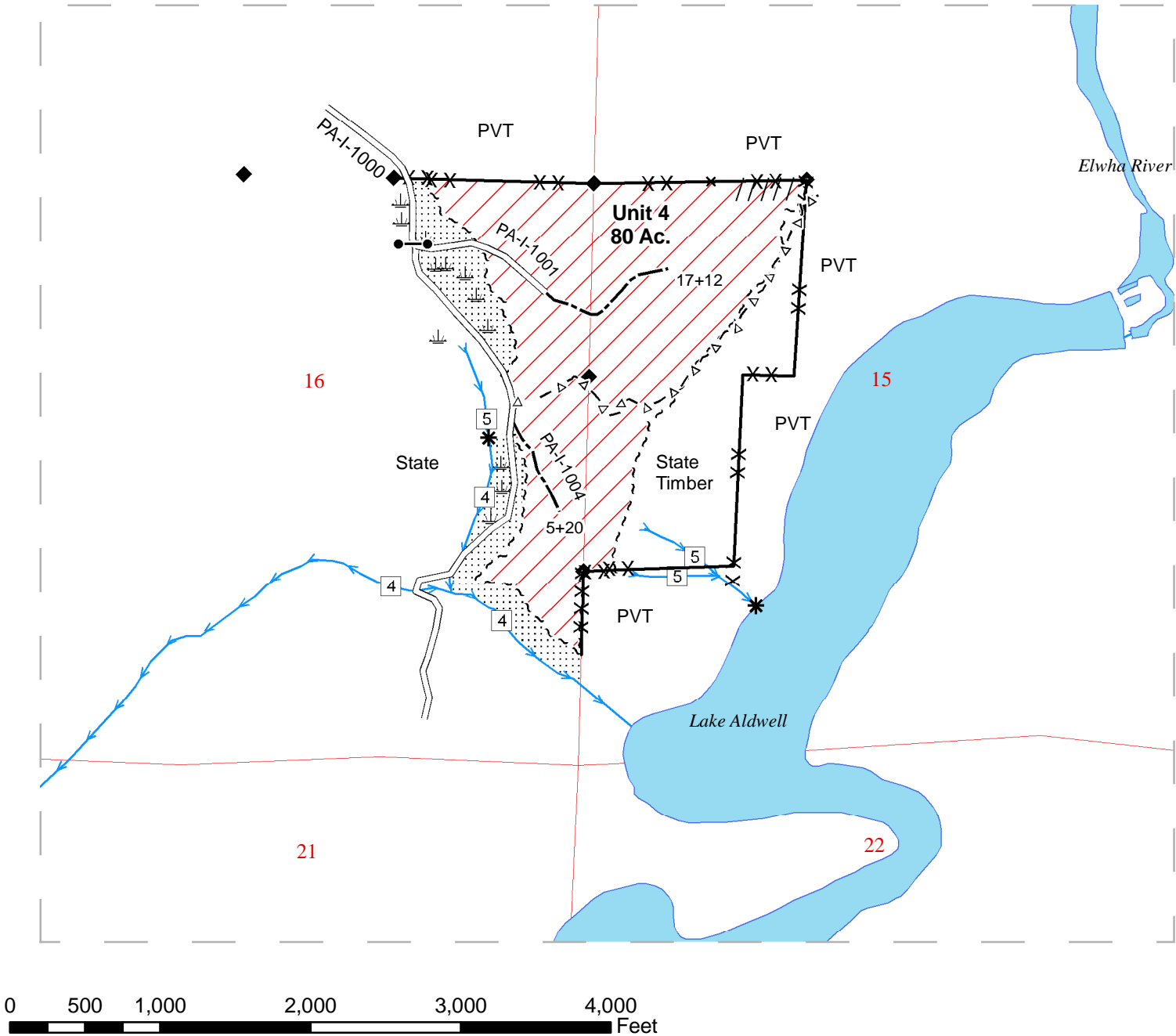
REGION: Olympic
COUNTY(S): Clallam
ELEVATION RGE: 600 Feet



TIMBER SALE MAP

SALE NAME: Something Else
AGREEMENT NO: 30-083200
TOWNSHIP(S): T30R7W
TRUST(S): Forest Board Transfer (01)

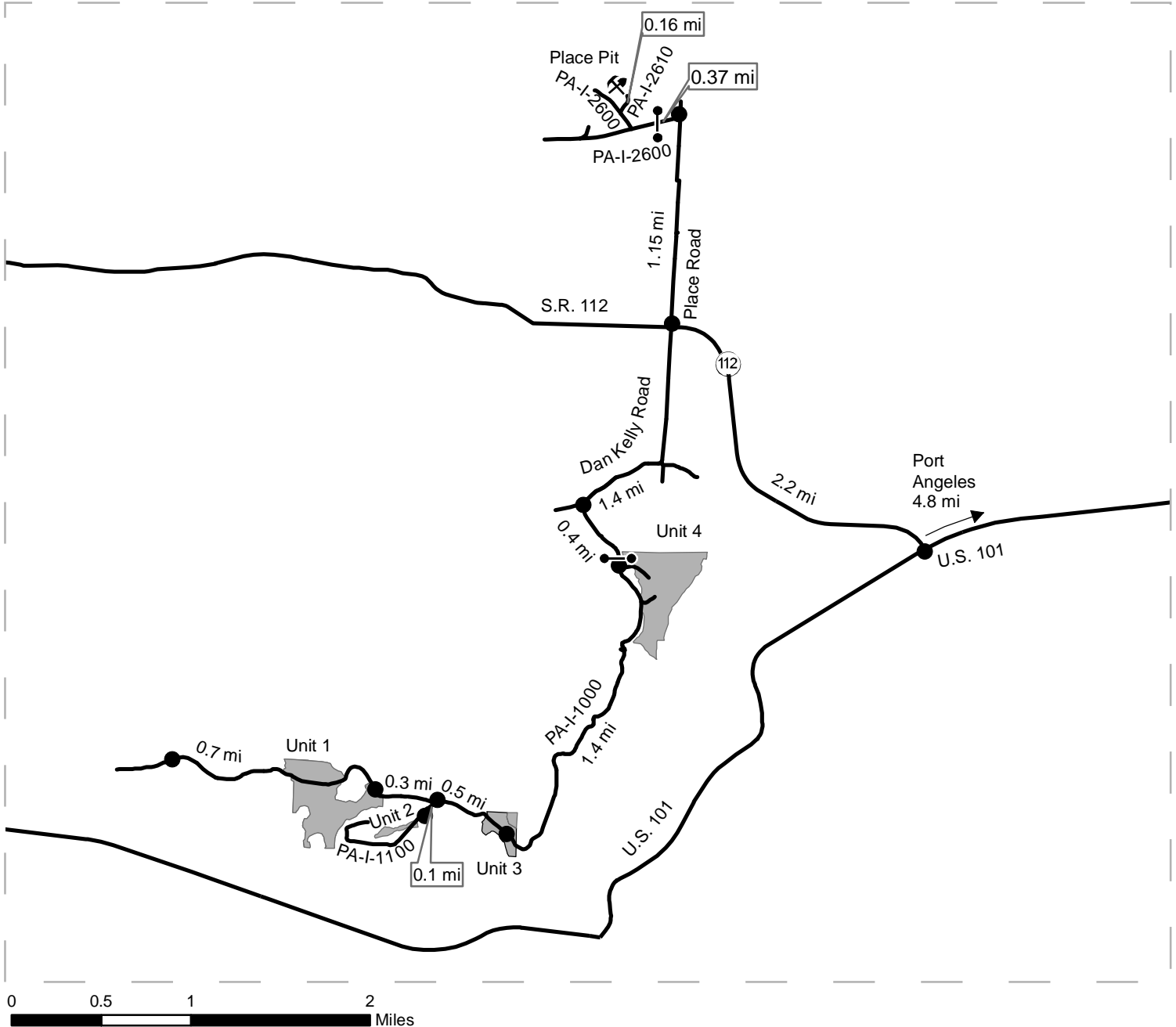
REGION: Olympic
COUNTY(S): Clallam
ELEVATION RGE: 600 Feet



DRIVING MAP

SALE NAME: Something Else
AGREEMENT NO: 30-083200
TOWNSHIP(S): T30R7W
TRUST(S): Forest Board Transfer (01)

REGION: Olympic
COUNTY(S): Clallam
ELEVATION RGE: 600 Feet



- Timber Sale Unit
- Haul Route

DRIVING DIRECTIONS

Timber Sale Units

Units 1 through 4:

From Port Angeles travel west on US 101 for 4.5 miles to the State Route 112 junction. Turn right (north) and travel for 2.2 miles to Dan Kelly road. Turn left (south) and 1.4 miles. Turn right onto the PA-I-1000 and travel 0.4 miles to Unit 4 and an additional 1.4 miles to Unit 3. From Unit 3 continue 0.5 miles to the junction with the PA-I-1100 road. From this junction continue along the PA-I-1000 0.3 miles to Unit 1 or turn left (southwest) on the PA-I-1100 and travel 0.1 mile to the first portion of Unit 2 and another 0.1 miles to the second portion of Unit 2. Continue down the PA-I-1100 for 0.45 miles to the south portion of Unit 1.

Rock Pits

Place Pit - From Port Angeles travel west on US 101 4 miles to the junction with State Route 112. Turn right (north) onto State Route 112 and travel 2.4 miles to Place Road. Turn right (north) on Place Road and travel 1.15 miles north to the PA-I-2600 Junction. Turn left (west) on the PA-I-2600 and travel 0.37 miles to the PA-I-2610 road. Turn right (northeast) and travel 0.16 miles to Place Pit.

TIMBER NOTICE OF SALE

SALE NAME: BERRY NICE

AGREEMENT NO: 30-084261

AUCTION: August 27, 2009 starting at 10:00 a.m., **COUNTY:** Clark
Pacific Cascade Region Office, Castle Rock, WA

SALE LOCATION: Sale located approximately 8 miles east of Battle Ground, WA

**PRODUCTS SOLD
AND SALE AREA:**

All timber, except leave trees tagged out with yellow leave tree area boundary tags, leave trees marked with blue paint, and all down timber greater than 36 inches in diameter bounded by the following: timber sale boundary tags, Berry Road, and property line in Unit 1; timber sale boundary tags and L-1410 Road in Units 2 and 4; timber sale boundary tags in Units 3, 5, 6, and 7; and right of way boundary tags on part(s) of Sections 30 all in Township 4 North, Range 4 East, Sections 25 and 26 all in Township 4 North, Range 3 East, W.M., containing 202 acres, more or less.

CERTIFICATION: This sale is certified under the Sustainable Forestry Initiative Standard (cert no: 164041)

ESTIMATED SALE VOLUMES AND QUALITY:

Species	Avg DBH	Ring Count	Total MBF	Total \$/MBF	MBF by Grade								UT
					1P	2P	3P	SM	1S	2S	3S	4S	
Douglas fir	16.8	7	5,348	\$108.50						2,711	2,091	546	
Red alder	10.9		47	\$110.00						6		41	
Sale Total			5,395										

MINIMUM BID: \$108.5/MBF (est. value \$585,000.00) **BID METHOD:** Sealed Bids

**PERFORMANCE
SECURITY:**

\$100,000.00

SALE TYPE: MBF Scale

EXPIRATION DATE: October 31, 2011

ALLOCATION: Export Restricted

BIDDABLE SPECIES: Douglas fir

BID DEPOSIT: \$58,500.00 or Bid Bond. Said deposit shall constitute an opening bid at the appraised price.

HARVEST METHOD: Cable, Forwarder, Shovel and Track skidder. Ground-based harvesting equipment shall be restricted to slopes of 35% or less during dry soil conditions. See Clause H-140 and Schedule L for further Harvesting Specifications. A detailed felling and yarding plan shall be required prior to any harvest activities and approved in writing by the Contract Administrator. Ground Based Yarding will not be permitted from October 16 to April 30 unless authorized in writing by the Contract Administrator.

ROADS: 58.75 stations of required reconstruction. 72.88 stations of optional construction. 26.88 stations of required light abandonment if optional roads are going to be constructed. Rock under this contract may be obtained at no cost to the Purchaser from the L-1420 pit located in Section 26, Township 4 North, Range 3 East, W.M. Any damage to any road resulting from any harvest operations will be repaired at the Purchasers expense unless authorized by the Contract Administrator.



TIMBER NOTICE OF SALE

ACREAGE DETERMINATION

CRUISE METHOD: The sale acres were determined by GPS. The sale area was cruised using a variable plot cruise method. Harvesting activities are estimated to be approximately 80% ground-based and 20% cable harvesting.

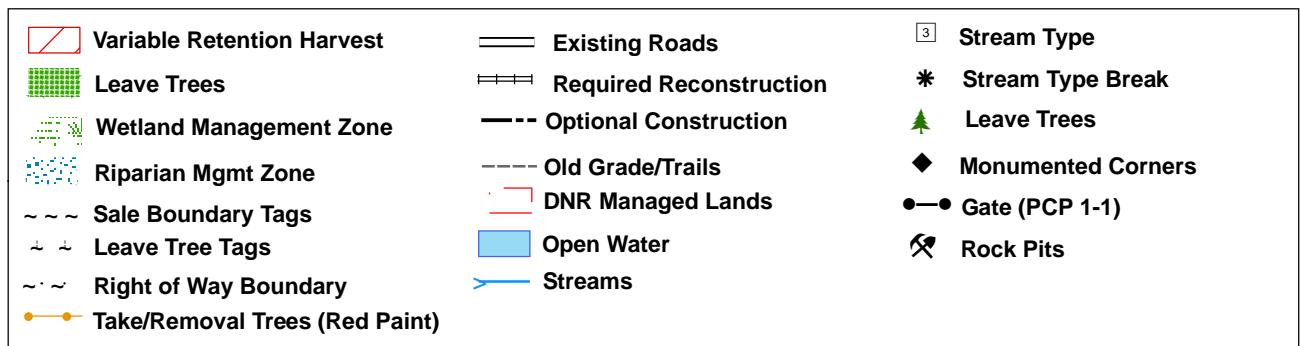
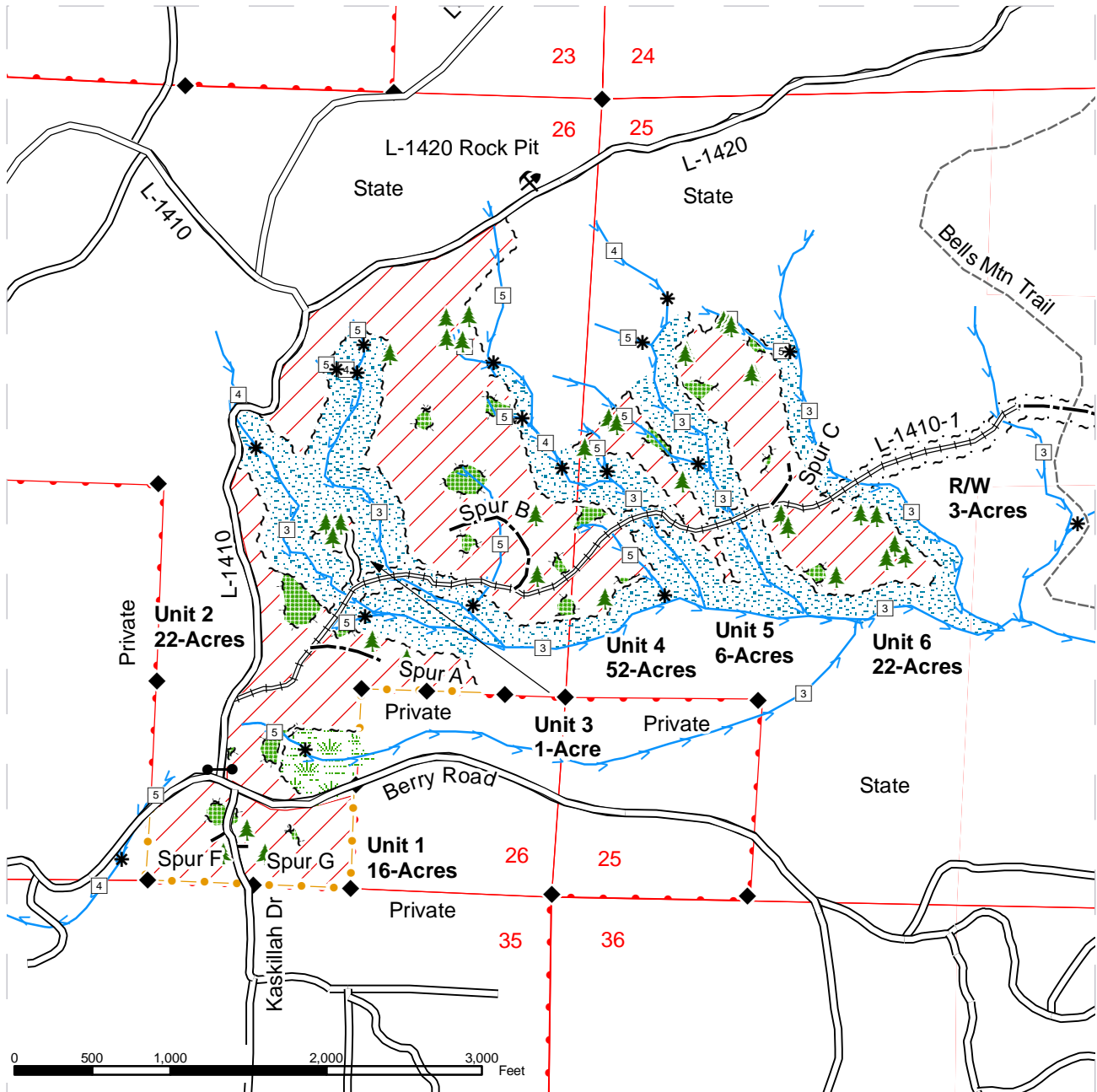
FEES: \$71,480.00 is due on day of sale. \$9.00 per MBF is due upon removal. These are in addition to the bid price.

SPECIAL REMARKS: Gated just north of Berry Road on L-1410; PCP 1-1 required. See driving map for gate locations. Gate keys may be obtained from the Pacific Cascade Region office.

TIMBER SALE MAP

SALE NAME: BERRY NICE
AGREEMENT#: 30-084261
TOWNSHIP(S): T04R03E, T04R04E
TRUST(S): State Forest Board Transfer (1)

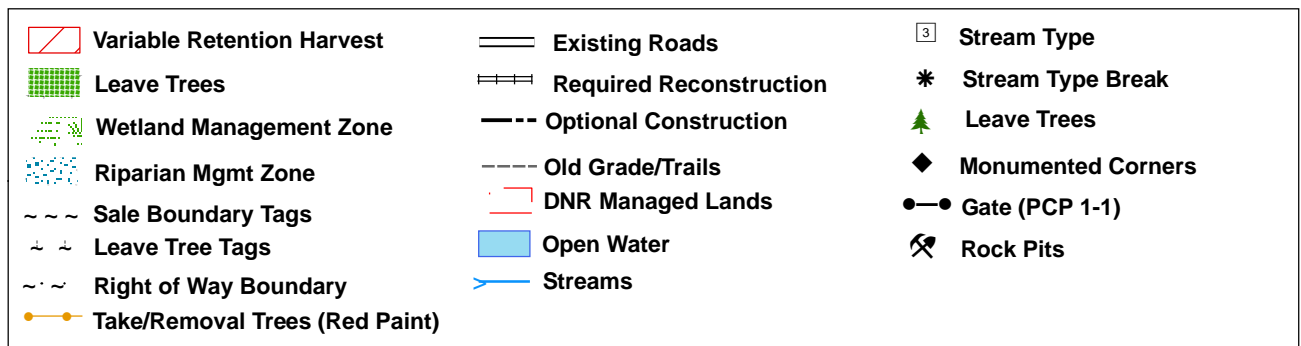
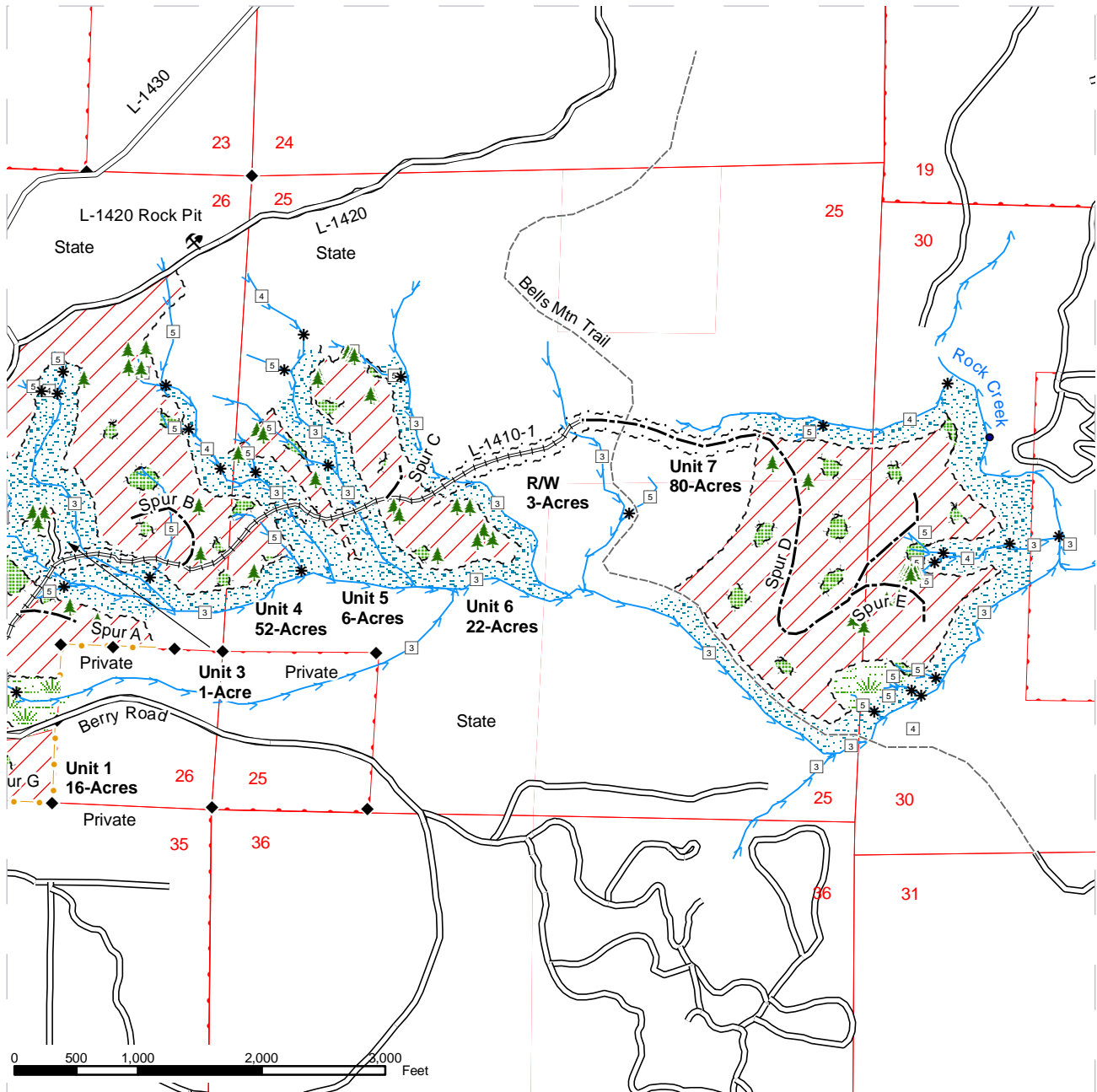
REGION: Pacific Cascade
COUNTY(S): CLARK
ELEVATION RGE: 810-1902



TIMBER SALE MAP

SALE NAME: BERRY NICE
AGREEMENT#: 30-084261
TOWNSHIP(S): T04R03E, T04R04E
TRUST(S): State Forest Board Transfer (1)

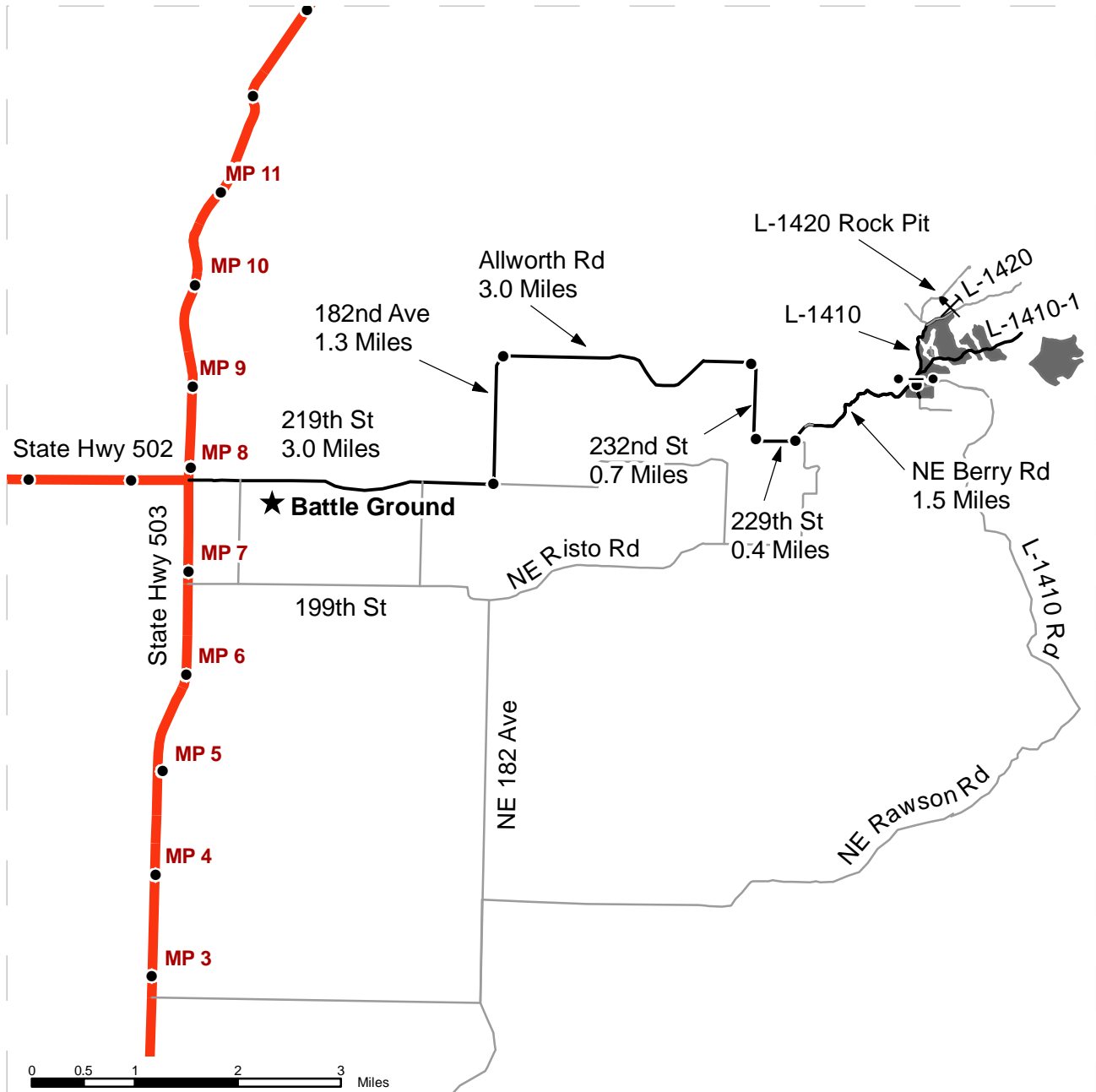
REGION: Pacific Cascade
COUNTY(S): CLARK
ELEVATION RGE: 810-1902



DRIVING MAP

SALE NAME: BERRY NICE
AGREEMENT#: 30-084261
TOWNSHIP(S): T 04 N R 03 E; T 04 N R 04 E
TRUST(S): Forest Board Transfer (01)

REGION: Pacific Cascade
COUNTY(S): Clark
ELEVATION RGE: 800-1600



- Timber Sale Unit
- Haul Route
- Other Route
- Highways
- Distance Indicator
- Gate (PCP 1-1)
- Rock Pit

DRIVING DIRECTIONS:

From State Route 503 (milepost 7.9) turn east onto NE 219th Street/Main St. and follow for 3 miles. Turn north onto NE 182nd Avenue and follow for 1.3 miles. Turn east on Allworth Street and follow for 3.0 miles. Turn south on NE 232nd Avenue and follow for 0.7 miles. Turn east onto 229th for 0.4 miles and continue east onto NE Berry Road for 1.5 miles. Unit 1 is located on the right at the intersection of NE Berry Road and Kaskillah Dr. To access Units 2-7 turn left onto the L-1410 (yellow gate across from Kaskillah Dr) and follow for approximately 500 feet to the L-1410-1. Unit 2 is immediately on the right. Follow the L-1410-1 on foot/ORV for approximately 1.2 miles through Units 2-7.



TIMBER NOTICE OF SALE

SALE NAME: CHICKEN LITTLE

AGREEMENT NO: 30-084317

AUCTION: August 27, 2009 starting at 10:00 a.m., **COUNTY:** Cowlitz
Pacific Cascade Region Office, Castle Rock, WA

SALE LOCATION: Sale located approximately 7 miles south of Vader, WA

**PRODUCTS SOLD
AND SALE AREA:**

All timber, except leave trees marked with blue paint and snags existing prior to day of sale, bounded by the following: timber sale boundary tags, reprod, the P-1040, P-1010, and P-1000 roads in Unit 1; timber sale boundary tags, reprod, the P-1024A, P-1024, and P-1020 roads in Unit 2 on part(s) of Sections 6 all in Township 10 North, Range 2 West, Sections 1 all in Township 10 North, Range 3 West, W.M., containing 115 acres, more or less.

CERTIFICATION: This sale is certified under the Sustainable Forestry Initiative Standard (cert no: 164041)

ESTIMATED SALE VOLUMES AND QUALITY:

Species	Avg DBH	Ring Count	Total MBF	Total \$/MBF	MBF by Grade								UT
					1P	2P	3P	SM	1S	2S	3S	4S	
Douglas fir	22.4	9	3,483	\$156.50				435		2,394	555	99	
Red alder	16.6		78	\$267.00						25	32	21	
Red cedar	14.4		43	\$696.00							27	16	
Grand fir	16		8	\$40.00							7	1	
Maple	15.2		4	\$100.00							3	1	
Hemlock	10		1	\$40.00								1	
Sale Total			3,617										

MINIMUM BID: \$156.5/MBF (est. value \$596,000.00) **BID METHOD:** Sealed Bids

**PERFORMANCE
SECURITY:**

\$100,000.00

SALE TYPE: MBF Scale

EXPIRATION DATE: October 31, 2010

ALLOCATION: Export Restricted

BIDDABLE SPECIES: Douglas fir

BID DEPOSIT: \$59,600.00 or Bid Bond. Said deposit shall constitute an opening bid at the appraised price.

HARVEST METHOD: Shovel and Track skidder. Ground base equipment will not be allowed on slopes over 35%. See clause H-140 and Schedule L for further harvest requirements. A detailed felling and yarding plan shall be required prior to any harvest activities, and approved in writing by the Contract Administrator.

ROADS: 154.80 stations of required pre-haul maintenance. 30.69 stations of required road abandonment. Rock for road work under this contract may be obtained from any commercial source, as approved in writing by the Contract Administrator. A maximum of 303 cubic yards of rock may be obtained from the crushed rock stockpile, at no expense to the Purchaser, located in the State's Barnes Drive Pit, located in Section 16, Township 10N, Range 2W, W.M. Road construction will not be permitted from October 31 to April 1 unless authorized in writing by the Contract Administrator.



TIMBER NOTICE OF SALE

ACREAGE DETERMINATION

CRUISE METHOD: The sale acres were determined by GPS. The sale area was cruised using a variable plot cruise method. Harvesting activities are estimated to be approximately 100% ground-based.

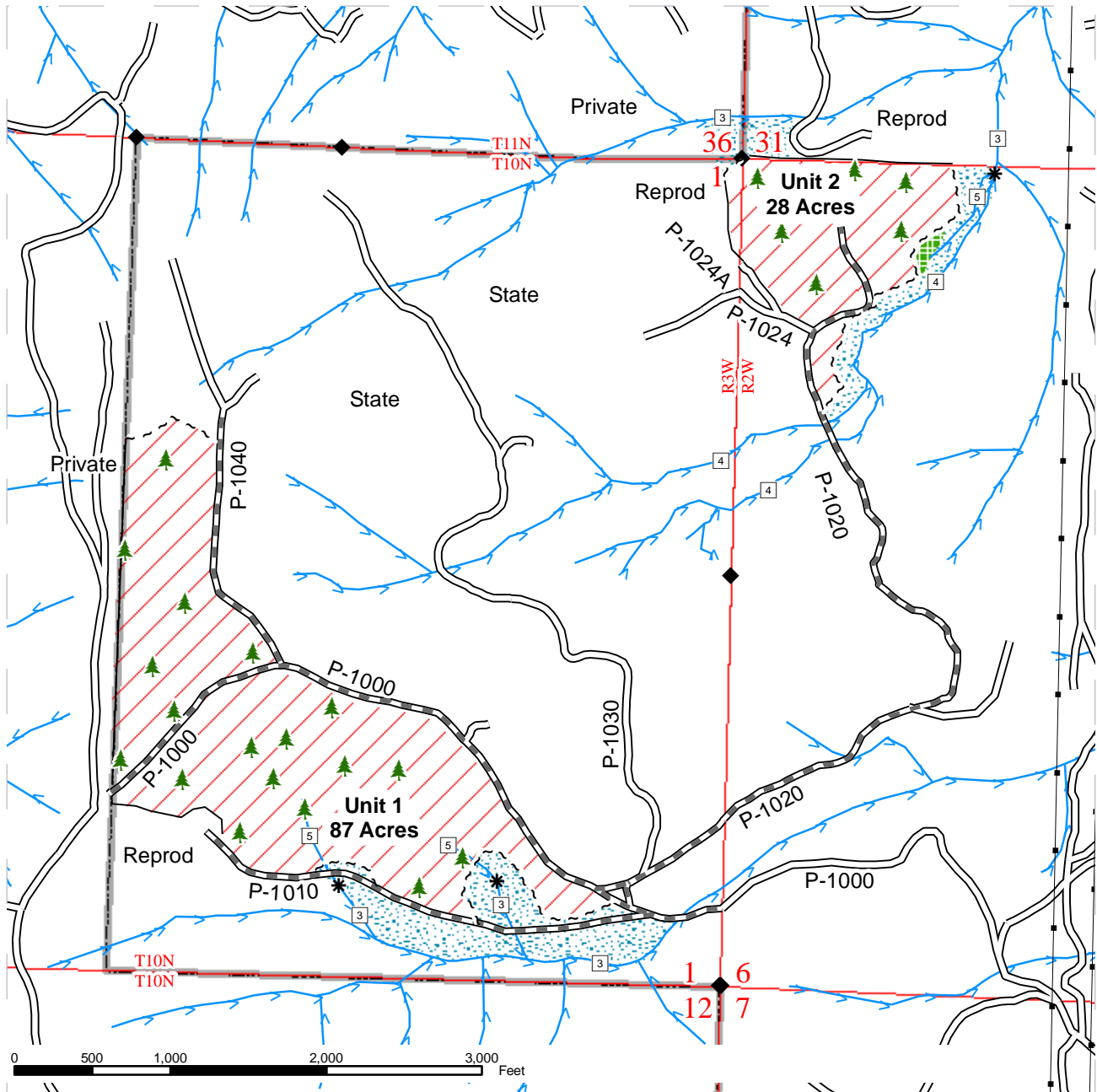
FEES: \$47,925.00 is due on day of sale. \$9.00 per MBF is due upon removal. These are in addition to the bid price.

SPECIAL REMARKS: This sale contains approximately 1,221 mbf of mini-peeler quality wood.

TIMBER SALE MAP

SALE NAME: Chicken Little
AGREEMENT#: 30-84317
TOWNSHIP(S): 10N, 2W & 10N, 3W
TRUST(S): Forest Board Transfer (01)

REGION: Pacific Cascade
COUNTY(S): Cowlitz
ELEVATION RGE: 975' - 1465'

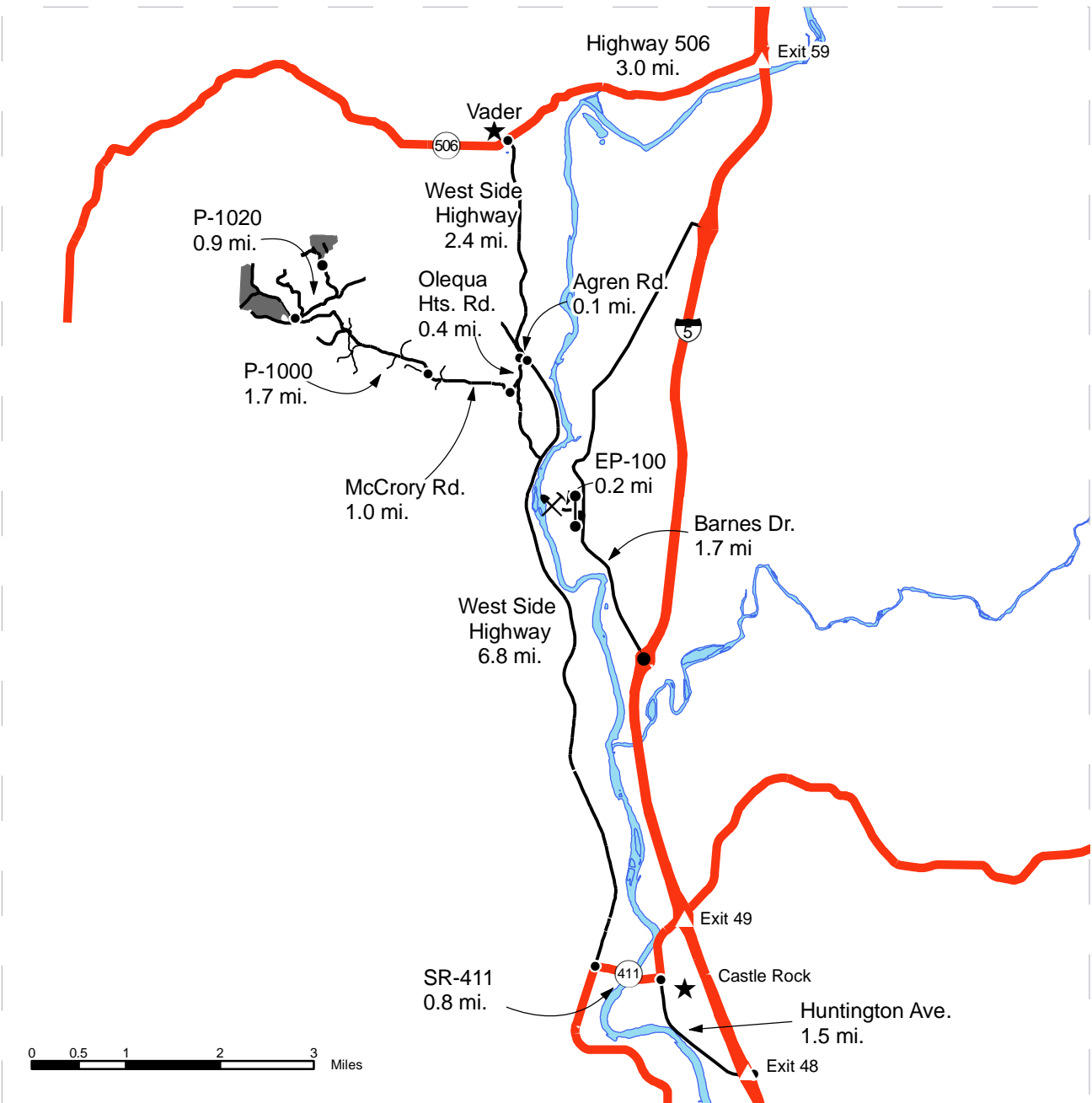


- | | | |
|------------------------|-------------------------------|-------------------|
| Sale Area | Existing Road | Streams |
| Leave Tree Area | Required Pre-haul Maintenance | Stream Type |
| Riparian Mgt Zone | Property Line | Stream Type Break |
| Sale Boundary Tags | Powerlines | Leave Trees |
| Sale Boundary (Reprod) | | |

DRIVING MAP

SALE NAME: Chicken Little
AGREEMENT#: 30-84317
TOWNSHIP (S): 10N, 2W & 10N, 3W
TRUST(S): State Forest Board Transfer (01)

REGION: Pacific Cascade
COUNTY(S): Cowlitz
ELEVATION RGE: 975' - 1465



<ul style="list-style-type: none"> — Highway — Haul Route Milepost △ Off Ramp ● Distance Indicator —●— GATE PCP 1-1 lock 	<p><u>DRIVING DIRECTIONS:</u></p> <p>From the North: Take I-5 South (exit 59) to SR-506 and follow for 3.0 miles. Turn left (south) onto West Side Highway and follow for 2.4 miles. Turn right (south) onto Agren Rd.</p> <p>From the South: Take I-5 north (exit 48) left (west) to Huntington Ave. and follow for 1.5 miles. Turn left (west) onto SR-411 and follow for 0.8 miles. Turn right onto West Side Highway and follow for 6.8 miles. Turn left onto Agren Rd.</p> <p>From Agren Rd. to Sale: Follow Agren Rd. 0.1 miles. Turn left (west) onto Olequa Hts. Rd. and follow for 0.4 miles. Turn right (west) onto McCrory Rd. for 1.0 miles. Continue on the P-1000 for 1.7 miles to Unit 1. Turn right (east) on the P-1020 for another 0.9 miles for Unit 2.</p>
--	---

TIMBER NOTICE OF SALE

SALE NAME: SNOWLINE

AGREEMENT NO: 30-083252

AUCTION: August 26, 2009 starting at 10:00 a.m.,
Northwest Region Office, Sedro Woolley, WA

COUNTY: Skagit

SALE LOCATION: Sale located approximately 21 miles northeast of Sedro-Woolley

PRODUCTS SOLD

AND SALE AREA:

All timber bounded by white timber sale boundary tags, property line, adjacent young stands, and the existing HA-ML Road, except trees marked with blue paint on the bole and root collar, forest products tagged out by yellow leave tree tags and blue special management tags, in Units #1.

All timber bounded by white timber sale boundary tags, property lines, and adjacent young stands, except trees marked with blue paint on the bole and root collar, forest products tagged out with yellow leave tree tags, and forest products tagged out by blue special management tags in Unit #2.

All timber tagged out by blue special management tags in the southeast corner of Unit #2.

All timber as described in Schedule B for removal, located in RMZ thinning areas tagged out by blue special management tags within Unit #2.

All timber bounded by orange right of way tags

The above described products on part(s) of Sections 33 and 34 all in Township 36 North, Range 5 East, W.M., containing 70 acres, more or less.

CERTIFICATION:

ESTIMATED SALE VOLUMES AND QUALITY:

Species	Avg DBH	Ring Count	Total MBF	MBF by Grade								UT
				1P	2P	3P	SM	1S	2S	3S	4S	
Hemlock	15	8	2,904						1,285	1,279	340	
Red cedar	15		238							207	31	
Douglas fir	23	8	226						174	47	5	
Cottonwood	20		62					43	16		3	
Red alder	15		40						11		29	
Silver fir	22		20						15	4	1	
Sale Total			3,490									

MINIMUM BID: \$290,000.00

BID METHOD: Sealed Bids

PERFORMANCE

SECURITY: \$58,000.00

SALE TYPE: Lump Sum

EXPIRATION DATE: September 30, 2010

ALLOCATION: Export Restricted

BID DEPOSIT: \$29,000.00 or Bid Bond. Said deposit shall constitute an opening bid at the appraised price.

HARVEST METHOD: Cable; cable or shovel on slopes 30% or less. Falling and Yarding will not be permitted from November 1 to March 31 unless authorized in writing by the Contract Administrator

TIMBER NOTICE OF SALE

(THIS PERTAINS TO GROUND-BASED EQUIPMENT ONLY) to reduce soil damage and erosion.

ROADS:

41.72 stations of optional construction. 41.72 stations of road to be abandoned if built.

Development of an existing gravel source (Section 2 Pit) at station 17+93 of the MD-03 Road will involve processing rock to generate approximately 1,545 cubic yards gravel surfacing.

Development of a proposed hardrock source (Snowline Hardrock Pit) at station 4+65 of the SK-3379 Road will involve clearing, stripping, drilling, shooting, and processing rock to generate approximately 206 cubic yards of rip rap and approximately 3340 cubic yards of subgrade ballast rock. This rock is available at no cost on State land.

Road construction, road reconstruction, road abandonment, and the hauling of rock will not be permitted from November 1 to March 31 unless authorized in writing by the Contract Administrator to reduce soil damage and siltation. The hauling of forest products will not be permitted from November 1 to March 31 unless authorized in writing by the Contract Administrator to reduce soil damage and siltation.

ACREAGE DETERMINATION

CRUISE METHOD:

Acres determined by Hand traverse. 72.5 acres gross. 1.2 acres deducted for green tree retention clumps and 1.5 acres deducted for existing road. 69.8 acres net. Cruised using variable plot method. Expansion factor used is 54.45. Sighting height is 4.5 feet. Grid size plot spacing is 240 x 200 feet in Units 1, 2, RMZ thinning, and right-of-way. Plot ratio cruise count is 1:1 in Units 1, 2, and right-of-way; cruised all in RMZ thinning. Plot 10 plots were taken in Unit 1, 40 plots taken in Unit 2 (including right-of-way), and 7 plots taken in RMZ thinning, for a total of 57 plots.

FEES:

Purchaser shall furnish the State with a check made payable to Sierra Pacific Industries in the amount of \$7,961.00 on the day of sale for permit #55-083192, and road use. \$46,242.50 is due on day of sale. \$9.00 per MBF is due upon removal. These are in addition to the bid price.

SPECIAL REMARKS:

1) The SK-3379 from station 28+41 to 41+72 shall be constructed and abandoned between April 1 and October 31 of the same year. This requirement may not be waived.

2) The railcar bridge at station 12+60 of the SK-33 road has a load rating of only 32 tons for an AASHTO Type 3S2 vehicle load. The purchaser may elect to increase the load rating on this bridge to an HS-20 "highway legal" load by installing a prefabricated mid-span support available from Sierra Pacific Industries. However, due to fisheries impacts, this prefabricated mid-span support can only be installed, used, and removed during the seasonal window of April 15 to September 30 of any given year. If the purchaser elects to install the prefabricated mid-span support, then the project will be treated as a reimbursable access road project work order (ARPWO) in the usual fashion.

3) Within the approximately 0.5 acre area bounded by blue special management tags in the southeast corner of Unit #2, ground-based harvest activities will not be allowed from October 31 to June 1. This requirement may not be waived.

4) Blue special management tags mark the RMZ boundary..

5) HPA pending with WDFW.

Schedule B
Snowline RMZ Thinning Prescription

Riparian thinning areas are bound by blue special management unit boundary tags on the outer edge and white timber sale boundary tags on the inner edge. Within these special management units, the following take trees may be harvested:

- All timber, except for: an average of 170-180 of the largest trees per acre including yarding corridors. Leave trees must be spaced approximately 16' x 16' apart including yarding corridors.

Additionally, within the special management units, five trees per acre from the largest diameter class removed must be felled and remain on site as down woody debris recruitment. The selected trees must be within 50' of the white timber sale tags within the special management unit. Selected trees must be felled toward the streams where feasible and will be distributed throughout the RMZ thinning units. These trees do not count as leave trees. The trees will be distributed along the affected streams as follows:

Stream	Trees to be felled
F	10
DC	4
E	8
D/CA	15

Cable Corridors:

All proposed corridors must be approved by the Contract Administrator prior to falling trees in the corridor. Corridors will be limited to 12-feet including rub trees. Corridors will be at least 100 feet apart when parallel as measured from the center of the corridors. When radial yarding corridors are required from a central landing, the distance between yarding corridors must be no closer than 100 feet where the corridor leaves the unit as measured from the center of the corridors. Where possible, corridors should be located in a manner to minimize the damage to or removal of leave trees. When corridors are field located, only leave trees within 3 – 5 feet of the center of the corridor shall be removed prior to yarding. Following completion of yarding of each corridor, damaged leave trees within 6 feet of the center of the corridor may be felled and yarded to the landing. It is not required to remove all leave trees from the 12-foot corridor.

Compliance

1/20 acre fixed radius plots (26.3 feet) will be measured to determine trees per acre. The number of trees in a plot will be multiplied by 20 to determine the trees per acre for that plot. The average of all plots in a unit will determine the trees per acre for that unit. Only trees greater than or equal to 6" DBH will be counted towards leave tree targets.

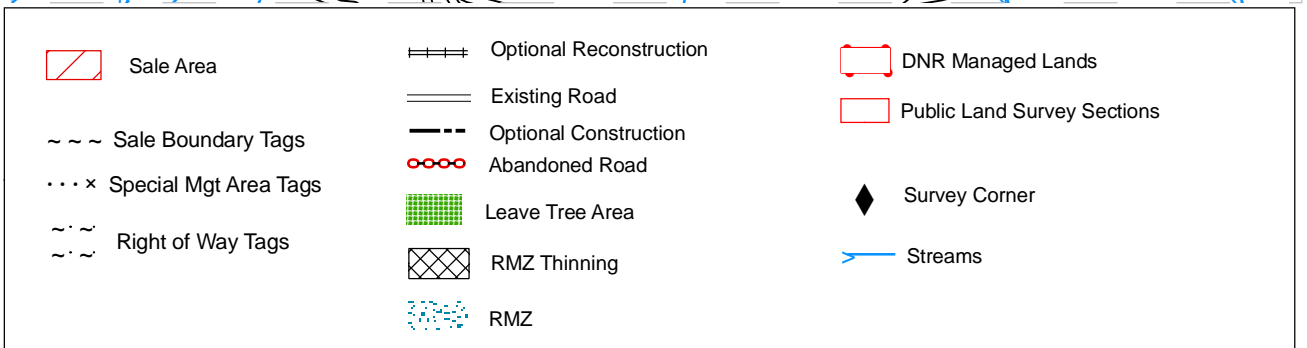
Certification of Fallers and Yarder Operators (additional requirements beyond those outlined in H-011)

The Contract Administrator and faller/harvester operator will jointly review the take tree selection criteria as outlined in Schedule B of the sale contract.

In conjunction with the Contract Administrator, the faller/harvest operator will mark a designated area as a test plot within the Snowline RMZ thinning area boundary. Satisfactory thinning of the test plot completes the certification process.

Certifications will be issued to individuals when they demonstrate to the Contract Administrator their ability to perform within the requirements set forth in the contract.

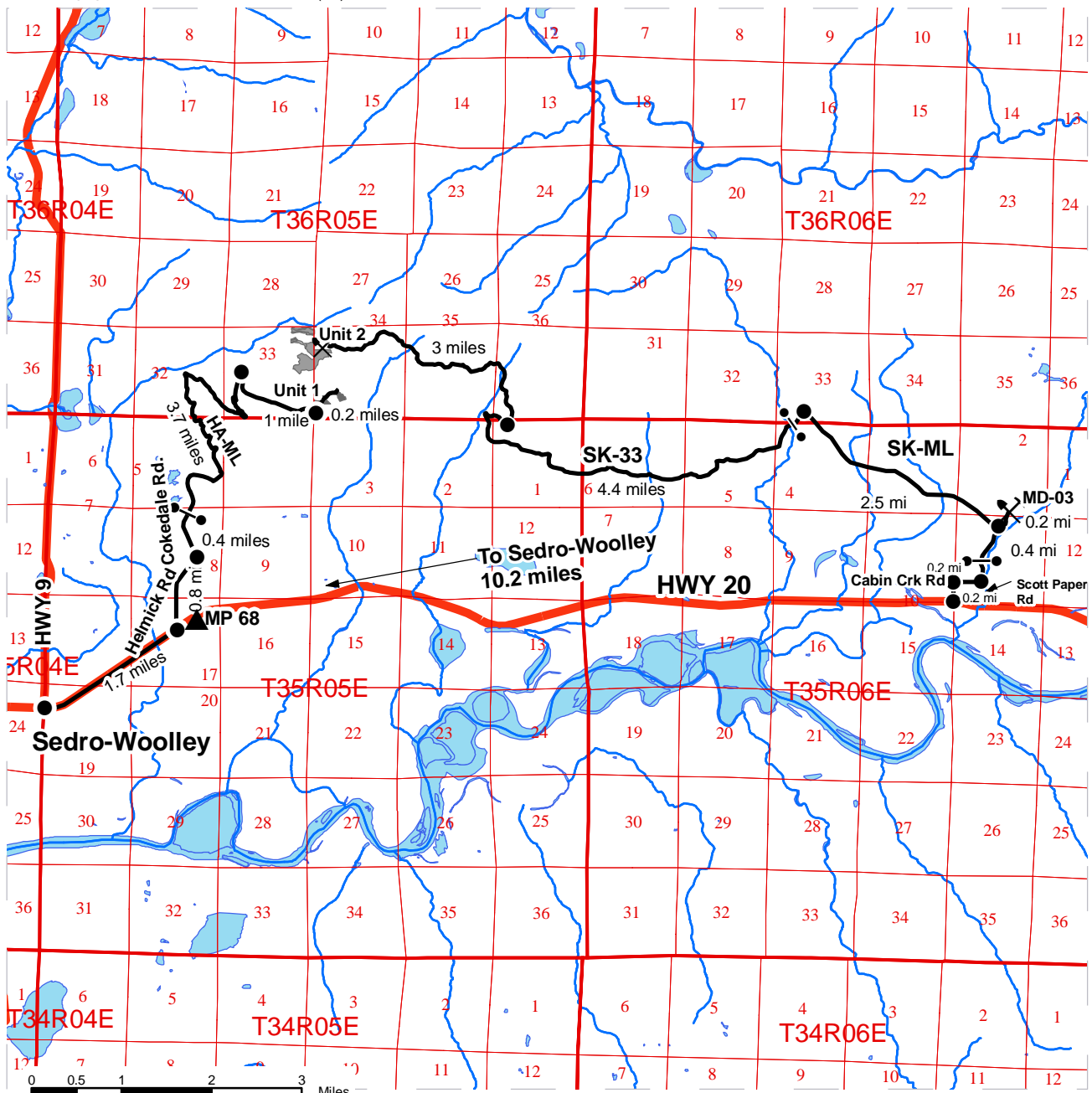
REGION: Northwest
COUNTY(S): Skagit
ELEVATION RGE: 2200' - 3170'



DRIVING MAP

SALE NAME: Snowline Unit 2
 AGREEMENT#: 83252
 TOWNSHIP(S): T36R05E
 TRUST(S): State Forest Transfer (01)

REGION: Northwest
 COUNTY(S): Skagit
 ELEVATION RGE: 2200'-3170'



- Highways
- Open Water
- Haul Route
- Distance Indicator

DRIVING DIRECTIONS:

Unit 1: From the intersection of Hwy 9 and Hwy 20, head east on Hwy 20 for 1.7 miles. Turn left onto Helnick Road and proceed for 0.8 miles. Turn left onto Cokedale Road, continue for 0.4 miles and go through the gate at the end of the road. Once through the gate, the road becomes the HA-ML. Continue on the HA-ML for 3.7 miles, turn right and proceed for 1 mile. At this point, veer left and continue for 0.2 miles to the unit edge.

Unit 2: From the intersection of Highway 9 and Highway 20, proceed east on Highway 20 for 10.2 miles. Turn left on Cabin Creek Rd. and proceed for 0.2 miles. Turn right onto Hamilton Cemetery Rd. and continue for 0.2 miles. Turn left onto the Scott Paper Rd. and continue for 0.2 miles to a gate. At this point, the road becomes the SK-ML. Continue for 2.9 miles and turn left onto the SK-33. Go through the gate at 0.2 miles and continue for 4.4 miles, veer to the left and continue for 3 miles until you reach the site of new road construction (SK-3379) into the unit.

Rock Pit: From the gate on the Scott Paper Rd., proceed 0.4 miles to the MD-03 Rd. Turn right and continue for 0.2 miles till you reach the rock pit.

TIMBER NOTICE OF SALE

SALE NAME: THOR

AGREEMENT NO: 30-084327

AUCTION: August 27, 2009 starting at 10:00 a.m., **COUNTY:** Thurston
Pacific Cascade Region Office, Castle Rock, WA

SALE LOCATION: Sale located approximately 5 miles south of Tenino, WA

**PRODUCTS SOLD
AND SALE AREA:**

All timber, except leave trees tagged out with yellow leave tree area boundary tags, trees banded with blue paint, pre-existing stumps, all down timber existing five years prior to the day of sale, all down timber greater than 60 inches in diameter bounded by the following: timber sale boundary tags, reprod, and OLC-1205 road in Unit 1; timber sale boundary tags and reprod in Unit 2; timber sales boundary tags, reprod, OLC-1400, OLC-1200, and OLC-1203 roads in Unit 3; timber sale boundary tags, reprod, property line, OLC-1400 road in Unit 4; timber sale boundary tags, reprod, property line, and OLC-300 road in Unit 5; timber within right-of-way boundary tags on part(s) of Sections 3 all in Township 15 North, Range 1 West, Sections 29 and 33 all in Township 16 North, Range 1 West, W.M., containing 113 acres, more or less.

CERTIFICATION: This sale is certified under the Sustainable Forestry Initiative Standard (cert no: 164041)

ESTIMATED SALE VOLUMES AND QUALITY:

Species	Avg DBH	Ring Count	Total MBF	MBF by Grade								UT
				1P	2P	3P	SM	1S	2S	3S	4S	
Douglas fir	23.1	8	2,685				668		1,696	247	74	
Red alder	16.4		564						108	243	213	
Maple	16.1		129						12	61	56	
Grand fir	11		23						8	8	7	
Red cedar	20.3		15							12	3	
Hemlock	11.5		7							6	1	
Sale Total			3,423									

MINIMUM BID: \$500,000.00 **BID METHOD:** Sealed Bids

PERFORMANCE SECURITY: \$100,000.00 **SALE TYPE:** Lump Sum

EXPIRATION DATE: September 30, 2011 **ALLOCATION:** Export Restricted

BID DEPOSIT: \$50,000.00 or Bid Bond. Said deposit shall constitute an opening bid at the appraised price.

HARVEST METHOD: Shovel, Track skidder and Cable. Ground-based harvesting equipment shall be restricted to slopes of 35% and less during dry soil conditions. Tracked Skidder for pole removal only. Motorized carriage may be needed on parts of Unit 4 and 5. Intermediate supports may be required. In Unit 5, all yellow painted western redcedar trees may be harvested provided the stump is cut at least 3 feet high. See clause H-140 and Schedule L for further harvest requirements. A detailed felling and yarding plan shall be required prior to any harvest activities and approved in writing by the Contract Administrator. Ground Based Yarding will not be permitted from November 1 to April 1 unless authorized in writing by the Contract Administrator.



TIMBER NOTICE OF SALE

ROADS: 24.09 stations of required construction. 24.95 stations of required reconstruction. 48.43 stations of optional construction. 26.04 stations of required pre-haul maintenance. 29.95 stations of required light road abandonment. 5.10 stations of required medium road abandonment. Rock for construction or pre-haul maintenance under this contract may be obtained at no cost to the Purchaser from the Northcraft Quarry located in Section 33, Township 16 North, Range 01 West, W.M. Hauling on the OLC-1200 road from the OLC-1200/OLC-1206 junction south to Skookumchuck Road is subject to authorization by the Contract Administrator. Any damage to any road resulting from any harvest operations will be repaired at the Purchasers expense unless authorized by the Contract Administrator. The hauling of forest products will not be permitted from January 1 to December 31 unless authorized in writing by the Contract Administrator. The hauling of forest products will not be permitted on the OLC-300, OLC-1000, and OLC-1200 roads during weekends and State recognized holidays, unless authorized in writing by the Contract Administrator .

ACREAGE DETERMINATION

CRUISE METHOD: Acreage was determined by GPS. Cruise was completed using variable plot cruise methods. Harvesting activities are estimated to be 35% cable harvesting and 65% ground-based harvesting.

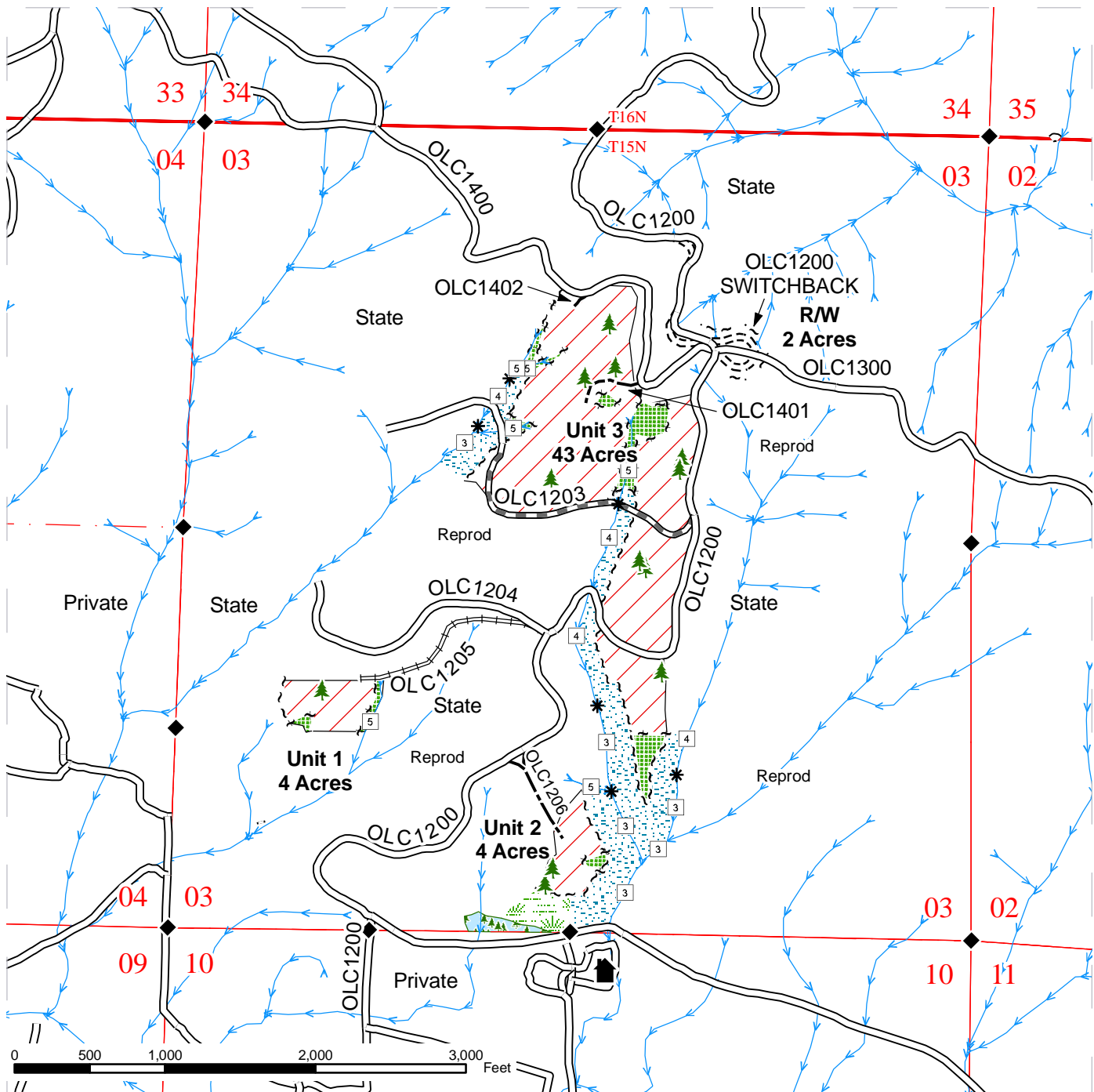
FEES: \$45,360.00 is due on day of sale. \$9.00 per MBF is due upon removal. These are in addition to the bid price.

SPECIAL REMARKS: A PCP 1-1 key may be needed to unlock the gate on the OLC-1000 and OLC-300 roads. See driving map for gate location. Gate keys can be obtained from the Pacific Cascade Region office. Timber sale may contain poles.

TIMBER SALE MAP

SALE NAME: THOR
AGREEMENT#: 30-084327
TOWNSHIP(S): T15R01W
TRUST(S): State Forest Board Transfer (01)

REGION: Pacific Cascade
COUNTY(S): Thurston
ELEVATION RGE: 351' to 996'



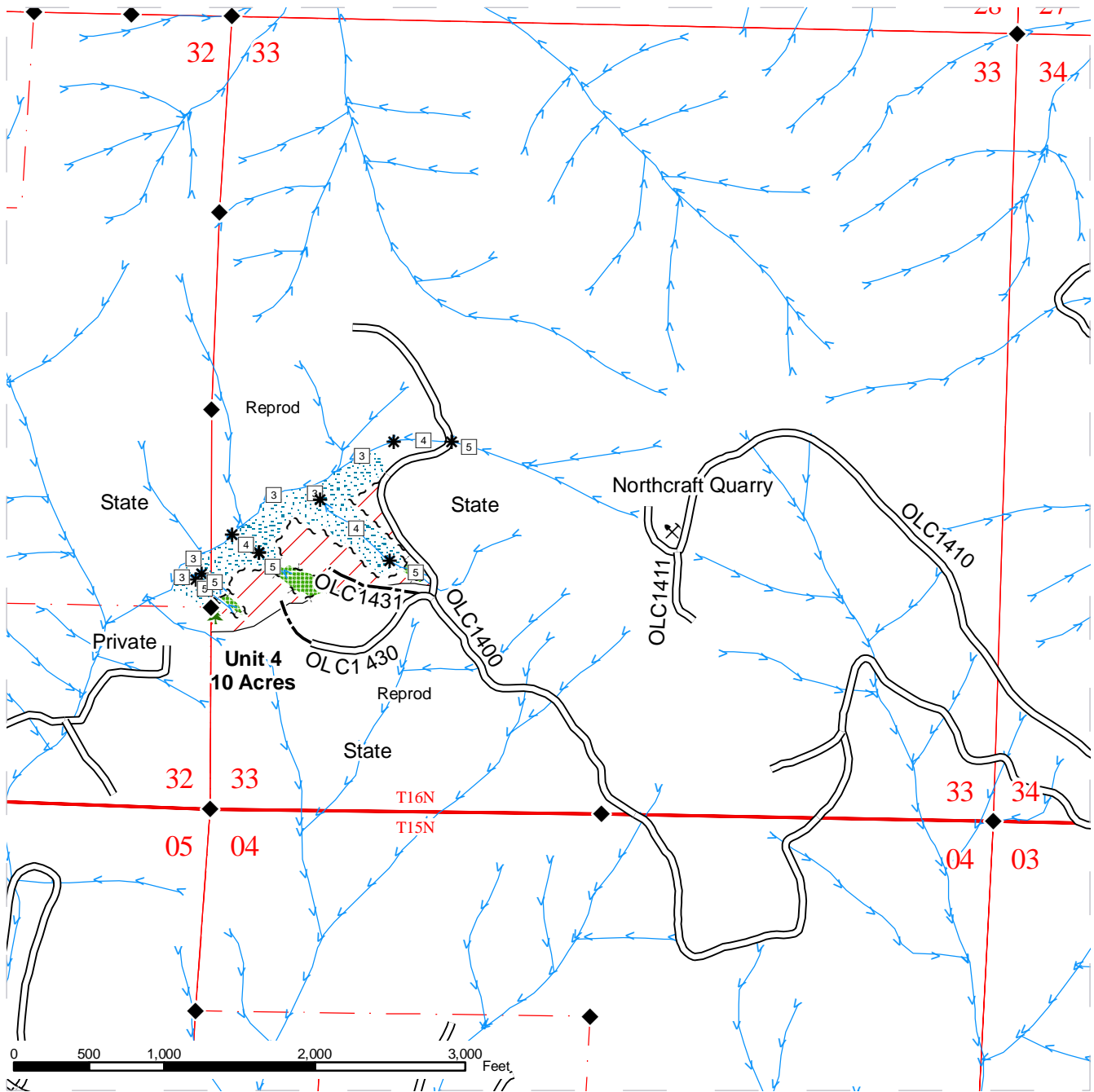
Sale Area	Sale Boundary Tags	Leave Trees	Existing Road
Leave Trees	Leave Tree Tags	Rock Pit	Required Construction
Riparian Mgt Zone	Right-of-Way Tags	Stream Type	Required Reconstruction
Wetland Mgt Zone	Reprod	Stream Type Break	Optional Construction
Forested Wetland	DNR Managed Lands	House	Required Pre-Haul
Streams	Fence	Monumented Corners	



TIMBER SALE MAP

SALE NAME: THOR
 AGREEMENT#: 30-084327
 TOWNSHIP(S): T15R01W
 TRUST(S): State Forest Board Transfer (01)

REGION: Pacific Cascade
 COUNTY(S): Thurston
 ELEVATION RGE: 351' to 996'



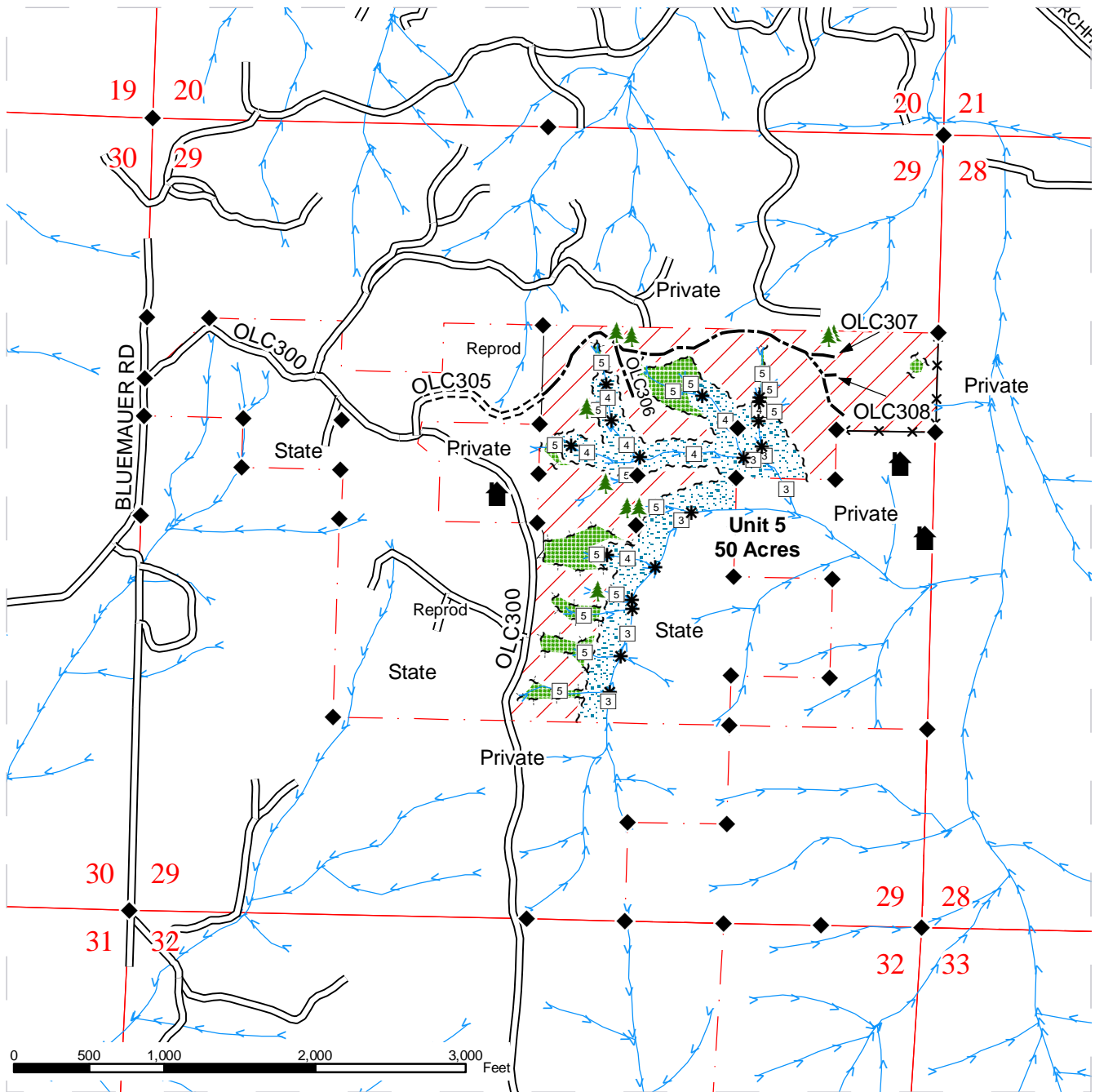
	Sale Area		Sale Boundary Tags		Leave Trees		Existing Road
	Leave Trees		Leave Tree Tags		Rock Pit		Required Construction
	Riparian Mgt Zone		Right-of-Way Tags		Stream Type		Required Reconstruction
	Wetland Mgt Zone		Reprod		Stream Type Break		Optional Construction
	Forested Wetland		DNR Managed Lands		House		Required Pre-Haul
	Streams		Fence		Monumented Corners		



TIMBER SALE MAP

SALE NAME: THOR
 AGREEMENT#: 30-084327
 TOWNSHIP(S): T15R01W
 TRUST(S): State Forest Board Transfer (01)

REGION: Pacific Cascade
 COUNTY(S): Thurston
 ELEVATION RGE: 351' to 996'



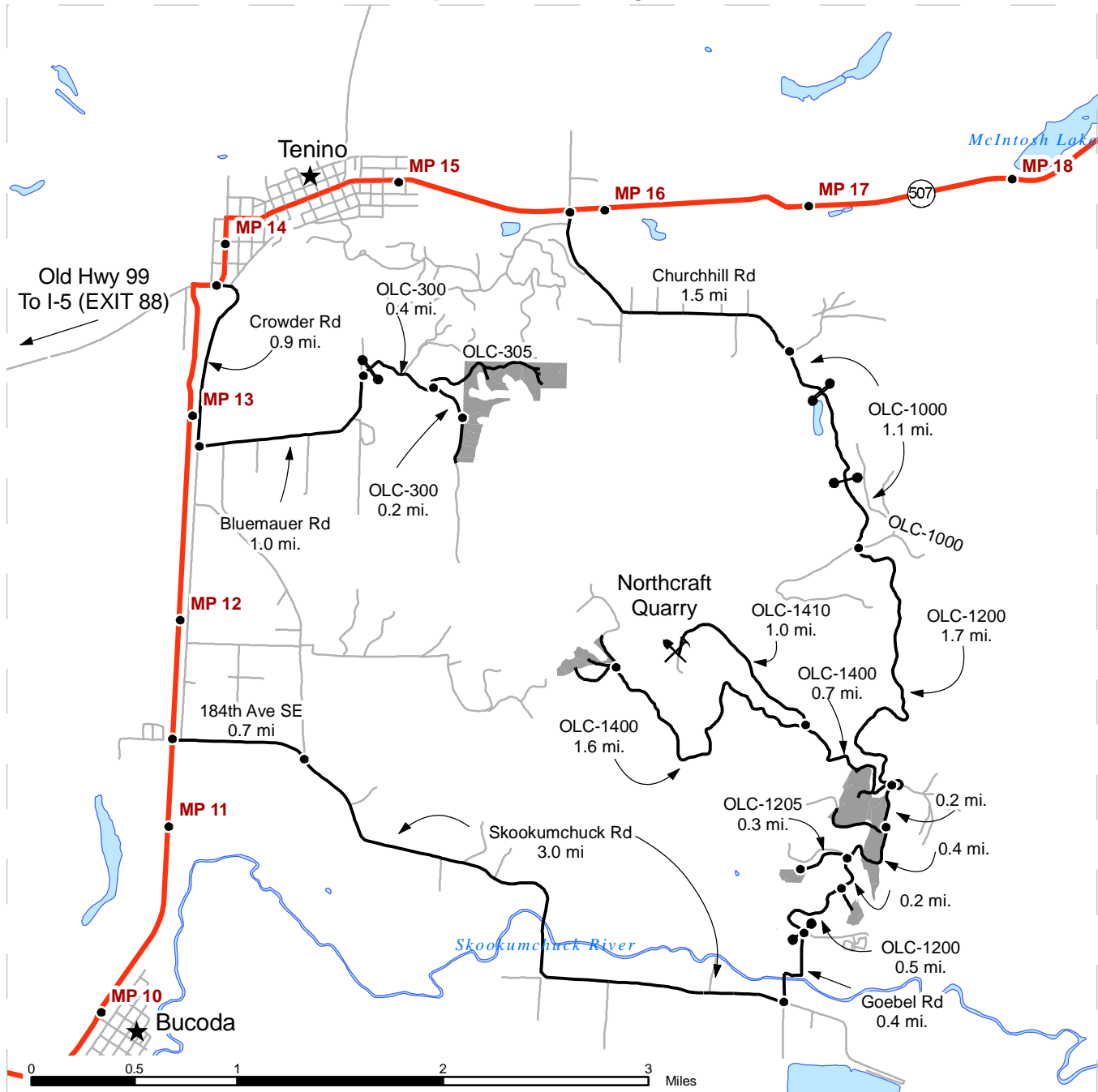
Sale Area	Sale Boundary Tags	Leave Trees	Existing Road
Leave Trees	Leave Tree Tags	Rock Pit	Required Construction
Riparian Mgt Zone	Right-of-Way Tags	Stream Type	Required Reconstruction
Wetland Mgt Zone	Reprod	Stream Type Break	Optional Construction
Forested Wetland	DNR Managed Lands	House	Required Pre-Haul
Streams	Fence	Monumented Corners	

DRIVING MAP

SALE NAME: THOR
 AGREEMENT#: 30-084327
 TRUST(S): State Forest Board Transfer (01)

REGION: Pacific Cascade
 COUNTY(S): Thurston
 ELEVATION RGE: 351ft. - 996ft.

Township 15 & 16 North, Range 01 West, W.M.



- Highways
- Haul Route
- Milepost
- Distance Indicator
- Gate (PCP 1-1)
- ⛏ Rock Pit

DRIVING DIRECTIONS:

From SR 507 at milepost 15.8 turn south onto Churchhill Rd.
 Follow Churchhill Rd. for 1.5 miles to OLC-1000 gravel road.
 Turn south onto OLC-1000 and follow for 1.1 miles to OLC-1000/OLC-1200 junction.
 Continue straight onto the OLC-1200 and follow for 1.7 miles.
 To Unit 4: Turn west onto OLC-1400 and follow for 2.3 miles to Unit 4.
 To Units 1-3: Continue south on OLC-1200 for 0.2 miles to Unit 3.
 Continue past Unit 3 0.4 miles to OLC-1205 and Unit 1.
 Continue past OLC-1205 for 0.2 miles to OLC-1206 and Unit 2.
 To Unit 5: From SR 507 at mile post 13.7 head east on Crowder Rd.
 Follow for 0.9 miles to Bluemauer Rd.
 Turn east on Bluemauer Rd. and follow for 1.0 miles to OLC-300.
 Turn east on to OLC-300 and follow for 0.4 miles to the OLC-305.
 Continue on OLC-300 for another 0.2 miles to Unit 5.





TIMBER NOTICE OF SALE

SALE NAME: *HIGH N DRY*

AGREEMENT NO: 30-084302

AUCTION: August 26, 2009 starting at 10:00 a.m.,
Olympic Region Office, Forks, WA

COUNTY: Clallam

SALE LOCATION: Sale located approximately 8 miles west of Forks, WA

**PRODUCTS SOLD
AND SALE AREA:**

All timber except trees marked with blue paint, bounded by timber sale boundary tags and property lines in Unit #1; all timber except trees marked with blue paint, bounded by timber sale boundary tags, property lines and special management unit boundary tags in Unit #2; all timber bounded by right of way boundary tags on part(s) of Sections 21 all in Township 28 North, Range 14 West, W.M., containing 40 acres, more or less.

CERTIFICATION: This sale is certified under the Sustainable Forestry Initiative Standard (cert no: 164041)

ESTIMATED SALE VOLUMES AND QUALITY:

Species	Avg DBH	Ring Count	Total MBF	MBF by Grade								UT
				1P	2P	3P	SM	1S	2S	3S	4S	
Hemlock	15.9	4	1,029				46		405	445	132	
Douglas fir	18.5	4	182						57	108	18	
Spruce	18.5		19						9	8	2	
Red alder	11		7								7	
Sale Total			1,237									

MINIMUM BID: \$94,000.00

BID METHOD: Sealed Bids

**PERFORMANCE
SECURITY:**

\$18,800.00

SALE TYPE: Lump Sum

EXPIRATION DATE: September 30, 2010

ALLOCATION: Export Restricted

BID DEPOSIT: \$9,400.00 or Bid Bond. Said deposit shall constitute an opening bid at the appraised price.

HARVEST METHOD: Ground and/or cable methods - 100%. Shovel and tracked skidder D-5 equivalent or less and no rubber tired skidders will be allowed.

ROADS: 17.93 stations of optional construction. 17.81 stations of optional reconstruction. 18.31 stations of optional pre-haul maintenance. Purchaser maintenance on all roads used for the sale. Purchaser must strip approximately 1 acre in the Three Rivers Pit - see road plan for details.

ACREAGE DETERMINATION

CRUISE METHOD: Sale acreage was 100% GPS'd. Sale units were cruised using a variable plot sample with a BAF of 33.61F on a 220 x 220 foot grid for Unit #1, a BAF of 62.50F, 40.00F, and 33.61F on a 220 x 220 foot grid for the regeneration harvest portion of Unit #2 and 62.50F every 220 feet for the thinning portion of Unit #2.

FEES: \$16,390.00 is due on day of sale. \$9.00 per MBF is due upon removal. These are in addition to the bid price.



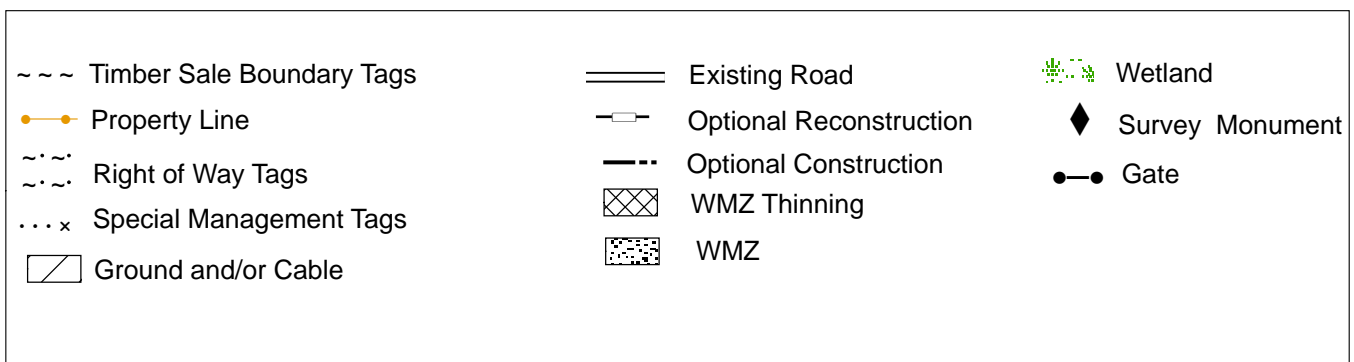
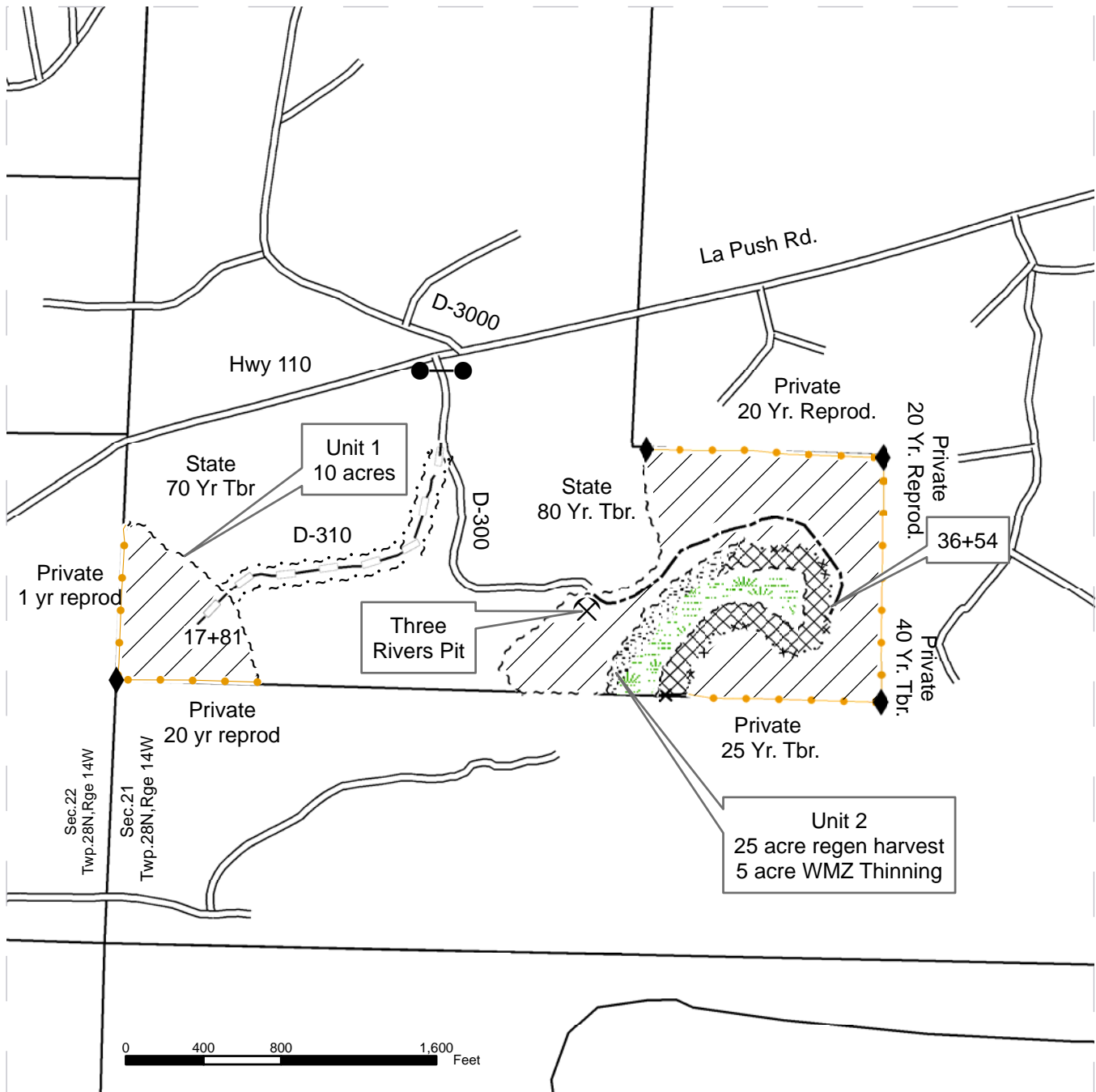
TIMBER NOTICE OF SALE

SPECIAL REMARKS: There is a locked gate located on the D-300 Road - contact the Olympic Region Dispatch Center at 360-374-2800 to obtain a AA-1 key.

TIMBER SALE MAP

SALE NAME: HIGH N DRY
AGREEMENT#: 30-084302
TOWNSHIP(S): 28N - 14W
TRUST(S): FOREST BOARD TRANSFER (01)

REGION: OLYMPIC
COUNTY(S): CLALLAM
ELEVATION RGE: 0 - 500 FEET

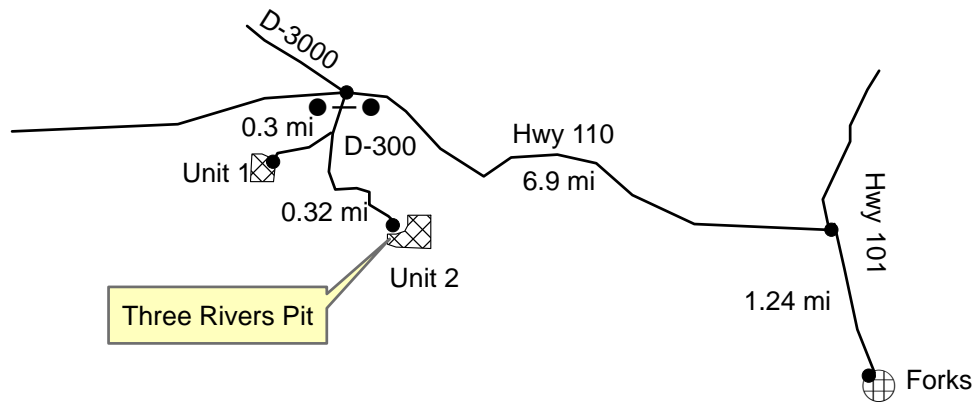


DRIVING MAP

SALE NAME: High N Dry
AGREEMENT#: 80-084302
TOWNSHIP(S): 28N-R14W
TRUST(S): Forest Board Transfer(01)

REGION: Olympic
COUNTY(S): Not defined.
ELEVATION RGE: 0-500 feet

Vicinity Map Not To Scale



Legend

- Gate
- ▣ Sale Area

DRIVING DIRECTIONS

Unit 1:
From Forks drive north on U.S. 101 1.2 miles to the junction with Hwy 110. Turn left on Hwy 110 and travel 6.9 miles to the junction with the D-300. Turn left on the D-300 to the sale area.



TIMBER NOTICE OF SALE

SALE NAME: STOCK PILE

AGREEMENT NO: 30-084498

AUCTION: August 27, 2009 starting at 10:00 a.m., **COUNTY:** Grays Harbor
Pacific Cascade Region Office, Castle Rock, WA

SALE LOCATION: Sale located approximately 4 miles east of the town of Malone, WA

PRODUCTS SOLD

AND SALE AREA: All timber, except leave trees bounded by yellow leave tree area tags, and leave trees marked with blue paint, bounded by timber sale boundary tags and right of way boundary tags on part(s) of Sections 11 all in Township 17 North, Range 5 West, W.M., containing 6 acres, more or less.

CERTIFICATION: This sale is certified under the Sustainable Forestry Initiative Standard (cert no: 164041)

ESTIMATED SALE VOLUMES AND QUALITY:

Species	Avg DBH	Ring Count	Total MBF	MBF by Grade								UT
				1P	2P	3P	SM	1S	2S	3S	4S	
Douglas fir			146						109	35	2	
Hemlock			49						27	18	4	
Red alder			13							6	7	
Red cedar			3							2	1	
Sale Total			211									

MINIMUM BID: \$34,000.00

BID METHOD: Sealed Bids

PERFORMANCE

SECURITY: \$6,800.00

SALE TYPE: Lump Sum

EXPIRATION DATE: October 31, 2009

ALLOCATION: Export Restricted

BID DEPOSIT: \$3,400.00 or Bid Bond. Said deposit shall constitute an opening bid at the appraised price.

HARVEST METHOD: Shovel Yarding will not be permitted from September 30 to April 1 unless authorized in writing by the Contract Administrator.

ROADS: There is no road construction associated with this sale. However, road maintenance will be required as specified in Clause C-050 and C-060 and as directed in the Road Plan.

ACREAGE DETERMINATION

CRUISE METHOD: The sale acres were determined by GIS measurement tools. The sale area was 100% cruised. Harvesting activities are estimated to be approximately 100% ground-based.

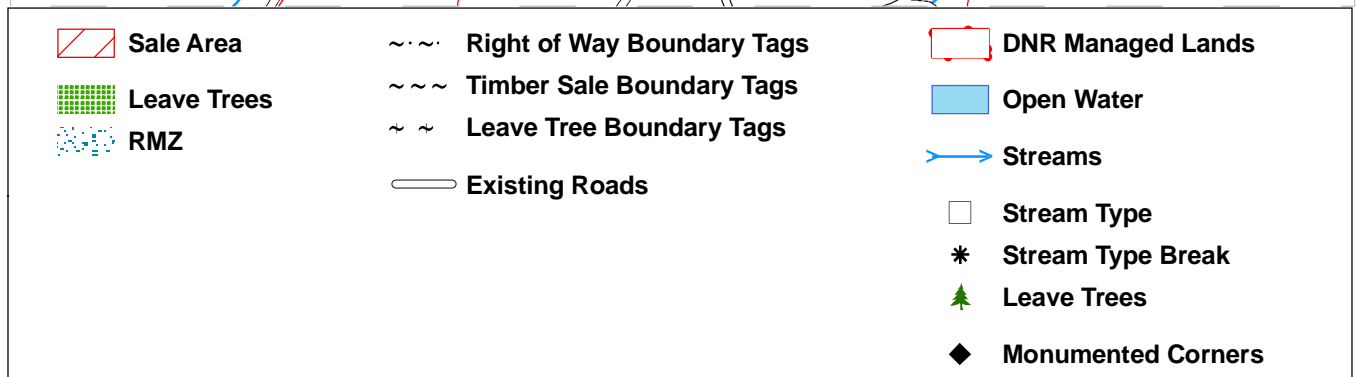
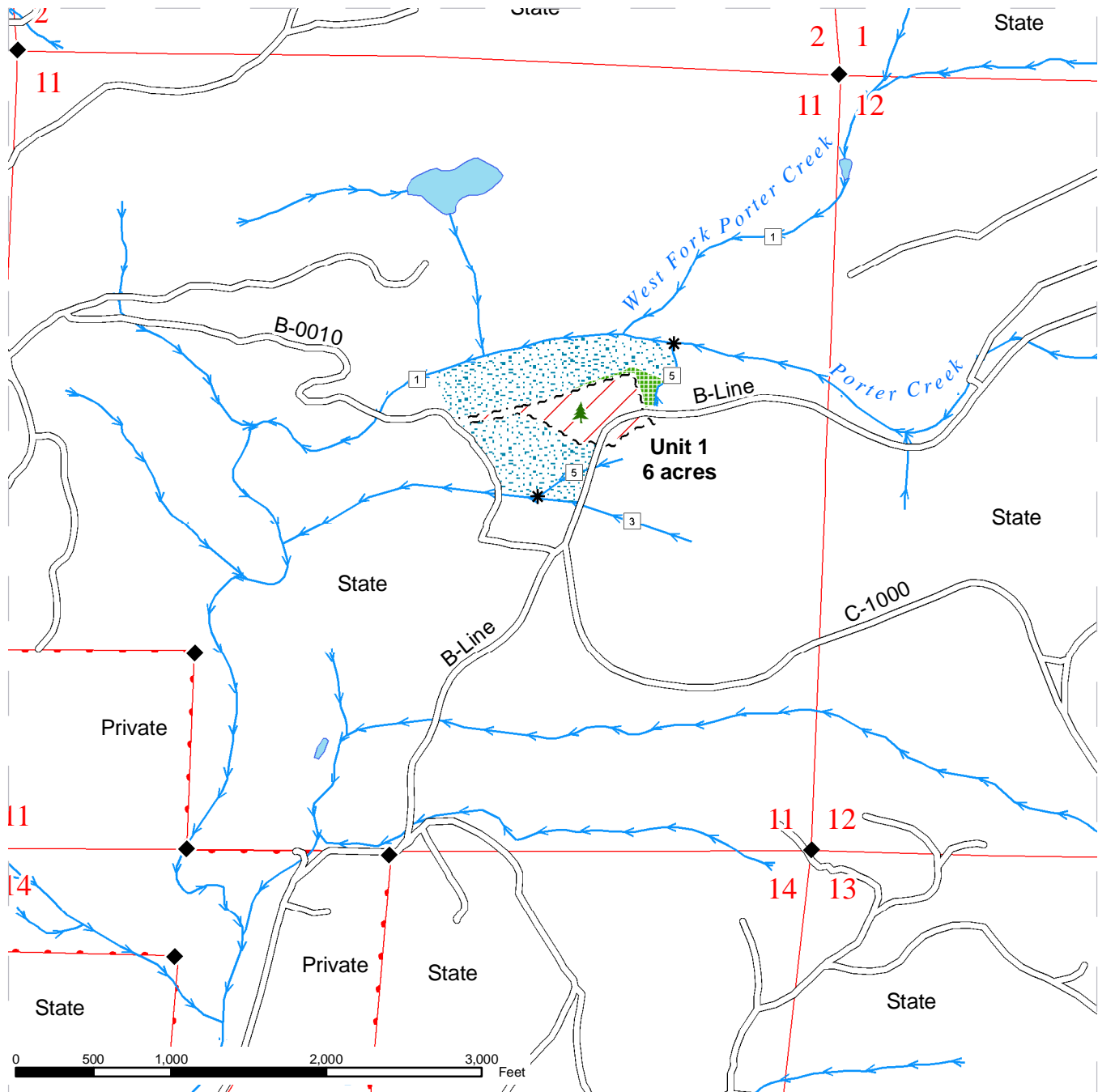
FEES: \$2,800.00 is due on day of sale. \$9.00 per MBF is due upon removal. These are in addition to the bid price.

SPECIAL REMARKS: None.

TIMBER SALE MAP

SALE NAME: Stock Pile
AGREEMENT#: 30-084498
TOWNSHIP(S): T17N R05W
TRUST(S): State Forest Board Purchase (02), Forest Board Repayment (42)

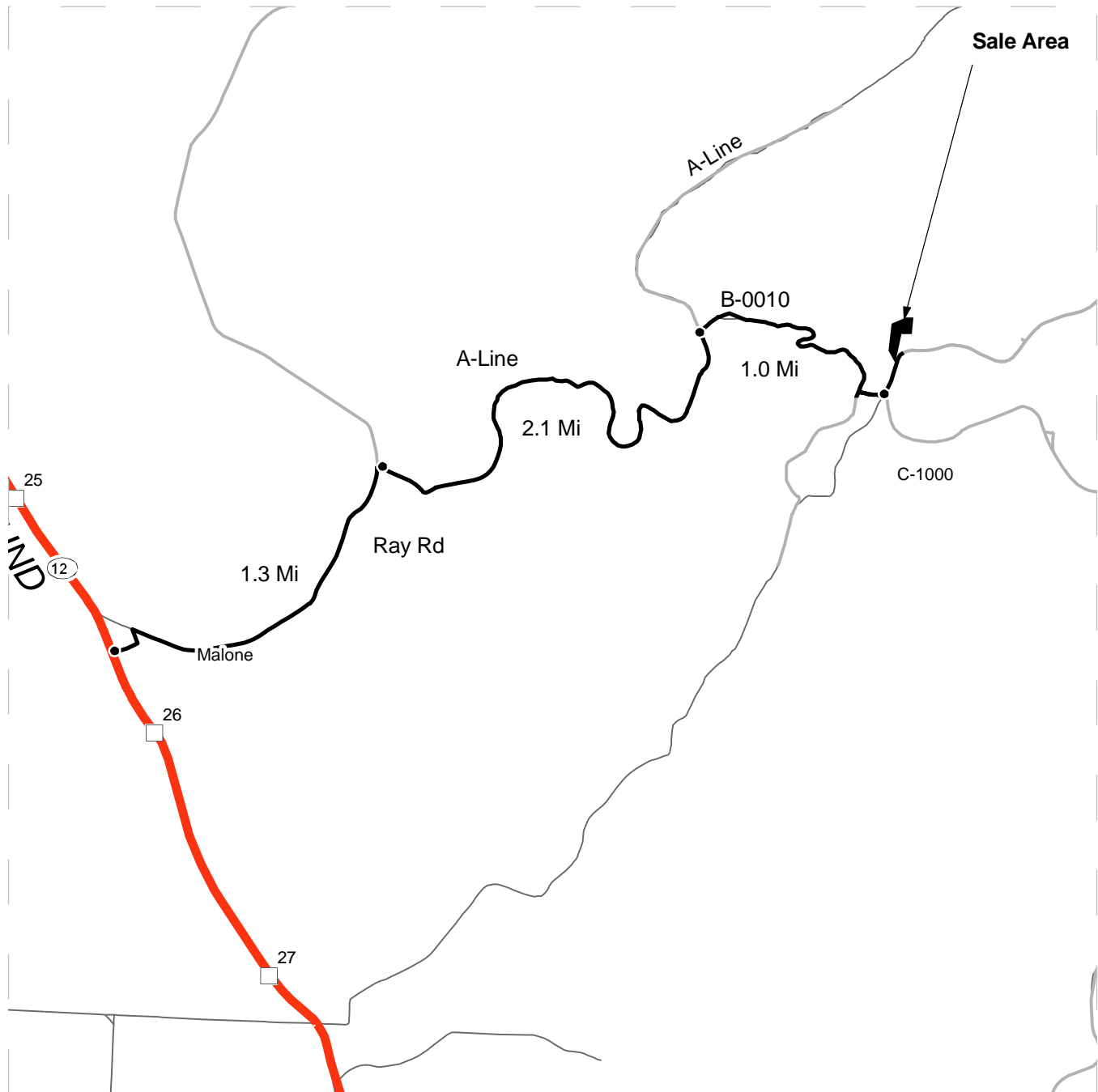
REGION: Pacific Cascade
COUNTY(S): Gray's Harbor
ELEVATION RGE: 350 Feet



DRIVING MAP

SALE NAME: Stock Pile
AGREEMENT#: 30-084498
TOWNSHIP(S): T17R05W
TRUST(S): State Forest Board Purchase (02), Forest Board Repayment (42)

REGION: Pacific Cascade Region
COUNTY(S): GRAYS HARBOR
ELEVATION RGE: 350 Feet



Timber Sale Unit

Highways

Haul Route

Other Route

Distance Indicator

Milepost

DRIVING DIRECTIONS:

From US 12 (milepost 12), turn northeast onto the Mox-Chehalis road and follow for 1.3 miles
Turn right (east), onto Ray Road and follow for 0.1 miles
Ray Road becomes the A-LINE, continue for 2.1 miles
Turn right (east), onto the B-LINE and follow for 1.3 miles



TIMBER NOTICE OF SALE

SALE NAME: MAINSAIL

AGREEMENT NO: 30-084300

AUCTION: August 26, 2009 starting at 10:00 a.m.,
Olympic Region Office, Forks, WA

COUNTY: Jefferson

SALE LOCATION: Sale located approximately 11 miles south of Forks, WA

PRODUCTS SOLD

AND SALE AREA: All timber, except trees marked with blue paint, bounded by timber sale boundary tags and property lines in Units #1, #2 and #3 on part(s) of Sections 19 and 20 all in Township 27 North, Range 12 West, W.M., containing 51 acres, more or less.

CERTIFICATION: This sale is certified under the Sustainable Forestry Initiative Standard (cert no: 164041)

ESTIMATED SALE VOLUMES AND QUALITY:

Species	Avg DBH	Ring Count	Total MBF	MBF by Grade								UT
				1P	2P	3P	SM	1S	2S	3S	4S	
Hemlock	12.6	5	771						162	427	182	
Silver fir	17.2		216						88	106	21	
Red cedar	12.1		106							55	51	
Spruce	18.2		24							22	2	
Douglas fir	10.8		8							6	2	
Sale Total			1,125									

MINIMUM BID: \$100,000.00

BID METHOD: Sealed Bids

PERFORMANCE

SECURITY: \$20,000.00

SALE TYPE: Lump Sum

EXPIRATION DATE: September 30, 2010

ALLOCATION: Export Restricted

BID DEPOSIT: \$10,000.00 or Bid Bond. Said deposit shall constitute an opening bid at the appraised price.

HARVEST METHOD: Ground - 100%. Limited to tracked equipment only.

ROADS: 12.91 stations of optional construction. 14.56 stations of optional pre-haul maintenance. Purchaser maintenance on the G-5000 Road, 1+46, 2+27, \$+44, and 6+20 spurs. Designated maintenance on all other roads used. Road construction will not be permitted from October 15 to April 15 unless authorized in writing by the Contract Administrator in Unit 3 only

ACREAGE DETERMINATION

CRUISE METHOD: Sale acreage was 100% GPS'd. Sale units were cruised using a variable plot sample with a BAF of 33.61F on a 240 x 240 foot grid for Unit #1 and a BAF of 46.94F on a 240 x 240 foot grid for Units #2 and #3. A 27% strip scale yielded approximately 40 cords of downed cedar salvage.

FEES: On the day of sale, Purchaser must provide the DNR with a cashier's check made payable to Rayonier Forest Resources in the amount of \$2,393.30 for a Road Use Permit. \$14,906.00 is due on day of sale. \$9.00 per MBF is due upon removal. These are in addition to the bid price.



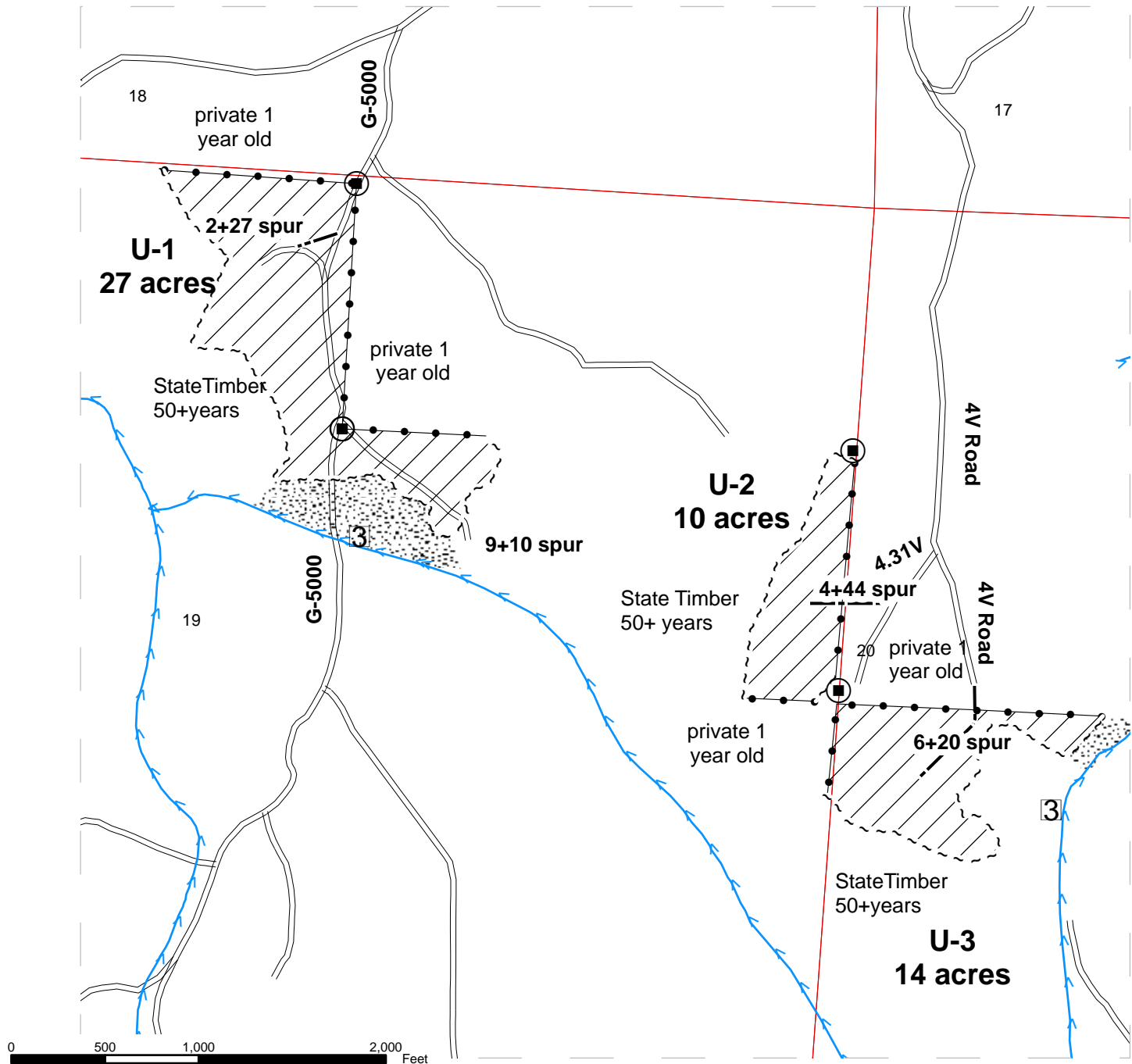
TIMBER NOTICE OF SALE

SPECIAL REMARKS: There are locked gates located at the junctions of Highway 101 and the 2V Road and at Highway 101 and the 4V Road - contact the Olympic Region Dispatch Center at 360-374-2800 to obtain a AA-1 key. In addition to the abovementioned volume - there are approximately 40 cords of down cedar salvage.

TIMBER SALE MAP

SALE NAME: MAINSAIL
 AGREEMENT#: 30-084300
 TOWNSHIP(S): 27N - 12W
 TRUST(S): CAPITOL GRANT (07)

REGION: OLYMPIC
 COUNTY(S): JEFFERSON
 ELEVATION RGE: 600 - 640 FEET



--- Timber Sale Boundary Tags

● Property Line

/ Ground Methods

RMZ

Existing Roads

Optional Construction

Survey Monuments

Streams


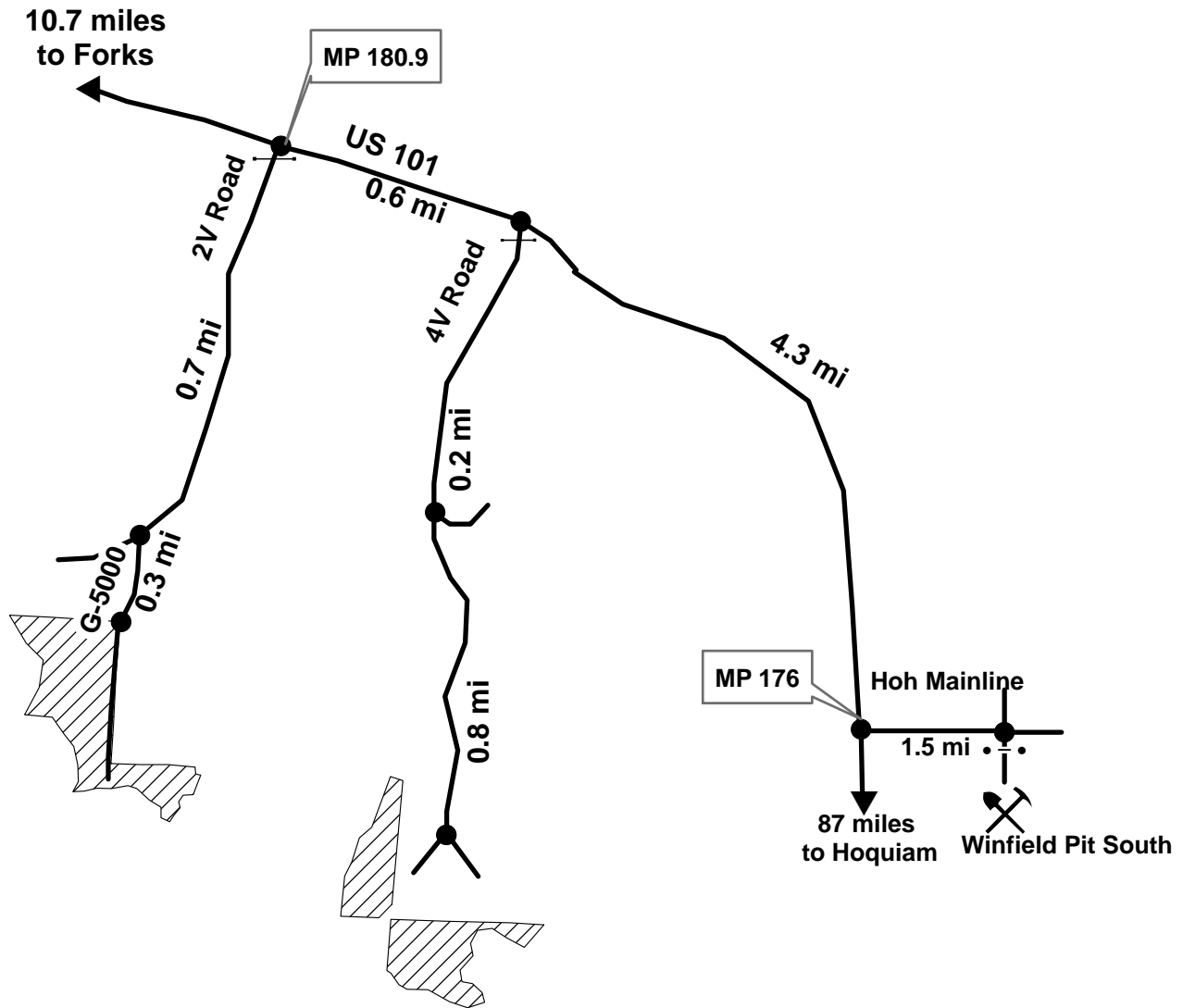
* Stream Type Break

5 Stream Type

DRIVING MAP

SALE NAME: Mainsail
AGREEMENT#: 30-084300
TOWNSHIP(S): T27 R12W
TRUST(S): Capitol Grant (07)

REGION: Olympic
COUNTY(S): Jefferson
ELEVATION RGE: 600-640'



DRIVING DIRECTIONS

Unit 1:

From Forks drive south on U.S. 101 10.7 miles to the junction with the 2V road (M. P. 180.9). Turn right on the 2V road and travel 0.7 miles to the junction with the G-5000. Turn left on the G-5000 and travel 0.3 miles to the sale boundary.

Units 2 & 3:

From the junction of U.S. 101 and the 2V Road continue south on U.S. 101 for 0.6 miles to the intersection with the 4V road. Turn right on the 4V and travel for 0.2 miles. At the junction stay right continuing on the 4V road for 0.8 miles to the sale boundary.



TIMBER NOTICE OF SALE

SALE NAME: *BEETLE ROCK FIT Log Sorts*

AGREEMENT NO: 30-084393 - 30-084397

AUCTION: August 25, 2009, starting at 10:00 a.m.,
Northeast Region Office, Colville, WA.

COUNTY: Spokane

SALE LOCATION: Sale located approximately 5, 8 & 14 miles west of Spokane, WA, 2 miles east and 3 miles south of Medical Lake, WA and 9 miles south of Cheney, WA.

**PRODUCTS SOLD
AND SALE AREA:**

All delivered timber as described in the Schedule "A" of the draft Purchaser's Agreement within Units #1, #2, #3, #4, #5, #6, #7, #8, #9 and #10 bounded by white timber boundary tags and pink ribbon meeting the specifications described below; on parts of Section(s) 16 & 36, T26N, R41E, Section(s) 16, T26N, R40E, Section(s) 16, T24N, R41E, Section(s) 36, T24N, R40E and Section(s) 36, T22N, R41E, W.M., containing 645 acres, more or less.

MINIMUM BID AND ESTIMATED LOG SORT VOLUMES:

Agreement #	Sort #	Species and Sort Specifications	Estimated Volume		Minimum Bid Delivered Prices		Total Appraised Value	Bid Deposit
			mbf	Tons	\$/mbf	\$/Ton		
30-084393	1	DF 6" + dib Sawlogs/Peelers	220	1,364	NA	\$46.00	\$62,740.00	\$6,274.00
30-084394	2	PP 10" + dib Sawlogs	709	3,970	NA	\$53.90	\$213,980.00	\$21,398.00
30-084395	3	PP 7"-9" dib Sawlogs/Peelers	469	2,955	NA	\$33.33	\$98,490.00	\$9,849.00
30-084396	4	All conifer species except PP 4.6"-5.5" dib Chip and Saw	54	405	NA	\$37.80	\$15,310.00	\$1,531.00
30-084397	5	All conifer species except WRC 2" + dib Utility & Non-chuckable DF 6" + dib & Non-chuckable PP 7"-9" dib	168	1,512	NA	\$19.80	\$29,940.00	\$2,994.00
Totals			1,620	10,206			\$420,460.00	

BID METHOD: Sealed Bids

UNIT OF MEASURE: Tonnage scale

EXPIRATION DATE: April 1, 2010

ALLOCATION: Export Restricted

**PAYMENT
SECURITY:**

To be determined by the State as described in Clause P-041 of the Purchaser's Contract.

TIMBER NOTICE OF SALE

BIDDING

PROCEDURES:

A separate sealed bid and envelope must be submitted for each log sort. Prospective Purchasers may bid on any or all log sorts. On the day of sale the Purchaser must bring their bid deposit up to 10% of their total bid price. Complete bidding procedures and auction information may be obtained from the Northeast Region Office in Colville, WA. Phone number (509) 684-7474.

HARVEST AND

DELIVERY COSTS:

Purchaser must pay the forest excise taxes associated with the log sorts delivered to them. The tax rate for this sale is 4.2%. Taxable Stumpage = Total Delivered Value – (Harvest Cost + Haul Cost).

Use the following rates for estimating taxable stumpage: Harvest Cost = tons(\$26.50/ton, for utility \$8.00/ton). Haul Cost = (tons)(\$2.63) + tons(\$0.16x C miles) + tons(\$0.07 x A miles)).

SPECIAL REMARKS: The successful Purchaser(s) will be required to purchase logs from the sale area upon delivery to their location specified in the bid submitted. Logs will be delivered to the Purchaser's delivery location by the State's contract harvester. Purchaser is responsible for weighing and scaling costs. All mbf and tonnage loads will be weighed and all mbf loads will be scaled at State approved scaling locations. The State reserves the right to determine where logs are authorized to be scaled and weighed.

For more information regarding this log sort sale visit our web site:

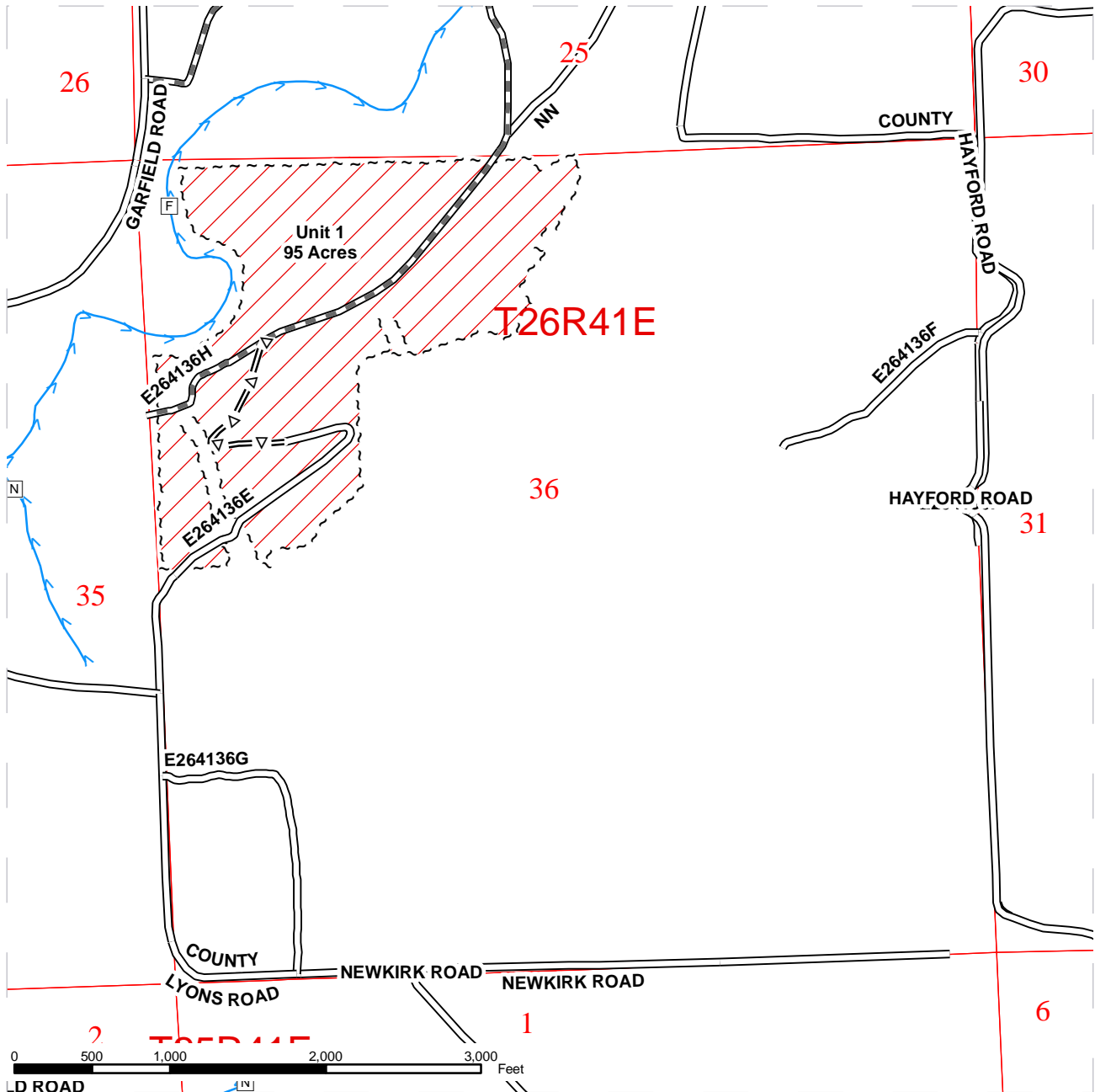
<http://www.dnr.wa.gov/htdocs/fr/sales/>. If you have questions call Phil Anderson at the Northeast Region office at (509) 684-7474 or Steve Teitzel at the Product Sales and Leasing Division Office in Olympia at (360) 902-1741.

CONFIRMATION: Each sort is subject to confirmation following auction. No sorts will be confirmed until at least 10 days after all sorts are successfully auctioned. Final contract award is contingent upon the State's haul cost analysis. Actual haul route may vary and is subject to change at the State's discretion.

TIMBER SALE MAP

SALE NAME: BEETLE ROCK FIT
 AGREEMENT#: 84162
 TOWNSHIP(S): T22R41E, T24R40E, T24R41E, T26R40E, T26R41E
 TRUST(S): Common School and Indemnity(3)

REGION: Northeast Region
 COUNTY(S): SPOKANE
 ELEVATION RGE: 1851-2675



Logging Methods

Ground

Unit Tags

~ ~ ~ Sale Boundary Tags

Road Construction Types

Existing Road
 Required Construction
 Optional Construction
 Reconstruction
 Prehaul Maintenance
 Optional Prehaul Maintenance
 Abandonment

DNR Managed Lands

Public Land Survey Sections

Open Water

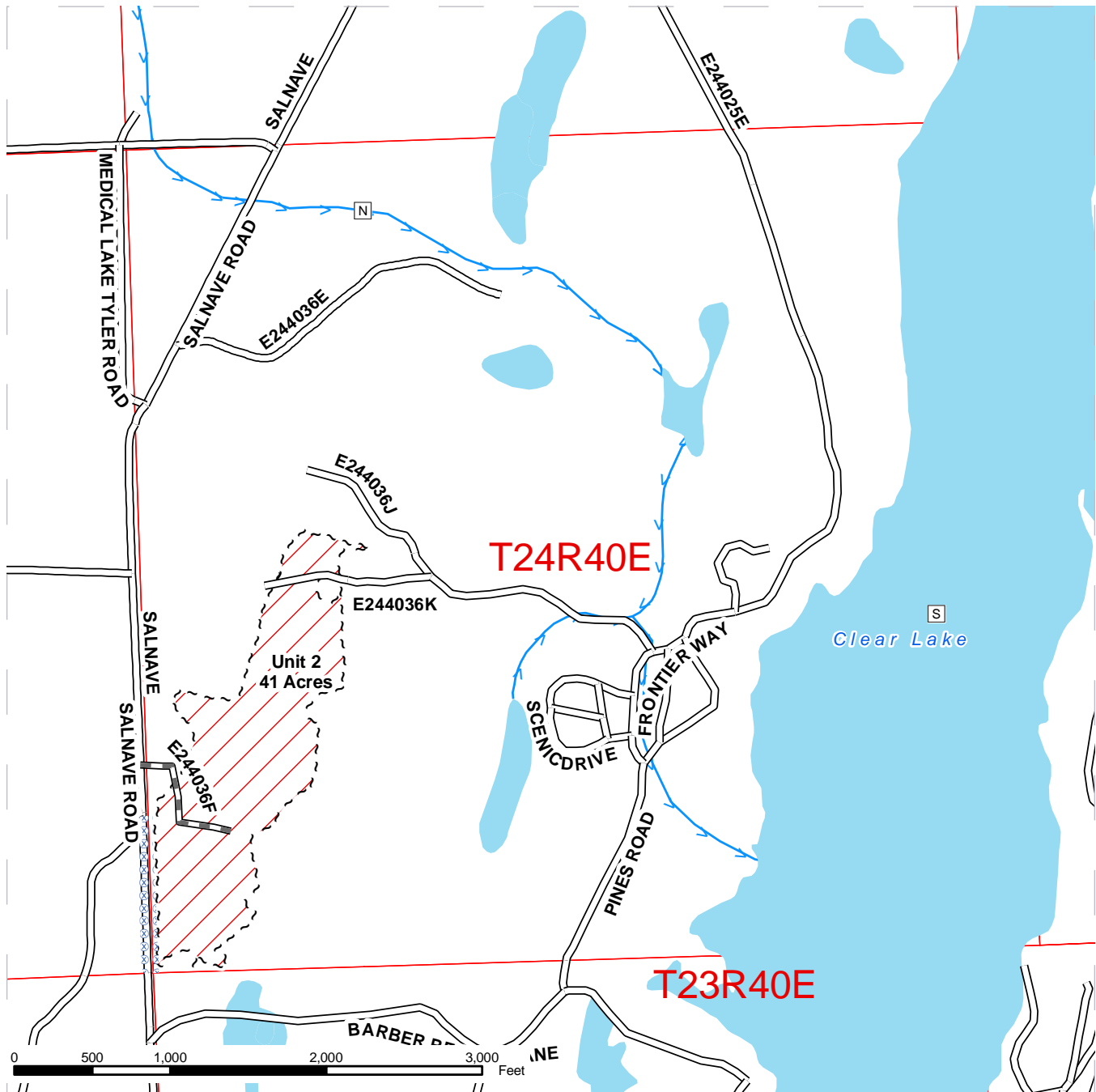
Streams



TIMBER SALE MAP

SALE NAME: BEETLE ROCK FIT
AGREEMENT#: 84162
TOWNSHIP(S): T22R41E, T24R40E, T24R41E, T26R40E, T26R41E
TRUST(S): Common School and Indemnity(3)

REGION: Northeast Region
COUNTY(S): SPOKANE
ELEVATION RGE: 1851-2675



Logging Methods

Ground

Unit Tags

~ ~ ~ Sale Boundary Tags

Extreme Hazard Abatement

Road Construction Types

Existing Road

Required Construction

Optional Construction

Reconstruction

Prehaul Maintenance

Optional Prehaul Maintenance

Abandonment

DNR Managed Lands

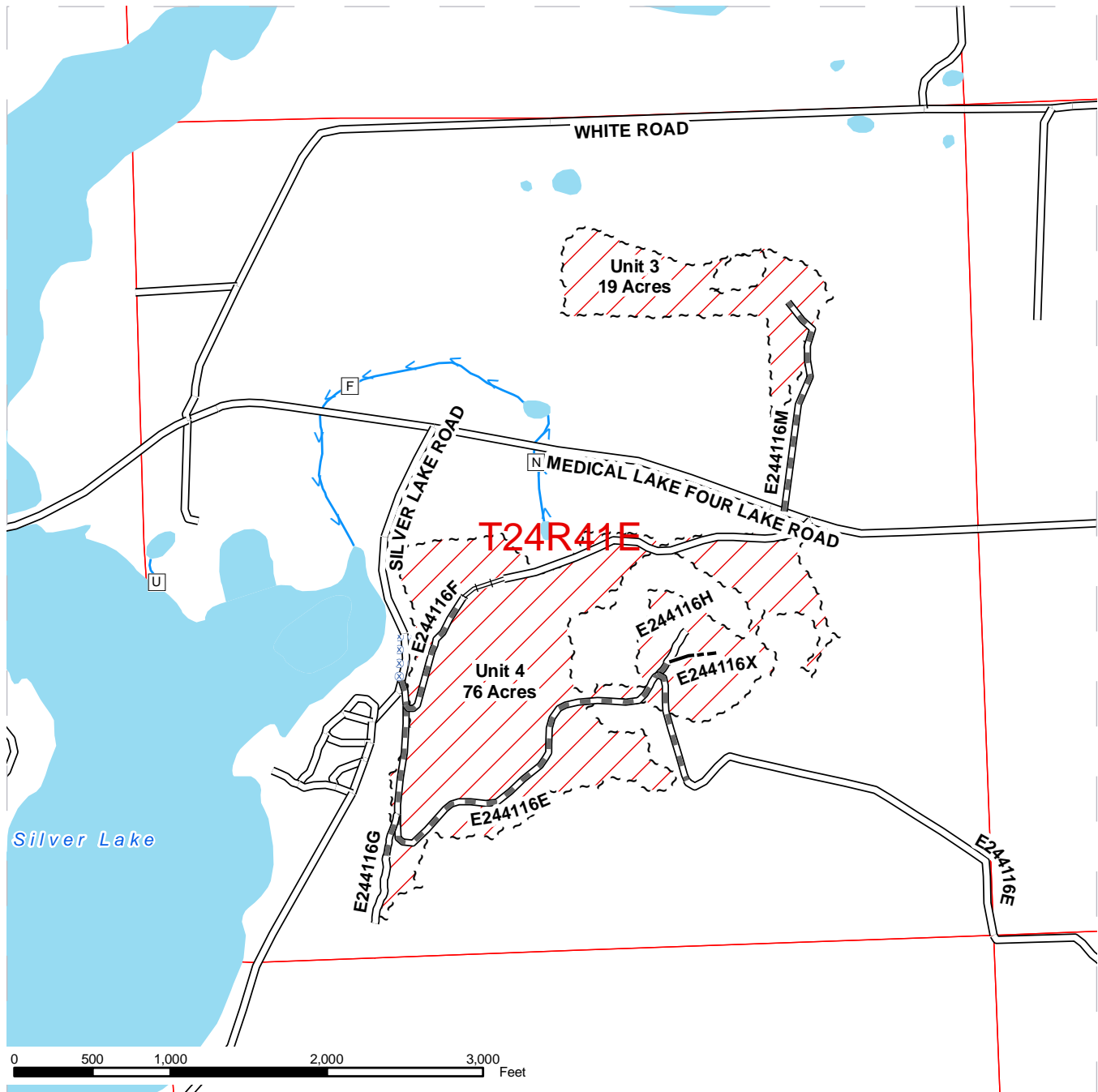
Open Water

Streams

TIMBER SALE MAP

SALE NAME: BEETLE ROCK FIT
AGREEMENT#: 84162
TOWNSHIP(S): T22R41E, T24R40E, T24R41E, T26R40E, T26R41E
TRUST(S): Common School and Indemnity(3)

REGION: Northeast Region
COUNTY(S): SPOKANE
ELEVATION RGE: 1851-2675



Logging Methods

Ground

Unit Tags

~ ~ ~ Sale Boundary Tags

Extreme Hazard Abatement

Road Construction Types

Existing Road

Required Construction

Optional Construction

Reconstruction

Prehaul Maintenance

Optional Prehaul Maintenance

Abandonment

DNR Managed Lands

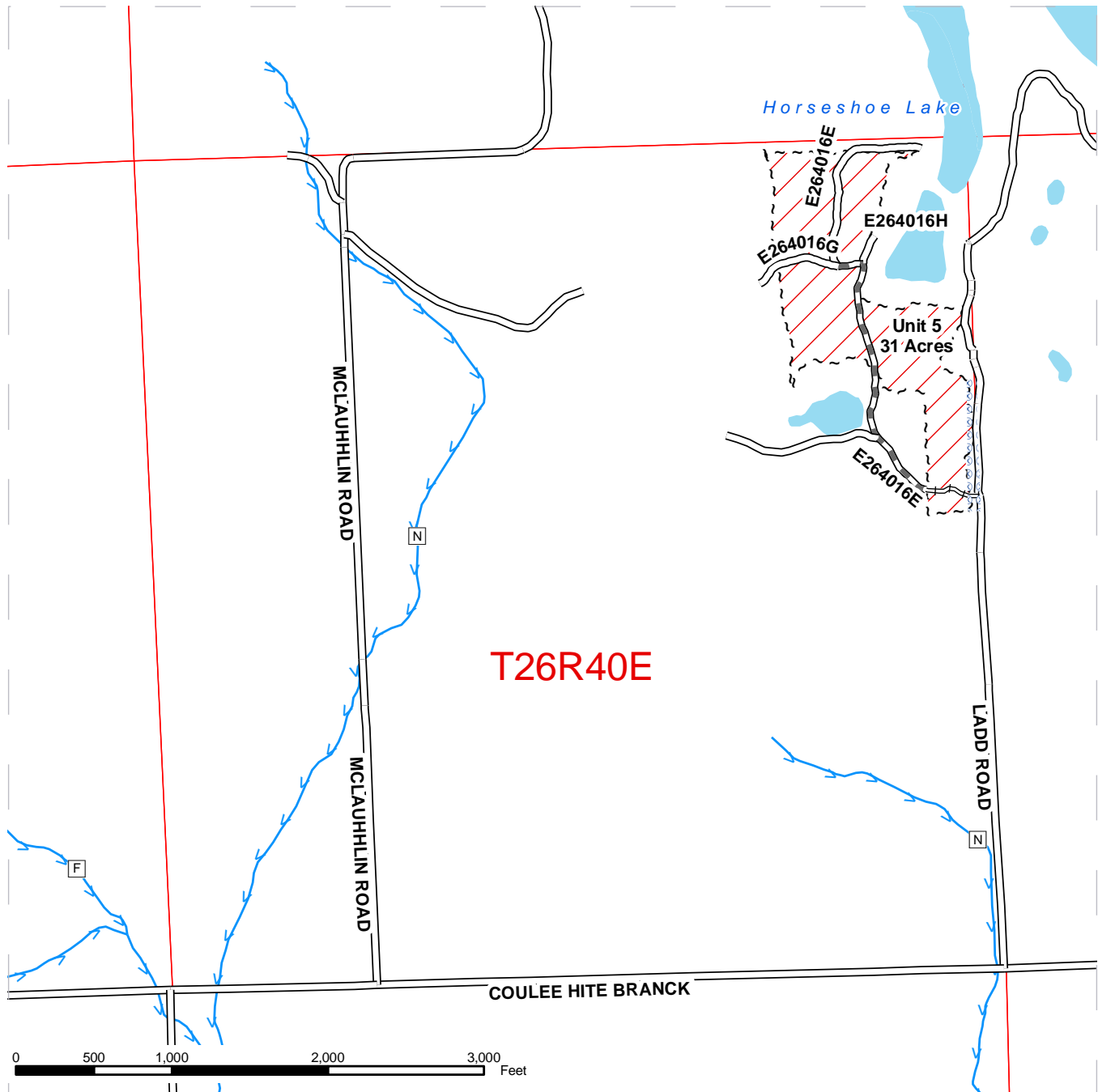
Open Water

Streams

TIMBER SALE MAP

SALE NAME: BEETLE ROCK FIT
AGREEMENT#: 84162
TOWNSHIP(S): T22R41E, T24R40E, T24R41E, T26R40E, T26R41E
TRUST(S): Common School and Indemnity(3)

REGION: Northeast Region
COUNTY(S): SPOKANE
ELEVATION RGE: 1851-2675



Logging Methods

Ground

Unit Tags

~ ~ ~ Sale Boundary Tags

Extreme Hazard Abatement

Road Construction Types

Existing Road

Required Construction

Optional Construction

Reconstruction

Prehaul Maintenance

Optional Prehaul Maintenance

Abandonment

DNR Managed Lands

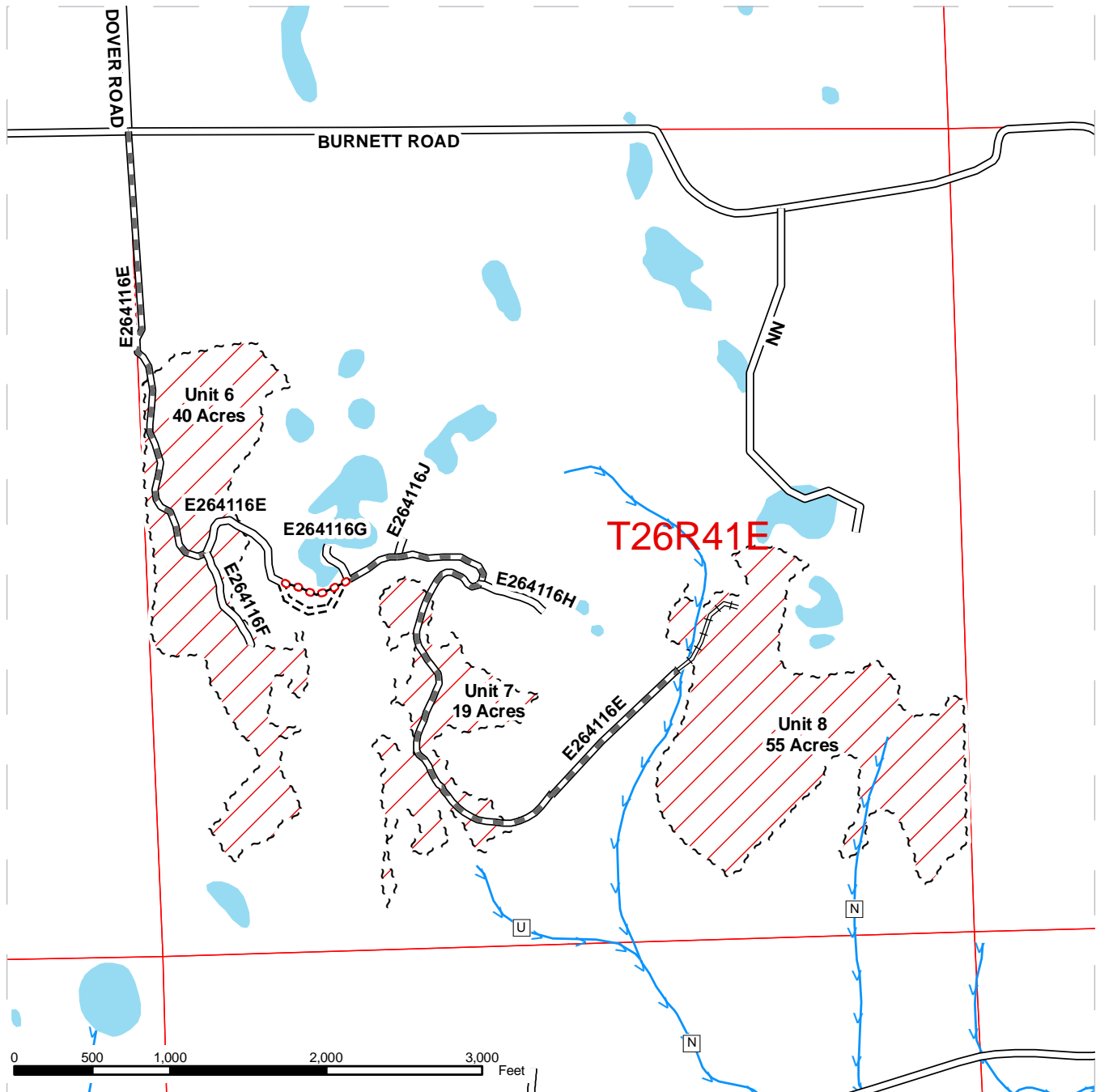
Open Water

Streams

TIMBER SALE MAP

SALE NAME: BEETLE ROCK FIT
AGREEMENT#: 84162
TOWNSHIP(S): T22R41E, T24R40E, T24R41E, T26R40E, T26R41E
TRUST(S): Common School and Indemnity(3)

REGION: Northeast Region
COUNTY(S): SPOKANE
ELEVATION RGE: 1851-2675



Logging Methods

Ground

Unit Tags

~ ~ ~ Sale Boundary Tags

Extreme Hazard Abatement

Road Construction Types

Existing Road

Required Construction

Optional Construction

Reconstruction

Prehaul Maintenance

Optional Prehaul Maintenance

Abandonment

DNR Managed Lands

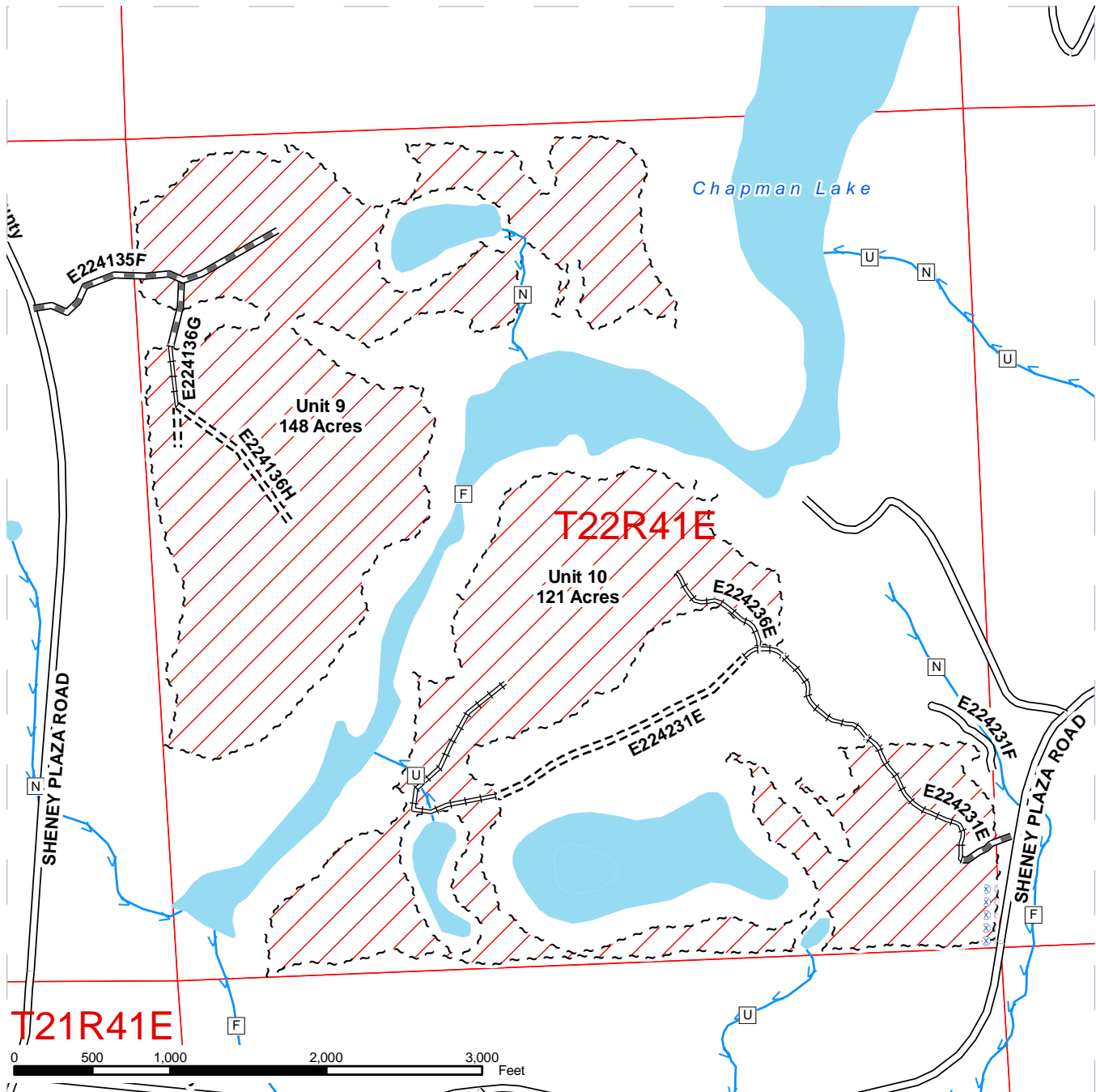
Open Water

Streams

TIMBER SALE MAP

SALE NAME: BEETLE ROCK FIT
AGREEMENT#: 84162
TOWNSHIP(S): T22R41E, T24R40E, T24R41E, T26R40E, T26R41E
TRUST(S): Common School and Indemnity(3)

REGION: Northeast Region
COUNTY(S): SPOKANE
ELEVATION RGE: 1851-2675



Logging Methods

Ground

Unit Tags

--- Sale Boundary Tags

Extreme Hazard Abatement

Road Construction Types

Existing Road

Required Construction

Optional Construction

Reconstruction

Prehaul Maintenance

Optional Prehaul Maintenance

Abandonment

DNR Managed Lands

Open Water

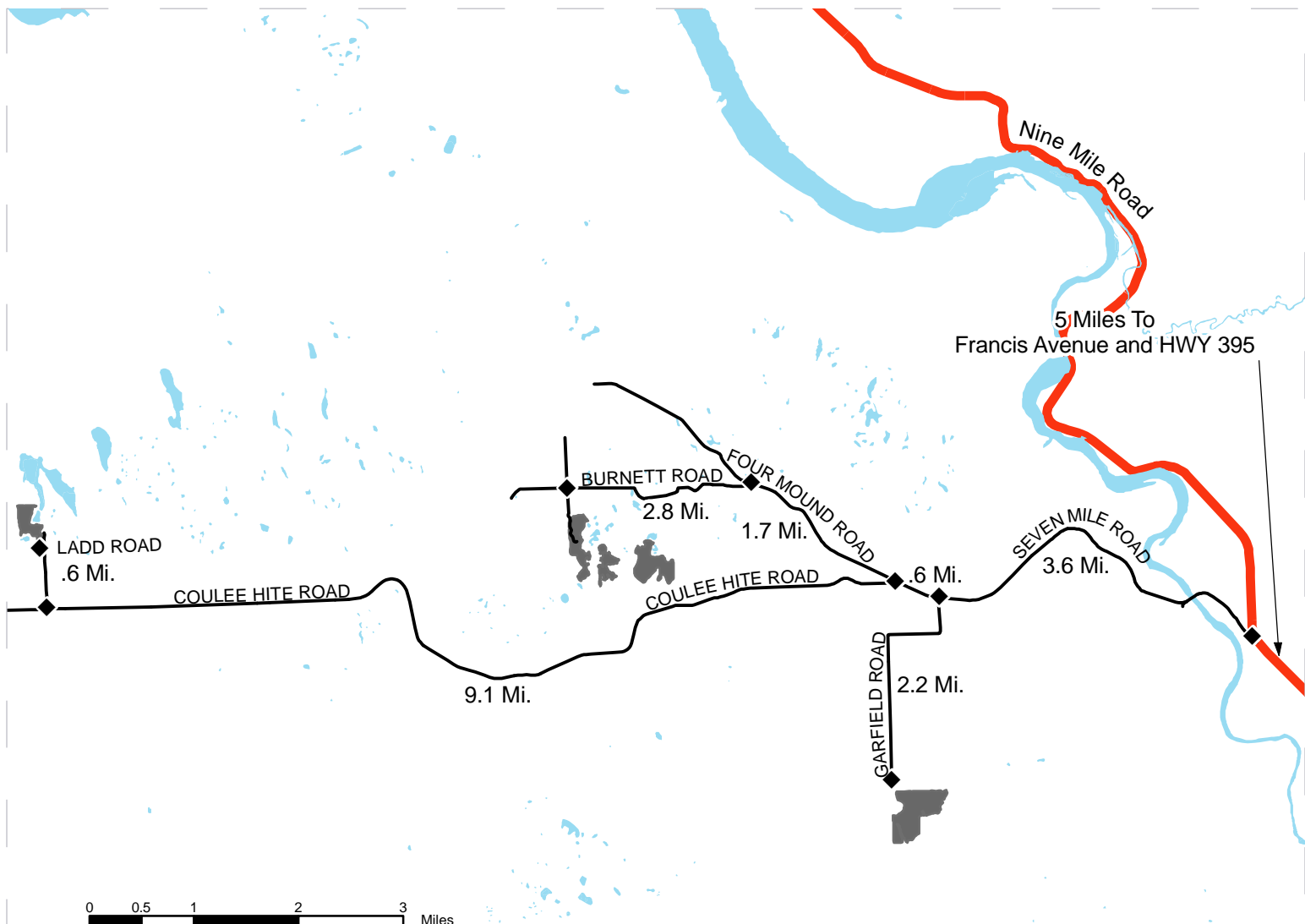
Streams



DRIVING MAP

SALE NAME: BEETLE ROCK FIT
AGREEMENT#: 84162
TOWNSHIP(S): T22R41E, T24R40E, T24R41E, T26R40E, T26R41E
TRUST(S): Common School and Indemnity(3)

REGION: Northeast Region
COUNTY(S): SPOKANE
ELEVATION RGE: 1851-2675



0 0.5 1 2 3 Miles

DRIVING DIRECTIONS:

Unit 1:

Turn west onto Francis Avenue from Hwy 395 in Spokane, WA. Go approximately 5.0 miles to Seven Mile Road. Take Seven Mile Road for 3.6 miles. Turn left on Garfield Road. Go 2.2 miles and turn left. Ends at a white gate (gate #22) on Riverside State Park. Gate combo is 2013. The north boundary of Unit 1 is approximately 1 mile beyond the gate and follows a power distribution line right-of-way.

Unit 5:

Turn west onto Francis Avenue from Hwy 395 in Spokane, WA. Go approximately 5.0 miles to Seven Mile Road. Take Seven Mile Road for 4.2 miles. Turn left on Coulee Hite Road. Go 9.1 miles to Ladd Road. Turn right onto Ladd Road and go 0.6 miles to the unit.

Units 6, 7, and 8:

Turn west onto Francis Avenue from Hwy 395 in Spokane, WA. Go approximately 5.0 miles to Seven Mile Road. Take Seven Mile Road which turns into Four Mound Road. Go 5.9 miles and turn left onto Burnett Road. Go 2.8 miles to yellow DNR gate at intersection of Burnett Road and Dover. These three units can be accessed through this gate. Combo is 0996.

Timber Sale Unit

Haul Route

Highways

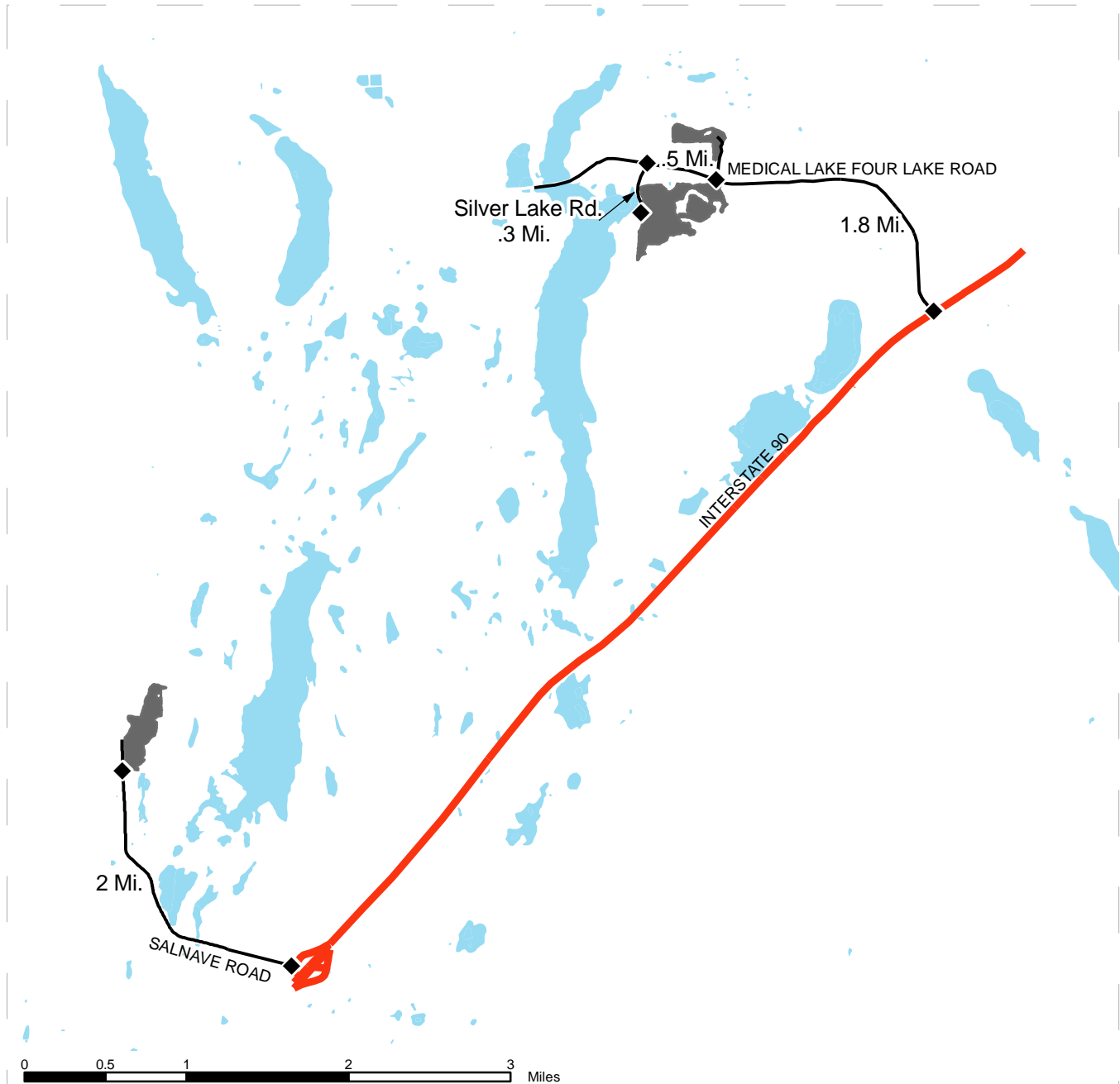
Open Water






DRIVING MAP

SALE NAME: BEETLE ROCK FIT
AGREEMENT#: 84162
TOWNSHIP(S): T22R41E, T24R40E, T24R41E, T26R40E, T26R41E
TRUST(S): Common School and Indemnity(3)

REGION: Northeast Region
COUNTY(S): SPOKANE
ELEVATION RGE: 1851-2675



-  Timber Sale Unit
-  Haul Route
-  Highways
-  Open Water

DRIVING DIRECTIONS:

Unit 2:
From I-90 westbound, take the Salnave Rd exit. Turn right at the stop sign, go 2.0 miles on Salnave Road and the unit is on the right.

Unit 3:
From I-90 westbound, take the Four Lakes exit. Turn right onto Medical Lake-Four Lakes Road. Go 1.8 miles to a road on the right with a barbed wire gate. This is the haul road. The unit is approximately 700 feet in through the gate (no lock).

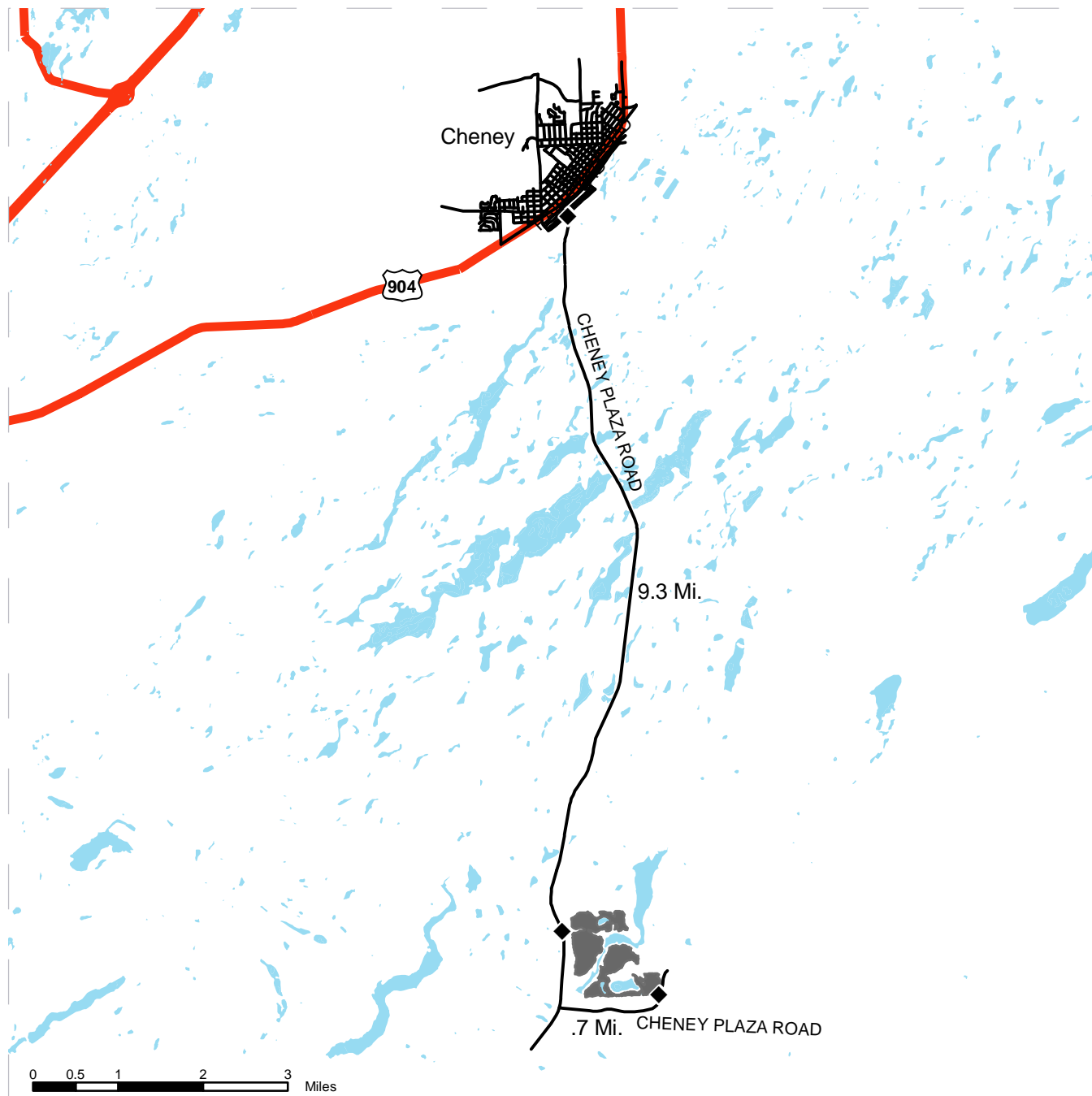
Unit 4:
From I-90 westbound, take the Four Lakes exit. Turn right onto Medical Lake-Four Lakes Road. Go 2.1 miles and turn left onto Silver lake Road. Go 0.3 miles and turn left into the unit.



DRIVING MAP

SALE NAME: BEETLE ROCK FIT
AGREEMENT#: 84162
TOWNSHIP(S): T22R41E, T24R40E, T24R41E, T26R40E, T26R41E
TRUST(S): Common School and Indemnity(3)

REGION: Northeast Region
COUNTY(S): SPOKANE
ELEVATION RGE: 1851-2675



-  Timber Sale Unit
-  Haul Route
-  Highways
-  Open Water

DRIVING DIRECTIONS:

Unit 9 and 10:
Driving southbound on Hwy 904 through Cheney, WA turn left onto Cheney-Plaza Road (toward Turnbull Wildlife Refuge). Drive 9.3 miles and Unit 9 is on the left through a barbed wire gate. From Unit 9, continue 0.7 miles and stay to the left on Cheney-Plaza Road. Go 1.4 miles to Unit 10. There is a master lock on the gate.

TIMBER NOTICE OF SALE

SALE NAME: *LOST SARR*

AGREEMENT NO: 30-082123

AUCTION: August 26, 2009 starting at 10:00 a.m.,
Northwest Region Office, Sedro Woolley, WA

COUNTY: Whatcom

SALE LOCATION: Sale located approximately 20 miles north of Deming, WA.

**PRODUCTS SOLD
AND SALE AREA:**

All timber (including trees with an "S" marked in orange paint on the bole) bounded by white timber sale boundary tags, adjacent young stands, and SA-1800 and SA-1860 Roads, except trees marked with blue paint on the bole and root collar, forest products tagged out by yellow leave tree area tags, and forest products tagged out by blue special management tags in Unit #1.

All timber bounded by white timber sale boundary tags and adjacent young stands, except trees marked with blue paint on the bole and root collar, forest products tagged out by yellow leave tree area tags, and forest products tagged out by blue special management tags in Unit #2.

All timber marked with orange paint on the bole and root collar located in the WMZs associated with Units #1 and #2.

All timber marked with orange paint on the bole and root collar AND has a blue special management tag within Units #1 and #2.

All timber bound by orange right of way tags (including trees with an "S" marked in orange paint on the bole).

The above described products on part(s) of Sections 30 all in Township 40 North, Range 5 East, W.M., containing 69 acres, more or less.

CERTIFICATION: This sale is certified under the Sustainable Forestry Initiative Standard (cert no: 164041)

ESTIMATED SALE VOLUMES AND QUALITY:

Species	Avg DBH	Ring Count	Total MBF	MBF by Grade								UT
				1P	2P	3P	SM	1S	2S	3S	4S	
Douglas fir	13	13	950				37		271	455	187	
Hemlock		13	878						256	487	135	
White pine		17	90						58	32		
Silver fir		15	30						15	12	3	
Red cedar		13	30							28	2	
Birch		10	25							9	16	
Sale Total			2,003									

MINIMUM BID: \$166,000.00

BID METHOD: Sealed Bids

**PERFORMANCE
SECURITY:**

\$33,200.00

SALE TYPE: Lump Sum

EXPIRATION DATE: September 30, 2011

ALLOCATION: Export Restricted

BID DEPOSIT: \$16,600.00 or Bid Bond. Said deposit shall constitute an opening bid at the appraised price.

TIMBER NOTICE OF SALE

HARVEST METHOD: Cable; cable or shovel or tracked processor on slopes 25% or less. Falling and Yarding will not be permitted from November 1 to March 31 unless authorized in writing by the Contract Administrator (THIS PERTAINS TO GROUND-BASED EQUIPMENT ONLY) to reduce soil damage and erosion.

ROADS: 12.98 stations of required construction. 55.50 stations of optional construction. 55.50 stations of road to be abandoned if built. Installation of a 35-foot, gravel-deck log stringer bridge.

Development of an existing hardrock source (Breckenridge Pit) at milepost 0.15 of the SA-1850 Road will involve clearing, stripping, drilling, shooting, and processing rock to generate riprap and 3-inch-minus ballast. This rock is available at no cost on State land.

Development of proposed hardrock source (Pine Pit) at station 2+76 of Spur C will involve clearing, stripping, drilling, shooting, and processing rock to generate riprap and 3-inch-minus ballast. This rock is available at no cost on State land.

This proposal is estimated to need approximately 154 cubic yards of riprap and approximately 4,922 cubic yards of 3-inch-minus ballast rock.

Road construction, road abandonment, and the hauling of rock shall not be permitted from November 1 to March 31 unless authorized in writing by the Contract Administrator to reduce soil damage and siltation. The hauling of forest products will not be permitted from November 1 to March 31 unless authorized in writing by the Contract Administrator to reduce soil damage and siltation.

ACREAGE DETERMINATION

CRUISE METHOD: Acres determined by GPS traverse. 72.4 acres gross. 3.1 acres deducted for green tree retention clumps. 4.9 acres WMZ thinning area. 1.7 acres right-of-way. 69.3 acres net. Cruised using variable plot method.

Expansion factor used is 54.45. Sighting height is 4.5 feet. Grid size plot spacing is 240 x 240 feet in Unit #1; and 250 x 250 in Unit #2. Plot ratio cruise count is 1:1 in Units #1 and #2. 30 plots were taken in Unit #1, and 18 plots taken in Unit #2, for a total of 48 plots.

FEES: \$26,539.75 is due on day of sale. \$9.00 per MBF is due upon removal. These are in addition to the bid price.

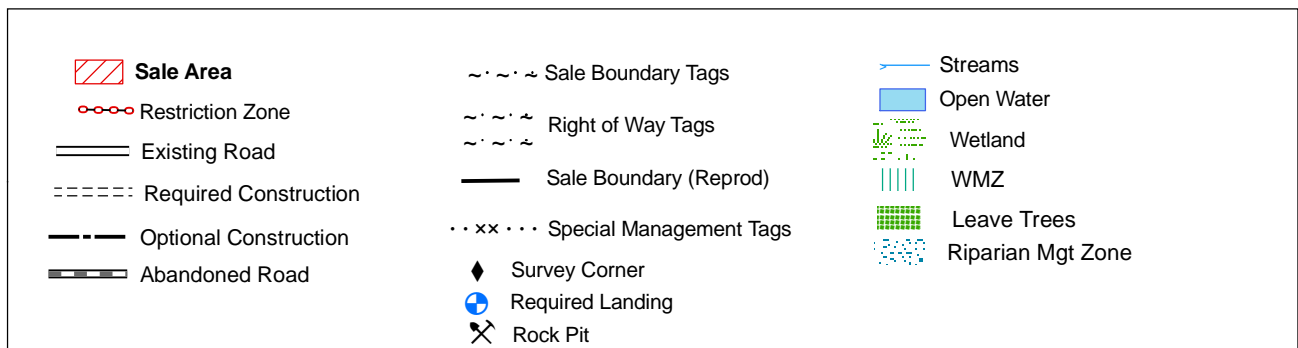
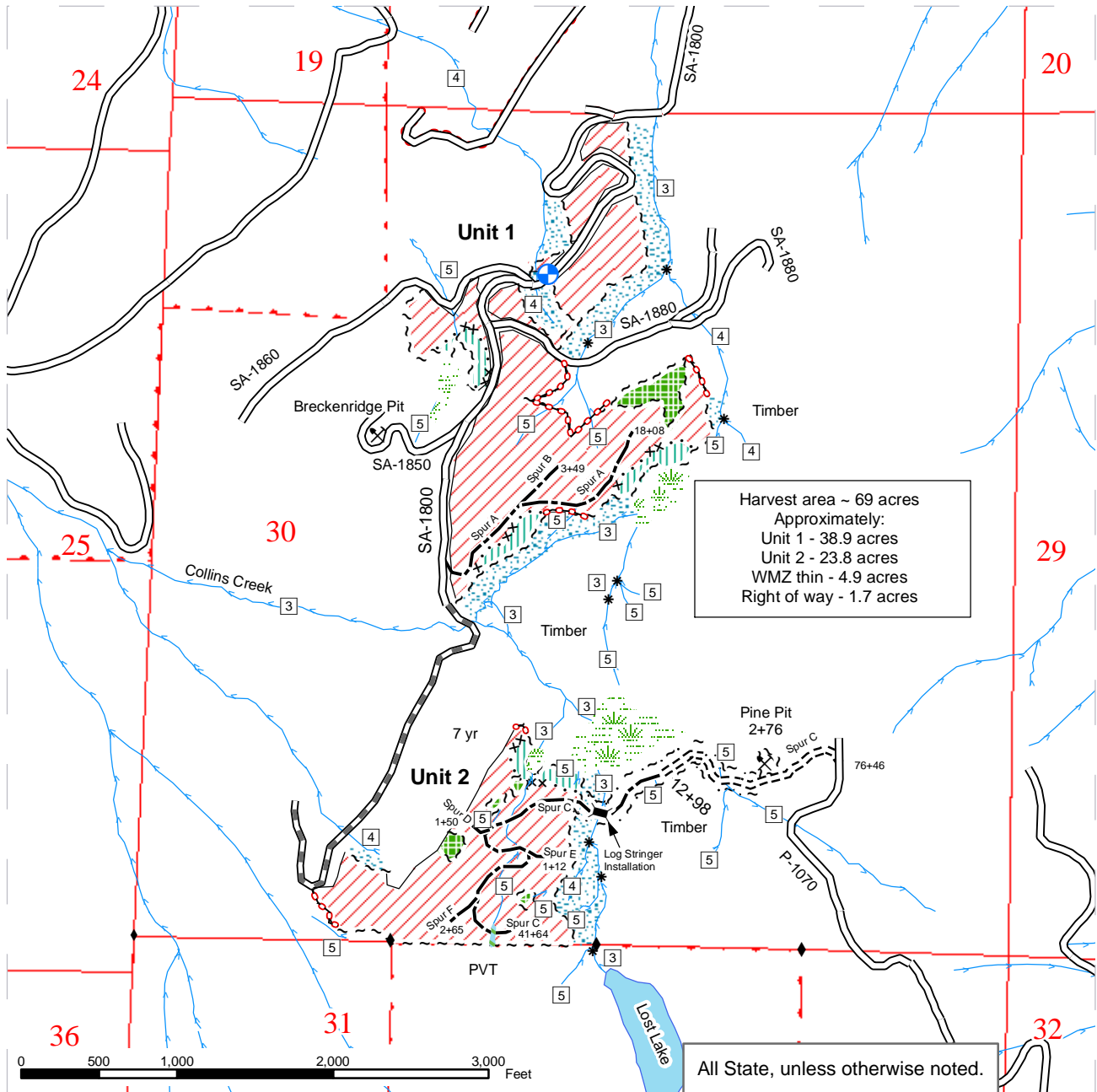
SPECIAL REMARKS:

1. Blue special management tags demarcate the WMZ boundary.
2. There are 8 trees marked with an "S" in orange paint for bridge stringers located within Unit #1 within the right of way of Spur C.
3. Any contract extension shall not apply to the bridge abandonment. The bridge will be abandoned by the original contract termination date.
4. Intermediate support trees may be necessary for some cable settings..
5. HPA pending with WDFW.

TIMBER SALE MAP

SALE NAME: LOST SARR
AGREEMENT#: 82123
TOWNSHIP(S): T40R05E
TRUST(S): Common School and Indemnity(3)

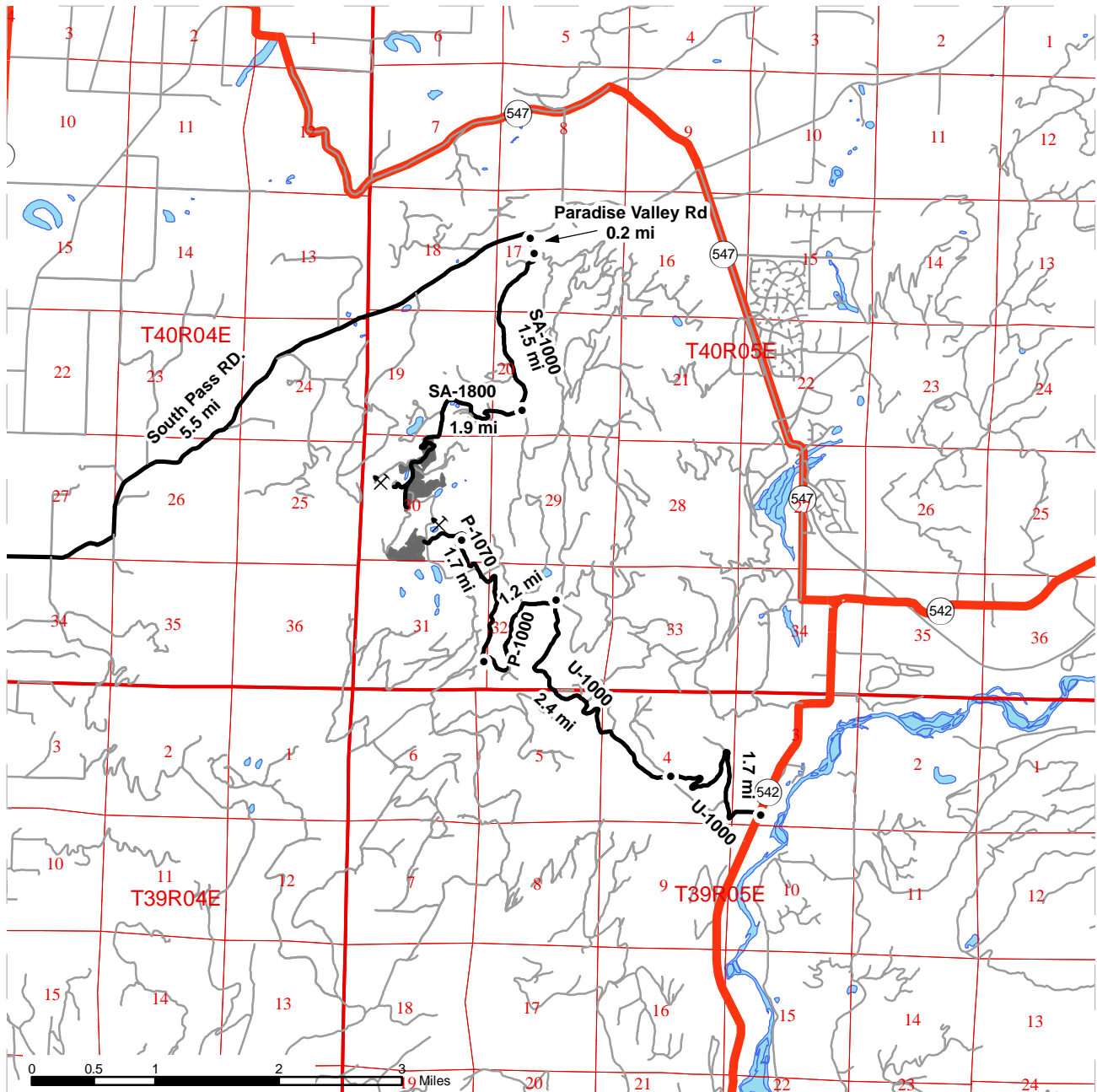
REGION: Northwest Region
COUNTY(S): WHATCOM
ELEVATION RGE: 1906-2957



DRIVING MAP

SALE NAME: LOST SARR
AGREEMENT#: 82123
TOWNSHIP(S): T40R05E
TRUST(S): Common School and Indemnity(3)

REGION: Northwest Region
COUNTY(S): WHATCOM
ELEVATION RGE: 1906-2957



- Timber Sale Unit
- Highway
- Haul Route
- Other Route
- Gates
- Distance Indicator
- Rock Pit

DRIVING DIRECTIONS:

Unit 1: from Deming, west on SR 9/542 for 4.6 mi., right on SR 9, Go 1.0 mi., right on Siper Rd. Go 1.8 mi., right on Hopewell Rd, go 0.3 mi., left on Goodwin Rd., 2.6 mi., right on South Pass Rd. Continue 5.5 mi., then right on Paradise Valley Rd. Go 0.2 mi., stay right (SA-1000) for 1.5 miles then right on SA-1800 Rd. Go 1.9 mi., then right on SA-1850 for 0.15 miles to the Breckenridge Rock Pit. At the 1800/1850 jct. stay left, go 0.2 miles to Station 0+00 of Spur A.

Unit 2: from Deming, east on SR 542 6.2 mi., then left on U-1000, gate remains unlocked. Go 1.7 miles to a "Y" junction, stay left. Go 2.4 mi. and left on P-1000. Go 1.2 mi. then right on P-1070. Go 1.7 mi. to road abandonment. Station 0+00 of spur C begins 200 feet up abandoned road on the left

Department of Natural Resources Region Offices

Olympia Headquarters

1111 Washington St. SE
MS 47000
Olympia, WA 98504-7000
(360) 902-1000
www.dnr.wa.gov

Product Sales & Leasing

1111 Washington St. S.E.
MS 47016
Olympia, WA 98504-7016
(360) 902-1340
www.dnr.wa.gov

South Puget Sound Region

950 Farman Ave. N.
Enumclaw, WA 98022-9282
(360) 825-1631

Pacific Cascade Region

601 Bond Road
PO Box 280
Castle Rock, WA 98611-0280
(360) 577-2025

Southeast Region

713 Bowers Road
Ellensburg, WA 98926-9301
(509) 925-8510

Northwest Region

919 N. Township St.
Sedro Woolley,
WA 98284-9384
(360) 856-3500

Olympic Region

411 Tillicum Lane
Forks, WA 98331-9271
(360) 374-2800

Northeast Region

225 S. Silke Road
PO Box 190
Colville, WA 99114-0190
(509) 684-7474



DNR REGIONS

- DNR Region Boundaries
- County Boundaries
- DNR Region Office
- Olympia Headquarters



WASHINGTON STATE DEPARTMENT OF
Natural Resources



For more information about how public lands
are managed visit DNR's web page at
www.dnr.wa.gov

Fire, Burn Ban Information and Region Offices
Toll Free: 1-800-527-3305 General TTY: 7-1-1



PRINTED ON RECYCLED PAPER. DNR COMMUNICATIONS, APRIL 2009.



WASHINGTON STATE DEPARTMENT OF
Natural Resources

1111 WASHINGTON ST SE
MS 47016
OLYMPIA WA 98504-7016

www.dnr.wa.gov

PRSRT STD
U.S. POSTAGE
PAID
OLYMPIA, WA
PERMIT 263

For alternate formats
of this document,
Call (360) 902-1000
TRS: 7-1-1

PRINTED IN THE USA ON RECYCLED PAPER

