

Public Auction Sale of Timber

September 2022

Book 1039









IMPORTANT NOTICES

Natural Resources (DNR)

Governmental Regulatory Actions or Orders

The purchaser assumes the risk of liabilities related to regulatory actions or orders by any government agency that may affect the operability of these timber sales. Such regulatory actions or orders include, but are not limited to, actions taken pursuant to the State Forest Practices Act, Chapter 76.09 RCW, and the Federal Endangered Species Act, 16 U.S.C. §§ 1531-1544. Please see timber sale contract clauses G-066 and G-220 for further information.

Threatened and Endangered Species

DNR cannot verify the presence or absence of any threatened or endangered species that may affect the operability of the timber sale. Purchasers must rely on their own assessments.

Export Restricted

All timber purchased under these state DNR contracts shall not be exported outside of the United States until the timber has been processed. Purchasers shall not violate any of the prohibitions in WAC 240-15-015 (relating to the prohibitions on export and substitution), WAC 240-15-025 (relating to reporting requirements), and WAC 240-15-030 (relating to enforcement). If purchasers knowingly violate WAC 240-15-015, purchasers shall be barred from bidding on or purchasing export restricted timber as provided.

Cover photos

Timber Sales in this book are from state trust lands, managed to help build K-12 public schools, state universities, colleges, prisons, mental hospitals, the state Capitol; and to support local services in many counties.

Top right: Landscape view of DNR-managed trust lands in western Washington. Photo courtesy of DNR staff.

Second down right: Timber harvest operations on DNR-managed trust land. Photo courtesy of DNR staff.

Third down right: Log truck loaded with timber harvested from DNR-managed trust land. Photo courtesy of DNR staff.

Bottom right: Marcus Whitman Elementary School in Richland Washington. Photo courtesy of Richland School District.

Bottom middle: Storytime at the Shelton Timberland Library. Photo courtesy of Timberland Regional Library.

Bottom left: Douglas-fir seedlings growing at the Webster Nursery. Many of these seedlings will be planted following timber harvest on DNR-managed trust lands. Photo courtesy of DNR staff.

Table of Contents

Certification Opportunities for DNR Timber Purchasers						
Bidder/Purchaser Auction and Bidding Information						
Summary of All Sales Being Offered in September	Page 9					
Trap 15	Page 11					
Unibrow	Page 15					
Pinnacoal	Page 19					
Q Cook	Page 25					
Sealed Bid Form and Instructions	Page 31					
Statewide Bid Bond and Instructions						
Timber Sale per Sale Bid Bond and Instructions	Page 37					
Log Sort Sealed Bid Form and Instructions	Page 41					



Certification Opportunities for DNR Timber Purchasers

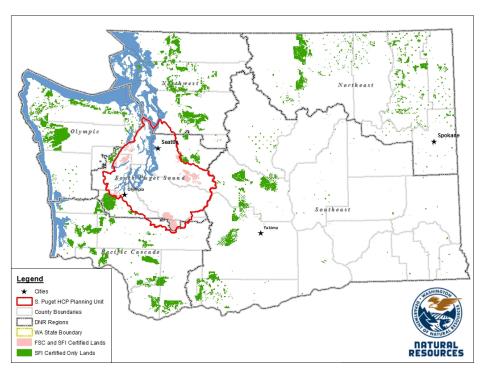
Certified forests are grown to an approved set of standards which demonstrate environmentally responsible, socially beneficial, and economically viable management practices that promote responsible forestry. This unique commitment to responsible forestry recognizes that forest landowners play a critical role in ensuring the long-term health and sustainability of our forests.

Forest Stewardship Council® (FSC®) is an independent, non-profit organization that promotes responsible management of the world's working forests through the development of forest management standards, a voluntary certification system, and trademarks that provide recognition and value to products bearing the FSC label in the marketplace. FSC standards ensure forestry is practiced in an environmentally responsible, socially beneficial, and economically viable way.

Sustainable Forestry Initiative Inc. is an independent, non-profit organization internationally endorsed and accepted around the world. The Sustainable Forestry Initiative® (SFI) program is based on the premise that responsible environmental behavior and sound business decisions can coexist. Its three-chamber Board of Directors governs all aspects of the SFI® program, with equal representation from the environmental, economic, and social sectors.

Currently, all Department of Natural Resources (DNR)-managed forestlands and conservation areas in Washington State are certified under the SFI program Standard. Forestlands within DNR's South Puget Habitat Conservation Plan Planning Unit, located within parts of King, Pierce, Thurston, Lewis, Kitsap, and Mason counties, are dually certified under both the FSC-US Forest Management Standard and the SFI program Standard.

Certification under each standard involves an inspection audit of the landowner's forest management activities by an independent, accredited third-party to verify that it meets specified forest management principles. If the forest unit complies with the specific standard, the landowner receives a certificate of conformance ensuring that responsible forestry is being practiced. Both standards encourage integration of perpetual growing and harvesting of trees with strong measures to protect wildlife, plants, soil, water, and air quality. Both standards provide a seal of approval that forests certified under these principles are well-managed. The global marketplace recognizes and endorses multiple forest certification standards. Each standard has individual market niches. By being dually certified, DNR can maximize its customer base and provide choices to the consumer.







DNR's FSC certificate number is: BV-FM/COC-080501

DNR-managed forestlands within the South Puget Habitat Conservation Plan Planning Unit (located within parts of King, Pierce, Thurston, Lewis, Kitsap, and Mason counties) are certified as being in compliance with the Forest Stewardship US Forest Management Standard.

To learn more about chain of custody and demonstrating that your timber is derived from a responsibly managed forest and/or to learn more about becoming a participant in the FSC Program, visit https://us.fsc.org/.

To learn more about DNR timber sales certified under the FSC Standard, visit www.dnr.wa.gov.

FSC A.C. owns all right, title, and interest in and to the Forest Stewardship Council trademarks.

DNR's SFI certificate number is: PwC-SFIFM-513

All DNR-managed forested state trust lands across the state have been certified as being in compliance with the Sustainable Forestry Initiative Forest Management Standard.

To learn more about chain of custody and demonstrating that your timber is derived from a responsibly managed forest and/or to learn more about becoming a participant in the SFI program, visit www.sfiprogram.org.

To learn more about DNR timber sales certified under the SFI program Standard, visit www.dnr.wa.gov.

SFI Marks are registered marks owned by Sustainable Forestry Initiative Inc.

To learn more about certification on DNR-managed forested state trust lands, visit

https://www.dnr.wa.gov/programs-and-services/product-sales-and-leasing/timber-sales/forest-certification or contact:

Product Sales & Leasing Division, Product Sales Section:

Duane Emmons, Division Manager, 360-902-1088, <u>duane.emmons@dnr.wa.gov</u> Steve Teitzel, Operations, 360-902-1741, steve.teitzel@dnr.wa.gov

Forest Resources Division, HCP and Scientific Consultation Section:

Allen Estep, Assistant Division Manager, 360-902-2898, <u>allen.estep@dnr.wa.gov</u> Nicole Jacobsen, Forest Certification Program Lead, 360-902-1283, <u>nicole.jacobsen@dnr.wa.gov</u>

Washington State Department of Natural Resources (DNR)

Bidder's/Purchaser's Inspection of Sale Area and Forest Products

Acreage estimates and volume estimates contained within each timber notice of sale and each timber sale contract are made only for administrative and identification purposes. Except as expressly provided by the timber sale contract, the purchaser shall be responsible for paying the entire purchase price, even if the actual acreage or timber volume varies from the estimated quantity or volume shown.

All prospective bidders have the opportunity and are expected to inspect the sale area and the forest products located thereon. Bidders shall not rely on any representations by the State including, but not limited to, acreage estimates, volume estimates, appraisal or pre-bid documentation. The successful bidder/purchaser will further warrant that they have entered the timber sale contract without any reliance upon the DNR's volume estimates, acreage estimates, appraisals, pre-bid documentation, or any other representation by the DNR.

Any timber sale contract arising out of these public auctions will require the successful purchaser to warrant that they are entering the timber sale contract based solely upon their own judgment of the value of the forest products, formed after their own examination and inspection of both the timber sale area and the forest products being sold.

Exclusion and Disclaimer of Warranties

The PARTIES AGREE that the IMPLIED WARRANTIES OF MERCHANTABILITY AND FITNESS FOR A PARTICULAR PURPOSE, and ALL OTHER WARRANTIES EXPRESS OR IMPLIED, ARE EXCLUDED from this transaction, and shall not apply to the goods sold. For example, THE FOLLOWNG SPECIFIC MATTERS ARE NOT WARRANTED, and are EXCLUDED from this transaction:

- A. *The merchantability of the forest products*. The use of the term "merchantable" in any document is not intended to vary the foregoing.
- B. *The condition of the forest products*. All forest products will be conveyed "AS IS."
- C. *The acreage contained within any sale area*. Any acreage descriptions appearing in the timber notices of sale, timber sale contract, timber sale map or other documents are estimates only, provided solely for administrative and identification purposes.
- D. *The volume, quality, or grade of the forest products*. The descriptions of the forest products to be conveyed are estimates only, made solely for administrative and identification purposes.
- E. The correctness of any soil or surface conditions, presale construction appraisals, investigations, and all other pre-bid documents prepared by or for the State. These documents have been prepared for the State's appraisal purposes only.
- F. *That the sale area is free from threatened or endangered species, or their habitat.* The State is not responsible for any interferences with forestry operations that result from the presence of any threatened or endangered species, or the presence of their habitat, within the sale area.
- G. That the forestry operations to be performed under this contract will be free from regulatory actions by governmental agencies. The State is not responsible for actions to enforce regulatory laws, such as the Washington Forest Practices Act (Chapter 76.09 RCW), taken by the Department of Natural Resources or any other agency that may affect the operability of these timber sales.
- H. Items contained in any other documents prepared for or by the State.

Please also see timber sale contract clause G-060 for further information.

BIDDING PROCEDURES FOR TIMBER AUCTIONS

The general requirements that follow are a part of all Timber Notices of Sale to be auctioned by the Department of Natural Resources (DNR).

General Information

The State reserves the right to waive minor irregularities and the right to reject any or all bids.

- A. This book contains the timber notices of sale and maps for each timber sale scheduled to be auctioned. More specific information can be obtained by contacting the appropriate region office at the number listed on the back cover of this book. Sales may be added to each monthly auction by the Department which are not included in this publication. This publication is not updated following original production.
- B. The timber notice of sale is a summary of sale information. For more specific information, interested parties are encouraged to view the Auction Packets on www.dnr.wa.gov. Auction Packets contain **DRAFT** copies of the timber notice of sale, map, contract, road plan, cruise data, precruise and cruise narrative, and other associated documents.
- C. Timber sale auction packets may also be obtained at no charge for individual sales by visiting the appropriate region office.
- D. Timber sale contracts contain extensive terms and conditions that will be binding upon successful high bidders. Each bidder should carefully review all terms contained in the appropriate **DRAFT** timber sale contract prior to bidding on a sale, and should review the final contract prior to signing. **DRAFT** timber sale contracts are contained in the auction packets and are available upon request at the respective region office.
- E. Sales advertised in this book are subject to the Board of Natural Resources approval before they will be sold. The Board meets and approves sales approximately six weeks prior to auction.
- F. The State does not guarantee the accuracy of any information contained herein pertaining to particular sales. Therefore, all prospective purchasers are expected to make their own independent inspections and appraisals prior to bidding.
- G. If any conflict exists between the information in the Timber Notice of Sale, timber sale map, sale auction packets and that in the timber sale contract, the signed contract will prevail.
- H. Purchasers must pay the Forest Excise Tax on the bid price, permanent road construction costs, and other considerations. The tax rate is 5% without the EARR credit and 4.2% with the credit. For more information contact the Department of Revenue, Forest Tax Section at 1-800-548-8829.
- I. All sales are subject to confirmation by the DNR under RCW 79.15.120.
- J. Within 30 days of sale confirmation, the apparent high bidder will provide to the State the Performance Security specified on each Notice of Sale. The successful bidder also agrees to return a signed contract to the State within 30 days of confirmation. Failure to provide a signed contract to the state within 30 days of confirmation may result in a loss of bidder's rights to the products sold and forfeiture of initial deposit moneys.
- K. Each DNR region office has information about sales offered in that region. For further information, contact the respective DNR region office. Region office addresses and telephone numbers appear on the back cover of this booklet.
- L. The purchaser assumes the responsibility for any costs associated with extra maintenance or repair levied by a county for any county road used by the purchaser.

Auction Time and Location

Auctions will start at 10:00 a.m. and close at 4:00 p.m. on the date and at the location specified in each Timber Notice of Sale.

Bidding Process

- A. All timber will be auctioned using the sealed bid method.
- B. Bids submitted on the day of auction must be in the bid box at the specified auction location before 10:00 a.m. The respective DNR region office must receive mailed bids by 4:30 p.m., on the last business day before the auction. Bidders assume all risk for the method of delivery.
- C. The DNR has the right to reject bid forms that are completed incorrectly. *All bid forms must have an original signature on behalf of the person or entity submitting the bid, and must be on the form provided in this booklet or a photocopy thereof. Revised documents are not permissible.* Bidding instructions are on the back of the Sealed Bid Form. A bid deposit must be included in the sealed bid envelope unless using a Timber Sale Statewide Bid Bond.
- D. All bids must include the completed Sealed Bid Form and bid deposit.
- E. Bids will be opened in each respective region in the order in which sales appear in the Public Auction Sale of Timber book (alphabetically by county and by agreement number). Sales added after the book is printed will be inserted to retain this order. Sort sales may be auctioned out of this sequence at the State's convenience.
- F. If a tie bid occurs, the names of the tie bidders will be placed in a hat and the successful bidder will be determined by a drawing.
- G. Opportunities to Withdraw Bids:

For all sales offered on a stumpage basis only, the apparent high bidder on a particular sale will have the option of withdrawing additional sealed bids submitted for any remaining sales to be auctioned. The apparent high bidder must exercise this option within two minutes after the apparent high bidder is announced. This option is not available for sales offered on a delivered basis.

Eligibility to Bid

The following criteria must be met in order to bid on State timber sales:

- 18 years of age (or have a co-signer who meets the eligibility requirements)
- Licensed to do business in the State of Washington
- Eligible to bid on Export Restricted timber
- Authorized to submit bids

Authorized Representatives

Company officers or company authorized representatives may bid on State sales, sign State documents, or sign checks. A list of authorized representatives and their specific authorities must be submitted, in writing, to the Department of Natural Resources, Product Sales and Leasing Division, P.O. Box 47014, Olympia, Washington, 98504-7014, ten days in advance of the auction. A company owner or officer must sign this submittal.

Bid Deposits

- A. Required bid deposits are listed on each Timber Notice of Sale.
- B. Bid deposits must be in the form of cash, certified check, cashiers' check, money order or bid bond.
- C. Bid bonds may be either a Timber Sale Per Sale Bid Bond or a Timber Sale Statewide Bid Bond.
- D. All bid deposits shall be submitted by the person or entity submitting the bid and made payable to the Department of Natural Resources. **Third party deposits will not be accepted**.

Timber Sale Per Sale Bid Bonds

- A. The Per Sale Bid Bond shall guarantee payment of the bid deposit within ten days of auction.
- B. The balance between the bid bond and the Initial Deposit payment is due by 4:30 p.m., on the day of auction.
- C. Additional forms and instructions for a Per Sale Bid Bond are available at any DNR region office.

Timber Sale Statewide Bid Bond

- A. Statewide Bid Bonds shall guarantee payment of the Initial Deposit on any statewide timber sale while the bond is in effect.
- B. The Statewide Bid Bond must be received by the Department of Natural Resources, Product Sales and Leasing Division, P.O. Box 47014, Olympia, Washington, 98504-7014, ten days in advance of the auction date. The bond shall be in the amount of \$150,000.00.
- C. Successful bidders using a Statewide Bid Bond must pay the total Initial Deposit payment (10% of the total bid price) by 4:30 p.m., on the day of the auction.
- D. A Statewide Bid Bond cannot be used to secure the Initial Deposit payment due the day of auction.
- E. Additional forms and instructions for a statewide bid bond are available at any DNR region office.

Payments

The initial deposit for a sale is 10% of the total bid value as submitted by the apparent high bidder (25% if the bidder is a defaulter as defined under WAC 332-140-300) and never less than \$5,000.00 for lump sum sales. For Lump Sum sales appraised at less than \$5,000.00, the entire bid value is due on day of auction.

- A. Apparent high bidders using cash, certified check, cashiers' check or money order as a bid deposit must pay the total Initial Deposit amount by 4:30 p.m. on auction day.
- B. Apparent high bidders using a Timber Sale Per Sale Bid Bond as a bid deposit must pay the difference between the bid deposit and the total initial deposit by 4:30 p.m., on the day of auction. The bid bond amount must be replaced with a certified check, cashiers' check, bank draft, cash, money order, or wire transfer within ten days of the auction.
- C. Apparent high bidders using a Timber Sale Statewide Bid Bond must pay the entire Initial Deposit amount by 4:30 p.m. on the day of auction.
- D. All payments must be in the form of a certified check, cashiers' check, bank draft, cash, money order or wire transfer.



Summary Report of All Sales for the Month of September 2022

Board Sales County Pacific	Region Pacific Cascade	Agree # FSC 102759	Sale Name TRAP 15	V <u>olume</u> 6,774	<u>Value</u> \$1,767,000.00
Wahkiakum	Pacific Cascade	101956	UNIBROW	1,103	\$424,000.00
Whatcom	Northwest	102825	PINNACOAL	3,435	\$942,000.00
			Total	11,312	\$3,133,000.00
Region Sales <u>County</u> Okanogan	Region Northeast	Agree # FSC 103037	C <u>Sale Name</u> Q COOK	Volume 2,252	<u>Value</u> \$189,000.00
			Total	2,252	\$189,000.00





SALE NAME: TRAP 15 **AGREEMENT NO**: 30-102759

AUCTION: September 29, 2022 starting at 10:00 a.m., COUNTY: Pacific

Pacific Cascade Region Office, Castle Rock, WA

SALE LOCATION: Sale located approximately 11 miles south of Raymond, WA

PRODUCTS SOLD

AND SALE AREA: All timber, except leave trees marked with blue paint, trees bound by yellow "Leave Tree

Area" tags, all down timber existing 5 years prior to day of sale and all down timber

greater than 60 inches diameter bounded by the following:

Unit 1: White "Timber Sale Boundary" tags, D-Line and the D-1300 road.

Unit 2: White "Timber Sale Boundary" tags, pink flagging and the D-1000 road.

All forest products above located on part(s) of Sections 10, 14 and 15 all in Township 12

North, Range 8 West, W.M., containing 144 acres, more or less.

CERTIFICATION: This sale is certified under the Sustainable Forestry Initiative® program Standard (cert

no: PwC-SFIFM-513)

ESTIMATED SALE VOLUMES AND QUALITY:

	Avg 1	Ring	Total			N	IBF by	Grad	e			
Species	DBH C	ount	MBF	1P	2P	3P	SM	1S	2S	3S	4S	UT
Hemlock	17		5,259						2,488	2,289	416	67
Douglas fir	18	6	1,288						570	581	126	12
Silver fir	21		94						72	20	2	1
Red alder	84		84						33	18	25	8
Redcedar	14		49							27	22	
Sale Total			6,774									

MINIMUM BID: \$1,767,000.00 BID METHOD: Sealed Bids

PERFORMANCE

SECURITY: \$100,000.00 SALE TYPE: Lump Sum

EXPIRATION DATE: October 31, 2024 **ALLOCATION:** Export Restricted

BID DEPOSIT: \$176,700.00 or Bid Bond. Said deposit shall constitute an opening bid at the appraised

price.

HARVEST METHOD: Shovel, Cable, and Cable-Assist. This sale is estimated to be 55% cable/cable assist

harvest systems and 45% ground based harvest systems. Ground based yarding equipment will not be permitted on sustained slopes over 45%. Cable assist equipment will not be permitted on sustained slopes over 70%. For additional harvesting restrictions

see Clause H-140 in the contract.

Page 1 of 2 7/1/2022

11



ROADS:

3.47 stations of required reconstruction. 5.60 stations of optional construction. 85.03 stations of optional reconstruction. 346.13 stations of required prehaul maintenance. Rock used in accordance with the quantities on the ROCK LIST may be obtained from the D-Line Quarry and D-Line Quarry Stockpile (Sec 15, T12N R8W W.M) at no charge to the purchaser. For additional information see Road Plan 6-2 and 6-3. Rock used in accordance with the quantities on the ROCK LIST may be obtained from any commercial source at the Purchaser's expense. Rock sources are subject to written approval by the Contract Administrator before their use. For additional information see Road Plan 6-5. Purchaser shall conduct rock source development in accordance with Rock Source Development Plan. See Road Plan 6-10 for additional information. Road construction will not be permitted from October 1 to April 30 unless authorized in writing by the Contract Administrator. Road construction and reconstruction will be restricted from October 1 to April 30. See Road Plan 1-25 for additional information.

Marbled Murrelet timing restrictions are applied to D-1300 road, stations 10+84 to 12+92. Any road work, right-of-way timber falling and yarding, rock pit operations, or heavy equipment operation is not allowed from two hours before official sunset to two hours after official sunrise from April 1 through September 23. This restriction does not apply to hauling timber, rock or equipment. See Road Plan 1-27 and Contract H-142 for additional information.

ACREAGE DETERMINATION

CRUISE METHOD: The sale acres were determined by GPS delineation. Cruise was completed using variable

plot cruise methods.

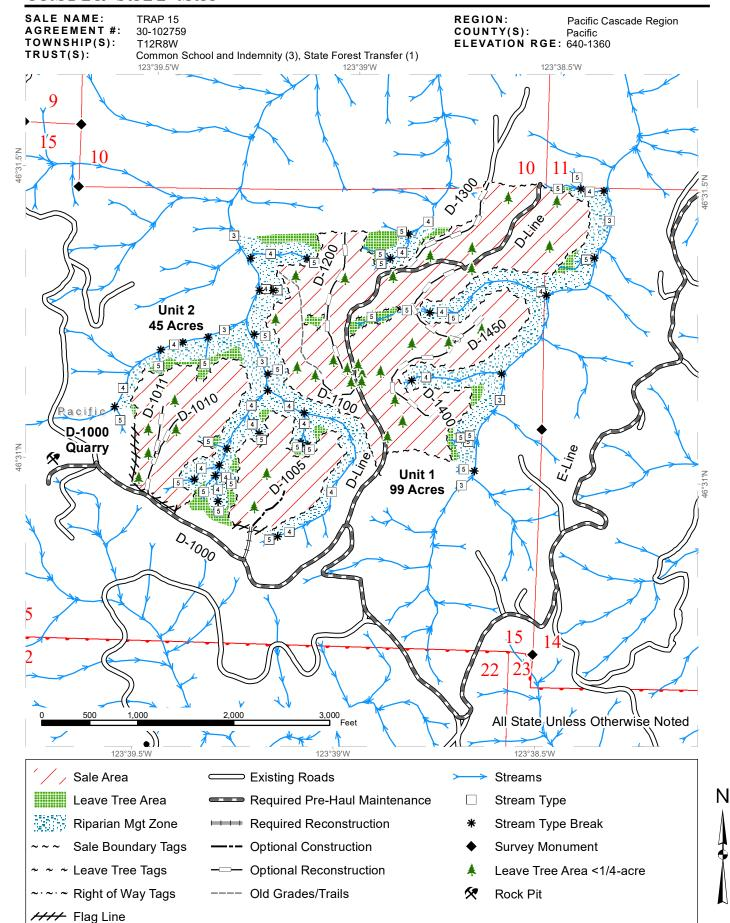
FEES: \$115,158.00 is due on day of sale. \$9.00 per MBF is due upon removal. These are in

addition to the bid price.

SPECIAL REMARKS: Purchaser responsible for identifying any utilities not listed. See Road plan 1-43 for

additional information. Purchaser shall work in accordance with all applicable laws or rules concerning utilities. Purchaser is responsible for all notification, including "Call Before You Dig" and liabilities associated with the Utilities and their rights of way.

Page 2 of 2 7/1/2022

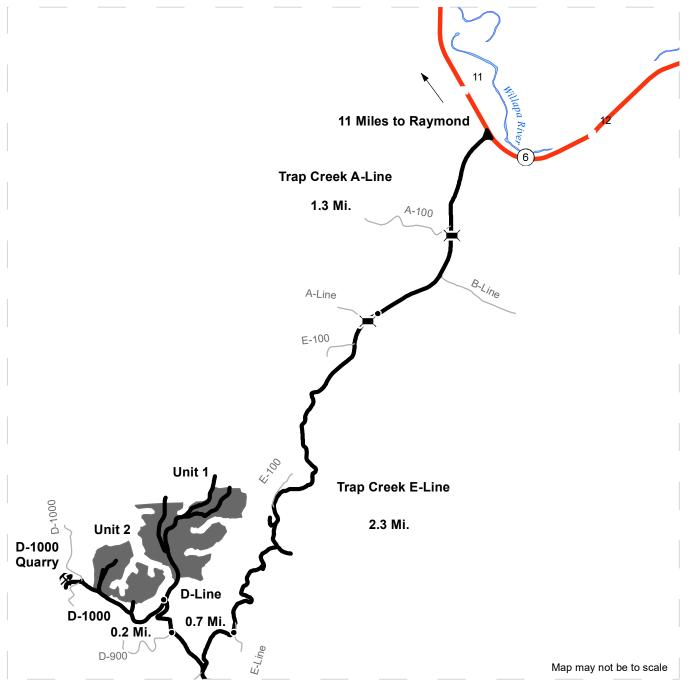



TRAP 15 SALE NAME: **REGION:**

AGREEMENT#: 30-102759 TOWNSHIP(S): T12R8W

TRUST(S): Common School and Indemnity (3), State Forest Transfer (1) Pacific Cascade Region

COUNTY(S): Pacific ELEVATION RGE: 640-1360





From State Route 6 Between mile marker 11 and 12.

Turn South onto Trap Creek A-Line.

Continue 1.3 Miles on Trap Creek A-Line to Trap Creek E-Line.

Turn Left onto Trap Creek E-Line and continue 2.3 Miles to D-Line.

Continue 1.0 Miles on D-Line To Unit 1.

From D-Line/D-1000 junction continue 0.3 Miles to Unit 2.

Continue 0.3 miles past Unit 2 to the D-1000 Quarry

Highway

Bridge

Other Route

Milepost Markers

Distance Indicator

Haul Route



SALE NAME: UNIBROW AGREEMENT NO: 30-101956

AUCTION: September 29, 2022 starting at 10:00 a.m., COUNTY: Wahkiakum

Pacific Cascade Region Office, Castle Rock, WA

SALE LOCATION: Sale located approximately 18 miles west of Longview, WA

PRODUCTS SOLD

AND SALE AREA: All timber, except leave trees marked with blue paint, all down timber existing five years

prior to day of sale, bounded by the following;

White "Timber Sale Boundary" tags with pink flagging, timber type change with pink

flagging and the E-1000 road with pink flagging in Unit 1;

White "Timber Sale Boundary" tags with pink flagging and timber type change with pink

flagging in Unit 2;

All forest products above located on part(s) of Sections 19 and 30 all in Township 9

North, Range 4 West, W.M., containing 23 acres, more or less.

CERTIFICATION: This sale is certified under the Sustainable Forestry Initiative® program Standard (cert

no: PwC-SFIFM-513)

ESTIMATED SALE VOLUMES AND QUALITY:

	Avg l	Ring	Total	Total			N	IBF by	Grade	;			
Species	DBH C	ount	MBF \$	S/MBF	1P	2P	3P	SM	1S	2S	3S	4S	UT
Douglas fir	22.1	7	672 \$4	437.00						466	175	27	4
Hemlock	21.9		343 \$2	235.00						297	27	16	3
Red alder	16		49 \$3	305.00					7	13	5	24	
Redcedar	32.7		39 \$9	900.00							39		
Sale Total			1.103										

MINIMUM BID: \$437/MBF (est. value \$424,000.00) BID METHOD: Sealed Bids

PERFORMANCE

SECURITY: \$84,800.00 SALE TYPE: MBF Scale

EXPIRATION DATE: September 30, 2024 **ALLOCATION:** Export Restricted

BIDDABLE SPECIES: Douglas fir

BID DEPOSIT: \$42,400.00 or Bid Bond. Said deposit shall constitute an opening bid at the appraised

price.

HARVEST METHOD: Estimated 100% Ground Based.

ROADS: 65.17 stations of required prehaul maintenance. 1.13 stations of abandonment. Rock

used in accordance with the quantities on the ROCK LIST shall be obtained from any commercial source at the Purchaser's expense. Rock sources are subject to written

approval by the Contract Administrator before their use. See Road Plan for abandonment

details.

Page 1 of 2 7/1/2022

15



ACREAGE DETERMINATION

CRUISE METHOD: The sale acres were determined by GPS delineation. Cruise was completed using variable

plot cruise methods.

FEES: \$18,751.00 is due on day of sale. \$9.00 per MBF is due upon removal. These are in

addition to the bid price.

SPECIAL REMARKS: This sale has approximately 108 MBF of high quality 2 saw DF, 30 MBF of high quality

3 saw DF. See cruise for further detail.

Page 2 of 2 7/1/2022



SALE NAME: PINNACOAL AGREEMENT NO: 30-102825

AUCTION: September 28, 2022 starting at 10:00 a.m., COUNTY: Whatcom

Northwest Region Office, Sedro Woolley, WA

SALE LOCATION: Sale located approximately 8 miles by road, northeast of Deming, WA.

PRODUCTS SOLD AND SALE AREA:

All timber (including preexisting dead and down cedar trees and cedar logs) bounded by white timber sale boundary tags and SU-58 Road, except preexisting dead and down cedar trees and cedar logs marked with blue paint, cedar snags, trees marked with blue paint on the bole and root collar, forest products tagged out by blue special management tags (RMZs), and forest products tagged out by yellow leave tree area tags in Unit #1.

All timber (including preexisting dead and down cedar trees and cedar logs) bounded by white timber sale boundary tags and BE-53 Road, except preexisting dead and down cedar trees and cedar logs marked with blue paint, cedar snags, trees marked with blue paint on the bole and root collar, forest products tagged out by blue special management tags (RMZs), and forest products tagged out by yellow leave tree area tags in Unit #2.

All timber bounded by white timber sale boundary tags and SU-58 Road, except cedar salvage (cedar snags, preexisting dead and down cedar trees and cedar logs), trees marked with blue paint on the bole and root collar, and forest products tagged out by yellow leave tree area tags in Unit #3.

All timber bounded by white orange right-of-way tags, SU-ML and existing rock pit in Unit #4 (SU-58 Pit Expansion).

All timber as described for removal in Schedule B located in the RMZ thinning areas (beyond the blue special management tags up to the white timber sale boundary tags) within Units #1 and #2.

All timber bounded by orange right of way tags.

All forest products above located on part(s) of Sections 5, 6, 7 and 8 all in Township 39 North, Range 5 East, W.M., containing 100 acres, more or less.

CERTIFICATION: This sale is certified under the Sustainable Forestry Initiative® program Standard (cert no: PwC-SFIFM-513)

ESTIMATED SALE VOLUMES AND QUALITY:

	Avg I	Ring	Total			N	IBF by	Grade	;			
Species	DBH C	ount	MBF	1P	2P	3P	SM	1S	2S	3S	4S	UT
Hemlock	15.3		1,407						335	855	166	51
Douglas fir	19.4	7	1,323						754	502	55	12
Silver fir	15.4		583						151	292	77	63
Redcedar	15		74							52	22	
Cottonwood	19.2		19						14			5
Red alder	9.5		17								17	
Cedar Salvage			12									12
Sale Total			3,435									

Page 1 of 3 7/6/2022



MINIMUM BID: \$942,000.00 BID METHOD: Sealed Bids

PERFORMANCE

SECURITY: \$100,000.00 SALE TYPE: Lump Sum

EXPIRATION DATE: March 31, 2025 ALLOCATION: Export Restricted

BID DEPOSIT: \$94,200.00 or Bid Bond. Said deposit shall constitute an opening bid at the appraised

price.

HARVEST METHOD: Cable; shovel on sustained slopes 40% or less; self-leveling feller-buncher or self-

leveling shovel equipment on sustained slopes 50% or less; (tethered) cable-assisted equipment may be utilized (See below for restrictions); also, a feller-buncher may be

utilized on sustained slopes 40% or less.

Purchaser must obtain prior written approval from the Contract Administrator for areas as to where to utilize (tethered) cable-assisted equipment prior to use. If ground disturbance is causing excessive damage, as determined by the Contract Administrator, the equipment will no longer be authorized. Falling and Yarding will not be permitted from November 1 to March 31 unless authorized in writing by the Contract Administrator (THIS PERTAINS TO GROUND-BASED EQUIPMENT ONLY) to reduce soil damage and

erosion.

ROADS: 46.24 stations of required construction. 447.62 stations of required prehaul maintenance.

Rock may be obtained from the following source(s) on State land at no charge to the

Purchaser: SU-58 Pit at station 305+00 of the SU-ML Road.

Development of an existing rock source will involve drilling, shooting, and processing

rock to generate riprap and 3-inch-minus ballast rock.

An estimated total quantity of rock needed for this proposal: 55 cubic yards of riprap and

7,350 cubic yards of ballast rock.

Road work and the hauling of rock will not be permitted from November 1 to March 31 unless authorized in writing by the Contract Administrator to reduce soil damage and siltation. The hauling of forest products will not be permitted from November 1 to March 31 unless authorized in writing by the Contract Administrator reduce soil damage and

siltation.

ACREAGE DETERMINATION

CRUISE METHOD: Acres determined by GPS traverse. Cruise was conducted via variable plot sample type.

See Cruise Narrative for further details. Shapefiles of units are available upon request,

and on the DNR website after the BNR meeting in which the sale is presented.

FEES: \$58,395.00 is due on day of sale. \$9.00 per MBF is due upon removal. These are in

addition to the bid price.

SPECIAL REMARKS: 1. Outer boundary of harvest area in RMZ thinning areas is demarcated with blue special

management tags within the sale area.

2. Redcedar poles were noted within the sale area, see cruise for further details.

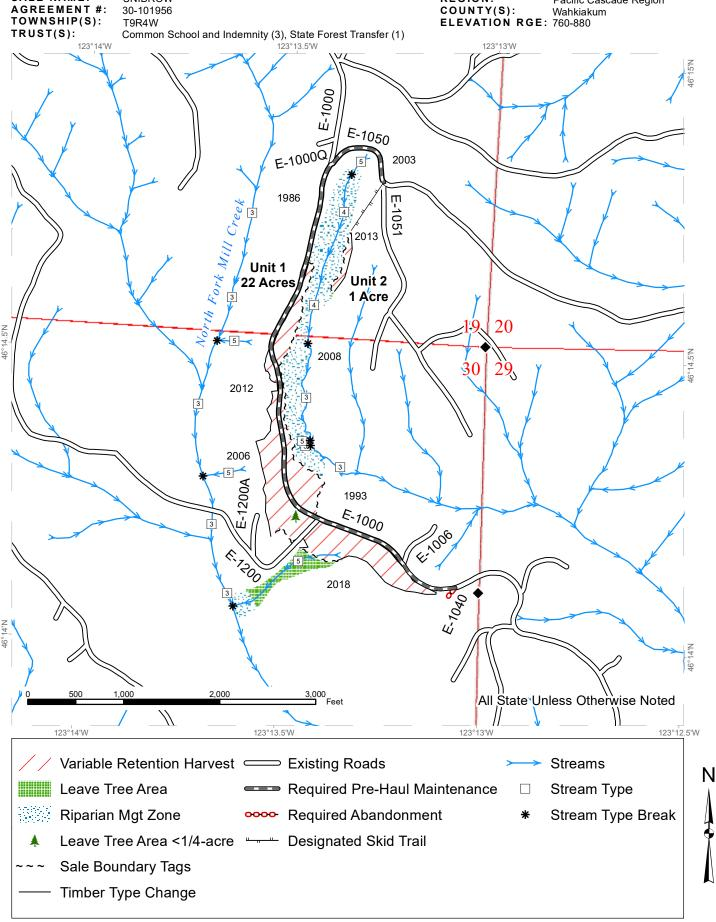
Page 2 of 3 7/6/2022



- 3. CEDAR SALAVGE: The DNR's standard conversion factor is 600 board feet per cord (cord = 128 cubic feet). Cedar salvage forest products removed on a cord basis will be converted to MBF for payment purposes. An estimate of approximately 20 cords total, which equates to approximately 12 mbf, of cedar is available for removal in Units #1, #2, and right-of-way.
- 4. A portion of the construction is on an abandoned grade.
- 5. Cedar bark stripping/pulling has taken place, or will take place within the sale area prior to auction.

UNIBROW

SALE NAME:



REGION:

Pacific Cascade Region

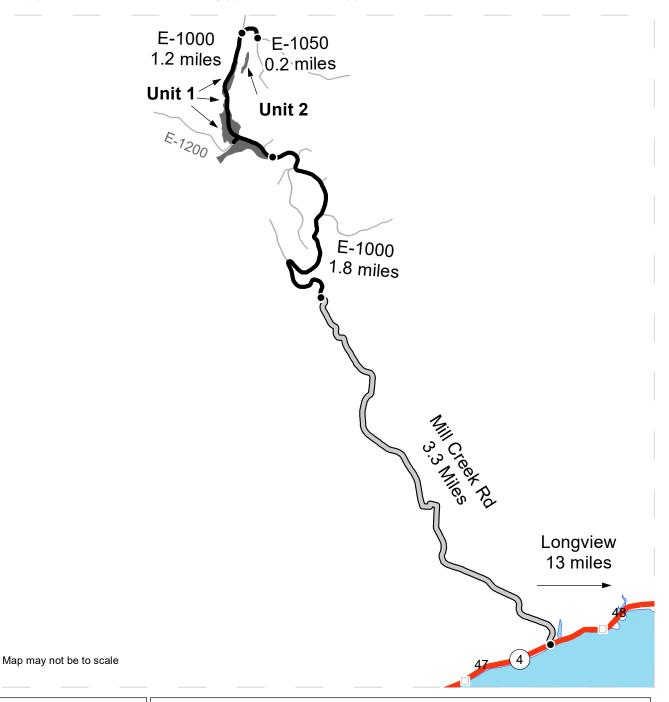
UNIBROW SALE NAME: AGREEMENT#: 30-101956

TOWNSHIP(S): T9R4W

TRUST(S): Common School and Indemnity (3), State Forest Transfer (1)

Pacific Cascade Region REGION:

COUNTY(S): Wahkiakum ELEVATION RGE: 760-880



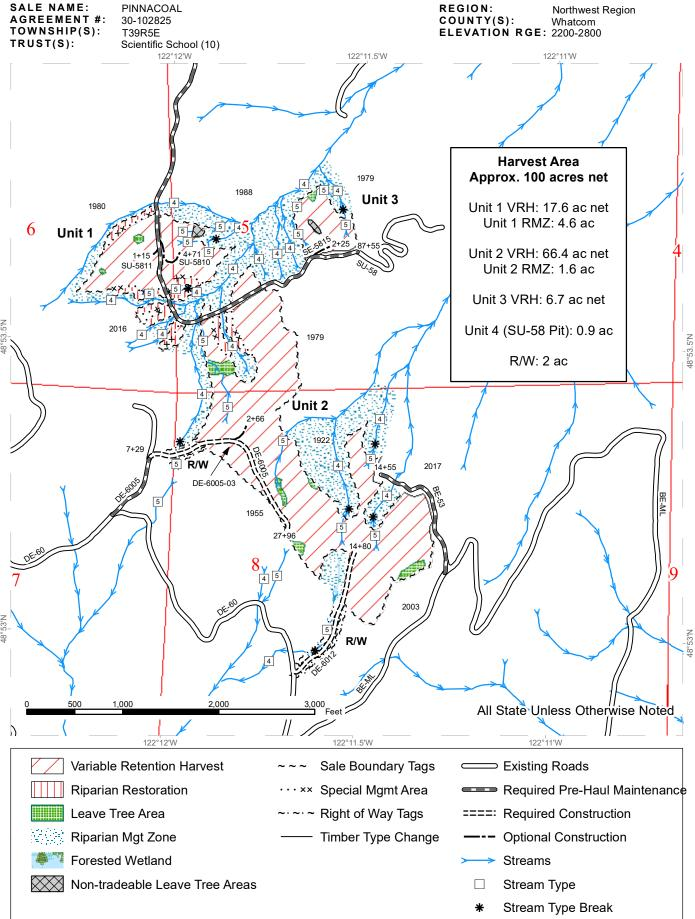


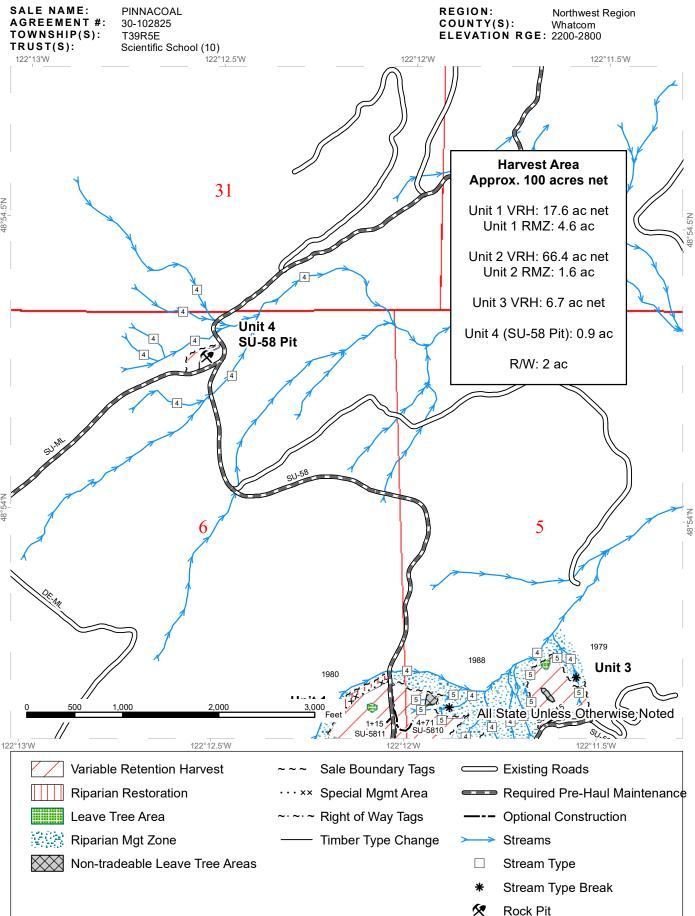
DRIVING DIRECTIONS:

From Route 4, drive north on Mill Creek Rd for 3.3 miles. Continue onto the E-1000. Continue north for 1.8 miles. Arrive at Unit 1.

Continue north for 1.2 miles.

Turn east onto the E-1050. Continue for 0.2 miles, reaching a junction. Here begins the designated skid trail into Unit 2.

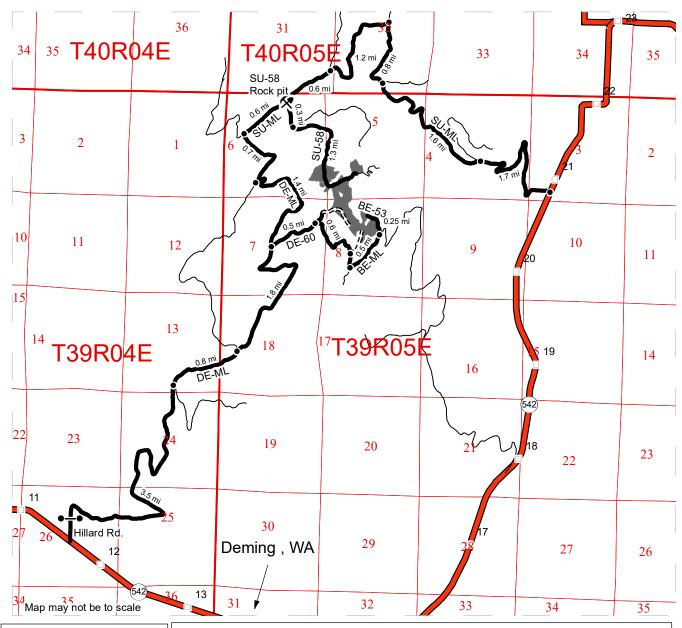




SALE NAME: PINNACOAL AGREEMENT#: 30-102825 TOWNSHIP(S): T39R5E

TRUST(S): Scientific School (10)

REGION: Northwest Region
COUNTY(S): Whatcom
ELEVATION RGE: 2200-2800





•—• Gate (F1-3)

Rock Pit

DRIVING DIRECTIONS:

Rock Pit: Just before reaching MP 21 on Highway 542, turn west onto the SU-ML and continue for 1.7 miles. Veer left and continue for 1.6 miles. Continue straight for 0.8 miles and turn left to remain on the SU-ML. Continue for 1.8 miles before reaching the rock pit. North Access to Harvest Units: From the rock pit, turn left onto the SU-58 and continue straight at the intersection in 0.3 miles. Continue for 0.75 miles until you reach the timber sale. Access to the sale area continues for 0.6 miles.

South Access to Harvest Units: at MP 11.5 on Highway 542, turn north onto Hillard Rd and continue on the DE-ML for 4.3 miles. Veer right to remain on the DE-ML, and continue for 1.8 miles. Turn right onto the DE-60 and continue for 0.5 miles. Keep straight to turn onto the DE-6005 and continue for 0.1 miles before reaching the point on new construction into the center of the sale area. From the intersection of the DE-60 and DE-6005, continue on the DE-60 for 0.6 miles before reaching the beginning of new construction of the DE-6012 that will access the southern portion of the sale area. From the beginning of construction of the DE-6012, continue south on the DE-60 for 0.1 miles and turn hard to the left to begin traveling on the BE-ML. Continue for 0.5 miles and veer left to begin on the BE-53. The timber sale will be on your left.



SALE NAME: Q COOK

AGREEMENT NO: 30-103037

AUCTION: September 27, 2022 starting at 10:00 a.m., COUNTY: Okanogan

Northeast Region Office, Colville, WA

SALE LOCATION: Sale located approximately 8 miles west of Okanogan, WA.

PRODUCTS SOLD

AND SALE AREA: All green conifer species except for leave trees banded with blue paint and all standing

snags excluding ponderosa pine, except for two standing snags per acre in Units 1, 2, 3,

4, 5, 6 and 7 bounded with white timber sale boundary tags.

All forest products above located on part(s) of Sections 11, 12, 13, 14, 23 and 24 all in

Township 33 North, Range 24 East, W.M., containing 280 acres, more or less.

CERTIFICATION: This sale is certified under the Sustainable Forestry Initiative® program Standard (cert

no: PwC-SFIFM-513)

ESTIMATED SALE VOLUMES AND QUALITY:

	Avg Ring	Total			N	IBF by	Grade	;			
Species	DBH Count	MBF	P	SM	1S	2S	3S	4S	5S	6S	UT
Ponderosa pine	14.7	1,152						314	838		
Douglas fir	14	1,018				247	610	161			
Larch	11.9	69				15	35	19			
Lodgepole	9.3	13					13				
Sale Total		2,252									

MINIMUM BID: \$189,000.00 BID METHOD: Sealed Bids

PERFORMANCE

SECURITY: \$37,800.00 SALE TYPE: Lump Sum

EXPIRATION DATE: October 31, 2024 **ALLOCATION:** Export Restricted

BID DEPOSIT: \$18,900.00 or Bid Bond. Said deposit shall constitute an opening bid at the appraised

price.

HARVEST METHOD: Rubber tired skidder, Track skidder, and Ground based equipment. Falling and Yarding

will not be permitted from March 1 to May 1 unless authorized in writing by the Contract

Administrator due to spring breakup.

ROADS: 12.80 stations of required reconstruction. 593.41 stations of required prehaul

maintenance. Road construction will not be permitted from November 15 to May 1 unless authorized in writing by the Contract Administrator due to frozen conditions and spring breakup. The hauling of forest products will not be permitted from March 1 to May 1 unless authorized in writing by the Contract Administrator due to spring breakup.

ACREAGE DETERMINATION

CRUISE METHOD: Acreage determined using GPS methods. Acreage shown above is net harvest acres in

harvest units. Ponderosa pine: 8.0 - 17.5 inches dbh has a minimum top of 5.6 inch dib. All other species: 7.0 - 17.5 inches dbh has minimum top of 4.6 inch dib. All species

Page 1 of 2 7/5/2022

25



17.6 inches and greater dbh have a minimum top dib of 40% of dob at 16 feet or a 6 inch

top whichever is greater.

FEES: \$38,284.00 is due on day of sale. \$9.00 per MBF is due upon removal. These are in

addition to the bid price.

SPECIAL REMARKS: Locked gates restricts access to Units 3, 4, 5, 6, and 7. Contact the Northeast Region

Office at (509) 684-7474 for access.

Page 2 of 2 7/5/2022

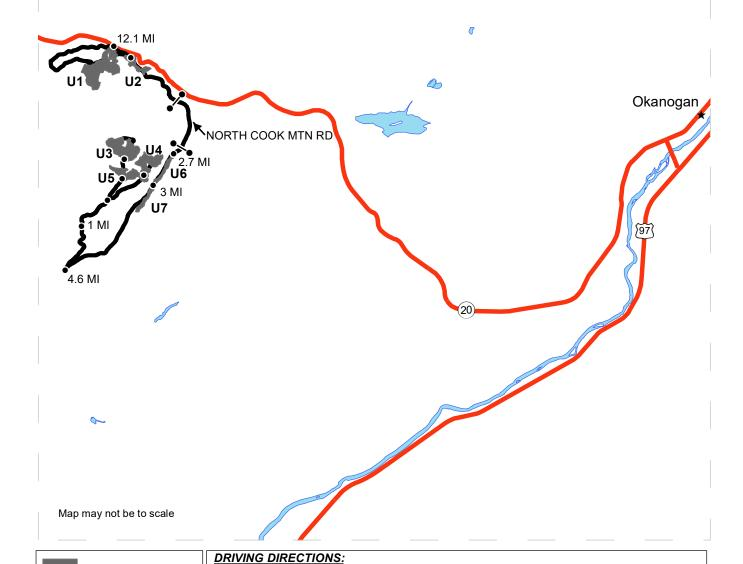
Ν

Ν

SALE NAME: Q COOK TS AGREEMENT#: 30-103037 TOWNSHIP(S): T33R24E

TRUST(S): Common School and Indemnity (3)

REGION: Northeast Region COUNTY(S): Okanogan ELEVATION RGE: 2320-3440



From the south end of Okanogan, travel 12.1 miles southwest on State Highway 20 to the Junction of North Cook Mtn Road. Unit 1: Turn left onto North Cook Mtn Road off of State

Highway 20, cross the cattle guard and take a right and travel 250 feet and turn left arriving

at the north end of Unit 1. Unit 2: Continue on North Cook Mtn Road heading east past Unit 1 for approximately 0.25 miles to arrive at Unit 2. Units 3, 4, and 5: Continue past

Unit 1 on North Cook Mtn Road heading south for 4.6 miles, then turn right on the E3322426E road. Travel north on the E332426E road for 1 mile, then turn right on the

E332423O road. Travel 0.6 miles to the E332423N and stay straight for 0.6 miles to

Unit 3. For Unit 4, travel north 0.6 miles on the East Cook Mtn Road off of the E332423O road. For Unit 5 travel 0.4 miles north on the E332423N road off of the E332423O road. Units 6 and 7: From Unit 1, travel south on the North Cook Mtn Road for 2.7 miles to arrive at Unit 6. Travel 3 miles south from Unit 1 on the North Cook Mtn Road to arrive at Unit 7.

Prepared By: mlou490

Timber Sale Unit

Distance Indicator

Haul Route

Highway

Gate

Town

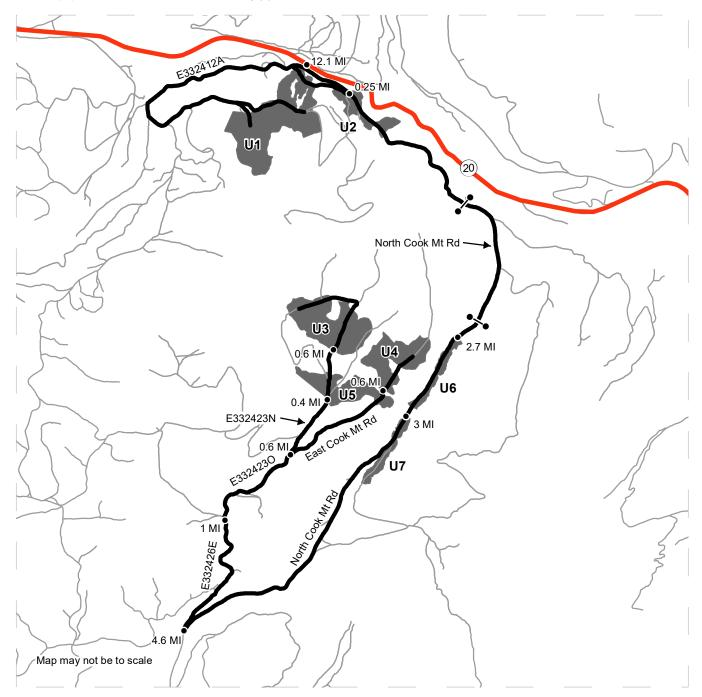
Modification Date: rmil490 12/14/2021

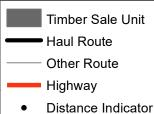
N

SALE NAME: Q COOK TS AGREEMENT#: 30-103037 TOWNSHIP(S): T33R24E

TRUST(S): Common School and Indemnity (3)

REGION: Northeast Region
COUNTY(S): Okanogan
ELEVATION RGE: 2320-3440





DRIVING DIRECTIONS:

From the south end of Okanogan, travel 12.1 miles southwest on State Highway 20 to the Junction of North Cook Mtn Road. Unit 1: Turn left onto North Cook Mtn Road off of State Highway 20, cross the cattle guard and take a right and travel 250 feet and turn left arriving at the north end of Unit 1. Unit 2: Continue on North Cook Mtn Road heading east past Unit 1 for approximately 0.25 miles to arrive at Unit 2. Units 3, 4, and 5: Continue past Unit 1 on North Cook Mtn Road heading south for 4.6 miles, then turn right on the E3322426E road. Travel north on the E332426E road for 1 mile, then turn right on the E332423O road. Travel 0.6 miles to the E332423N and stay straight for 0.6 miles to Unit 3. For Unit 4, travel north 0.6 miles on the East Cook Mtn Road off of the E332423O road. For Unit 5 travel 0.4 miles north on the E332423N road off of the E332423O road. Units 6 and 7: From Unit 1, travel south on the North Cook Mtn Road for 2.7 miles to arrive at Unit 6. Travel 3 miles south from Unit 1 on the North Cook Mtn Road to arrive at Unit 7.

Gate

State of Washington Department of Natural Resources

SEALED BID FORM

Sale Name	Agreement Number						
(Print full, legal company name)	hereby submits the following bid for timber.						
(Print full, legal company name)							
(Street address, City, State, Zip Code)	(Phone Number)						
Lump Sum Bid (Not Including Fees)	\$For Total Sale						
Weight Scale Sale Bid (Not Including Fees)	\$/ Ton						
Scribner Scale Sale Bid (Not Including Fees)	\$/ MBF For Biddable Species						
BID DEPOSIT							
Bid Deposit Amount: \$Bid Deposit Type:							
☐ Cash, certified check, cashiers chec☐ Per Sale Bid Bond☐ Statewide Bid Bond, Number							
acceptable to the State in the amount specified guarantee performance of all provisions of the c	essful bidder agrees to furnish Perfor mance Security on the Notice of Sale. Performance Security must contract and payment of any damages caused by operations ful bidders noncompliance with any rule or law.						
Bidder's Warranty and Bid Signature							
hereby warrants to the State that they have had products being sold. Bidder further warrants to judgments of the value of the forest products, for the timber sale area and the forest products being the sale area.	o purchase forest products from the State, the Bidder an opportunity to fully inspect the sale area and the forest to the State that they enter this bid based upon their own formed after their own examination and inspection of bothing sold. Bidder also warrants to the State that they enter stimates, acreage, appraisals, pre-bid documentation, or the Department of Natural Resources.						
	Date						
(Signature of Authorized Representative submitting this bi	id)						
(Print name and title of Authorized Representative submi	itting this bid)						

Note: all sales are subject to confirmation by the Commissioner of Public Lands (Refer 79.15.120)

All bids submitted for the purchase of forest products being sold by the Washington State Department of Natural Resources must have an original signature on behalf of the person or entity submitting the bid, and must be on the form provided in this booklet or a photocopy thereof. The DNR will not accept bids that are not signed, and will not accept bids that are not on the current, approved bid form. All appropriate blanks on bid form must be completed including the bid bond number if the bidder is relying upon a bid bond for bid deposit.

For more specific information, contact the appropriate region office.

In-Person Bids

- A. Sealed bids must be in auction box before 10:00 a.m. on the day of auction at the location specified in the Timber Notice of Sale.
- B. Sealed bids must be submitted in an envelope with the name of the sale, the bidder's name and the contract number clearly written on the outside of the envelope. The full legal name and business address of the bidder must be inserted where indicated on the form, and must be on the bid bond and timber sale contract. The bid form must be signed by an authorized representative. When a bidder has more than one person authorized to bid, documentation of those persons with signature authority for bidding must accompany the bid or be on file at the region office. Sealed bid envelopes are available at all region offices. One bid per envelope.
- C. Sealed bid envelopes **must** contain a completed bid form and a bid deposit.
- D. Sealed bid envelopes <u>may</u> contain a check for the Initial Deposit amount and a check for fees.

Mailed Bids

- A. Bids that are mailed are required to have printed on the outside: "DO NOT OPEN UNTIL SALE DATE. SEALED BID ENCLOSED". The sealed bid envelope(s) will be enclosed inside the mailed-in envelope. Mailed bids must be submitted in an envelope with the name of the sale, the bidder's name and the agreement number clearly written on the outside of the envelope. The full legal name and business address of the bidder must be inserted where indicated on the form, and must be the same on the bid bond and timber sale contract. The Sealed Bid Form must be signed by an authorized representative. When a bidder has more than one person authorized to bid, documentation of those persons with signature authority for bidding must accompany the bid or be on file at the region office. Mail-in envelopes are available at all region offices. One bid per mailed-in envelope.
- B. Bids that are mailed will be accepted up to 4:30 p.m. the last business day before the auction by the region office in which the sale is located. Bidders assume the risk for the method of delivery. The DNR assumes no responsibility for any delays caused by any delivery service.
- C. Sealed bid envelopes **must** contain a completed bid form and a bid deposit.
- D. Sealed bid envelopes <u>may</u> contain a check for the Initial Deposit amount and a check for fees.

Initial Deposit:

Lump Sum Sales - Initial Deposit must equal 10% of the total bid submitted. (25% if the bidder is a defaulter as defined under WAC 332-140-300)

Weight Scale Sales - Initial Deposit must equal 10% of the bid per ton multiplied by the total sale estimated tonnage. (25% if the bidder is a defaulter as defined under WAC 332-140-300)

Scribner MBF Scale Sales - Initial Deposit must equal 10% of the bid per MBF multiplied by the total sale MBF. (25% if the bidder is a defaulter as defined under WAC 332-140-300)

State of Washington Department of Natural resources

STATEWIDE BID BOND

Bond Number	
	of .
(Principal's Name)	(City, State)
hereinafter called PRINCIPAL, andSURETY,	hereinafter called
a corporation organized under the laws of the State of to transact surety business in the State of Washington, as SURET jointly and severally to the State of Washington, Department of called the STATE, in the sum of \$150,000.00 Dollars, lawful morally America. The PRINCIPAL binds itself, its heirs, executors, adm assigns, and the SURETY binds itself, its successors, and assigns	Y, are held and firmly bound Natural Resources, hereinafter ney of the United States of inistrators, successors, and
This bond shall be governed by the laws of the State of Washingt involving this bond, a venue shall be proper only in Thurston Cou	
Signed, sealed and dated this day of(month) This statewide bid bond may be used for bidding between the following betwee	
Starting:	
Ending:	

It Is Hereby Understood and Agreed:

If PRINCIPAL is an apparent high bidder, PRINCIPAL shall before 4:30 p.m., on day of sale, pay to the STATE the amount of the initial deposit in the form of a certified check, cashier's check, bank draft, cash or money order, then this agreement shall be void for the sale on which the payment is made; otherwise, it will remain in force.

SURETY will make payment to the STATE within ten days after demand by the STATE if the PRINCIPAL shall fail to make timely payment as described above.

The SURETY may cancel this bond by sending a written notice to the STATE, not less than forty-five days before a cancellation date; liability shall terminate as to acts or omissions of the PRINCIPAL that occur after the cancellation date.

The PRINCIPAL and the SURETY executed this bond on the date first mentioned.

Principal: (Above	e named)	Surety: (Above named)
Signature:		Signature:	
Name:		Name:	
Title:		Title:	
Address:		Address:	
City:	State & Zip Code	City:	State & Zip Code
Surety: (Local Offi	ce of Authorized agent)		
Signature:			
Name:			
Title:			
Address:			
City:	State & Zip Code		

Notary or Company Seal in Space Above

Instructions for Completing Timber Sale Statewide Bid Bond

- A. This form is authorized for use as bid guaranty to qualify for bidding on Washington State Department of Natural Resources timber sales.
- B. The Statewide Bid Bond may be used as bid guaranty on more than one timber sale.
- C. The full legal name and business address of the PRINCIPAL must be inserted where indicated and must be the same as will appear on the bidding record and timber sale contract. The bond must be signed by an authorized person. Additionally, the name must be typed or printed below the signature and title must be shown.
- D. The full legal name and business address of the SURETY must be inserted where indicated. The bond must be signed by an authorized person. Additionally, the name must be typed or printed below the signature and the title must be shown.
- E. If the SURETY does not have a Washington State office or resident agent, but is authorized to transact surety business in the State of Washington as SURETY, it may leave this signature block blank.
- F. This form must be received by the Department of Natural Resources, Product Sales & Leasing Division, PO BOX 47016, Olympia, Washington, 98504-7016, ten days in advance of the auction.
- G. <u>The State reserves the right to reject incomplete or incorrect bid bond forms, making such forms unacceptable as bid guaranty.</u>

State of Washington Department of Natural Resources

Timber Sale Per Sale Bid Bond

Bond Number		
as SURETY, are held and fir m of Natural Resources, hereinaft lawful money of the United Sta	called SURETY, a corporation of and authorized to transact surety ally bound jointly and se verally to ter called the STATE, in the sum ates of America. The PRINCIPA	, hereinafter called PRINCIPAL, and rganized under the laws of the State of business in the State of Washington, the State of Washington, Department of \$Dollars, AL binds itself, its heirs, executors, as itself, its successors, and assigns, all
involving this bond, venue shall	the laws of the State of W ashing Il be proper only in Thurston Cou-	
BID IDENTIFICATION:		
SALES NAME(S)	REQUIRED DEPOSIT	AGREEMENT NUMBER(S)
DATE OF BID:		,

It Is Hereby Understood and Agreed:

If PRINCIPAL is the high bidder on the sale(s) identified above and, within ten (10) days of the day of sale, transmits cash, certified check, cashier's check, bank draft or money order, payable to the STATE, in the amount of the bid guaranty required by the terms of the Notice of Sale, *then* this obligation shall be void; *otherwise*, it shall remain in force.

SURETY will make payment to the STATE within ten (10) days after demand by the STATE whenever the PRINCIPAL shall fail to make timely payment as described above.

IN WITNESS WHEREOF: the PRINCIPAL and the SURETY have caused this bond to be executed on the date first mentioned.

SECOND OFFICER:	PRINCIPAL: (Above Named)
Signature:	Signature:
Name:	Name:
Title:	Title:
SURETY: (Local Office of Authorized Agent)	
Signature:	
Name:	SURETY: (Above Named)
Title: Address:	Signature:
City:	Name:
State & Zip:	Title:
•	Address:
	City:
	State & Zip

NOTARY OR COMPANY SEAL IN THE SPACE ABOVE

Instructions for Completing Timber Sale Per Sale(s) Bid Bond

- A. This form is authorized for use as bid guaranty to qualify for bidding on Washington State Department of Natural Resources timber sales.
- B. The Timber Sale Per Sale Bid Bond may be used as bid guaranty on more than one timber sale auction held the same date at the same location.
- C. The full legal name and business address of the PRINCIPAL must be the same as will appear on the bidding record and timber sale contract. The bond must be signed by an authorized person, the name typed or printed, and title shown. If PRINCIPAL is a corporation, a second officer must sign in the space to the left of the signature of the officer executing for the PRINCIPAL.
- D. The full legal name and business address of the SURETY must be inserted where indicated. The bond must be signed by an authorized person. Additionally, the name must be typed or printed below the signature and the title must be shown. If this person is not an officer of the corporation, evidence of authority must be submitted.
- E. If the SURETY does not have a Washington State office or resident agent, but is authorized to transact surety business in the State of Washington as Surety, it may leave the local office signature block blank.
- F. The date of the bid bond must not be later than the auction date.
- G. The State reserves the right to reject incomplete or *incorrect* bid bond forms, making such forms unacceptable as guaranty.

STATE OF WASHINGTON DEPARTMENT OF NATURAL RESOURCES

LOG SORT SEALED BID FORM

Sale Name				Agreement	Number	Date	
(Print Com	pany Name)			hereby sub	mits the foll	owing bid for delivered lo	gs.
				TD 1 1	N7 1		
(Print Nam	e Authorized Company	y Representative)		Telephone	Number (Cont	tact for bid result notification	n)
(Street Add	lress)						
(City, State	and Zip)						
	Agreement Number	Sort Number	<u>Delive</u>	red Logs Bid	Amount	(fill in one only)	
			\$	/MBF	\$	/TON	
Bid Dep	oosit Type:		Check, Casl and Bond, Numb	erceptable to the S	tate in the ar	nount as described in clau	ıse
By signing to the Sta Bidder fur of the for forest pro- volume es	te that they have ha rther warrants to th est products, formed ducts being sold. Bid	s bid as offer to p id an opportunit e State that they l after their own lder also warran imates, appraisa	ourchase for y to fully in enter this be examination to the Sta	spect the sale a id based solely to on and inspection te that they ente	rea and the upon their o on of both th r this bid wit	the Bidder hereby warran forest products being so wn judgment of the val he timber sale area and t shout any reliance upon t representation by the Sta	ld. ue he he
(Signature o	of Authorized Represen	ntative submitting t	this bid)			(Date of Signature)	
(Print name	and title of Authorized	d Representative su	ubmitting this	bid)			

NOTES: A separate bid form is required for each log sort bid and must be delivered in a separate envelope. Photocopies of this bid form may be used. Each photocopy must have original signatures. Final contract award is contingent upon the State's haul cost analysis. Actual haul route may vary and is subject to change at the State's discretion. All sales are subject to confirmation by the Commissioner of Public Lands as per RCW 79.15.100.

LOG SORT SEALED BID SUPPLEMENTAL INFORMATION FORM

Print Company Name)	
(Sale Name)	
(Agreement Number) (Sort Number)	(email: optional for DNR production report distribution
Log Manufacturing Specifications:	
Sawlog and Peeler sorts: Enter at least one preferred log lenger Pole sorts (Distribution): Enter three or more lengths. Attack Pole sorts (Transmission): Enter six or more lengths. Attack Tonnage sorts: See bid form instructions for required log lengths.	h preferred manufacturing information. preferred manufacturing information.
Log Length Ranges	Bidder's Preferred Log Lengths
16 ft. through 20 ft.	
22 ft. through 30 ft.	
32 ft. through 40 ft.	
Distribution Poles – 35 ft. through 55 ft.	
Transmission Poles – 60 ft.+	
(Location Name)	be a street address)
(Street Address)	
(City, State and Zip)	
2) Designate the state approved Scaling and Weighin	ng facilities closest to the point of delivery as needed.
Scaling Location Information	Weighing Location Information
(Scaling Location Name)	(Weighing Location Name)
(Third Party Scaling Organization)	(Weighing Location Owner)
(Scaling Location Street Address)	(Weighing Location Street Address)
(Scaling Location City, State and Zip)	(Weighing Location City, State and Zip)

Final contract award is contingent upon the State's haul cost analysis. Actual haul route may vary and is subject to change at the State's discretion. Additional terms or conditions requested by the bidder on or attached to the Log Sort Sealed Bid or Supplemental Information Forms are informational only and non-binding.

<u>Instructions for Completing the Log Sort Sealed Bid and Supplemental Information Forms.</u>

All bids submitted for the purchase of forest products being sold by the Washington State Department of Natural Resources must have an original signature on behalf of the person or entity submitting the bid, and must be on the form(s) provided in this booklet or a photocopy thereof. The DNR will not accept bids that are not signed, and will not accept bids that are not on the current, approved bid form. All appropriate blanks including Agreement Number, Sort Number, Bid amount (per mbf or ton as appropriate for the sort), Bid deposit amount and type. Signatures and date on bid form must be completed including the bid bond number if bidder is relying upon a bid bond for bid deposit.

Bids shall not be accepted if a completed 'Log Sort Sealed Bid Supplemental Information Form' is not included with the approved 'Log Sort Sealed Bid Form'.

Required log lengths for tonnage sorts: Preferred log lengths for tonnage sawlog sorts shall include the following plus any additional lengths identified on the Bid Supplemental Information form:

Species Type	Preferred Lengths
Conifer Sorts	16', 20', 24', 26', 32', 40'
Hardwood Sorts	18', 20', 26', 28', 30', 36', 38', 40'

For more specific information, contact the appropriate region office.

In-Person Bids

- A. Sealed bids must be in auction box or auction envelope before 10:00 a.m. on the day of sale at the location specified in the notice of sale.
- B. Sealed bids must be submitted in an envelope with the name of the sale, the bidder's name and the contract agreement number clearly written on the outside of the envelope. The full legal name and business address of the bidder must be inserted where indicated on the form, and must be the same as the name on the bid bond and timber sale contract. The bid form must be signed by an authorized person. When a bidder has more than one person authorized to bid, then documentation of those persons with signature authority for bidding must accompany the bid or be on file at the region office. Sealed bid envelopes are available at all region offices. One bid per envelope.
- C. Sealed bid envelopes must contain the following:
 - 1. A completed 'Log Sort Sealed Bid Form';
 - 2. A completed 'Supplemental Information Form' and;
 - 3. A bid deposit

Mailed Bids

- A. Mail-in bid envelopes are required to have printed on the outside: "DO NOT OPEN UNTIL SALE DATE. SEALED BID ENCLOSED." The sealed bid envelope(s) will be enclosed inside the mailed-in envelope. Mailed bids must be submitted in an envelope with the name of the sale, the bidder's name and the agreement number clearly written on the outside of the envelope. The full legal name and business address of the bidder must be inserted where indicated on the form, and must be the same on the bid bond and timber sale contract. The bid form must be signed by an authorized person. When a bidder has more than one person authorized to bid, then documentation of those persons with signature authority for bidding must accompany the bid or be on file at the region office. Mail-in envelopes are available at all region offices. One bid per mailed-in envelope.
- B. Mail-in or otherwise delivered bids will be accepted up to 4:30 p.m. the last business day before the auction by the region office in which the sale is located. Bidders assume the risk for the method of delivery they chose. The DNR assumes no responsibility for any delays caused by any delivery service.
- C. Sealed bid envelopes must contain the following:
 - 1. A completed 'Log Sort Sealed Bid Form';
 - 2. A completed 'Log Sort Sealed Bid Supplemental Information Form' and;
 - 3. A bid deposit

Department of Natural Resources Region Offices

Olympia Headquarters

Olympia, WA 98504-7000 1111 Washington St SE MS 47000

www.dnr.wa.gov (360) 902-1000

Olympia, WA 98504-7014 1111 Washington St SE Leasing Division Product Sales & **MS 47014**

South Puget Sound Region 360) 902-1600

Enumclaw, WA 98022-9282 950 Farman Ave N 360) 825-1631

Pacific Cascade Region 601 Bond Road

Castle Rock, WA 98611-0280 360) 577-2025 PO Box 280

Southeast Region

Ellensburg, WA 98926-9301 713 Bowers Road 509) 925-8510

Northwest Region

919 N Township St NA 98284-9384 360) 856-3500 Sedro Woolley,

Olympic Region

Forks, WA 98331-9271 411 Tillicum Lane 360) 374-2800

Northeast Region

Colville, WA 99114-0190 225 S Silke Road 509) 684-7474 PO Box 190

REGIONS

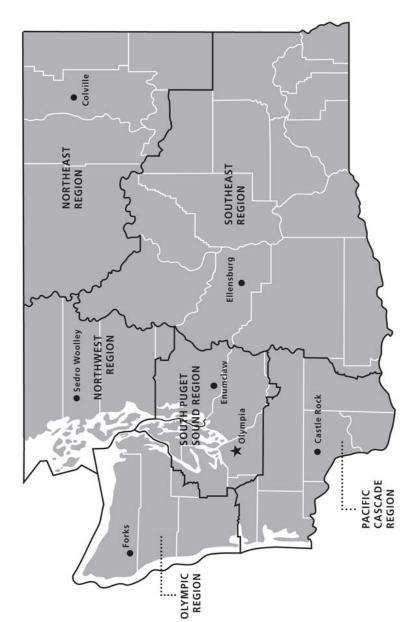
DNR Region Boundaries County Boundaries

DNR Region Office

Olympia Headquarters

DNR

PRINTED ON RECYCLED PAPER. DNR COMMUNICATIONS, MARCH 2013 3







For more information about how public lands are managed visit DNR's web page at www.dnr.wa.gov



1111 WASHINGTON ST SE MS 47014 OLYMPIA WA 98504-7014

www.dnr.wa.gov

For alternate formats of this document, Call (360) 902-1000

TRS: 7-1-1