Washington State Department of Natural Resources (DNR)

Bidder's/Purchaser's Inspection of Sale Area and Forest Products

Acreage estimates and volume estimates contained within each timber notice of sale and each timber sale contract are made only for administrative and identification purposes. Except as expressly provided by the timber sale contract, the purchaser shall be responsible for paying the entire purchase price, even if the actual acreage or timber volume varies from the estimated quantity or volume shown.

All prospective bidders have the opportunity and are expected to inspect the sale area and the forest products located thereon. Bidders shall not rely on any representations by the State including, but not limited to, acreage estimates, volume estimates, appraisal or prebid documentation. The successful bidder/purchaser will further warrant that they have entered the timber sale contract without any reliance upon the DNR's volume estimates, acreage estimates, appraisals, pre-bid documentation, or any other representation by the DNR.

Any timber sale contract arising out of these public auctions will require the successful purchaser to warrant that they are entering the timber sale contract based solely upon their own judgment of the value of the forest products, formed after their own examination and inspection of both the timber sale area and the forest products being sold.

Exclusion and Disclaimer of Warranties

The PARTIES AGREE that the IMPLIED WARRANTIES OF MERCHANTABILITY AND FITNESS FOR A PARTICULAR PURPOSE, and ALL OTHER WARRANTIES EXPRESS OR IMPLIED, ARE EXCLUDED from this transaction, and shall not apply to the goods sold. For example, THE FOLLOWING SPECIFIC MATTERS ARE NOT WARRANTED, and are EXCLUDED from this transaction:

a. *The merchantability of the forest products*. The use of the term "merchantable" in any document is not intended to vary the foregoing.

b. The condition of the forest products. All forest products will be conveyed "AS IS."

c. *The acreage contained within any sale area*. Any acreage descriptions appearing in the timber notices of sale, timber sale contract, timber sale map or other documents are estimates only, provided solely for administrative and identification purposes.

d. *The volume, quality, or grade of the forest products*. The descriptions of the forest products to be conveyed are estimates only, made solely for administrative and identification purposes.

e. *The correctness of any soil or surface conditions, presale construction appraisals, investigations, and all other pre-bid documents prepared by or for the State.* These documents have been prepared for the State's appraisal purposes only.

f. *That the sale area is free from threatened or endangered species, or their habitat.* The State is not responsible for any interferences with forestry operations that result from the presence of any threatened or endangered species, or the presence of their habitat, within the sale area.

g. *That the forestry operations to be performed under this contract will be free from regulatory actions by governmental agencies.* The State is not responsible for actions to enforce regulatory laws, such as the Washington Forest Practices Act (Chapter 76.09 RCW), taken by the Department of Natural Resources or any other agency that may affect the operability of these timber sales.

h. Items contained in any other documents prepared for or by the State.

Please also see timber sale contract clause G-060 for further information.

BIDDING PROCEDURES FOR TIMBER AUCTIONS

The general requirements that follow are a part of all Timber Notices of Sale to be auctioned by the Department of Natural Resources (DNR).

General Information

The State reserves the right to waive minor irregularities and the right to reject any or all bids.

A. This book contains the timber notices of sale and maps for each timber sale scheduled to be auctioned. More specific information can be obtained by contacting the appropriate region office at the number listed on the back cover of this book.

B. The timber notice of sale is a summary of sale information. For more specific information, interested parties are encouraged to view the Appraisal Packets on the DNR Internet Site @ www.dnr.wa.gov, this will take you directly to the Product Sales Section. The Appraisal Packets contain **DRAFT** copies of the timber notice of sale, map, contract, road plan, cruise data, precruise and cruise narrative, Forest Practices Application (FPA), Hydraulics Project Approval (HPA).

C. The sale preview packets may be obtained at no charge for individual sales by visiting the appropriate region office.

D. Timber sale contracts contain extensive terms and conditions that will be binding upon successful high bidders. Each bidder should carefully review all terms contained in the appropriate **DRAFT** timber sale contract prior to bidding on a sale, and should review the final contract prior to signing. **DRAFT** timber sale contracts are contained in the preview and presales packets and are available upon request at the respective region office.

E. Sales advertised in this book have not been approved by the Board of Natural Resources and are subject to the Board's approval before they will be sold. The Board meets and approves sales approximately six weeks prior to auction. All sales are subject to confirmation by the DNR under RCW 79.15.120.

F. The State does not guarantee the accuracy of any information contained herein pertaining to particular sales. Therefore, all prospective purchasers are expected to make their own independent inspections and appraisals prior to bidding.

G. If any conflict exists between the information in the Timber Notice of Sale, timber sale map, sale preview packets and that in the timber sale contract, the signed contract will prevail.

H. Timber sales are subject to the Washington State Forest Excise Tax (RCW Chapter 84.33).

I. Within 30 days of sale confirmation, the apparent high bidder will provide to the State the Performance Security specified on each Notice of Sale.

J. Each DNR region office has information about sales offered in that region. For further information, contact the respective DNR region office. Region office addresses and telephone numbers appear on the back cover of this booklet.

K. The purchaser assumes the responsibility for any costs associated with extra maintenance or repair levied by a county for any county road used by the purchaser.

BIDDING PROCEDURES FOR TIMBER AUCTIONS (Continued)

Bidding Process

A. All timber will be auctioned using the sealed bid method.

B. Bids submitted on day of auction must be in the bid box at the specified auction location before 10:00 a.m. The respective DNR region office must receive mailed bids by 4:30 p.m., on the last business day before the auction. Bidders assume all risk for the method of delivery.

C. The DNR has the right to reject bid forms that are completed incorrectly. All bid forms must have an original signature on behalf of the person or entity submitting the bid, and must be on the form provided in this booklet or a photocopy thereof. Revised documents are not permissible. Bidding instructions are on the back of the Sealed Bid Form. A bid deposit must be included in the sealed bid envelope unless using a Timber Sale Statewide Bid Bond.

D. All bids must include the completed Sealed Bid Form and bid deposit.

E. Bids will be opened in each respective region in the order in which sales appear in the Public Auction Sale of Timber book (alphabetically by county and by agreement number).

F. If a tie bid occurs, the names of the tie bidders will be placed in a hat and the successful bidder will be determined by a drawing.

G. The apparent high bidder on a particular sale will have the option of withdrawing additional sealed bids submitted for any remaining sales to be auctioned. The apparent high bidder must exercise this option within two minutes after the apparent high bidder is announced.

Auction Time and Location

Auctions will start at 10:00 a.m. and close at 4:00 p.m. on the date and at the location specified in each Timber Notice of Sale.

Bid Deposits

A. Required bid deposits are listed on each Timber Notice of Sale.

B. Bid deposits must be in the form of cash, certified check, cashiers' check, money order or bid bond.

C. Bid bonds may be either a Timber Sale Statewide Bid Bond or a Timber Sale Per Sale Bid Bond.

D. All bid deposits shall be submitted by the person or entity submitting the bid and made payable to the Department of Natural Resources. **Third party deposits will not be accepted**.

Timber Sale Per Sale Bid Bonds

A. The Per Sale Bid Bond shall guarantee payment of the bid deposit within ten days of auction.

B. The balance between the bid bond and the Initial Deposit payment is due by 4:30 p.m., on the day of auction.

C. Additional forms and instructions for a Per sale Bid Bond are available at any DNR region office.

Timber Sale Statewide Bid Bond

A. Statewide Bid Bonds shall guarantee payment of the Initial Deposit on any statewide timber sale while the bond is in effect.

B. The Statewide Bid Bond must be received by the Department of Natural Resources, Product Sales & Leasing Division, PO BOX 47016, Olympia, Washington, 98504-7016, ten days in advance of the auction date. The bond shall be in the amount of \$150,000.00.

C. The bidder must supply a list of persons authorized to bid using the bond. Bid bonds are subject to approval by the Department of Natural Resources.

D. Successful bidders using a Statewide Bid Bond must pay the total Initial Deposit payment (10 percent of the total bid price) by 4:30 p.m. on the day of auction.

E. A Statewide Bid Bond cannot be used to secure the Initial Deposit payment due the day of auction.

F. Additional forms and instructions for a statewide bid bond are available at any DNR region office.

Payments

The initial deposit for a sale is 10% of the total bid value as submitted by the apparent high bidder (25% if the bidder is a defaulter as defined under WAC 332-140-300) and never less than \$5,000.00 for lump sum sales. For Lump Sum sales appraised at less than \$5,000.00, the entire bid value is due on day of auction.

a. Apparent high bidders using cash, certified check, cashiers' check or money order as a bid deposit must pay the total Initial Deposit amount by 4:30 p.m. on auction day.

b. Apparent high bidders using a Timber Sale Per Sale Bid Bond as a bid deposit must pay the difference between the bid deposit and the total initial deposit by 4:30 p.m., on the day of auction. The bid bond amount must be replaced with a certified check, cashier's check, bank draft, cash, money order, or wire transfer within ten days of the auction.

c. Apparent high bidders using a Timber Sale Statewide Bid Bond must pay the entire Initial Deposit amount by 4:30 p.m. on the day of auction.

Fees due on the day of sale must be paid by 4:30 p.m.

All payments must be in the form of a certified check, cashier's check, bank draft, cash, money order or wire transfer.

Eligibility to Bid

In order to bid on State timber sales you must be:

- 18 years of age (or have a co-signer who meets the eligibility requirements),
- Licensed to do business in the State of Washington,
- Eligible to bid on Export Restricted timber, and
- Capable of meeting all contract obligations.

Authorized Representatives

Companies may only use authorized representatives or company officers to bid on State sales, sign State documents or sign checks. A list of authorized representatives and their specific authorities must be submitted in writing to the Department of Natural Resources Product Sales & Leasing Division, PO BOX 47016, Olympia, Washington, 98504-7016, ten days in advance of the auction. A company owner or officer must sign this submittal.

State of Washington Department of Natural Resources **Doug Sutherland, Commissioner of Public Lands**

SEALED BID FORM

Sale Name	Agreement Number		
(Print full, legal company name)	hereby submits the following bid for timber.		
(Street address, City, State, Zip Code)	(Phone Number)		
Lump Sum Bid (Not Including Fees)	\$	For Total Sale	
Weight Scale Sale Bid (Not Including Fees)	\$	/ Ton	
Scribner Scale Sale Bid (Not Including Fees)	\$	/ MBF	
BID DEPOSIT			
Bid Deposit Amount: \$ Bid Deposit Type:			
Cash, certified check, cashiers check,	or money order		

Per Sale Bid Bond Statewide Bid Bond, Number

The Successful Bidder agrees to furnish, within 30 days of confirmation date, Performance Security acceptable to the State in the amount specified on the Notice of Sale. Performance Security must guarantee performance of all provisions of the contract and payment of any damages caused by operations under the contract or resulting from the successful bidders noncompliance with any rule or law.

Bidder's Warranty and Bid Signature

By signing and submitting this bid as an offer to purchaser forest products from the State, the Bidder hereby warrants to the State that they have had an opportunity to fully inspect the sale area and the forest products being sold. Bidder further warrants to the State that they enter this bid based upon their own judgments of the value of the forest products, formed after their own examination and inspection of both the timber sale area and the forest products being sold. Bidder also warrants to the State that they enter this bid without any reliance upon the volume estimates, acreage, appraisals, pre-bid documentation, or any other representation by the Washington State Department of Natural Resources.

(Signature of Authorized Representative submitting this bid)

(Print name and title of Authorized Representative submitting this bid)

Note: all sales are subject to confirmation by the Commissioner of Public Lands (Refer to RCW 79.15.120)

Instructions For Completing Sealed Bid Form

All bids submitted for the purchase of forest products being sold by the Washington State Department of Natural Resources must have an original signature on behalf of the person or entity submitting the bid, and must be on the form provided in this booklet or a photocopy thereof. The DNR will not accept bids that are not signed, and will not accept bids that are not on the current, approved bid form. All appropriate blanks on bid form must be completed including the bid bond number if the bidder is relying upon a bid bond for bid deposit.

For more specific information, contact the appropriate region office.

In-Person Bids

- A. Sealed bids must be in auction box before 10:00 a.m. on the day of auction at the location specified in the Timber Notice of Sale.
- B. Sealed bids must be submitted in an envelope with the name of the sale, the bidder's name and the contract number clearly written on the outside of the envelope. The full legal name and business address of the bidder must be inserted where indicated on the form, and must be on the bid bond and timber sale contract. The bid form must be signed by an authorized representative. When a bidder has more than one person authorized to bid, documentation of those persons with signature authority for bidding must accompany the bid or be on file at the region office. Sealed bid envelopes are available at all region offices. One bid per envelope.
- C. Sealed bid envelopes <u>must</u> contain a completed bid form and a bid deposit.
- D. Sealed bid envelopes <u>may</u> contain a check for the Initial Deposit amount and a check for fees.

Mailed Bids

- A. Bids that are mailed are required to have printed on the outside: "DO NOT OPEN UNTIL SALE DATE. SEALED BID ENCLOSED". The sealed bid envelope(s) will be enclosed inside the mailed-in envelope. Mailed bids must be submitted in an envelope with the name of the sale, the bidder's name and the agreement number clearly written on the outside of the envelope. The full legal name and business address of the bidder must be inserted where indicated on the form, and must be the same on the bid bond and timber sale contract. The Sealed Bid Form must be signed by an authorized representative. When a bidder has more than one person authorized to bid, then documentation of those persons with signature authority for bidding must accompany the bid or be on file at the region office. Mail-in envelopes are available at all region offices. One bid per mailed-in envelope.
- B. Bids that are mailed will be accepted up to 4:30 p.m. the last business day before the auction by the region office in which the sale is located. Bidders assume the risk for the method of delivery. The DNR assumes no responsibility for any delays caused by any delivery service.
- C. Sealed bid envelopes <u>must</u> contain a completed bid form and a bid deposit.
- D. Sealed bid envelopes <u>may</u> contain a check for the Initial Deposit amount and a check for fees.

Initial Deposit:

Lump Sum Sales - Initial Deposit must equal 10% of the total bid submitted. (25% if the bidder is a defaulter as defined under WAC 332-140-300)

Weight Scale Sales - Initial Deposit must equal 10% of the bid per ton multiplied by the total sale estimated tonnage. (25% if the bidder is a defaulter as defined under WAC 332-140-300)

Scribner MBF Scale Sales - Initial Deposit must equal 10% of the bid per MBF multiplied by the total sale MBF. (25% if the bidder is a defaulter as defined under WAC 332-140-300)

State of Washington Department of Natural resources Doug Sutherland, Commissioner of Public Lands

STATEWIDE BID BOND

Bond Number	
	of ,
(Principal's Name)	(City, State)
hereinafter called PRINCIPAL, and	hereinafter called SURETY,
a corporation organized under the laws of the State of business in the State of Washington, as SURETY, are held and firmly l of Washington, Department of Natural Resources, hereinafter called th Dollars, lawful money of the United States of America. The PRINCIP administrators, successors, and assigns, and the SURETY binds itself, and severally.	bound jointly and severally to the State e STATE, in the sum of \$150,000.00 AL binds itself, its heirs, executors,
This bond shall be governed by the laws of the State of Washington. In bond, a venue shall be proper only in Thurston County Superior Court.	
Signed, sealed and dated this day of,, ,, , ,, ,, ,, , ,, , , ,	<u> </u>
(month) (ye This statewide bid bond may be used for bidding between the following	
Starting:	
Ending:	
It Is Hereby Understood and Agreed: If PRINCIPAL is an apparent high bidder, PRINCIPAL shall before 4: STATE the amount of the initial deposit in the form of a certified check money order, then this agreement shall be void for the sale on which the remain in force.	k, cashier's check, bank draft, cash or
SURETY will make payment to the STATE within ten days after dema shall fail to make timely payment as described above.	and by the STATE if the PRINCIPAL
The SURETY may cancel this bond by sending a written notice to the a before a cancellation date; liability shall terminate as to acts or omissio the cancellation date.	
The PRINCIPAL and the SURETY executed this bond on the date first	t mentioned.
Principal: (Above named) Surety:	(Above named)
Signature: Signatu	re:
Name: Name:	
Title: Title:	
Address: Address	s:
City: City: City:	State & Zip Code
Surety: (Local Office of Authorized agent)	
Signature:	
Name:	
Title:	
Address:	
City:Above State & Zip	Notary or Company Seal in Space

Instructions For Completing Timber Sale Statewide Bid Bond

- A. This form is authorized for use as bid guaranty to qualify for bidding on Washington State Department of Natural Resources timber sales.
- B. The Statewide Bid Bond may be used as bid guaranty on more than one timber sale.
- C. The full legal name and business address of the PRINCIPAL must be inserted where indicated and must be the same as will appear on the bidding record and timber sale contract. The bond must be signed by an authorized person. Additionally, the name must be typed or printed below the signature and title must be shown.
- D. The full legal name and business address of the SURETY must be inserted where indicated. The bond must be signed by an authorized person. Additionally, the name must be typed or printed below the signature and the title must be shown.
- E. If the SURETY does not have a Washington State office or resident agent, but is authorized to transact surety business in the State of Washington as SURETY, it may leave this signature block blank.
- F. This form must be received by the Department of Natural Resources, Product Sales and Leasing Division, PO BOX 47016, Olympia, Washington, 98504-7016, ten days in advance of the auction.
- G. The PRINCIPAL must submit a list of authorized bidders with the Statewide Bid Bond Form.
- H. <u>The State reserves the right to reject *incomplete* or *incorrect* bid bond forms, making such forms unacceptable as bid guaranty.</u>

State of Washington Department of Natural Resources Doug Sutherland, Commissioner Of Public Lands

Timber Sale Per Sale Bid Bond

Bond Number					
of	, hereinafter called PRINCIPA	AL, and,			
hereinafter called SURETY, a corporation organized under the laws of the State of and authorized to transact surety business in the State of Washington, as SURETY, are held and firmly bound jointly and severally to the State of Washington, Department of Natural Resources, hereinafter called the STATE, in the sum of \$ Dollars, lawful money of the United States of America. The PRINCIPAL binds itself, its heirs, executors, administrators, successors, and assigns, and the SURETY binds itself, its successors, and assigns, all jointly and severally.					
This bond shall be governed by the laws of the State of Washington. In the event of a lawsuit involving this bond, venue shall be proper only in Thurston County Superior Court.					
Signed, sealed, and dated thisday of, 20					
BID IDENTIFICATION:					
SALES NAME(S)	REQUIRED DEPOSIT	AGREEMENT NUMBER(S)			

SALES NAME(S)	REQUIRED DEI USIT	AGREENIENT NUMBER(S)	

DATE OF BID: ____

It Is Hereby Understood and Agreed:

If PRINCIPAL is the high bidder on the sale(s) identified above and, within ten (10) days of the day of sale, transmits cash, certified check, cashier=s check, bank draft or money order, payable to the STATE, in the amount of the bid guaranty required by the terms of the Notice of Sale, *then* this obligation shall be void; *otherwise*, it shall remain in force.

SURETY will make payment to the STATE within ten (10) days after demand by the STATE whenever the PRINCIPAL shall fail to make timely payment as described above.

IN WITNESS WHEREOF: the PRINCIPAL and the SURETY have caused this bond to be executed on the date first mentioned.

SECOND OFFICER:

Signature: _____

Title: _____

SURETY: (Local Office of Authorized Agent)

Signature:	
Name:	
Title:	
City:	
State & Zip:	

PRINCIPAL: (Above Named)

Signature:

Name:

Fitle:			

Address:

City:

State & Zip:

SURETY: (Above Named)

Signature:		
Name:		
Title:		
Address:		
City:		
State & Zip	l	

NOTARY OR COMPANY SEAL IN THE SPACE ABOVE

Page 1 of 2

Instructions For Completing Timber Sale PerSale (8) Bid Bond

- A. This form is authorized for use as bid guaranty to qualify for bidding on Washington State Department of Natural Resources timber sales.
- B. The Timber Sale Per Sale Bid Bond may be used as bid guaranty on more than one timber sale auction held the same date at the same location.
- C. The full legal name and business address of the PRINCIPAL must be the same as will appear on the bidding record and timber sale contract. The bond must be signed by an authorized person, the name typed or printed, and title shown. If PRINCIPAL is a corporation, a second officer must sign in the space to the left of the signature of the officer executing for the PRINCIPAL.
- D. The full legal name and business address of the SURETY must be inserted where indicated. The bond must be signed by an authorized person. Additionally, the name must be typed or printed below the signature and the title must be shown. If this person is not an officer of the corporation, evidence of authority must be submitted.
- E. If the SURETY does not have a Washington State office or resident agent, but is authorized to transact surety business in the State of Washington as Surety, it may leave the local office signature block blank.
- F. The date of the bid bond must not be later than the auction date.

G. <u>The State reserves the right to reject *incomplete* or *incorrect* bid bond forms, making such forms unacceptable as guaranty.</u>

STATE OF WASHINGTON DEPARTMENT OF NATURAL RESOURCES Doug Sutherland, Commissioner of Public Lands

LOG SORT SEALED BID FORM

Sale Name	2		Agreement Number	Date
(Print Com	pany Name)		hereby sub	omits the following bid for delivered logs.
(Print Nam	e Authorized Company	Representative)	Telepho	ne Number(Contact for bid result notification)
(1 1110 1 (0111	e riumerneu compan	(100000000000000000000)		(conner tot che result notification)
(Street Add	ress)			
(City, State	and Zip)			
Г	Agreement Number	Sort Number	Delivered Logs Bid	Amount (fill in one only)
_			\$ / MBF	\$ / ton
Bid Dep	osit Amount \$	·		
Bid Dep	osit Type: 🗌	Per Sale Bid Bo	Check, Cashiers Check, or M ond Bond, Number	
			nt security acceptable to the elivery and at a date to be de	State in the amount as described in clause termined by the State.

Bidder's Warranty and Bid Signature

By signing and submitting this bid as offer to purchase forest products from the State, the Bidder hereby warrants to the State that they have had an opportunity to fully inspect the sale area and the forest products being sold. Bidder further warrants to the State that they enter this bid based solely upon their own judgment of the value of the forest products, formed after their own examination and inspection of both the timber sale area and the forest products being sold. Bidder also warrants to the State that they enter this bid without any reliance upon the volume estimates, acreage, estimates, appraisals, pre-bid documentation, or any other representation by the State Department of Natural Resources.

(Signature of Authorized Representative submitting this bid)

(Date of Signature)

(Print name and title of Authorized Representative submitting this bid)

NOTES: A separate bid form is required for each log sort bid and must be delivered in a separate envelope. Photocopies of this bid form may be used. Each photocopy must have original signatures. All sales are subject to confirmation by the Commissioner of Public Lands as per RCW 79.15.100.

SUPPLEMENTAL INFORMATION FORM

Provide the following information for log manufacturing specifications, delivery locations, weigh and scaling locations.

Log Manufacturing Specifications:

Enter one or more preferred log lengths for each log length	Bidder's Preferred Log Lengths (Log lengths exclude trim)		
range below.	1	2	3
12 ft. through 18 ft.			
20 ft. through 28 ft.			
30 ft. through 40 ft.			

Minimum log trim: _____ inches.

Additional Log or Pole Length Information:

To provide additional preferred cutting information you may attach a separate sheet or "Cutting card".

Log Delivery Specifications:

Designate the point of delivery and address (must be a street address)

(Location Name)

(Street Address)

(City, State and Zip)

Weigh and Scaling Facilities:

Designate the state approved Weigh and Scaling facility closest to the point of delivery. State approved Weighing and scaling facility address:

(Location Name)

(Street Address)

(City, State and Zip)

Final contract award is contingent upon the State's haul cost analysis. Actual haul route may vary and is subject to change at the State's discretion.

Instructions for Completing the Log Sort Sealed Bid and Supplemental Information Forms.

All bids submitted for the purchase of forest products being sold by the Washington State Department of Natural Resources must have an original signature on behalf of the person or entity submitting the bid, and must be on the form(s) provided in this booklet or a photocopy thereof. The DNR will not accept bids that are not signed, and will not accept bids that are not on the current, approved bid form. All appropriate blanks including Agreement Number, Sort Number, Bid amount (per mbf or ton as appropriate for the sort), Bid deposit amount and type. Signatures and date on bid form must be completed including the bid bond number if bidder is relying upon a bid bond for bid deposit.

Bids may not be accepted if the Supplemental Information Form is not included with the approved Log Sort Sealed Bid form or is incomplete.

For more specific information, contact the appropriate region office.

In-Person Bids

- A. Sealed bids must be in auction box or auction envelope before 10:00 a.m. on the day of sale at the location specified in the notice of sale.
- B. Sealed bids must be submitted in an envelope with the name of the sale, the bidder's name and the contract agreement number clearly written on the outside of the envelope. The full legal name and business address of the bidder must be inserted where indicated on the form, and must be the same as the name on the bid bond and timber sale contract. The bid form must be signed by an authorized person. When a bidder has more than one person authorized to bid, then documentation of those persons with signature authority for bidding must accompany the bid or be on file at the region office. Sealed bid envelopes are available at all region offices. One bid per envelope, please.
- C. Sealed bid envelopes must contain the following:
 - 1. A completed Log Sort Sealed Bid form;
 - 2. A completed Supplemental Information form; and
 - 3. A bid deposit

Mailed Bids

- A. Mail-in bid envelopes are required to have printed on the outside: "DO NOT OPEN UNTIL SALE DATE. SEALED BID ENCLOSED." The sealed bid envelope(s) will be enclosed inside the mailed-in envelope. Mailed bids must be submitted in an envelope with the name of the sale, the bidder's name and the agreement number clearly written on the outside of the envelope. The full legal name and business address of the bidder must be inserted where indicated on the form, and must be the same on the bid bond and timber sale contract. The bid form must be signed by an authorized person. When a bidder has more than one person authorized to bid, then documentation of those persons with signature authority for bidding must accompany the bid or be on file at the region office. Mail-in envelopes are available at all region offices. One bid per mailed-in envelope, please.
- B. Mail-in or otherwise delivered bids will be accepted up to 4:30 p.m. the last business day before the auction by the region office in which the sale is located. Bidders assume the risk for the method of delivery they chose. The DNR assumes no responsibility for any delays caused by any delivery service.
- C. Sealed bid envelopes must contain the following:
 - 1. A completed Log Sort Sealed Bid form;
 - A completed Supplemental Information form; and
 A bid deposit



Summary Report of All Sales for the Month of June 2006

Board Sales <u>County</u> Clallam	<u>Region</u> Olympic	<u>Agree #</u> 77448	<u>Sale Name</u> *WEST KELLY	<u>Volume</u> 4,158	<u>Value</u> \$1,197,000.00
Clark	Pacific Cascade	78639	*MYTHLENDER	3,720	\$1,344,000.00
Cowlitz Cowlitz	Pacific Cascade Pacific Cascade	77862 78654	*SEA BISCUIT *DOLLAR BILL	3,582 7,168	\$1,671,000.00 \$2,701,000.00
Jefferson	Olympic	77386	*LITTLE QUIL	3,231	\$981,000.00
King	South Puget	77419	*BEAR CREEK VDT	7,733	\$707,000.00
Kitsap	South Puget	78583	*SIMON POLE	905	\$501,000.00
Kittitas Kittitas	Southeast Southeast	77264 77265	WATTLEY SCRAMBLIN	952 3,549	\$269,000.00 \$840,000.00
Klickitat	Southeast	78314	BROWNIE POINTS	1,548	\$391,000.00
Okanogan	Northeast	77849	SOUTH RIM	4,002	\$993,000.00
Pacific Pacific	Pacific Cascade Pacific Cascade	78599 78697	*WILD BILL *BOB'S BIG BOY	3,056 3,204	\$615,000.00 \$990,000.00
Pierce	South Puget	77083	*SOUTH SLOPE VDT	8,916	\$2,412,000.00
Skagit Skagit	Northwest Northwest	77761 78623	*EXTRA INNINGS *LUCKY 13	3,254 4,626	\$947,000.00 \$1,564,000.00
Snohomish	Northwest	75031	*MERIT	2,584	\$831,000.00
Spokane Stevens	Northeast	77950	CHATTAWOOD FI SORTS	886	\$275,942.00
Wahkiakum	Pacific Cascade	77608	*DERAILLEUR	6,306	\$1,405,000.00
Yakima	Southeast	77383	EWEWHO	4,388	\$978,000.00
			Total	====== 77,768	======= \$21,612,942.00
Region Sales <u>County</u> Pacific	<u>Region</u> Pacific Cascade	<u>Agree #</u> 78572	<u>Sale Name</u> *ADIPOSE THINNING	<u>Volume</u> 810	<u>Value</u> \$148,000.00
			Total	==== <u>810</u>	======== \$148,000.00

Sales marked with an asterisk (*) are lands certified under the *Sustainable Forestry Initiative* [®] *Program.* <u>www.aboutsfi.com</u>

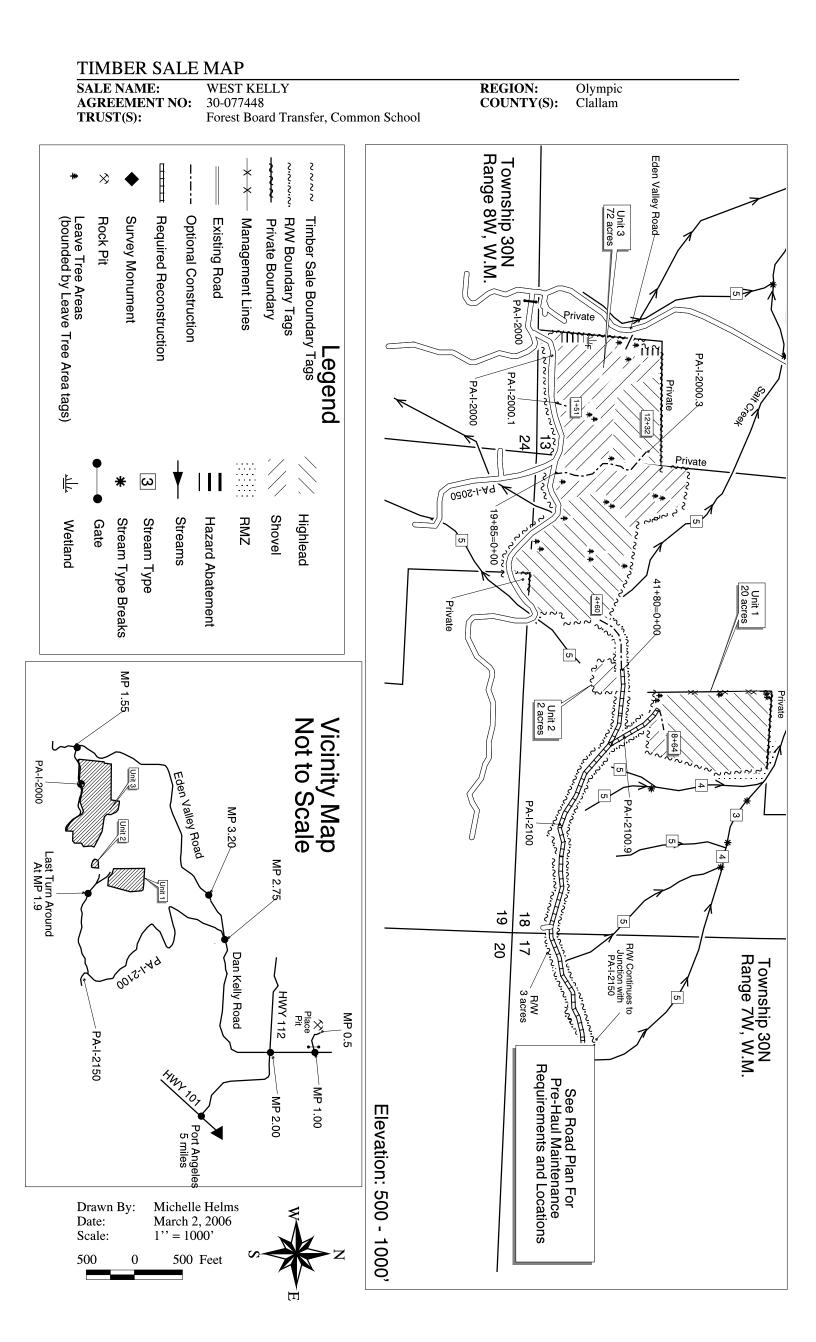
TIMBER NOTICE OF SALE SALE NAME: WEST KELLY

AGREEMENT NO: 30-077448

WASHINGTON STATE DEPARTMENT OF Natural Resources

AUCTION:	June 20, 2006 starting at 10:00 a.m., COUNTY: Clallam South Puget Sound Region Office, Enumclaw, WA
SALE LOCATION:	Sale located approximately 7 miles west of Port Angeles, WA
PRODUCTS SOLD AND SALE AREA:	All timber bounded by timber sale boundary tags and a management line in Unit #1, except leave trees marked with blue paint or bounded by leave tree area tags; all timber bounded by timber sale boundary tags and the PA-I-2100, except trees marked with blue paint in Unit #2; all timber bounded by timber sale boundary tags and the PA-I-2000 road, except leave trees marked with blue paint or bounded by leave tree area tags in Unit #3; all timber bounded by right of way boundary tags on part(s) of Sections 13 and 24 all in Township 30 North, Range 8 West, Sections 17, 18 and 19 all in Township 30 North, Range 7 West, W.M., containing 97 acres, more or less.

Species	Avg R DBH Co		'otal 1BF	1P	2P		BF by (SM	Grade 1S	2S	3S	4S	UT	
Douglas fir Red cedar Red alder Hemlock Grand fir Maple Sale Total	17.2 11.3 13.2 12.6 12.7 16.1	7	284 336 235 156 77 70 158			1	326	1,	390 25 20 8 37	117 107 63	169 127 118 29 6 18		
MINIMUM BII	D:	\$1,197,	000.00			BID	METH	IOD:	1	Sealed I	Bids		
PERFORMAN SECURITY:	CE	\$150,00	00.00			SAL	Е ТҮР	Έ:		Lump S	um		
EXPIRATION	DATE:	Novem	ber 30, 2007	1		ALLOCATION: Export Restricted							
BID DEPOSIT:	:	\$119,70 price.	00.00 or Bid	Bond. Said	l deposi	t shall	constit	ute an o	opei	ning bid	at the a	ppraised	
HARVEST ME	THOD:	highlea allowed operation on week Novem	Unit #1 - highlead and shovel as shown on timber sale map. Unit #2 - shovel. Unit #3 - highlead, shovel, and tracked skidder as shown on timber sale map. Tracked skidders are allowed in Unit #3 only and rubber tired skidders are not allowed in any units. No operations will be allowed between the hours of 8:00pm and 6:00am weekdays, or at all on weekends and State recognized holidays. Yarding will not be permitted from November 1 to April 30 unless authorized in writing by the Contract Administrator by ground based equipment in Unit #3.								kidders are No s, or at all om		
ROADS:		stations I-2000. constru Designa not be p Contrac	46.37 stations of required reconstruction. 22.50 stations of optional construction. 118.43 stations of required pre-haul maintenance. Purchaser maintenance on the PA-I-2000, PA-I-2000.1, PA-I-2050, PA-I-2000.3, PA-I-2100, and PA-I-2100.9, including all new construction, reconstruction, abandonment, and pre-haul/post-haul maintenance. Designated maintenance on all other roads used. Rock haul and road construction will not be permitted from November 1 to April 30 unless authorized in writing by the Contract Administrator. No operations will be allowed between the hours of 8:00pm and 6:00am weekdays, or at all on weekends and State recognized holidays								I-2000, PA- new ee. ction will the		
ACREAGE DE CRUISE METH									th a BAF) foot grid				
FEES:			0.00 is due on to the bid p	n day of sal	e. \$9.00) per M	IBF is c	lue upo	on re	emoval.	These	are in	
SPECIAL REM	IARKS:	Olympi	c Region's I	ne beginning Dispatch Cer equirements	nter at 3	60-374							



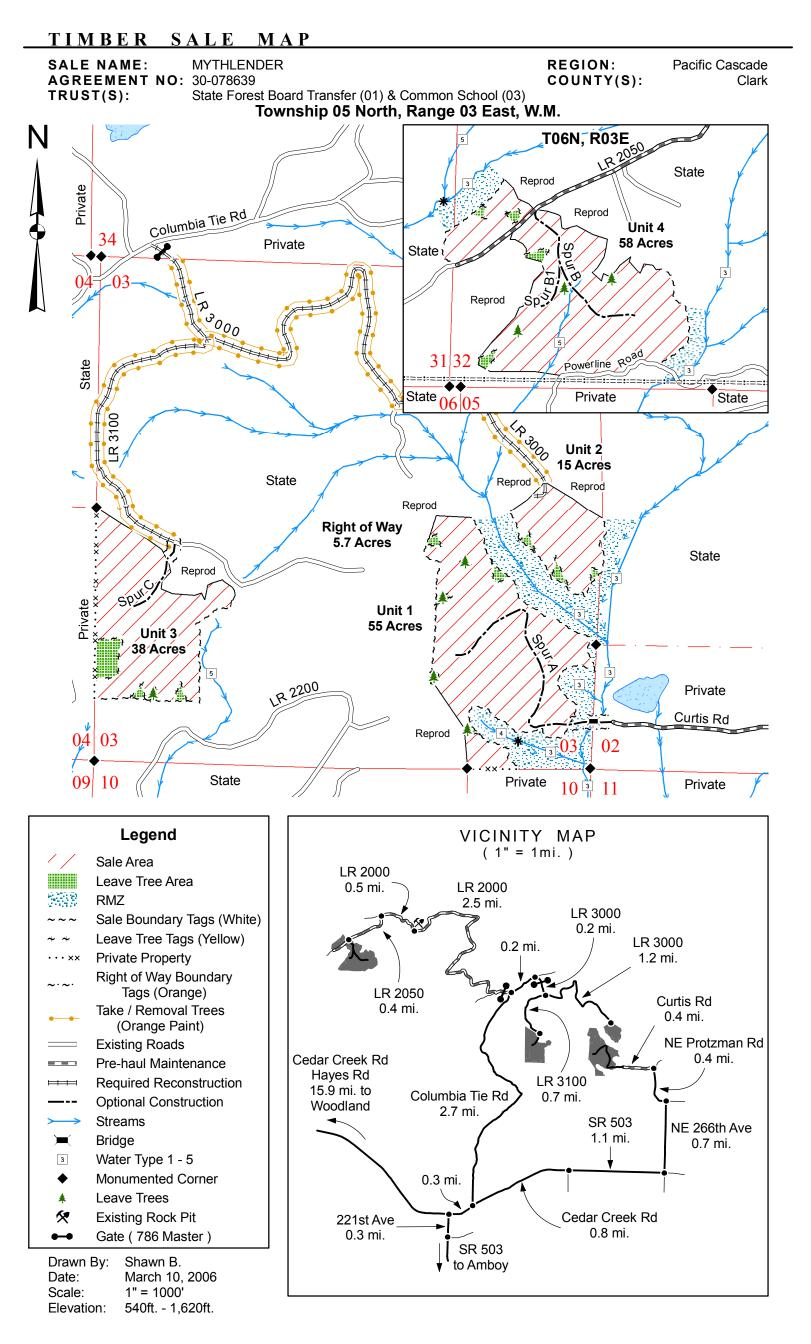
TIMBER NOTICE OF SALE SALE NAME: MYTHLENDER

WASHINGTON STATE DEPARTMENT OF Natural Resources

AGREEMENT NO: 30-078639

AUCTION:	June 22, 2006 starting at 10:00 a.m., COUNTY: Clark Pacific Cascade Region Office, Castle Rock, WA
SALE LOCATION:	Sale located approximately 4 miles northeast of Amboy, WA
PRODUCTS SOLD AND SALE AREA:	All timber, except trees marked with blue paint, trees bounded out by leave tree area tags, snags, down timber existing three years prior to the day of sale, and pre-existing stumps, bounded by the following: timber sale boundary tags, property lines, and reprod in Unit #1 and #3; timber sale boundary tags and reprod in Unit # 2; timber sale boundary tags, reprod, the LR-2050 and the Powerline roads in Unit #4; and all timber bounded by right-of-way boundary tags on part(s) of Sections 2, 3 and 4 all in Township 5 North, Range 3 East, Sections 32 all in Township 6 North, Range 3 East, W.M., containing 172 acres, more or less.

Species	Avg R DBH Co			P 2P	M 3P	IBF by SM	Grade 1S	2S	3S	4S	UT			
Douglas fir Red alder Hemlock Maple Red cedar Sale Total	17.9 13 18.1 14.9 24.3	7 2,53: 54: 8 34: 20: 8 3,72:	3 3 5		5	208	1	,174 88 115 8 6	968 199 201 88 69	180 261 32 107 11				
MINIMUM BI	D:	\$1,344,000	0.00		BID	METI	HOD:	S	ealed H	Bids				
PERFORMAN SECURITY:	CE	\$100,000.0	\$100,000.00				SALE TYPE: Lump Sum							
EXPIRATION	DATE:	October 3	, 2008		ALLOCATION: Export Restricted									
BID DEPOSIT:	:	\$134,400.0 price.	5134,400.00 or Bid Bond. Said deposit shall constitute an opening bid at the appraised rice.							appraised				
HARVEST ME ROADS:	THOD:	on slopes (corridors b Administr Contract A Administr will not be Contract A	Cable, Shovel and Forwarder. Ground based harvesting equipment will not be allowed on slopes greater than 35%. Lead end suspension required on all cable settings. All corridors between Units 1 and 2 will be marked and pre-approved by the Contract Administrator before logging. No yarding through leave tree areas unless approval by Contract Administrator. The ability to use skidder equipment will require Contract Administrator approval. See Schedule L for additional requirements. Shovel yarding will not be permitted from November 1 to April 1 unless authorized in writing by the Contract Administrator.							s. All ract proval by ntract yarding by the				
		208.19 sta and 26.53 LR-2000 r Jaw run roo install a ga on Spur A authorized not be perm	103.26 stations of required reconstruction. 59.70 stations of optional construction. 208.19 stations of required pre-haul maintenance. 33.17 stations of road abandonment and 26.53 stations of road deactivation. Rock is available at no charge from the State LR-2000 rock pit located in Sec. 4, T5N R3E, W.M. 1,000 cubic yards of 3 inch minus Jaw run rock shall be stockpiled at the LR-2000 rock pit. Purchaser shall provide and install a gate on the LR-3000 road. Pruchaser shall construct and install a 30 foot bridge on Spur A. Road construction will not be permitted from October 15 to April 15 unless authorized in writing by the Contract Administrator. The hauling of forest products will not be permitted from October 1 to May 31 unless authorized in writing by the Contract Administrator on the Curtis Road and Spur A.							donment ne State nch minus vide and Soot bridge 15 unless oducts will				
ACREAGE DE CRUISE METI		Acres wer	e determined by G activities are esti											
FEES:) is due on day of the bid price.	sale. \$9.0	0 per N	MBF is	due up	on rei	noval.	These	are in			
SPECIAL REM	IARKS:	the Pacific (503) 819-	y map for gate loc Cascade Region of 5474 whenever w oproximately 126	office. Jin ork is occ	n Tom urring	an of F near th	Pacific e powe	Powe er line	r must	be noti	fied at			



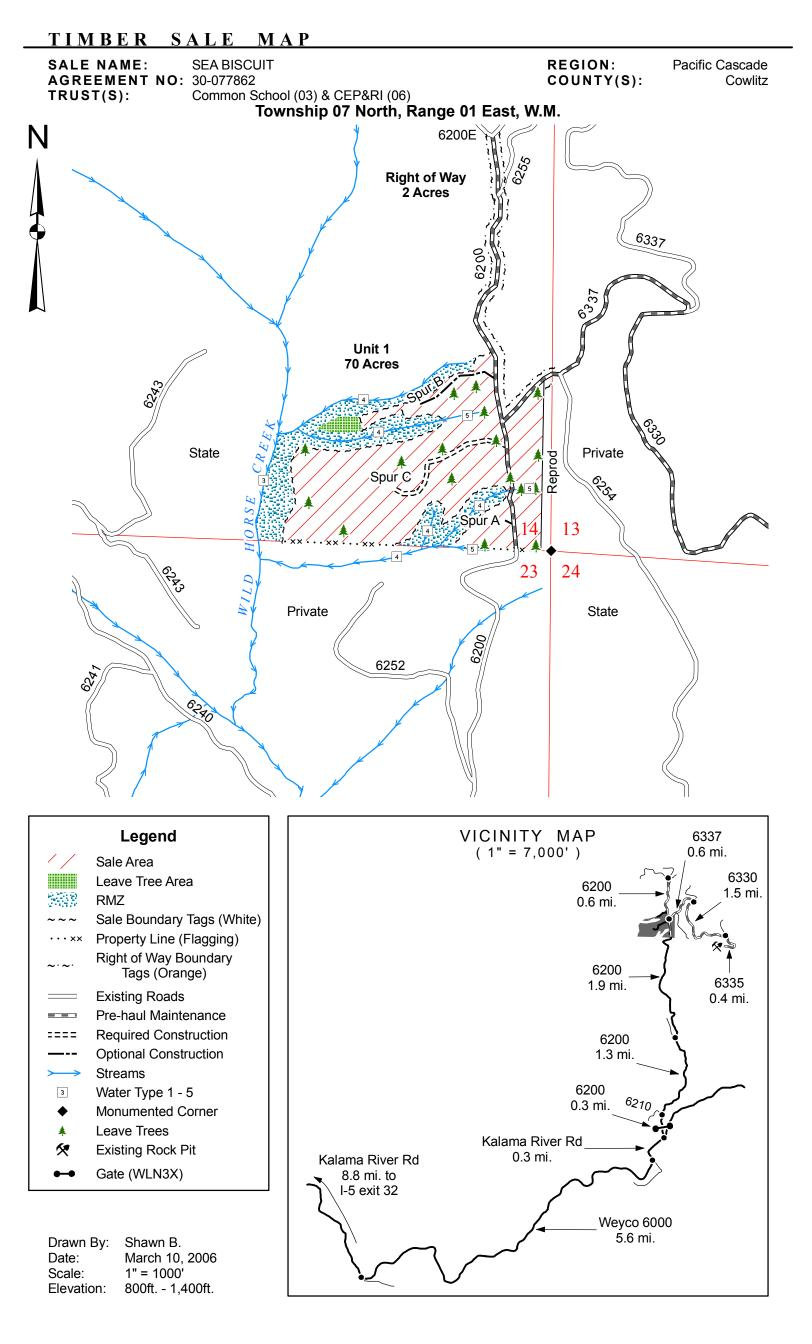
TIMBER NOTICE OF SALE SALE NAME: SEA BISCUIT

AGREEMENT NO: 30-077862

WASHINGTON STATE DEPARTMENT OF Natural Resources

AUCTION:	June 22, 2006 starting at 10:00 a.m., COUNTY: Cowlitz Pacific Cascade Region Office, Castle Rock, WA
SALE LOCATION:	Sale located approximately 18 miles northeast of Kalama, WA
PRODUCTS SOLD AND SALE AREA:	All timber, except leave trees marked with blue paint, snags and down timber existing five years prior to day of sale, bounded by timber sale boundary tags, reprod, property line, the 6200 and 6337 roads ; all timber bounded by right-of-way boundary tags on part(s) of Sections 14 all in Township 7 North, Range 1 East, W.M., containing 72 acres, more or less.

Species	Avg F DBH Co		Total MBF	Total \$/MBF		1P	2P	N 3P	ABF by SM	Grade 1S	2S	3S	4S	UT
Douglas fir Red alder Hemlock Maple Sale Total	27 15.8 12.9 21.9	7 7	59 34	\$472.40 \$288.00 \$204.00 \$125.00				138	368		1,976 11 11	962 30 20 3	42 18 3	
MINIMUM BI	D:	\$472	2.4/MBI	F (est. valu	ie \$1,671,	000.00)) BID) MET	THOD:	S	ealed I	Bids		
PERFORMAN SECURITY:	CE	\$100),000.00)	SAI	LE TY	PE:	Ν	IBF Sc	F Scale				
EXPIRATION	DATE:	Octo	ber 31,	2008			AL	LOCA	TION:	E	xport I	Restrict	ed	
BIDDABLE SP	PECIES:	Dou	glas fir											
BID DEPOSIT	:	\$167 price) or Bid Bo	nd. Said	deposi	it shal	l const	itute an	openi	ng bid	at the a	pprais	ed
HARVEST ME	CTHOD:	35% requ Purc	Cable, Shovel and Track skidder. Shovel logging will not be permitted on slopes ove 35% unless authorized in writing by the Contract Administrator. Lead end suspension required on all cable settings. If Purchaser chooses to tailhold on private property, Purchaser shall obtain permit(s) and assumes responsibility for all costs associated w permit(s).								n			
ROADS:		stati no c man cubi man any the C Apri fores	15.23 stations of required construction. 9.80 stations of optional construction. 157.01 stations of pre-haul maintenance. 9.80 stations of road abandonment. Rock is available at no charge from the 6335 Road rock pit in Sec 24, T07, R01E, W.M Purchaser shall manufacture 7,765 cubic yards of rock to 2 1/2 inch minus specifications, of which, 5,000 cubic yards shall be stockpiled in the 6335 Road rock pit. Purchaser shall also manufacture 2,747 cubic yards of pit run rock. Any damage to any road resulting from any harvest operations will be repaired at the Purchaser's expense unless authorized by the Contract Administrator. Road construction will not be permitted from October 15 to April 15 unless authorized in writing by the Contract Administrator. The hauling of forest products will not be permitted from October 31 to May 1 unless authorized in writing by the Contract Administrator.											
ACREAGE DE CRUISE MET		NATION The sale acres were determined by GPS. The sale area was cruised using a variable plot cruise method. Harvesting activities are estimated to be approximately 60% ground- based and 40% cable harvesting.												
FEES:				is due on d he bid pric		. \$9.00) per N	ABF is	s due up	on rer	noval.	These	are in	
SPECIAL REN	IARKS:	harv have vicir	Purchaser shall, as part of the plan of operations, prepare an acceptable harvest plan fo harvest operations. Sale area may contain pole quality timber. Designated haul roads have been designed to allow for the transport of poles 90 feet in length or less. See vicinity map for gate locations. Gate keys to access State land may be obtained from t Pacific Cascade Region office.								S			



TIMBER NOTICE OF SALE SALE NAME: DOLLAR BILL

AGREEMENT NO: 30-078654

WASHINGTON STATE DEPARTMENT OF Natural Resources

AUCTION:	June 22, 2006 starting at 10:00 a.m., COUNTY: Cowlitz Pacific Cascade Region Office, Castle Rock, WA
SALE LOCATION:	Sale located approximately 20 miles northeast of Woodland, WA
PRODUCTS SOLD AND SALE AREA:	All timber, except leave trees tagged out with leave tree area boundary tags, trees marked with blue paint, pre-existing down timber greater than 36 inches in diameter, snags and western red cedar, bounded by the following: timber sale boundary tags and property line in Units #1 and #2; timber sale boundary tags in Unit #3; timber sale boundary tags, reprod, the N-6610 and N-6610B roads in Unit #4; timber sale boundary tags and the N-6610 road in Unit #5; timber sale boundary tags, reprod, and the N-6696B road in Unit #6; all timber bounded by right-of-way boundary tags on part(s) of Sections 6 and 7 all in Township 6 North, Range 4 East, Sections 6, 8 and 11 all in Township 6 North, Range

3 East, W.M., containing 179 acres, more or less.

ESTIMATED SALE VOLUMES AND QUALITY:

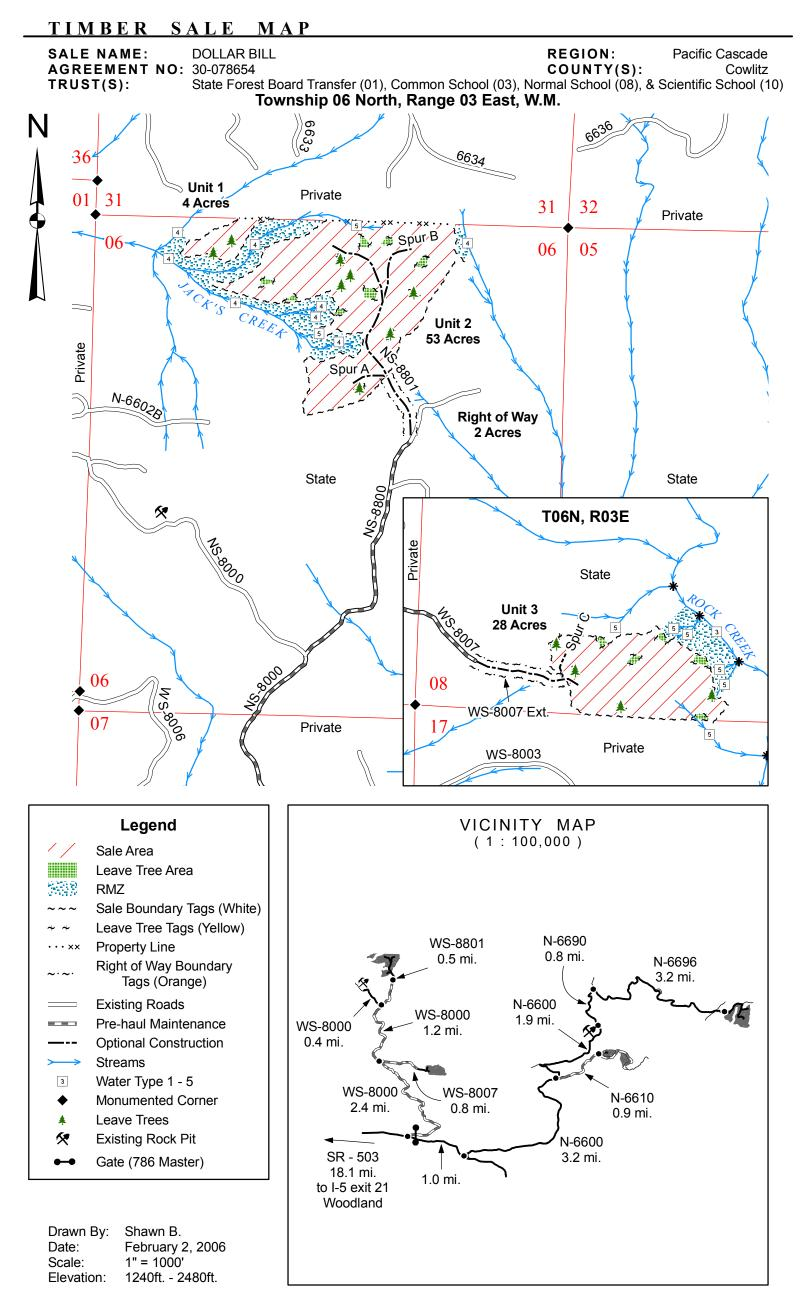
	Avg H	Ring	Total			N	1BF by	Grad	le			
Species	DBH C	ount	MBF	1P	2P	3P	SM	1 S	2S	3S	4S	UT
Douglas fir	18	8	4,307				178		2,370	1,529	230	
Hemlock	18.6	9	2,673				136		1,704	714	119	
Silver fir	21.5		92						57	31	4	
Red alder	11.6		81						18	17	46	
Maple	23		15							11	4	
Sale Total			7,168									
MINIMUM B	SID:	\$2,7	701,000.00			BII) MET	ног):	Sealed H	Bids	
PERFORMA SECURITY:	NCE	\$10	0,000.00			SA	LE TY	PE:]	Lump S	um	
EXPIRATIO	N DATE:	Oct	ober 31, 2008			AL	LOCA	TIOI	N:	Export I	Restrict	ed

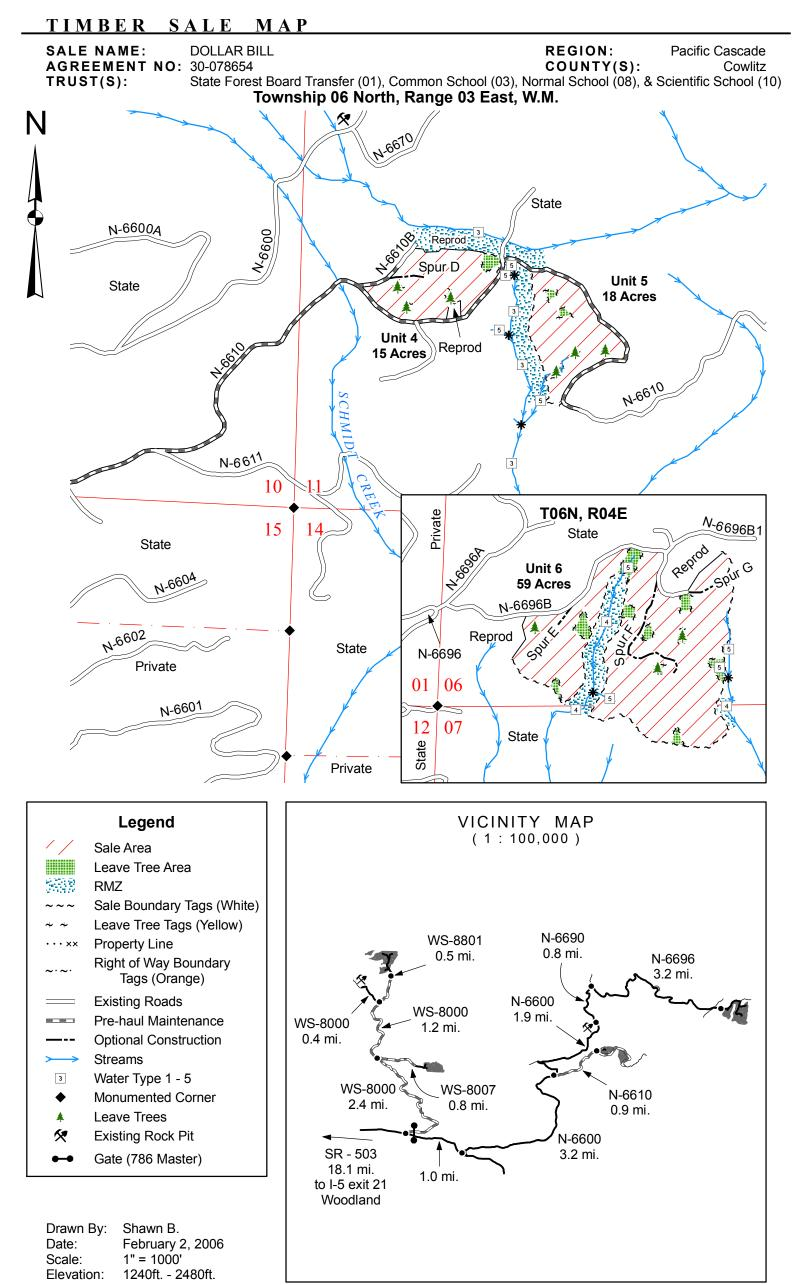
BID DEPOSIT: \$270,100.00 or Bid Bond. Said deposit shall constitute an opening bid at the appraised price.

HARVEST METHOD: Cable and Shovel. Use of a tracked skidder requires written approval by the Contract Administrator. No harvesting will be allowed between March 1 to August 31 due to owl restriction in portions of unit #3 as directed by the Contract Administrator. Tail hold and guy line locations will be approved by Contract Administrator prior to operations. Full suspension required when yarding over water channels. Intermediate supports may be needed for deflection purposes. Yarding corridors over the Type 4 streams between units #1 and #2 requires Contract Administrator approval. A detailed yarding plan shall be required prior to any harvest activities in Unit #1. 300 well distributed plantable spots per acre shall remain after harvest activities on all ground that is less than 35% slope. See Clause H-140 and Schedule L for further harvesting specifications.

ROADS: 78.02 stations of optional construction. 347.99 stations of pre-haul maintenance. 68.38 stations of road abandonment. Rock is available at no charge from two State pits in Sec. 6 and 11, T06N, R03E, W.M. Purchaser shall stockpile 1,000 cubic yards of pit run rock in the WS-8000 rock pit. Road construction will not be permitted from October 15 to April 15 unless authorized in writing by the Contract Administrator.

ACREAGE DETERMIN CRUISE METHOD:	NATION The sale acres were determined by GPS. The sale area was cruised using a variable plot cruise method. Harvesting activities are estimated to be approximately 65% shovel and 35% cable harvesting.
FEES:	\$50,000.00 is due on day of sale. \$15.27 per MBF is due upon removal. These are in addition to the bid price.
SPECIAL REMARKS:	See vicinity map for gate locations. Gate keys may be obtained from the region office.





TIMBER NOTICE OF SALE SALE NAME: LITTLE QUIL

AGREEMENT NO: 30-077386

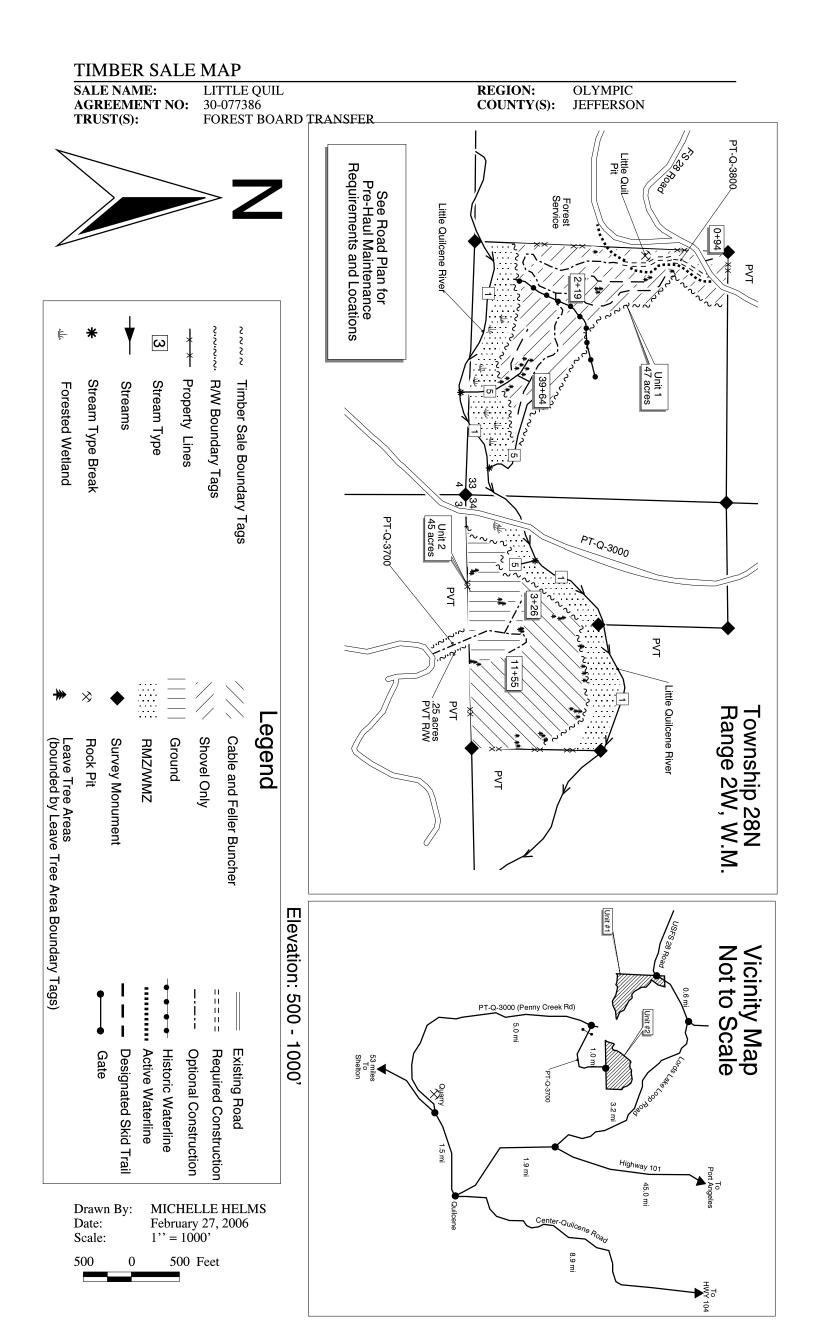
WASHINGTON STATE DEPARTMENT OF Natural Resources

AUCTION:	June 20, 2006 starting at 10:00 a.m., South Puget Sound Region Office, Enumclaw, V	COUNTY: Jefferson WA
SALE LOCATION:	Sale located approximately 5 miles northwest of	Quilcene, WA
PRODUCTS SOLD AND SALE AREA:	All timber bounded by timber sale boundary tag marked with blue paint or bounded by leave tree Sections 33 and 34 all in Township 28 North, Ra	e area tags in Units #1 and #2 on part(s) of

ESTIMATED SALE VOLUMES AND QUALITY:

more or less.

Species	Avg R DBH Co		Total MBF		1P	2P	M 3P	IBF by G SM	rade 1S	2S	3S	4S	UT
Douglas fir Red alder Hemlock Maple Red cedar Sale Total	19.5 14.1 12.5 17.2 12.2	8	1,849 662 581 92 47 3,231				12	139	1	,122 130 159	493 187 302 40 33	83 345 120 52 14	
MINIMUM BII):	\$981,	,000.00				BID	METH	OD:	S	ealed I	Bids	
PERFORMAN SECURITY:	CE	\$100,	,000.00				SAI	LE TYPI	E:	Ι	.ump S	um	
EXPIRATION	DATE:	Octol	ber 31, 2007				ALI	LOCAT	ION:	E	Export I	Restricte	ed
BID DEPOSIT:		\$98,100.00 or Bid Bond. Said deposit shall constitute an opening bid at the appraised price.											
HARVEST ME	THOD:	Unit #1 - shovel only, tracked skidding equipment will also be allowed only on designated skid trails. No harvest activities will be allowed from December 1 to Februa 28. Unit #2 - cable only with use of feller-buncher allowed on cable portion and all ground methods on the remainder of the unit as shown on the timber sale map. Rubber tired skidders are not allowed in Unit #1. In Unit #2, use of rubber tired skidders is restricted from November 1 to June 30, and use of a feller-buncher in the cable portion of the unit is restricted from December 1 to February 28. Falling and Yarding will not permitted from December 1 to February 28 unless authorized in writing by the Contrac Administrator in Unit #1							o February nd all Rubber rs is e portion will not be				
ROADS:		9.94 stations of required construction. 47.63 stations of optional construction. 21.12 stations of required pre-haul maintenance and 31.68 stations of optional pre-haul maintenance. Purchaser maintenance on all roads used. Rock hauling will not be allowed from November 1 to April 30. See road plan for rock source information. Road construction will not be permitted from November 1 to April 30 unless authorized in writing by the Contract Administrator. No road construction equipment will be allowed on the PT-Q-3800 from stations 0+00 to 10+83 on weekends or State recognized holidays. The hauling of forest products will not be permitted from December 1 to February 28 unless authorized in writing by the Contract Administrator in Unit #1.							ul be allowed d zed in e allowed ed 1 to				
ACREAGE DE CRUISE METH		Units #1 err	ON were travers ror of closure le with a BA	e is 1:45	55 and	Unit #2	2 is 1:	101. Uni	ts wei				
FEES:		Resor timbe Servi haule	Purchaser must pay \$2,707.92 (which includes \$506.18 for right of way timber), to Pope Resources for a road use permit - payment must be made within 30 days of signing timber sale contract. Purchaser must enter into a Road Use Permit with the US Forest Service at a cost of \$529.20, plus \$0.64/mbf for timber hauled and \$0.16/cuyd for rock hauled. \$43,000.00 is due on day of sale. \$9.00 per MBF is due upon removal. These ar in addition to the bid price.							ning S Forest for rock			
SPECIAL REM	IARKS:	regard juncti viewi purch	of Port Town ding protecti ion is not aut ing period an naser will nee #1 only.	on of th horized d after t	is feat . The g the sale	ure. Us gate on e is sole	se of t the P' d the §	he PT-Q T-Q-3700 gate will	-3000) will be loo) nortl be ui cked a	h of the nlocked and the	PT-Q-3 during success	3700 the sful





AGREEMENT NO: 30-077419

AUCTION:	June 20, 2006 starting at 10:00 a.m., COUNTY: King South Puget Sound Region Office, Enumclaw, WA							
SALE LOCATION:	ale located approximately 14 miles northeast of Enumclaw.							
PRODUCTS SOLD AND SALE AREA:	All timber as described in Schedules A, B and D bounded by orange or pink flashers, blue special management unit boundary tags, the 5410-3, 5410-3B, 5410-2, 5410-2B and 5410-2D Roads and logged areas in Units #1; all timber as described in Schedules A, B and D bounded by orange or pink flashers and blue special management unit boundary tags in Unit #2; and all timber bounded by orange right of way tags, except Timber within Right of Way boundaries or roads the Purchaser chooses not to construct shall be thinned according to Schedules A, B and D, not clear cut on part(s) of Sections 28, 29, 30, 31 and 32 all in Township 21 North, Range 8 East, W.M., containing 575 acres, more or less.							

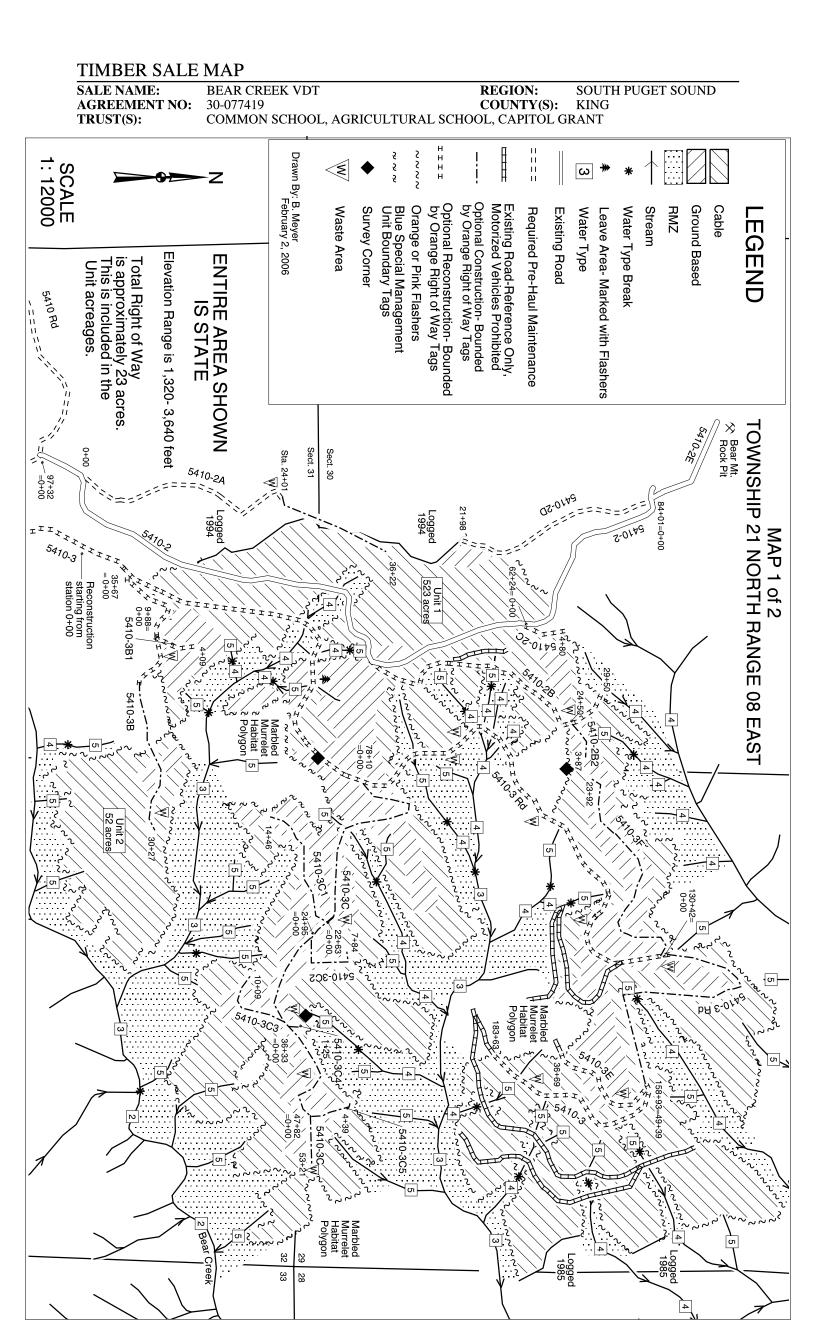
Species	Avg F DBH Co		Total Tons	Price \$/Ton	1P	2P	M 3P	IBF b SM	y Grade 1S	e 2S	3S	4S	UT	
Hemlock Douglas fir Noble fir Red alder Silver fir Cottonwood Sale Total	11.7 13.2 11 11.4 10.9 14	9 3,941 9 2,395 710 608 75 4 7,733	30,649 16,104 8,246 4,845 474 30	\$5.00 \$29.42 \$5.00 \$11.00 \$5.00 \$11.00						561	2,518 1,238 345 153 54	862 372 307 452 21 4		
MINIMUM BI	D:	\$29.42/ton	(est. valu	e \$707,000.00) BID	METI	HOD:		Sealed	Bids				
PERFORMANCE SECURITY: \$100,000.00				SAL	SALE TYPE: Tonnage Scale									
EXPIRATION	DATE:	October 31, 2008			ALI	ALLOCATION: Expo			Export	port Restricted				
BIDDABLE SP	PECIES:	Douglas fir	Douglas fir											
BID DEPOSIT	\$70,700.00 or Bid Bond. Said deposit shall constitute an opening bid at the appraised price.													
HARVEST METHOD:		Ground based yarding on slopes less than 36 percent. Cable yarding with clamping slack pulling carriage on slopes greater than 35 percent.												
ROADS:		173.38 stations of optional construction. 224.25 stations of optional reconstruction. 206.58 stations of required pre-haul maintenance. 152.57 stations of deactivation and 40.72 stations of abandonment of optional construction, if built. Purchaser maintenance on all roads except the Weyerhaeuser Mainline and the 5400 Road. Designated maintenance on the Weyerhaeuser Mainline and the 5400 Road. If permission is granted to operate between November 1 and May 31, the purchaser shall be required to maintain all haul roads, including those listed as designated maintainer roads per Road Plan clause 1.5-1. Road construction will not be permitted from November 1 to May 31 unless authorized in writing by the Contract Administrator, nor at all on weekends or state recognized holidays. If permission is granted to perform road work between November 1 and May 31, the purchaser may be required to provide a "Closed Season Plan" to include further protection of water, soil, roads and other forest assets.												
ACREAGE DE CRUISE METI		NATION Acreage was determined by photo call. Units were cruised using a variable plot sample with a BAF of 54.45. Units #1 and #2 were cruised using a plot spacing of 660 x 330 feet. Purchaser select clearcuts were cruised randomly spaced. Corridors were cruised by using the average net volume per acre. Right of way for reconstruction was cruised using a BAF of 40. Right of way for new construction was cruised using a BAF of 54.45.												
FEES:		\$80,000.00 addition to t	1.52 per to	per ton is due upon removal. These are in										
SPECIAL REN	IARKS:	permitted fr	om one h	yarding, road c our before sun ter sunset from	rise to tw	o hours	s after	sunri	se and o	one ho	ur befor			

TIMBER NOTICE OF SALE

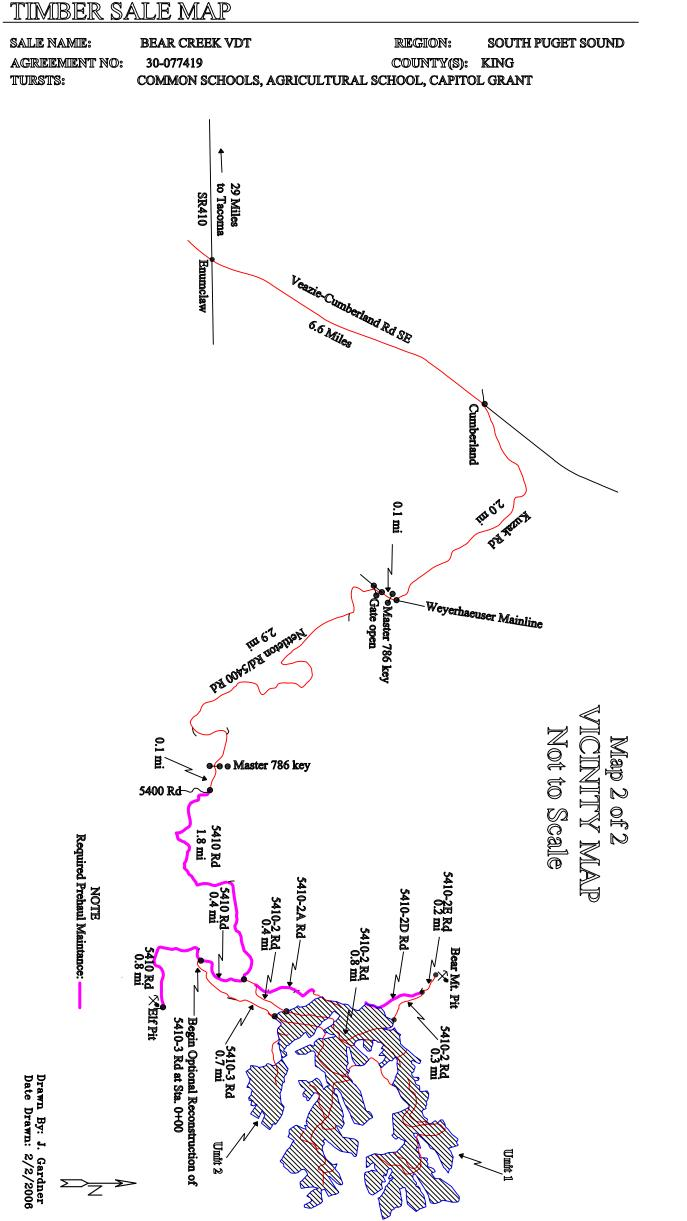
This sale is on lands certified under the Sustainable Forestry Initiative[®] program. www.aboutsfi.org



Activity Period during the Marbled Murrelet's Critical Nesting Season. Purchaser is responsible to King County for road maintenance on the Kuzak Road.



TIMBER SALE MAP



TIMBER NOTICE OF SALE SALE NAME: SIMON POLE

AGREEMENT NO: 30-078583

WASHINGTON STATE DEPARTMENT OF Natural Resources

AUCTION:	June 20, 2006 starting at 10:00 a.m., COUNTY: Kitsap South Puget Sound Region Office, Enumclaw, WA
SALE LOCATION:	Sale located approximately 12 miles northeast of Belfair.
PRODUCTS SOLD AND SALE AREA:	Approximately 2,437 Purchaser select Douglas-fir poles and approximately 260 Purchaser select western red cedar poles bounded by white timber sale boundary tags and flashers in Units #1 and #2; all timber bounded by orange Right of Way Boundary tags and flashers; all timber in designated skid trails marked with orange flagging and stakes on part(s) of Sections 8, 9, 10, 15, 16 and 17 all in Township 24 North, Range 1 West,

NON-POLE VOLUMES AND QUALITY:

	Avg Ring	Total			Ν	1BF by	Grade				
Species	DBH Count	MBF	1P	2P	3P	SM	1 S	2S	3S	4S	UT
Douglas fir	20.4	137						94	36	7	
Hemlock	15	24						9	13	2	
White pine	16	5						2	3		
Red alder	13.2	2							1	1	
Red cedar	13.2	2							1	1	
Non-Pole Total		170									

W.M., containing 184 acres, more or less.

POLE DIAMETER DISTRIBUTION:

Species Douglas fir	MBF 712	\$/MBF \$0.00	DGL/PCS 12/365 22/202	DGL/PCS 14/553 24/77	DGL/PCS 16/568	DGL/PCS 18/279	DGL/PCS 20/393
Red cedar Pole Total	23 735	\$0.00	12/167	14/62	16/31		
Sale Total	905						
MINIMUM BID:	\$501,000.00)		BID N	AETHOD:	Sealed Bid	ls
PERFORMANCE SECURITY:	\$100,000.00)		SALF	с түре:	Lump Sun	1
EXPIRATION DATE:	October 31,	2007		ALLO	OCATION:	Export Res	stricted

BID DEPOSIT: \$50,100.00 or Bid Bond. Said deposit shall constitute an opening bid at the appraised price.

- **HARVEST METHOD:** Ground based equipment. Mechanized felling and/or hand felling. Yarding may be restricted during wet weather conditions if excessive rutting occurs in the opinion of the Contract Administrator. Designated skid trails must be used where marked. Falling, yarding or hauling of forest products shall not be permitted weekdays from 7 p.m. to 7 a.m., nor at all on weekends of state recognized holidays, without prior written approval from the Contract Administrator. No equipment, yarding, loading or decking on GM-1 or GM-3 Roads. Falling or yarding timber, operating road construction equipment or hauling rock or forest products in Unit #2 will not be permitted from April 1 through August 31 from one hour before sunsite to two hours after sunsise and one hour before sunset to one hour after sunset, due to nesting season for Marbled Murrelets.
- **ROADS:** 36.61 stations of required construction. 3.77 stations of optional construction. Road construction will not be permitted from October 1 to April 30 unless authorized in writing by the Contract Administrator, nor at all on weekends or state recognized holidays. The hauling of forest products will not be permitted from October 1 to April 30 unless authorized in writing by the Contract Administrator, nor at all on weekends or state recognized holidays.

ACREAGE DETERMINATION

CRUISE METHOD: Acreages were determined by photo call. Poles in this sale were cruised using 1/10th acre plot method with an expansion factor of 15.32 in Unit #1 and 16.08 in Unit #2. Poles on plots were marked with red paint.

FEES: \$11,991.25 is due on day of sale. \$9.00 per MBF is due upon removal. These are in addition to the bid price.



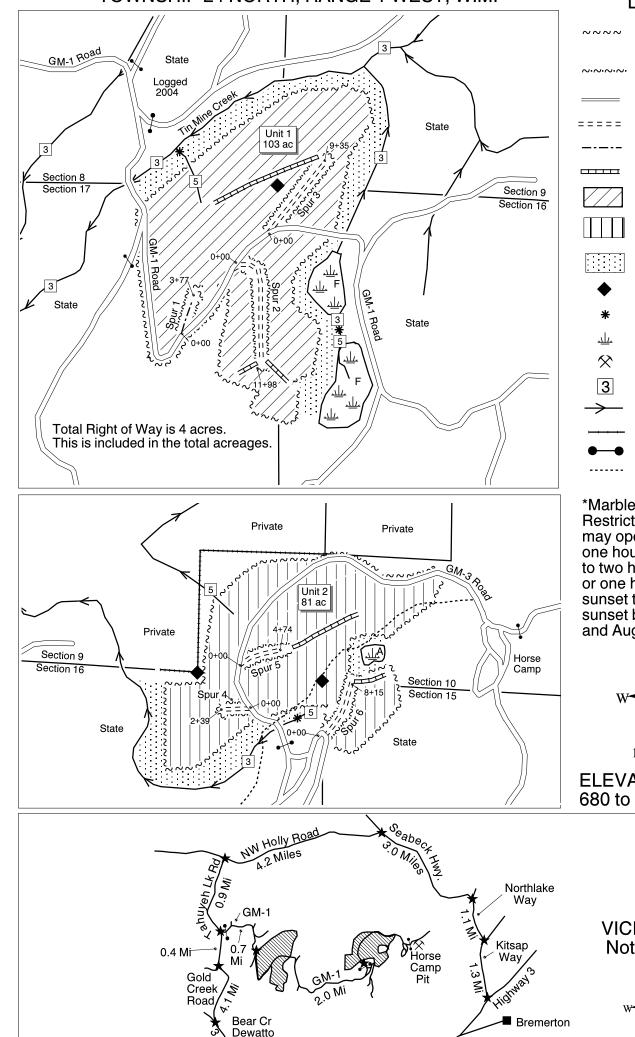
TIMBER NOTICE OF SALE

SPECIAL REMARKS: Gate #201 (GM-1 gate) and gate #206 (GM-3 gate) are locked. The combination for purchasers review period is 8583. After the sale is sold, purchaser is required to check out specific CJ lock series key to use during the contract period. The GM-1 Mainline Gate (#201) must be kept closed at all times.

TIMBER SALE MAP

	671 (A) (B A) (B
SALE NAME:	SIMON POLE
AGREEMENT NO:	30-078583
TRUST(S):	FOREST BOARD TRANSFER
TRUST(S):	FOREST BOARD TRANSFER

TOWNSHIP 24 NORTH, RANGE 1 WEST, W.M.



LEGEND White Timber Sale **Boundary Tags** Orange Right of Way Boundary Tags **Existing Road Required Construction Optional Construction** Designated Skid Trail Sale Area Sale Area with Marbled Murrelet Timing Restrictions* RMZ/WMZ Survey Corner Water Type Break Wetland Rock Pit Water Type Stream **Private Fence**

SOUTH PUGET SOUND REGION

KISTAP

REGION: COUNTY(S):

> Gate: Combo 8583 **Beaver Pond Trail**

*Marbled Murrelet Timing Restriction: No equipment may operate from one hour before sunrise to two hours after sunrise or one hour before sunset to one hour after sunset between April 1 and August 31.



To Tacom

27 Miles

1'' = 1000' **ELEVATION RANGE:** 680 to 1300 feet VICINITY MAP Not to Scale Dewatto Road 2 Gorst HWY Highway Highway 16 3.3 Mi Belfa 8 Miles

A. Mainwaring Drawn By: January 30, 2006 Date:

Belfair

SALE NAME: WATTLEY

WASHINGTON STATE DEPARTMENT OF Natural Resources

AGREEMENT NO: 30-077264

AUCTION:	June 20, 2006 starting at 10:00 a.m., Southeast Region Office, Ellensburg, WA	COUNTY: Kittitas
	~ · · · · · · · ·	

SALE LOCATION: Sale located approximately 15 miles northwest of Ellensburg WA

PRODUCTS SOLD

AND SALE AREA: All live standing timber NOT marked with blue paint bounded by white sale boundary tags on Unit #1 and all timber bounded by orange right of way tags on part(s) of Sections 18 all in Township 18 North, Range 17 East, W.M., containing 166 acres, more or less.

ESTIMATED SALE VOLUMES AND QUALITY:

at the landings.

Succier	Avg R	•		Price	#1	#2	M #3	BF by Gra #4		#6	
Species Douglas fir Ponderosa pine Sale Total	DBH Co 11.1 11.7	ount MBF 11 835 117 952	Tons 5,814 708 6,522		#1	#2 78	#5 468 61	#4 307 56	#5	#0	
MINIMUM BI	D:	\$40.55/ton	(est. valu	e \$269,000	0.00) BI	D METI	HOD:	Sealed I	Bids		
PERFORMAN SECURITY:	CE	\$53,800.00			SA	LE TYI	PE:	Tonnage	e Scale		
EXPIRATION	DATE:	September	30, 2007		AI	LLOCA	FION:	Export l	Restricted	t	
BIDDABLE SP	PECIES:	Bidding to	be allowe	d on all spe	ecies combi	ned.					
BID DEPOSIT	:	\$26,900.00 price.	or Bid Bo	ond. Said d	leposit shal	l constitu	ite an ope	ening bid a	at the app	raised	
HARVEST ME	CTHOD:	Yarding wi the Contrac	Rubber tired skidder or tractor no larger than a D-6 cat or equivalent. Falling and Yarding will not be permitted from November 1 to May 1 unless authorized in writing by the Contract Administrator in order to protect the soil from compaction and the water quality from degradation due to wet weather conditions and because of winter elk feeding.								
ROADS:		maintenance construction writing by the from damage hauling of the authorized	65.65 stations of required reconstruction. 116.30 stations of required pre-haul maintenance. Prospective purchaser should review the road plan in detail. Road construction will not be permitted from November 1 to May 1 unless authorized in writing by the Contract Administrator in order to protect the road surface and subgrade from damage due to wet weather conditions and because of winter elk feeding. The hauling of forest products will not be permitted from November 1 to May 1 unless authorized in writing by the Contract Administrator in order to protect the road surface and subgrade from damage due to wet weather conditions and because of winter elk feeding.								
ACREAGE DE CRUISE METI		NATION Acres were using 16' lo		ed using a	GPS. Cruis	se was do	one using	a variable	plot met	hod and	
FEES:		\$12,600.00 addition to			e. \$1.31 per	ton is du	ie upon re	emoval. T	These are	in	
SPECIAL REM	IARKS:	The gate or There is no									

Page 1 of 1

TIMBER SALE MAP

pasture

are

Ra

Rn

September 20, 2005 Wattley Sale Name: **Region:** Southeast Agreement Number: 30-077264 County(s): Kittitas Trust(s): Common School Township 18 North, Range 17 East, W.M. 1500 M. -8 12 M-1540 112 II.2 Y C Unit 1 166 Acrès 1540 Ĩ7 18 5 13 ---- Timber Sale Boundary Existing Road - Required Reconstruction = = = Required Prehaul ⋪ + Fence ELZ Ñ 1:12,000 1,770 Feet 1,180 19 (31) Taneum Rd Thorp VICINITY MAP Gate Ro ins Thorp Rd (10) leter Canyon Rd Goodwin Exit Rd Passmore Rd Watt Sisters 101 Sale Area Clarke Rd Wade Rd McManamy Ro 5.8 m

.6 mi

Thorp

Cove

Road

R

Killmore

Hunter Rd

R

Killmore

Canyon

Robinson

Ellensburg > Miles

Highwa,

1

Rd

Faust

0,

SALE NAME: SCRAMBLIN				AGREEMENT NO: 3						
AUCTION:				06 starting at 10 aegion Office, E	10:00 a.m., COUNTY: Kittitas , Ellensburg, WA					
SALE LOCAT	ION:	Sale	e located	l approximately	20 miles north	east of El	lensburg,	WA		
PRODUCTS S AND SALE AF		pair abo sale Uni 14,	nt and gr ve the g bounda t #7, and	anding Douglas reater than 25 in round and all gr ry tags on Unit d all timber bou 24 all in Townsl s.	ches in circum and fir NOT m #1, Unit #2, Un nded by orange	ference m arked wit nit 2A, Ur right of v	easured of h red pain hit #3, Ur way tags	outside th nt bounde nit #4, Un on part(s)	e bark 12 ed by whi it #5, Un of Sect	inches te timber t #6 and tons 10,
ESTIMATED S	SALE	VOLUN	MES AI	ND QUALITY:	:					
	Avg	Ring	Total	Total			М	BF by Gi	ade	
Species	DBH	Count	MBF	\$/MBF	#1	#2	#3	#4	#5	#6
Grand fir	12.6		1,605	\$226.00		384	776	302		143
Ponderosa pine	13.3		1,111	\$182.50			123	153	636	199
Douglas fir	10.7	9	795	\$330.00		240	318	65		97
Larch	12.2		38	\$330.00		10	12	14		2

MINIMUM BID:	\$330/MBF (est. value \$840,000.00)	BID METHOD: Sealed Bids	
PERFORMANCE SECURITY:	\$100,000.00	SALE TYPE:	MBF Scale
EXPIRATION DATE:	September 30, 2007	ALLOCATION:	Export Restricted

BIDDABLE SPECIES: Larch, Douglas fir combined

3,549

Sale Total

BID DEPOSIT: \$84,000.00 or Bid Bond. Said deposit shall constitute an opening bid at the appraised price.

HARVEST METHOD: Rubber tired skidder or tractor no larger than a D-6 cat or equivalent. Falling and Yarding will not be permitted from November 1 to May 1 unless authorized in writing by the Contract Administrator in order to protect the soil from compaction and the water quality from degradation due to wet weather conditions.

ROADS: 30.45 stations of required construction. 44.25 stations of required reconstruction. 231.50 stations of pre-haul maintenance. 4.00 stations of abandonment. Prospective purchasers should review the road plan in detail. Purchaser must install a temporary bridge (see Clause 8.3-1). Purchaser must apply 60 cubic yards of rock which is available at no cost from an existing pit in the NW 1/4 NE 1/4 Section 26, Township 20 North, Range 19 East. Road construction will not be permitted from November 1 to May 1 unless authorized in writing by the Contract Administrator in order to protect the road surface and subgrade from damage due to wet weather conditions. The hauling of forest products will not be permitted from November 1 to May 1 unless authorized in writing by the Contract Administrator in order to protect the road surface and subgrade from damage due to wet weather conditions. The hauling of forest products will not be permitted from November 1 to May 1 unless authorized in writing by the Contract Administrator in order to protect the road surface and subgrade from damage due to wet weather conditions.

ACREAGE DETERMINATION

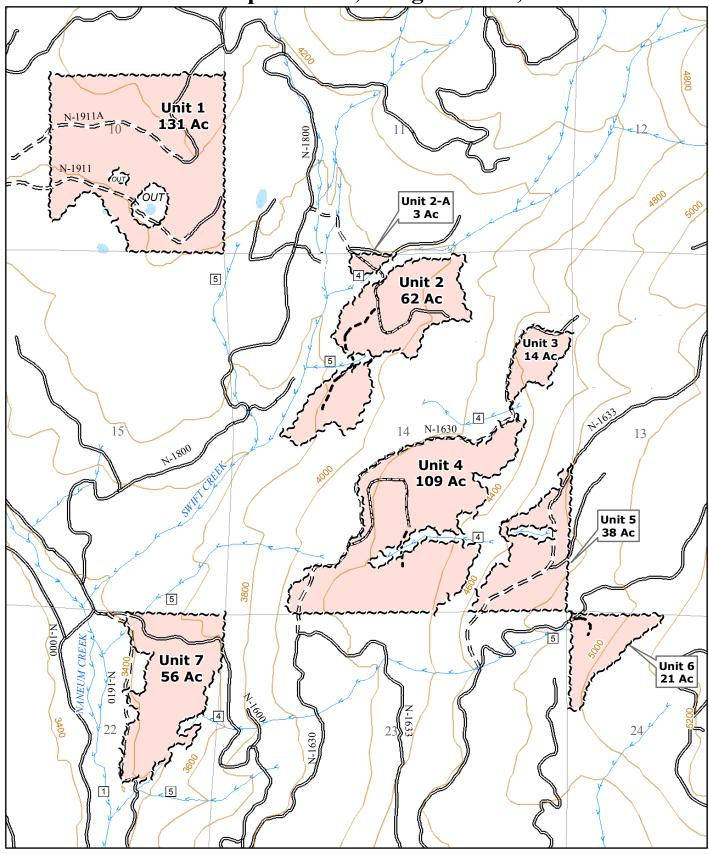
CRUISE METHOD: Acres were determined using a GPS. Cruise was done using a variable plot method and using 16 foot log grades.

- **FEES:** \$47,000.00 is due on day of sale. \$9.00 per MBF is due upon removal. These are in addition to the bid price.
- **SPECIAL REMARKS:** This sale is located behind two locked gates. Contact the SE Region Office for information on how to access the gates. Access during the winter months may required a snow machine. Overall, this sale contains a high percentage of small diameter grand fir and Douglas-fir. There is a high potential to manufacture a significant amount of hewsaw material from these two species. There is also a substantial amount of grand fir that is dead or dying. Slopes are relatively gentle and the entire sale will be logged using ground-based equipment. All utility logs (as defined in Clause L-040) on all units shall be felled, yarded to the landing, and decked or hauled from the sale area. All utility loads removed from the sale area must first be approved by the Contract Administrator. On the day of the sale Purchaser shall pay a lump sum of \$1,000.00 for the utility wood.

TIMBER SALE MAP

Sale Name:ScramblinRegion:SoutheastAgreement Number:03-077265County:KittitasTrust:Common SchoolCounty:Kittitas

Township 20 North, Range 19 East, W.M.



4.47.000	
1:17,000	

1.17,00	0				
0	1,000	2,000	4,000	6,000 Feet	
				∼~~~ Timber Sale Boundary	
				Required Construction-ROW Posted	
				Required Reconstruction-ROW Posted	
(†)				= = = Prehaul Maintenance	
				Existing Road	
Ν				RoadPatch	

VICINITY MAP

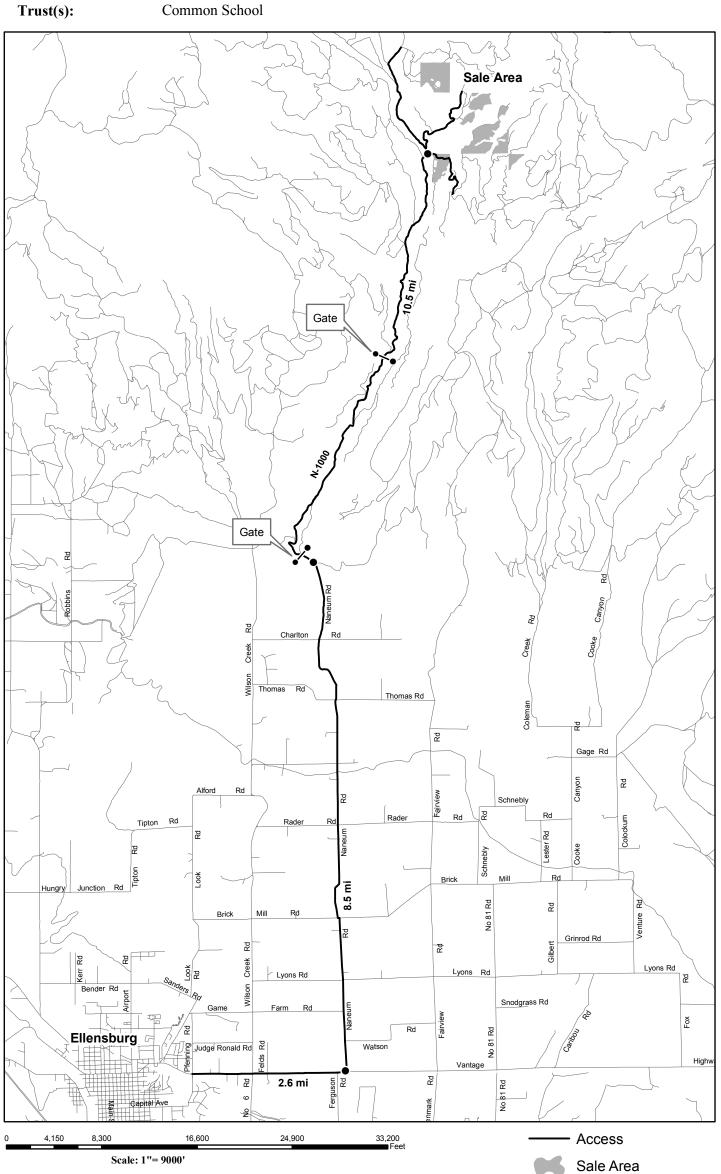
Agreement Number: 30-077265

Scramblin

Sale Name:

January 3, 2005

Region:SoutheastCounty:Kittitas



N

WASHINGTON STATE DEPARTMENT OF Natural Resources

AGREEMENT NO: 30-078314

AUCTION:	June 20, 2006 starting at 10:00 a.m., Southeast Region Office, Ellensburg, WA	COUNTY:	Klickitat
SALE LOCATION:	Sale located approximately 14 miles northwest of	of Goldendale,	WA

PRODUCTS SOLD

AND SALE AREA: All live standing timber NOT marked with orange paint bounded by white timber sale boundary tags on Unit #1 and Unit #2 on part(s) of Sections 36 all in Township 6 North, Range 14 East, W.M., containing 468 acres, more or less.

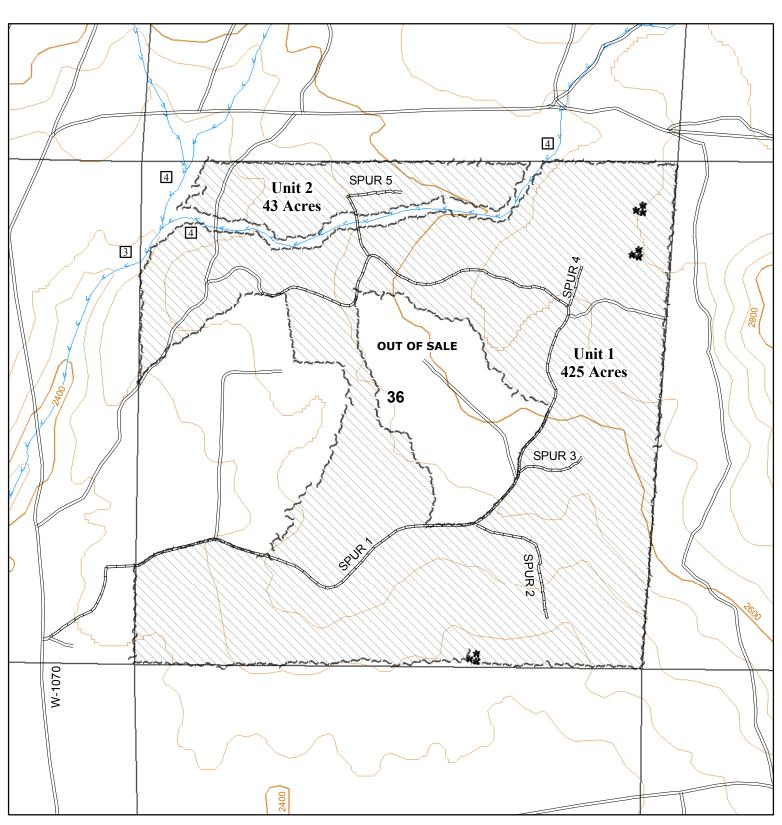
ESTIMATED SALE VOLUMES AND QUALITY:

Species	Avg R DBH Co	-	Total MBF		#1	#2	MI #3	BF by Gi #4	ade #5	#6
Douglas fir Ponderosa pine Grand fir Sale Total	14.1 13.3 10	8	937 606 5 1,548		<i>T</i> 1	348	500 2	73 290 3	99 286	30
MINIMUM BI	D:	\$391	,000.00			Bl	D METH	HOD:	Sealed I	Bids
PERFORMAN SECURITY:	CE	\$78, [:]	200.00			SA	LE TYP	Ϋ́E:	Lump S	um
EXPIRATION	DATE:	Aug	ust 31, 200	7		A	LLOCAT	TION:	Export I	Restricted
BID DEPOSIT	:	\$39, price		Bid Bond. S	aid dep	osit shal	l constitu	te an ope	ening bid a	t the appraised
HARVEST ME	VEST METHOD: Ground based equipment no greater than 34,000 pounds. Falling and Yarding will permitted from November 1 to March 31 unless authorized in writing by the Contra Administrator in order to protect the soil from compaction and the water quality from degradation due to wet weather conditions.							y the Contract		
ROADS:		the r Marc the r of fo	156.20 stations of required pre-haul maintenance. Prospective purchasers should review the road plan in detail. Road construction will not be permitted from November 1 to March 31 unless authorized in writing by the Contract Administrator in order to protect the road surface and subgrade from damage due to wet weather conditions. The hauling of forest products will not be permitted from November 1 to March 31 unless authorized in writing by the Contract the road surface and subgrade from damage due to protect the road surface and subgrade from November 1 to March 31 unless authorized in writing by the Contract Administrator in order to protect the road surface and subgrade from damage due to wet weather conditions.							lovember 1 to n order to protect ons. The hauling unless authorized
ACREAGE DE CRUISE METI		Acre			ng a GP	S. Crui	se was do	ne using	a variable	plot method and
FEES:			500.00 is c tion to the	•	f sale. \$	9.00 per	• MBF is o	due upon	removal.	These are in
SPECIAL REM	IARKS:									or information on ave a 50-foot no-

how to access the gate. Designated nests for Western Gray Squirrels have a 50-foot noentry buffer (marked with blue Special Management tags). These nests have a timing restriction that is defined as no noisy activity within 350 feet during either February 1 -April 30 or June 1 - September 15, Purchaser's choice. Slash will be left where felling occurred or removed from landings and dispersed throughout the unit.

TIMBER SALE MAP

Sale Name: Brownie Points Agreement Number: 78314 Trust: Common School January 20, 2006Region:SoutheastCounty:Klickitat



Township 6 North, Range 14 East, W.M.

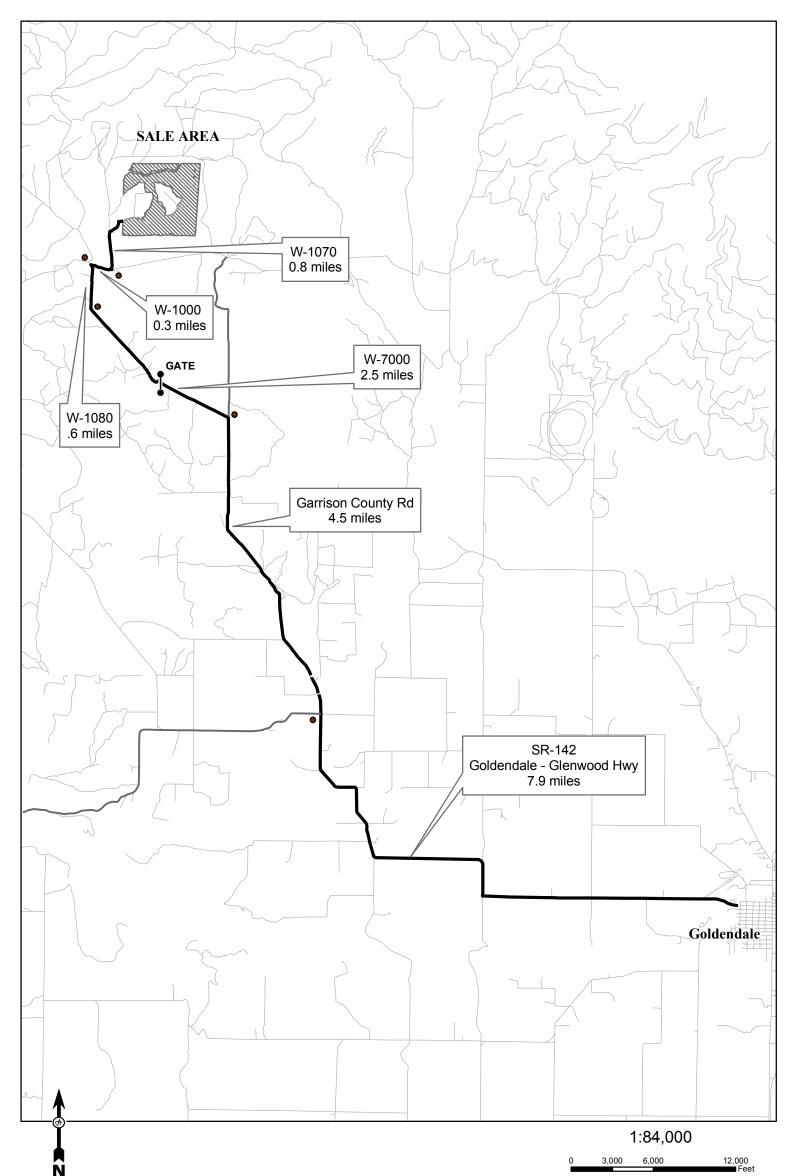
Contour Interval 40 Feet Elevation: 2,435 - 2,690 Feet

1:12,0	00					
0	700	1,400	2,800	4,200 Feet	<u> </u>	Timber Sale Boundary
						Existing Road
						Pre-haul Maintenance
•					>	Stream
T					**	Special Management Zone
I					•••	Out of Sale Area
Ň		\\Snarf\southeast\ts\sale	maps\brownie_points\TSMap.mxd			

VICINITY MAP

Sale Name: Brownie Points Agreement Number: 78314

Trust: Common School **Region:** Southeast **County:** Klickitat



3,000 6,000

SALE NAME: SOUTH RIM

AGREEMENT NO: 30-077849

WASHINGTON STATE DEPARTMENT OF Natural Resources

AUCTION:	June 20, 2006 starting at 10:00 a.m., Northeast Region Office, Colville, WA	COUNTY:	Okanogan
SALE LOCATION:	Sale located approximately 12 miles north of Co	onconully, WA	L

PRODUCTS SOLD AND SALE AREA:

All green Douglas fir, subalpine fir, lodgepole pine not banded with orange paint; all green western larch less than 32 inches at breast height not banded with orange paint; and all Engelmann spruce not banded with orange paint in Units #1, #2, and #3 all bounded by white timber sale boundary tags, red ribbon, and yellow ribbon. All green Douglas fir, subalpine fir, lodgepole pine not banded with purple paint; all green western larch less than 32 inches at breast height not banded with purple paint; and all Engelmann spruce not banded with purple paint; and all Engelmann spruce not banded with purple paint; and all Engelmann spruce not banded with purple paint; and all Engelmann spruce not banded with purple paint; and all Engelmann spruce not banded with purple paint in Units #4, #5, and #6 all bounded by white timber sale boundary tags and red ribbon. All timber within road construction clearing limits bounded by right of way boundary tags on part(s) of Sections 6 all in Township 36 North, Range 25 East, Sections 31 all in Township 37 North, Range 25 East, Sections 35 and 36 all in Township 37 North, Range 24 East, W.M., containing 296 acres, more or less.

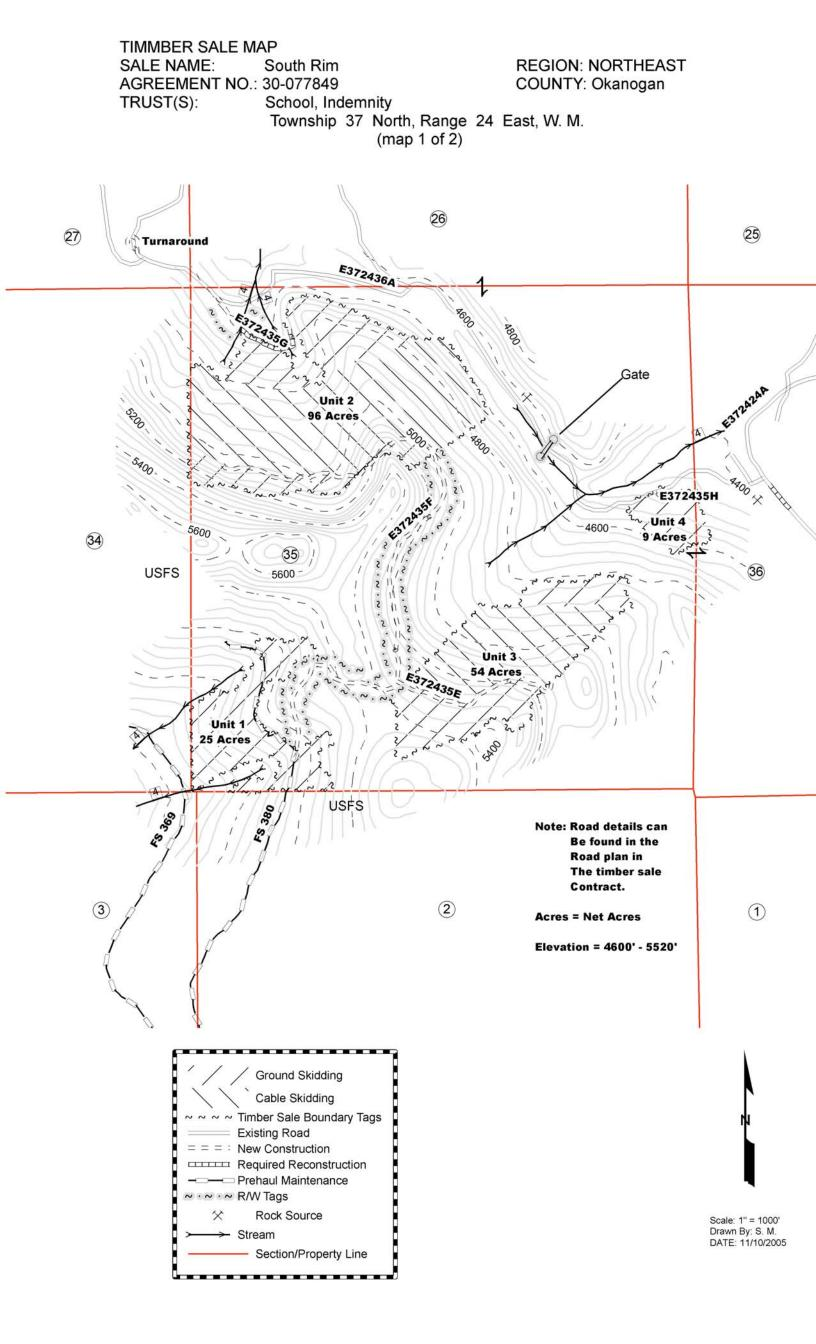
	Avg Ri	ing Total		MBF by Grade						
Species	DBH Cou		#1	#2	#3	#4	#5	#6		
Douglas fir Larch Alpine fir Spruce Lodgepole Sale Total	14.4 13.2 9.7 16.6 8.7	1,360 1,096 946 509 91 4,002	54 61	512 312 81 27	392 229 205 276	402 493 660 206 91				
MINIMUM BII	D:	\$993,000.00		BI	D METH	IOD:	Sealed I	Bids		
PERFORMAN(SECURITY:		\$100,000.00		SA	LE TYP	E:	Lump S	um		
EXPIRATION	DATE:	November 30, 2008		Al	LLOCAT	TION:	Export 1	Restricted		
BID DEPOSIT:		\$99,300.00 or Bid Bo price.	ond. Said der	oosit shal	l constitu	te an ope	ening bid a	at the appraised		
HARVEST ME	HARVEST METHOD: Highlead, Motorized Carriage, Rubber tired skidder, Track skidder and Shovel. Approximately 100 acres required highlead yarding within Units #2 and #3. Falling Yarding will not be permitted from December 1 to July 31 unless authorized in writi by the Contract Administrator in Units #2 and #3 due to spring breakup, Forest Serv. Snow Park restrictions and lynx denning. Falling and yarding will not be permitted March 15 to July 31 unless authorized in writing by the Contract Administrator in Ur #4, #5, and #6 due to spring breakup and lynx denning. Falling and yarding will not permitted from December 1 to April 30 unless authorized in writing by the Contract Administrator in Unit #1 due to spring breakup and Forest Service Snow Park restrictions.									
ROADS:		118.35 stations of req 144.40 stations of pre required. Forest Serv April 1 to avoid confl permitted from Decen Administrator on the 1 Forest Service Snow 1 December 1 to July 3 E372435E and E3724 restrictions and lynx of from March 15 to July the E372436A, E3724 and Turnaround roads products will not be p by the Contract Admi Service Snow Park re- be permitted from Ma Administrator from U hauling of forest prod	-haul mainte ice road #38 icts with win nber 1 to Ap Forest Servic Park restricti 1 unless auth 435F roads du denning. Roa y 31unless au 424A, E3724 s due to sprim permitted from inistrator from strictions and arch 15 to Jul Juli #4, #5, au	nance rec 00 closed iter recree ril 30 unl ce #369 a ons. Roa orized in ue to spri ad constr thorized 35G, E3' ng breaku n Decem n Units # d lynx de y 31 unland #6 due	quired. 2 I to whee ation traf- less author ad constru- writing I ng break uction or in writin 72435H, p and lyn ber 1 to J t2 and #3 nning. T ess author e to spring	4.50 stat led vehic fic. Pre- orized in roads due action wi by the Co up, Fores reconstr g by the E372436 ix dennin fuly 31 u due to sp he haulin rized in v g breaku	ions of roa les from I haul main writing by e to spring Il not be p pontract Ad t Service S uction wil Contract A L, E37243 Ig. The ha nless auth pring brea hg of fores vriting by p and lynx	ad abandonment December 1 to tenance will not be the Contract breakup and ermitted from ministrator on the Snow Park 1 not be permitted Administrator on 36M, E372531H wiling of forest orized in writing kup, Forest t products will not the Contract a denning. The		

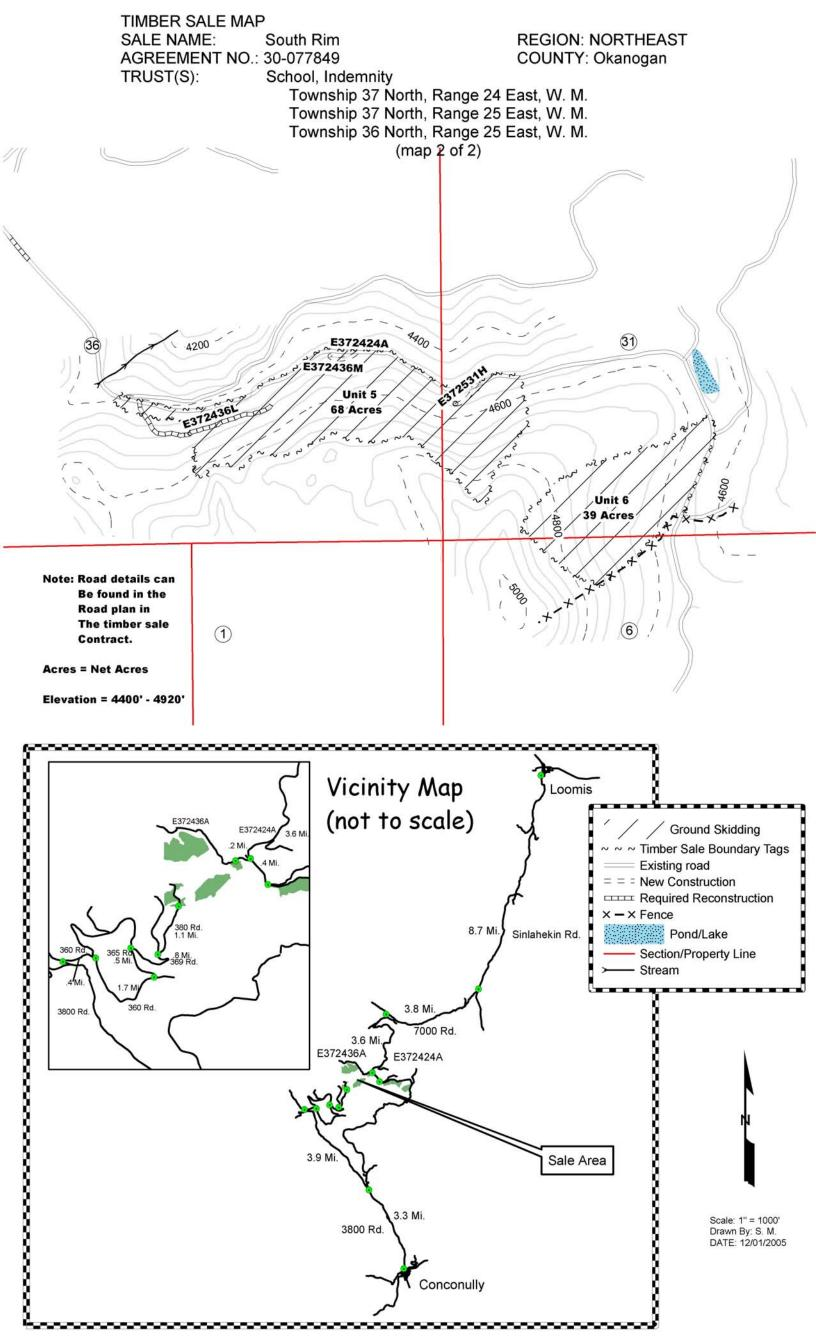


authorized in writing by the Contact Administrator from Unit #1 due to spring breakup and Forest Service Snow Park restrictions.

ACREAGE DETERMINATION

- **CRUISE METHOD:** Acreage determined using GPS methods. Acreage shown above is net harvest acres in harvest units and external right of ways. There are 300 gross acres which includes other existing road right of ways. All species 6.0 17.5 inches dbh cruised to a 4.6 inch dib top. All species 17.6 inches dbh and greater cruised to 40% of dob at 16 feet. The above Grades represent Bureau Grades as #1 for Special Mill and better grades, as #2 for #2 Sawlog, as #3 for #3 Sawlog, as #4 for #4 Sawlog, as #5 for #5 Sawlog, as #6 for #6 Sawlog. 4" to 5" top (all species) represented in #4 Sawlog grade.
- **FEES:** \$50,875.00 is due on day of sale. \$9.00 per MBF is due upon removal. These are in addition to the bid price.
- **SPECIAL REMARKS:** Two locked gates block access to Units #1, #2, and #3. Call Northeast Region Office for access. In addition to the volumes listed above, there is 21 MBF of dead spruce suitable for house logs available for removal. The gate access on the Forest Service #369 road shall be kept locked at all times when operator is not on site working. During the general deer rifle season, this gate shall be locked at all times. Purchaser's agents are prohibited from having hunting firearms in their vehicles behind this gate during the general deer rifle season.





This sale is on lands certified under the Sustainable Forestry Initiative[®] program. www.aboutsfi.org

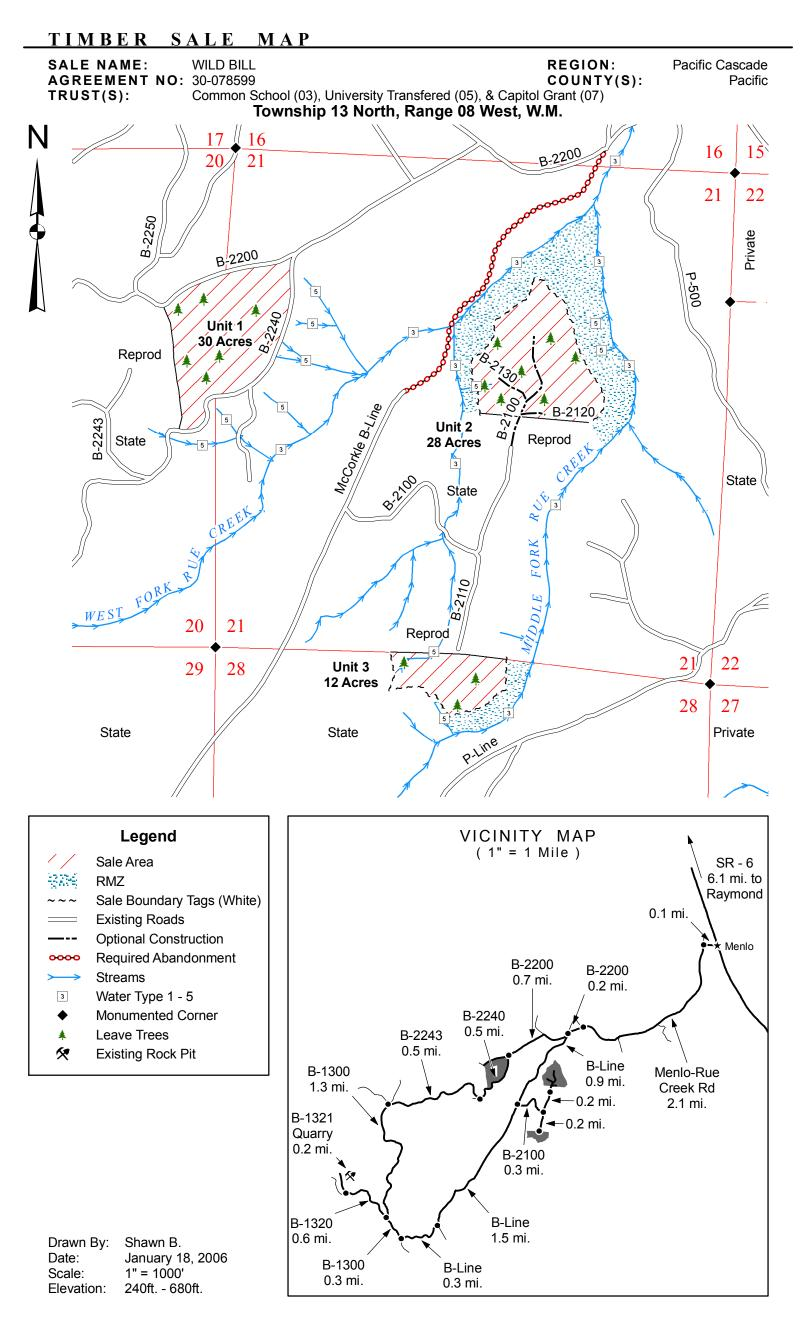
TIMBER NOTICE OF SALE SALE NAME: WILD BILL

AGREEMENT NO: 30-078599

WASHINGTON STATE DEPARTMENT OF Natural Resources

AUCTION:	June 22, 2006 starting at 10:00 a.m., COUNTY: Pacific Pacific Cascade Region Office, Castle Rock, WA
SALE LOCATION:	Sale located approximately 3 miles southwest of Menlo, WA.
PRODUCTS SOLD AND SALE AREA:	All timber, except leave trees tagged out with leave tree area boundary tags, leave trees marked with blue paint, and all down timber existing 3 years prior to the day of sale, bounded by the following: reprod, the B-2200, and B-2240 roads in Unit #1, timber sale boundary tags and reprod in Unit #2 and Unit #3 on part(s) of Sections 16, 20, 21 and 28 all in Township 13 North, Range 8 West, W.M., containing 70 acres, more or less.

Species	Avg F DBH Co		otal 1BF	1P	2P	N 3P	/IBF by SM	Grade 1S	2S	3S	4S	UT
Hemlock Douglas fir Red alder Spruce Sale Total	13.8 17.7 14.4 15.5	9 2, 6 5	741 140 101 74 056		21		51vi	15		1,483 62 46 42	426 11 42 19	
MINIMUM BI	D:	\$615,00	0.00			BII) MET	HOD:	S	Sealed H	Bids	
PERFORMAN SECURITY:	ICE	\$100,00)0.00			SA	LE TYI	PE:	I	Lump S	um	
EXPIRATION	DATE:	Septem	ber 30, 2007			AL	LOCA	FION:	I	Export H	Restrict	ed
BID DEPOSIT	:	\$61,500 price.).00 or Bid Bon	d. Said	deposit	t shall	constitu	ite an o	openii	ng bid a	t the ap	opraised
HARVEST MI	ETHOD:	suspens Contrac yarding	nd Shovel. Sho sion required on et Administrator will not be per Contract Admin	all cable c. See So mitted fr	e settin chedule	gs. La e L for	anding o further	lebris : harve:	shall sting :	be piled specific	as dire ations.	ected by the Shovel
ROADS:		availab W.M. the Pure constru writing	tations of option le at no charge to Any damage to chasers expense ction will not be by the Contract nstruction.	from the any road unless a e permitt	B-132 result uthorized from	1 pit lo ing fro zed by n Sep	ocated is om any l the Cost tember 3	n Sec 3 harves ntract 2 30 to N	30, Tv t oper Admi ⁄Iay 1	wp 13 N ations v nistrato unless	, Rng (vill be 1 r. Road authori	08 W, repaired at d zed in
ACREAGE DI CRUISE MET		Unit ac	res were determ . Harvesting ac									
FEES:).00 is due on d n to the bid pric		e. \$9.0	0 per 1	MBF is	due up	on re	moval.	These	are in
SPECIAL REN	MARKS:	assume State w	naser chooses to s responsibility ith a copy of the atisfactory tailh entity.	for all co e execute	osts ass ed pern	sociate nit(s) o	ed with j or a lette	permit er from	(s). P the p	urchase private e	er must entity in	provide the dicating



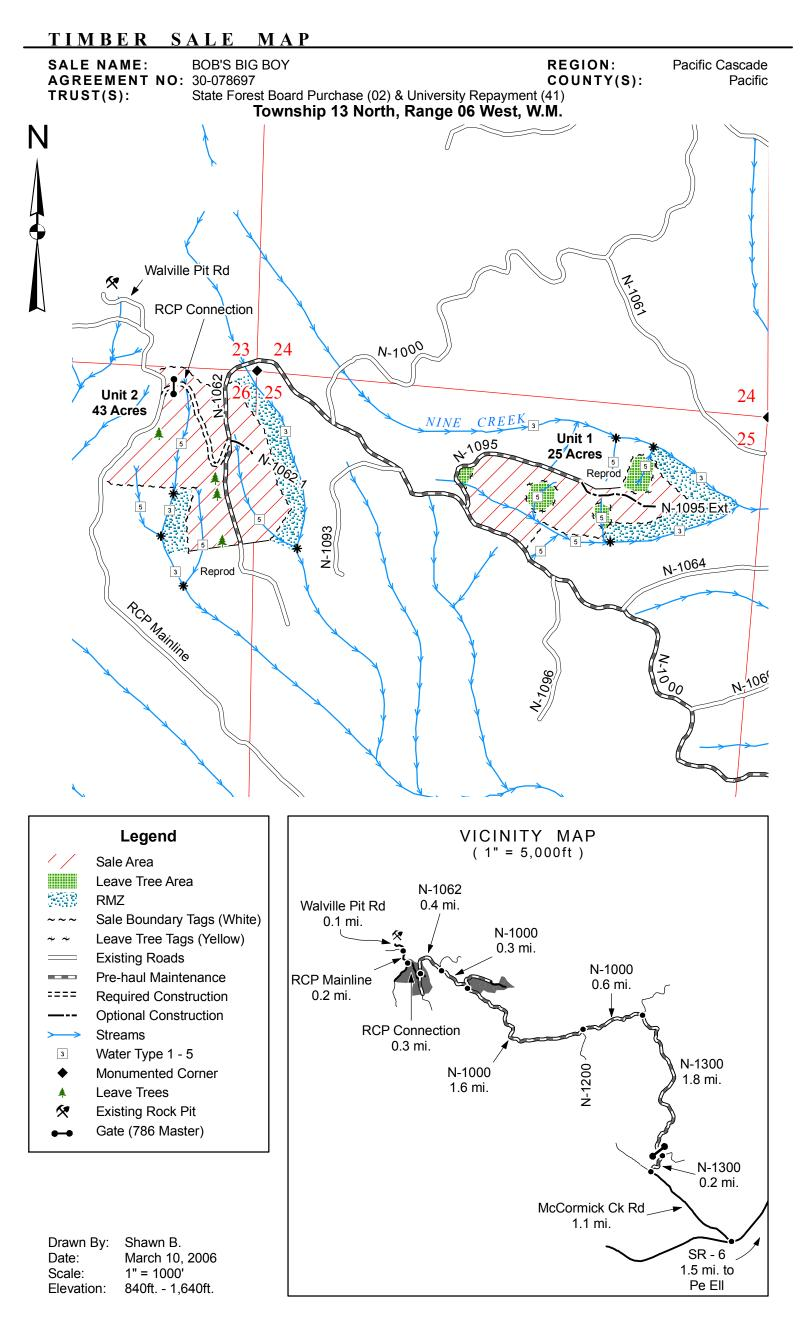
TIMBER NOTICE OF SALE SALE NAME: BOB'S BIG BOY

AGREEMENT NO: 30-078697

WASHINGTON STATE DEPARTMENT OF Natural Resources

AUCTION:	June 22, 2006 starting at 10:00 a.m., COUNTY: Pacific Pacific Cascade Region Office, Castle Rock, WA
SALE LOCATION:	Sale located approximately 7 miles northwest of PeEll, WA
PRODUCTS SOLD AND SALE AREA:	All timber, except snags, stumps, down timber existing two years prior to the day of sale, leave trees tagged out with leave tree area tags and leave trees marked with blue paint, bounded by the following: timber sale boundary tags, reprod, the N-1000 and N-1095 roads in Unit #1; timber sale boundary tags, reprod and the RCP Mainline in Unit #2 on part(s) of Sections 25 and 26 all in Township 13 North, Range 6 West, W.M., containing 68 acres, more or less.

	Avg R	ing	Total				N	/IBF by	Grade				
Species 1	DBH Co		MBF		1P	2P	3P	SM	1 S	2S	3S	4S	UT
Douglas fir	22.6	7	2,603							,970	605	28	
Red alder Hemlock	14 14.4	8	536 65						38	88 33	194 26	216 6	
Sale Total	17.7	0	3,204							55	20	0	
MINIMUM BID	:	\$99(),000.00				BII) MET	HOD:		Sealed I	Bids	
PERFORMANC SECURITY:	E	\$100),000.00				SA	LE TYI	PE:]	Lump S	um	
EXPIRATION I	DATE:	Sept	ember 28,	2007			AL	LOCA	FION:	:]	Export I	Restrict	ed
BID DEPOSIT:		\$99, price	000.00 or e.	Bid Bond	l. Said	deposit	shall	constitu	ite an o	openi	ng bid a	it the ap	opraised
HARVEST MET	THOD:	plan Com auth cable and oper allow will	Cable, Motorized Carriage, Shovel and Track skidder. A detailed felling and yarding plan shall be required prior to any harvest activities and approved in writing by the Contract Administrator. Shovel logging will not be permitted on slopes over 35% unle authorized in writing by the Contract Administrator. Lead end suspension required on cable settings. Intermediate support may be required to prevent soil rutting in Units #1 and #2 off the N-1095 and N-1000 roads. Within shovel logging areas, the shovel operator shall break up concentrations of logging debris greater than 10 feet by 10 feet allow exposure of natural forest soils to ensure proper reforestation. Falling and Yardi will not be permitted from September 30 to May 1 unless authorized in writing by the Contract Administrator.										y the 5% unless uired on all Units #1 ovel y 10 feet to nd Yarding
ROADS:		station pit in 9,49 result auth Sept hault auth	n Sec 23, 7 5 cubic ya lting from orized by	haul mai Fwn 13 N rds of roc any harve the Contr to May 1 est produc vriting by	ntenance , Rng 6 ek to 2 i est oper act Adr unless ets will the Co	ce. Roc W, W. nch mi rations ninistra authori not be pontract	k is a M. P nus sp will b tor. F zed in permit	vailable urchase becificat e repaire Road con writing tted from histrator	at no o r shall ions. ed at th nstruct by the n Septo Hauli	charg manu Any c ne Pur ion w e Con embe	e from t ifacture lamage cchasers vill not t tract Ac r 30 to 1	to any to be perministed where the second se	lville State imately road se unless itted from rator. The inless
ACREAGE DET CRUISE METH		Acre cruis	ON es were de se method and based l	Harvest	ing acti								
FEES:			450.00 is tion to the			.e. \$9.0	0 per 1	MBF is	due up	oon re	emoval.	These	are in
SPECIAL REM	ARKS:	Con		ad. See	vicinity	map fo							RCP ained from



TIMBER NOTICE OF SALE SALE NAME: SOUTH SLOPE VDT

This sale is on lands certified under the Sustainable Forestry Initiative[®] program. www.aboutsfi.org

WASHINGTON STATE DEPARTMENT OF Natural Resources

AGREEMENT NO: 30-077083

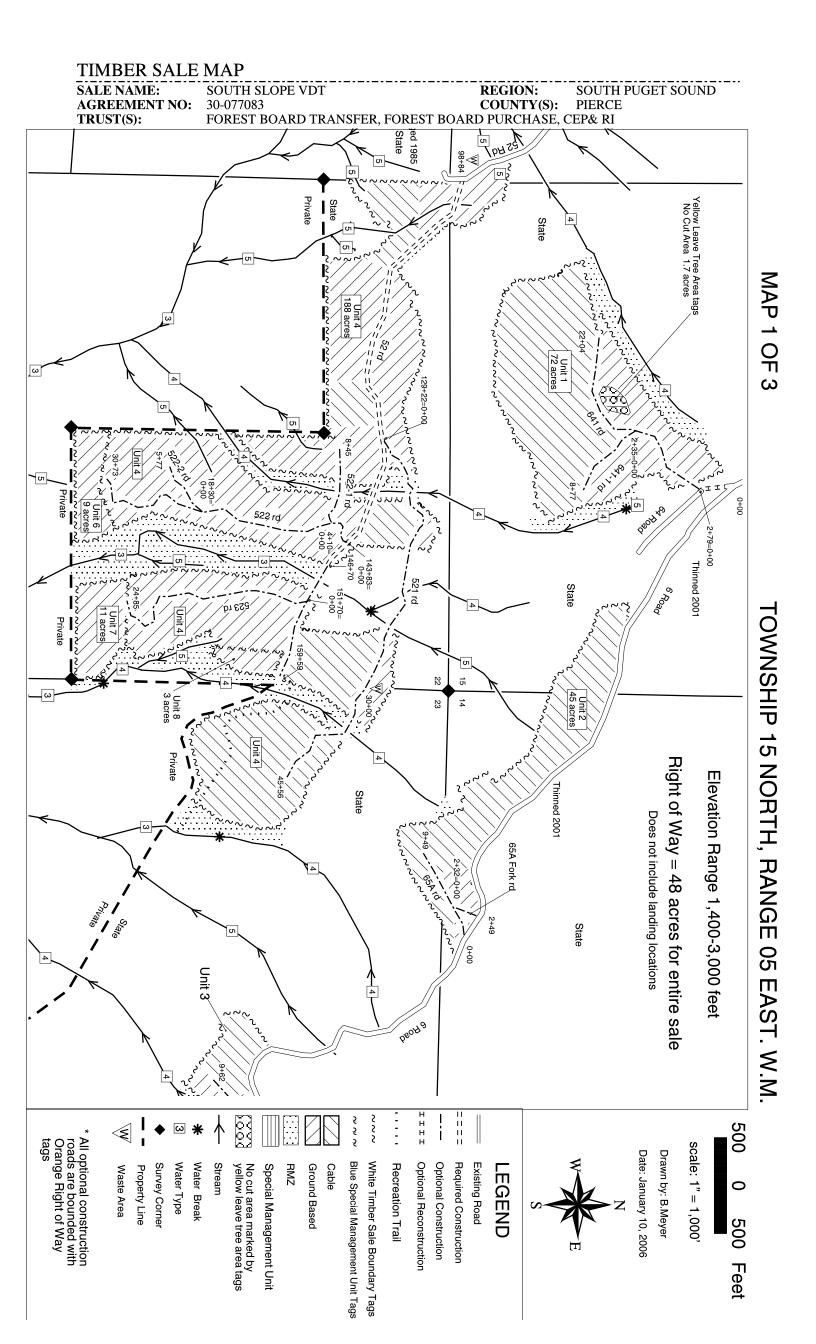
AUCTION:	June 20, 2006 starting at 10:00 a.m., COUNTY: Pierce South Puget Sound Region Office, Enumclaw, WA
SALE LOCATION:	Sale located approximately 8 miles northeast of Elbe.
PRODUCTS SOLD AND SALE AREA:	All timber as described in Schedule B and C bounded by white timber sale boundary tags, except those trees bounded by yellow leave tree area tags in Units #1; all timber as described in Schedule B and C bounded by white timber sale boundary tags and the 6 Road in Unit #2 and #3; all timber as described in Schedule B and C bounded by white timber sale boundary tags, blue special management unit boundary tags and the 52 Road in Unit #4: All timber as described in Schedule B and C bounded by white timber sale boundary tags.

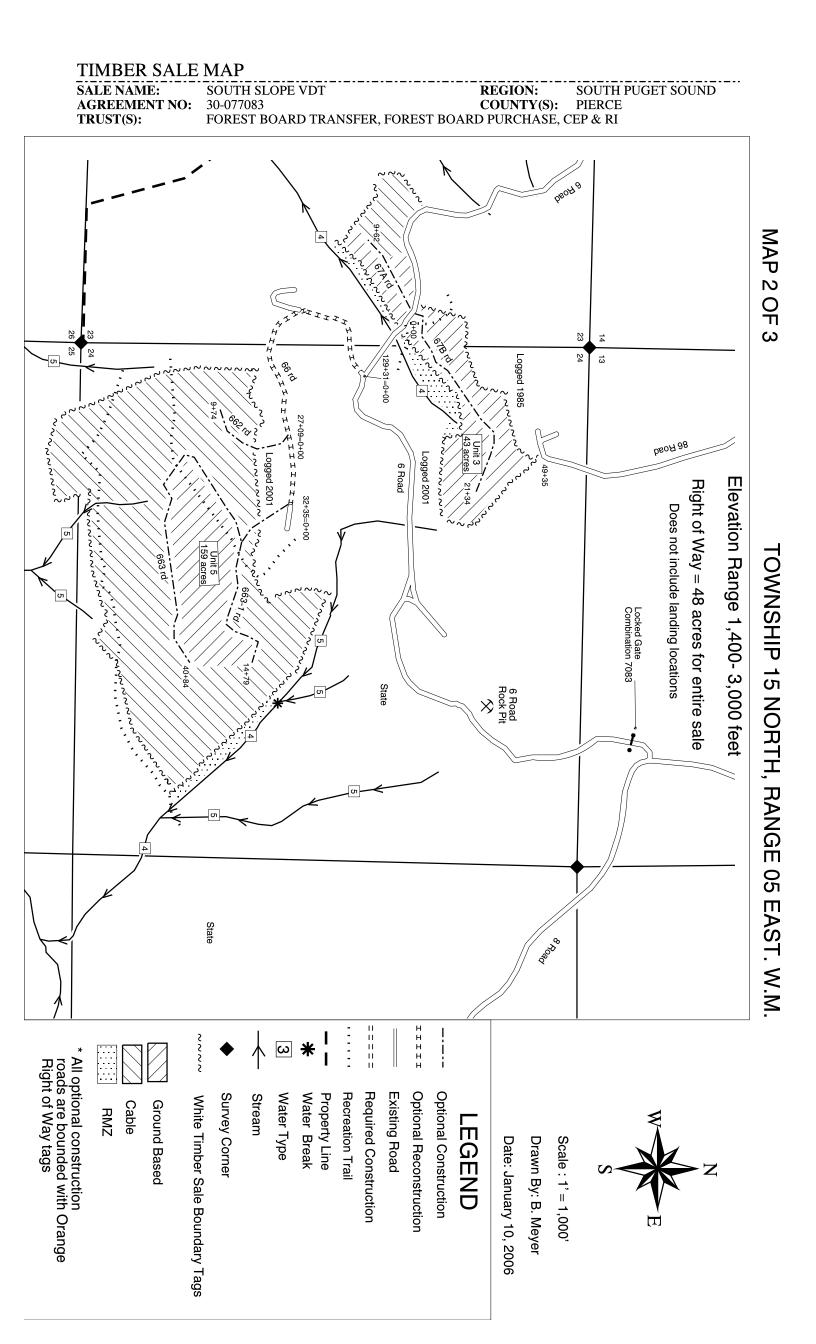
in Unit #4; All timber as described in Schedule B and C bounded by white timber sale boundary tags in Unit #5; all timber as described in Schedule E bounded by white timber sale boundary tags and blue special management unit boundary tags in Units #6, #7 and #8; all timber bounded by orange right of way tags on part(s) of Sections 14, 15, 16, 22, 23, 24 and 25 all in Township 15 North, Range 5 East, W.M., containing 578 acres, more or less.

Avg Species DBH C		MBF by Grade 2P 3P SM 1S 2S 3S 4S UT	Г
Douglas fir17Red alder13Cottonwood25.2Maple14.6Hemlock9.6Red cedar10.4Silver fir22Sale Total	 8 7,854 \$289.65 881 \$136.00 62 \$5.00 50 \$42.00 41 \$58.00 24 \$497.00 4 \$108.00 8,916 	$\begin{array}{cccccccccccccccccccccccccccccccccccc$	
MINIMUM BID:	\$289.65/MBF (est. value \$2,412,000.0	00) BID METHOD: Sealed Bids	
PERFORMANCE SECURITY:	\$100,000.00	SALE TYPE: MBF Scale	
EXPIRATION DATE:	September 30, 2008	ALLOCATION: Export Restricted	
BIDDABLE SPECIES	Douglas fir		
BID DEPOSIT:	\$241,200.00 or Bid Bond. Said deposit price.	it shall constitute an opening bid at the appraised	
HARVEST METHOD	greater than 40 percent. If Purchaser el accordance with the attached Schedule Yarding will not be permitted from Nor	lopes less than 40 percent and cable on slopes elects to shovel log, shovel logging shall be in e A, which is part of this contract. Falling and ovember 1 to May 31 unless authorized in writing all on weekends or state recognized holidays	
ROADS:	stations of optional reconstruction. 148 maintenance. 83.30 stations of road ab construction and abandonment of the 5 season. Purchaser maintenance on the 662, 663, 663-1, 521, 522, 522-1, 522-2 23+27 to station 159+59. Designated re construction will not be permitted from writing by the Contract Administrator, holidays, unless authorized in writing b forest products will not be permitted from	bandonment of optional construction, if built. The 521 Road shall be completed in one operating 64, 641, 641-1, 65A, 65A Fork, 66, 67A, 67B, 2 and 523 Roads and the 52 Road from station maintenance on all other roads used. Road in November 1 to May 31 unless authorized in nor at all on weekends or state recognized by the Contract Administrator. The hauling of rom November 1 to May 31 unless authorized in n or at all on weekends or state recognized	
ACREAGE DETERMI CRUISE METHOD:	Acreage was determined by photo call.	. All units, including right of way, were cruised AF of 40 on a 600 x 450 foot plot spacing.	
FEES:	\$118,137.00 is due on day of sale. \$9.0	00 per MBF is due upon removal. These are in	



SPECIAL REMARKS: Purchaser shall provide and install a temporary 20 foot single span bridge or a log stringer bridge according to the Road Plan. Purchaser shall pull vine maple in ground based areas and sever vine maple in cable areas. Seasonal gate closures per the Road Plan. All state gates for accessing the sale will have a combination lock with the combo 7083. Contact Mineral workspace (360) 492-5032 for access information on the private gate on the 8 Road. This sale contains recreation trail repair/cleanout specifications according to Schedule D of the contract.

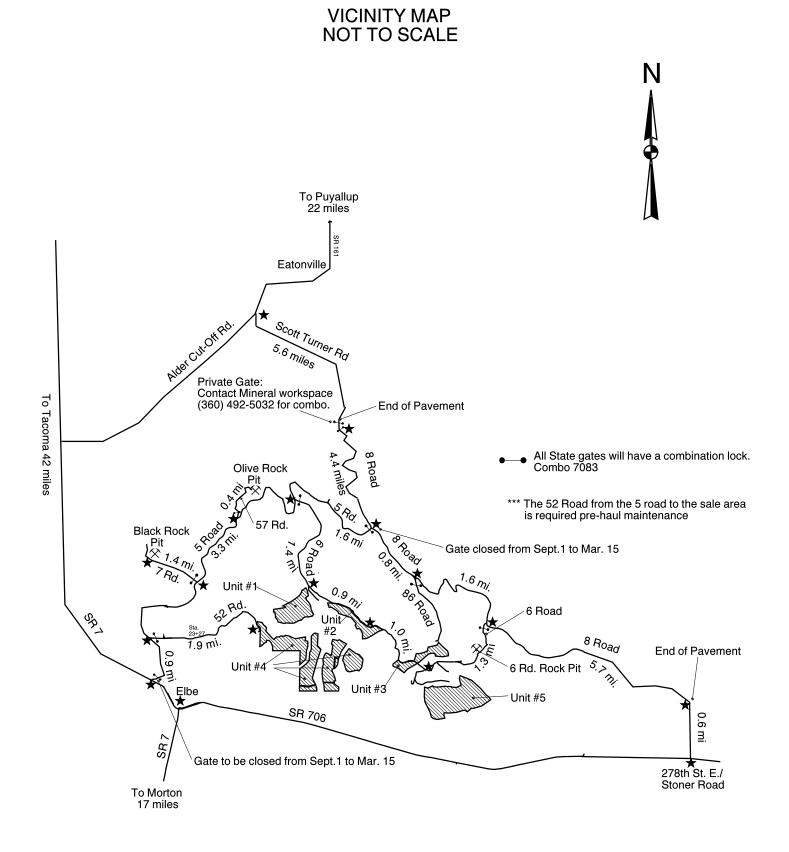




TIMBER SALE MAP

SALE NAME:	SOUTH SLOPE VDT	REGION:	SOUTH PUGET SOUND
AGREEMENT NO:	30-077083	COUNTY(S):	PIERCE
TRUST(S):	FOREST BOARD TRANSFER, FOREST BOAH	RD PURCHASE, (CEP & RI

Map 3 of 3



Drawn By: B. Meyer Date: January 12, 2006

all timber bounded by orange right of way boundary tags on part(s) of Sections 27 and 28 all in Township 36 North, Range 6 East, W.M., containing 88 acres, more or less.



AGREEMENT NO: 30-077761

AUCTION:	June 19, 2006 starting at 10:00 a.m., Northwest Region Office, Sedro Woolley, WA	COUNTY: Skagit
SALE LOCATION:	Sale located approximately 3 miles northwest of	Hamilton.
PRODUCTS SOLD AND SALE AREA:	All timber, except trees marked with blue paint a with yellow leave tree tags, bounded by white ti Road, and recently logged areas, in Unit #1; all o paint at DBH and root collar, trees tagged out w white timber sale boundary tags and the HO-290 trees marked with blue paint at DBH and root co tree tags, bounded by white timber sale boundary	mber sale boundary tags, the HO-2930 timber, except trees marked with blue ith yellow leave tree tags, bounded by 00 Road, in Unit #2; all timber, except ollar, trees tagged out with yellow leave

ESTIMATED SALE VOLUMES AND QUALITY:

	Avg R	ing	Total				N	IBF by	Grade						
Species	DBH Co		MBF		1P	2P	3P	SM	1S	2S	3S	4S	UT		
Douglas fir	16	6	1,467				20	63		834	429	121			
Hemlock	13	6	1,025							264	545	216			
Red alder	17		431							246	88	97			
Red cedar	13		158								106	52			
Cottonwood	29		112						82	6		24			
Silver fir	12		33								19	14			
Birch	14		17								14	3			
Maple	12		11									11			
Sale Total			3,254												
MINIMUM B	D:	\$947,	000.00				BIC) MET	HOD:	S	ealed H	Bids			
PERFORMAN	ICE														
SECURITY:		\$100,000.00						SALE TYPE: Lump Sum							
EXPIRATION	DATE:	Septe	September 30, 2007ALLOCATION:Export Restricted												
BID DEPOSIT	ſ:	\$94,7 price.	00.00 or B	id Bond.	. Said	deposit	shall	constitu	ite an	openin	ig bid a	t the ap	opraised		
HARVEST M	e and Shov ot be perm act Admin Y) to reduc	itted fro istrator (m Octo	ober 16 PERTA	to Ap JNS T	ril 30 u	nless a	authori	zed in	writing	by the				
ROADS:		40.62 stations of required construction. 24.19 stations of required reconstruction. 10.20 stations of optional construction. 7.65 stations of road to be abandoned if built.													
		HO-2 gener 3-incl Town	ate approx h-minus ba Iship 36 No	will invo imately 1 llast roch orth, Ran	olve cle 130 cul k. This ige 6 E	earing, s pic yard s rock i ast, W.	strippi ls of r s avail M.	ng, drill iprap ar lable at	ling, si nd app no cos	hooting roxima st on S	g, and j ately 3, tate lan	process 750 cu nd in Se	ing rock to bic yards of ection 27,		
		Road	constructi	on, road	recons	truction	i, road	abando	onmen	t, and i	the hau	ling of	rock will		

Road construction, road reconstruction, road abandonment, and the hauling of rock will not be permitted from November 1 to March 31 unless authorized in writing by the Contract Administrator to reduce soil damage and siltation. The hauling of forest products will not be permitted from November 1 to March 31 unless authorized in writing by the Contract Administrator to reduce soil damage and siltation.

ACREAGE DETERMINATION

CRUISE METHOD: Acres determined by GPS traverse. 95.9 acres gross. 8.3 acres deducted for green tree retention clumps. 87.6 acres net. Cruised using variable plot method. Expansion factor used is 54.45. Sighting height is 4.5 feet. Grid size plot spacing is 400 X 200 feet in Units #1 and #2; 320 x 200 for Unit #3; and 700 feet apart for the right of way. Plot ratio cruise count is 1:1 in Units #1, #2 and #3; and cruised both for the right of way. 15 plots were taken in Unit #1, 22 plots taken in Unit #2, 12 plots taken in Unit #3, and 2 plots taken in the right of way, for a total of 56 plots.



WASHINGTON STATE DEPARTMENT OF Natural Resources

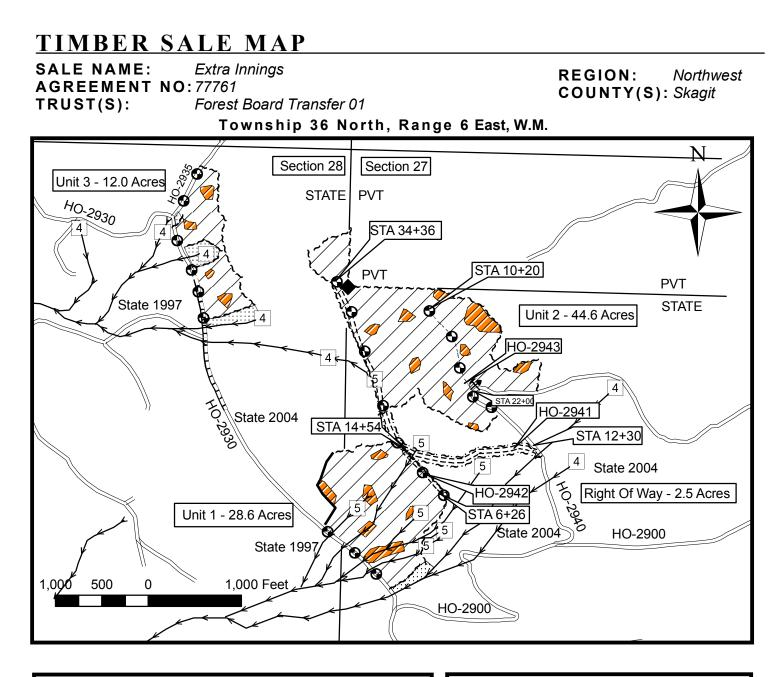
TIMBER NOTICE OF SALE

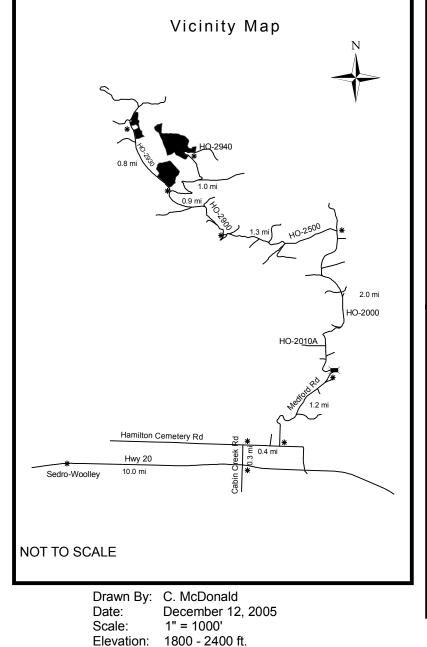
FEES:

\$43,115.50 is due on day of sale. \$9.00 per MBF is due upon removal. These are in addition to the bid price.

SPECIAL REMARKS: Should archaeological materials (e.g. shell midden, faunal remains, stone tools) or human remains be observed during project activities, all work in the immediate vicinity shall stop, and the area shall be secured. The State Office of Archaeology and Historic Preservation (360 586 3065) and the Lummi Nation Tribal Historic Preservation Office (360 384 2298) shall be contacted immediately in order to help assess the situation and determine how to preserve the resource(s). Compliance with all applicable laws pertaining to archaeological resources is required.

There will be a no activity restriction April 1-August 31 one hour before to two hours after sunrise and one hour before to one hour after sunset within one quarter mile of the marbled murrelet occupied site. This will be applicable to all of Unit #3 and a portion of Unit #2.





Version: 1.3

Lege	nd
	Sale Area
~~~~~	Sale Area Boundary Tags
	Logged Area Boundary
~~~~,	R/W Boundary Tags
	Required Construction
	Required Reconstruction
	Optional Construction
	Tagged Leave Tree Areas
	RMZ
\longrightarrow	Type 1-5
4	Water Type
)	Bridge
X	Rock Pit
0	Landing
•	Survey Corner

TIMBER NOTICE OF SALE SALE NAME: LUCKY 13

AGREEMENT NO: 30-078623

WASHINGTON STATE DEPARTMENT OF Natural Resources

AUCTION:	June 19, 2006 starting at 10:00 a.m., Northwest Region Office, Sedro Woolley, WA
SALE LOCATION:	Sale located approximately 11 miles north of Arlington
PRODUCTS SOLD AND SALE AREA:	All timber bounded by white timber sale boundary tags, the BR-23 Road, adjacent plantations, and blue special management tags, except trees marked with blue paint at DBH and root collar, and trees tagged out with yellow leave tree tags, in Unit #1; all timber bound by white timber sale boundary tags, adjacent logged areas and plantations, and blue special management tags, except trees marked with blue paint at DBH and root collar, and trees tagged out with yellow leave tree tags, in Unit #2; all timber bound by white timber sale boundary tags and adjacent logged areas, except trees marked with blue paint at DBH and root collar, and trees tagged out with yellow leave tree tags, in Unit #2; all timber bound by white timber sale boundary tags and adjacent logged areas, except trees marked with blue paint at DBH and root collar, and trees tagged out with yellow leave tree tags, in Unit #3; all timber bound by orange right of way tags; all timber as described in Schedule B within the WMZ adjacent to the south boundary of Unit #1 and within the WMZ adjacent to the south boundary of Unit #1; on part(s) of Sections 10, 14 and 15 all in Township 33 North, Range 5 East, W.M., containing 98 acres, more or less.

ESTIMATED SALE VOLUMES AND QUALITY:

	Avg F		Total				N	/IBF by	Grade	;			
Species	DBH Co	ount	MBF		1P	2P	3P	SM	1 S	2S	3S	4S	UT
Douglas fir	23	7	2,196					303		1,472	362	60	
Hemlock	16	7	1,296							621	548	127	
Red cedar	16		551								434	117	
Red alder	13		383							38	174	172	
Cottonwood	23		141						67	63		11	
Silver fir	16		59							18	35	6	
Sale Total			4,626										
MINIMUM BI	D :	\$1,5	64,000.00				BII) MET	HOD:	2	Sealed H	Bids	
PERFORMAN SECURITY:	NCE	\$10	0,000.00				SA	LE TYI	PE:]	Lump S	um	
EXPIRATION	DATE:	Sep	tember 30, 2	2008			AL	LOCA	ΓION	:]	Export I	Restrict	ted
BID DEPOSIT	:	\$15 pric	6,400.00 or e.	Bid Bonc	l. Said	l depos	it shal	ll consti	tute ar	ı oper	ing bid	at the a	appraised
HARVEST MI	ETHOD:	will Con	le and Show not be perr tract Admin LY) to redu	nitted from histrator ('	n Nov THIS I	ember PERTA	1 to M	Iarch 31	unles	ss auth	norized	in writi	ing by the
ROADS:			.00 stations ons of road	-				77.45 st	ations	of op	tional co	onstruc	tion. 77.45
Development of an existing hardrock source (BR-2402-01 Har of the BR-2402 Road will involve clearing, stripping, drilling, rock to generate rip rap and 3-inch-minus ballast. This rock is land in Section 14, Township 33 North, Range 5 East, W.M.							ling, s ck is a	hooting	, and p	rocessing			
		The total rock required is approximately 93 cubic yards of riprap and approximately 12,180 cubic yards of 3-inch-minus ballast.								nately			
		perr Adr be p	d construct nitted from ninistrator t ermitted fro ninistrator t	Novembe o reduce s om Nover	er 1 to 3 soil dat nber 1	March mage a to Mai	31 un nd silt ch 31	less aut tation. 7 unless a	horize The ha	d in w auling	vriting b of fores	y the C st produ	Contract ucts will not
ACREAGE DI		NAT	ION										
CRUISE MET	HOD:		es determin ntion clump										

Acres determined by GPS traverse. 102 acres gross. 4.1 acres deducted for leave tree retention clumps. 97.9 acres net. Cruised using variable plot method. Expansion factor used is 40 for Unit #1 and 54.45 for Units #2, #3 as well as the WMZs in Units #1 and #2. Sighting height is 4.5 feet. Grid size plot spacing is 300 X 200 in Unit #1, 480 X 200 in Unit #2, 400 X 200 in Unit #3, and 400' apart in the WMZs for Units #1 and #2. Plot ratio (cruise: count) is 1:1 for Units #1, #2, and #3 and in the WMZs for Units #1 and #2,



both plots were cruised. 9 plots were taken in Unit #1, 17 plots were taken in Unit #2, 26 plots were taken in Unit #3 and 2 plots were taken in the WMZs for Units #1 and #2 for a total of 54 plots. Note: The 1.5 acres of right of way acreage were added to Unit #3 for the purposes of the cruise.

FEES: \$61,228.25 is due on day of sale. \$9.00 per MBF is due upon removal. These are in addition to the bid price.

SPECIAL REMARKS: None.

<u>Schedule B</u> Lucky 13 - WMZ Thinning

Unit 1

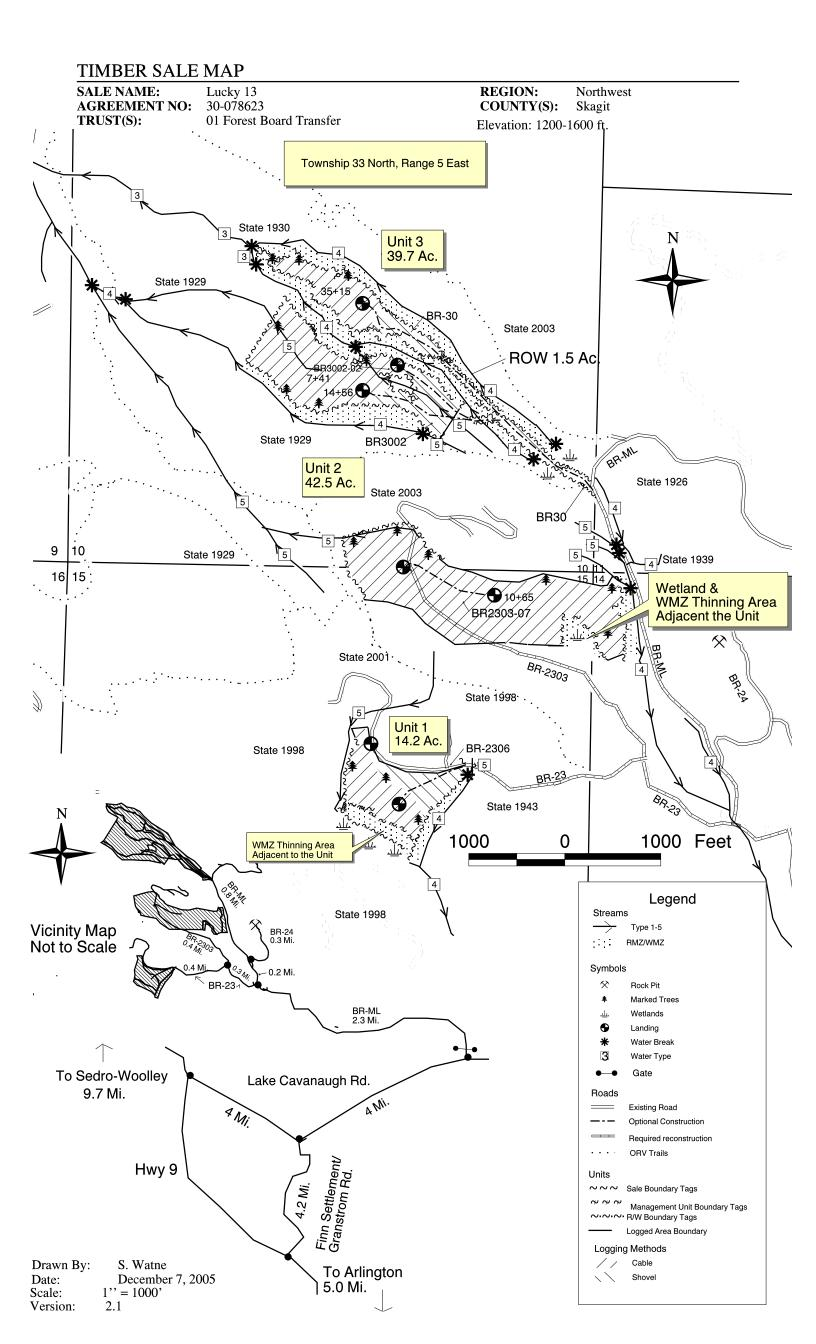
The southern boundary of Unit 1 is marked with blue special management boundary tags. Beyond these tags the thinning rules apply. No take trees are marked. The northern and western boundary of the wetland is marked with white timber sale boundary tags. No removals are allowed beyond the white tags.

The buffer of the forested wetland will be thinned using primarily cable operations. If necessary, a shovel can be utilized by moving it across the slope from the southern most landing location. A maximum of six cable corridors, each no wider than 35 feet, can be cut. A minimum of front-end suspension shall be achieved in the corridors. Corridor locations must be approved by the Contract Administrator in writing prior to falling any trees in the corridors. Trees with a blue special management boundary tag, at the origin of an approved corridor and within the width of the approved corridor only, may be removed.

Unit 2

A forested wetland exists along the southern boundary of Unit 2, near the south east corner. The boundary of the buffer is marked with blue special management boundary tags. Beyond these tags the thinning rules apply. No take trees are marked.

The buffer of the forested wetland will be thinned using cable operations. A maximum of three cable corridors, each no wider than 40 feet, can be cut. Corridors will also need to be located through the wetland. Within the wetland itself, remove only those trees necessary to facilitate yarding operations. Corridor locations must be approved by the Contract Administrator in writing prior to falling any trees in the corridors. Trees with a blue special management boundary tag, at the origin of an approved corridor and within the width of the approved corridor only, may be removed.



This sale is on lands certified under the Sustainable Forestry Initiative[®] program. www.aboutsfi.org

TIMBER NOTICE OF SALE SALE NAME: MERIT

AGREEMENT NO: 30-075031

WASHINGTON STATE DEPARTMENT OF Natural Resources

AUCTION:	June 19, 2006 starting at 10:00 a.m., Northwest Region Office, Sedro Woolley, WA	COUNTY: Snohomish			
SALE LOCATION:	Sale located approximately 6 miles southeast of	Granite Falls			
PRODUCTS SOLD AND SALE AREA:	All timber including the trees marked with blue special management tags which a located west of the PK-3211 Road as well as the trees located within this equipme limitation zone, except trees marked with blue paint at DBH and root collar, and t tagged out with yellow leave tree tags, bounded by white timber sale boundary tag well as blue special management tags on portions of the north and west property l boundaries, in the Unit; all timber marked with blue special management tags on portions of the north and west property line boundaries can be removed on part(s) of Sectial in Township 30 North, Range 7 East, W.M., containing 56 acres, more or less.				

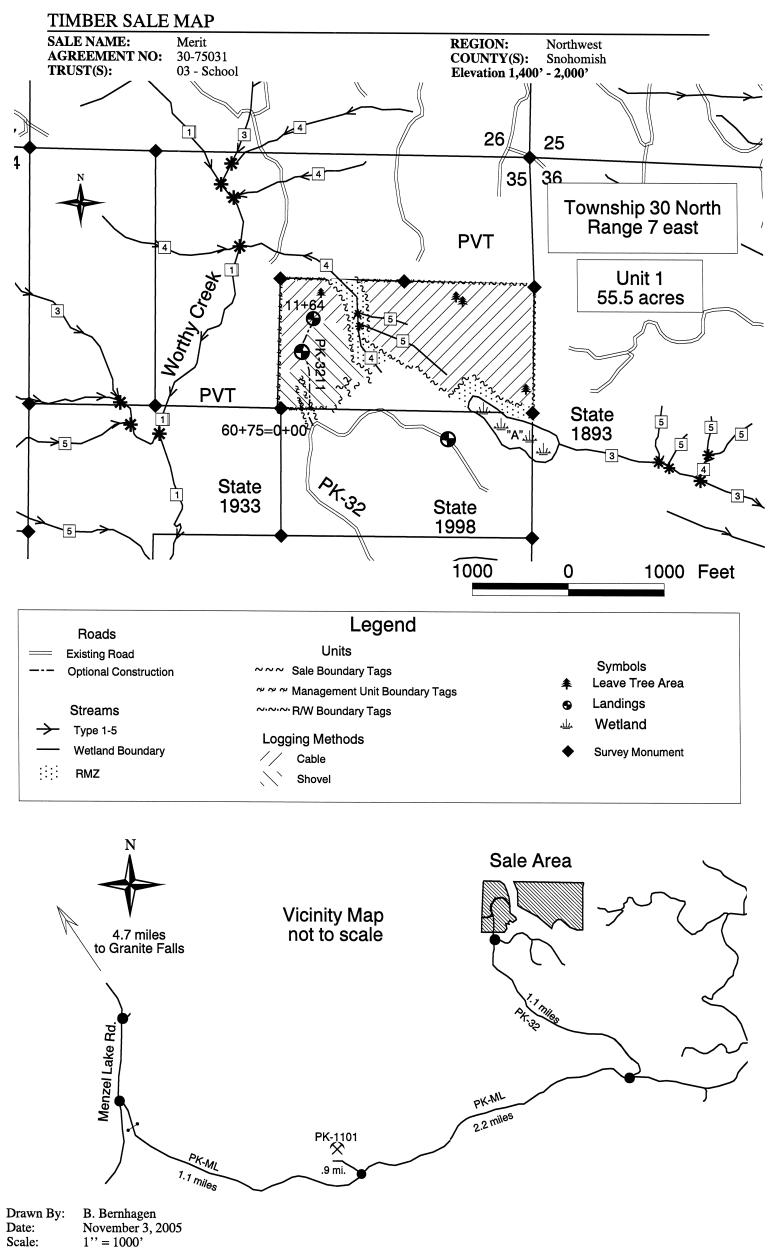
	Avg R					/IBF by					
Species	DBH Co	ount MBF	1P	2P	3P	SM	1 S	2S	3S	4S	UT
Hemlock	17	1,315						842	384	89	
Douglas fir	28	1,042			33	27		874	99	9	
Red cedar	17	176						12	164	12	
Maple Red alder	16 15	38 13						13	8 10	17 3	
Red alder Sale Total	15	2,584							10	3	
Sale Total		2,304									
MINIMUM BI	D:	\$831,000.00			BII) MET	HOD:	,	Sealed E	Bids	
PERFORMAN SECURITY:	ICE	\$100,000.00			SA	LE TYI	PE:]	Lump S	um	
EXPIRATION DATE:		December 31, 200	8		AL	LOCA	FION :	: 1	Export F	Restrict	ed
BID DEPOSIT	•	\$83,100.00 or Bid Bond. Said deposit shall constitute an opening bid at the appraised price.									
HARVEST MI	ETHOD:	Cable and Shovel. Cable; cable or shovel on slopes 25% or less. Falling and Yarding will not be permitted from November 1 to March 31 unless authorized in writing by the Contract Administrator (THIS PERTAINS TO GROUND-BASED EQUIPMENT ONLY) to reduce soil damage and erosion.									
ROADS:		60.75 stations of required reconstruction. 11.64 stations of optional construction. 11.64 stations of road to be abandoned if built.									
		Development of an existing hard rock source at station 5+00 of the PK-11 road. Development will involve drilling, shooting, and processing rock to generate approximately 15 cubic yards of rip rap and approximately 840 cubic yards of 3-inch- minus ballast rock. This rock is available at no cost on State land in Section 3, Township 29 North, Range 07 East, W.M.									
		Road construction, road reconstruction, road abandonment, and the hauling of rock will not be permitted from November 1 to March 31 unless authorized in writing by the Contract Administrator to reduce soil damage and siltation. The hauling of forest products will not be permitted from November 1 to March 31 unless authorized in writing by the Contract Administrator to reduce soil damage and siltation.									
ACREAGE DE	ETERMIN	NATION									
CRUISE MET		Acres determined by GPS traverse. 60.2 acres gross. 4.8 acres deducted for green tree retention clumps. 55.5 acres net. Cruised using variable plot method. Expansion factor used is 62.5. Sighting height is 4.5 feet. Grid size plot spacing is 300 X 150 feet.									
FEES:		\$34,238.00 is due on day of sale. \$9.00 per MBF is due upon removal. These are in addition to the bid price.									
SPECIAL REN	MARKS:	All logging must l Contract Adminis abatement and roa	trator. Contra	ct expi							
		Timber marked w west boundaries n									

This sale is on lands certified under the Sustainable Forestry Initiative[®] program. www.aboutsfi.org



WASHINGTON STATE DEPARTMENT OF **Natural Resources**

marked with blue "Special Management Zone" tags within the unit delineate an equipment exclusion zone where the tagged trees and the trees within this marked boundary may be felled and removed, but equipment is restricted within this marked area.



Version: 1.1

TIMBER NOTICE OF SALE

SALE NAME: Chattawood FI Log Sorts

WASHINGTON STATE DEPARTMENT OF Natural Resources

AGREEMENT NO: 30-077951 - 30-077953 and 30-078737 and 30-078861

AUCTION:		June 20, 2006, startir Northeast Region C	J NTY: Stevens	3				
SALE LOCATION: Sale located approximately 6 miles southeast of Deer Park and un of Loon Lake.								miles north
PRODUCTS SOLD AND SALE AREA:		with pink ribbon and schedule "A" on all 6 and western larch. Th Range 43 East and So acres, more or less.						
MINIMUM B	SID AND H	ESTIMATED LOG S	ORT VOL	UMES:				
Agreement #	Sort #	Species and Sort Specifications	Species and Sort Estimated Volume Deliv		Minimum Bid Delivered Prices		Total Appraised Value	Bid Deposit

i igreement "	Doit ii	Specifications			2011/01	00111005	Value	Dia Deposit
			MBF	Tons	\$/mbf	\$/Ton	value	
30-077951	Sort #1	Ponderosa pine (6+dib) Saw	257	1,465	NA	\$52.50	\$76,913.00	\$7,691.00
30-077952	Sort #2	Douglas fir/Larch/ Lodgepole pine (4"–7" dib) Hew	533	2,772	NA	\$63.00	\$174,636.00	\$17,464.00
30-077953	Sort #3	Douglas fir/Larch/ Lodgepole pine (8+ dib) Saw	34	203	NA	\$69.00	\$14,007.00	\$1,401.00
30-078737	Sort #4	Douglas fir/Larch/ Lodgepole pine (4"+ dib) Utility	42	378	NA	\$17.00	\$6,426.00	\$643.00
30-078861	Sort #5	Ponderosa pine (4"-5") Hew	20	110	NA	\$36.00	\$3,960.00	\$396.00
Totals			886	4,928			\$275,942.00	

BID METHOD:	Sealed Bids	UNIT OF MEASURE:	Tonnage scale
EXPIRATION DATE:	January 30, 2007	ALLOCATION:	Export Restricted
PAYMENT			

To be determined by the State as described in Clause P-041 of the Purchaser's Contract.

BIDDING PROCEDURES:

SECURITY:

A separate sealed bid and envelope must be submitted for each log sort. Prospective Purchasers may bid on any or all log sorts. On the day of sale the Purchaser must bring their bid deposit up to 10% of their total bid price but no less than \$5,000.00 unless total bid value is less than this amount. Complete bidding procedures and auction information may be obtained from the Northeast Region Office in Colville, WA. Phone number (509) 684-7474.

HARVEST AND
DELIVERY COSTS:Purchaser must pay the forest excise taxes associated with the log sorts delivered to them.
The tax rate for this sale is 4.2%. Taxable Stumpage = Total Delivered Value – (Harvest Cost
+ Haul Cost). Use the following rates for estimating taxable stumpage: Harvest Cost =
tons(\$33.37). Haul Cost =(tons)(\$0.13x C miles) + tons(\$0.11 x A miles).

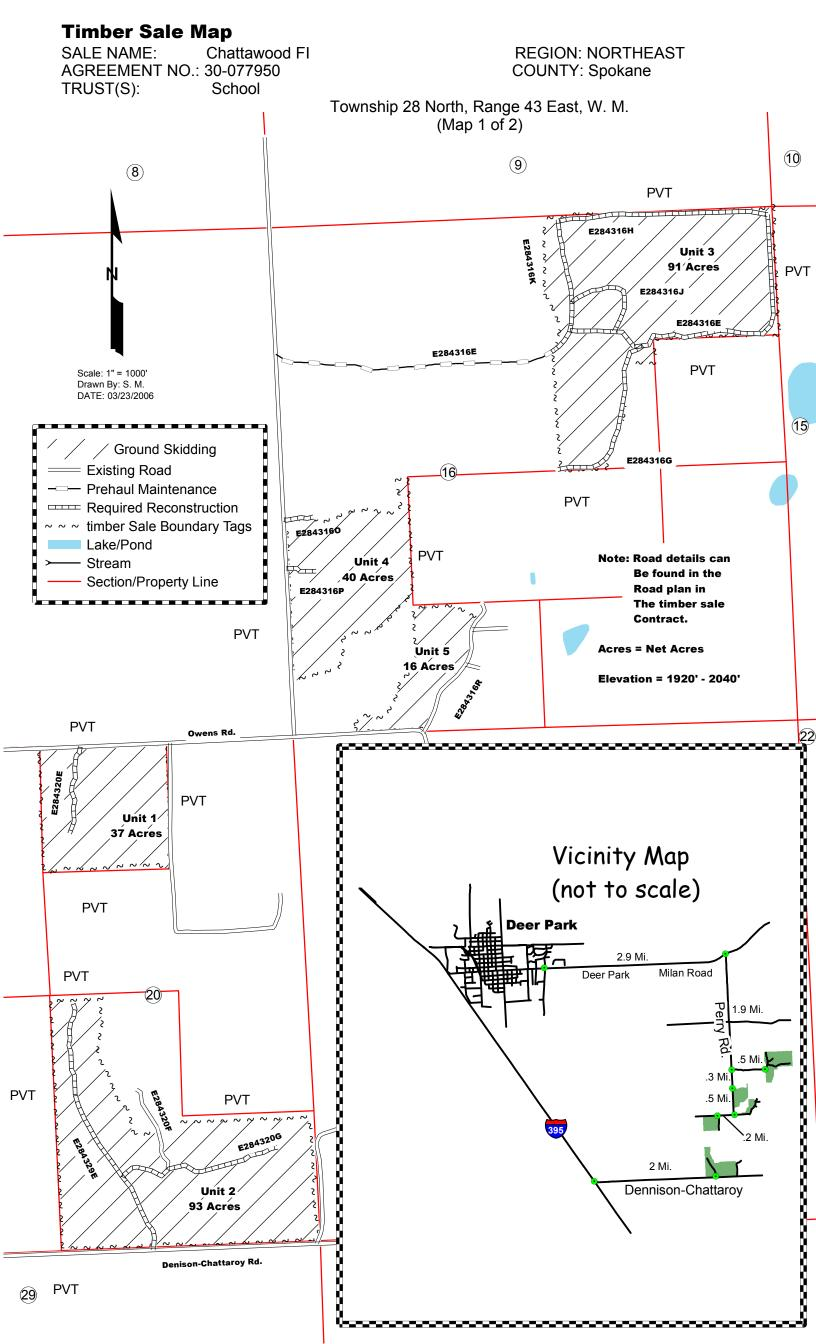
SPECIAL REMARKS: The successful Purchaser(s) will be required to purchase logs from the sale area upon delivery to their location specified in the bid submitted. Logs will be delivered to the Purchaser's delivery location by the State's contract harvester. Purchaser is responsible for weighing and scaling costs. All mbf and tonnage loads will be weighed and all mbf loads will be scaled at State approved scaling locations. The State reserves the right to determine where logs are authorized to be scaled and weighed.

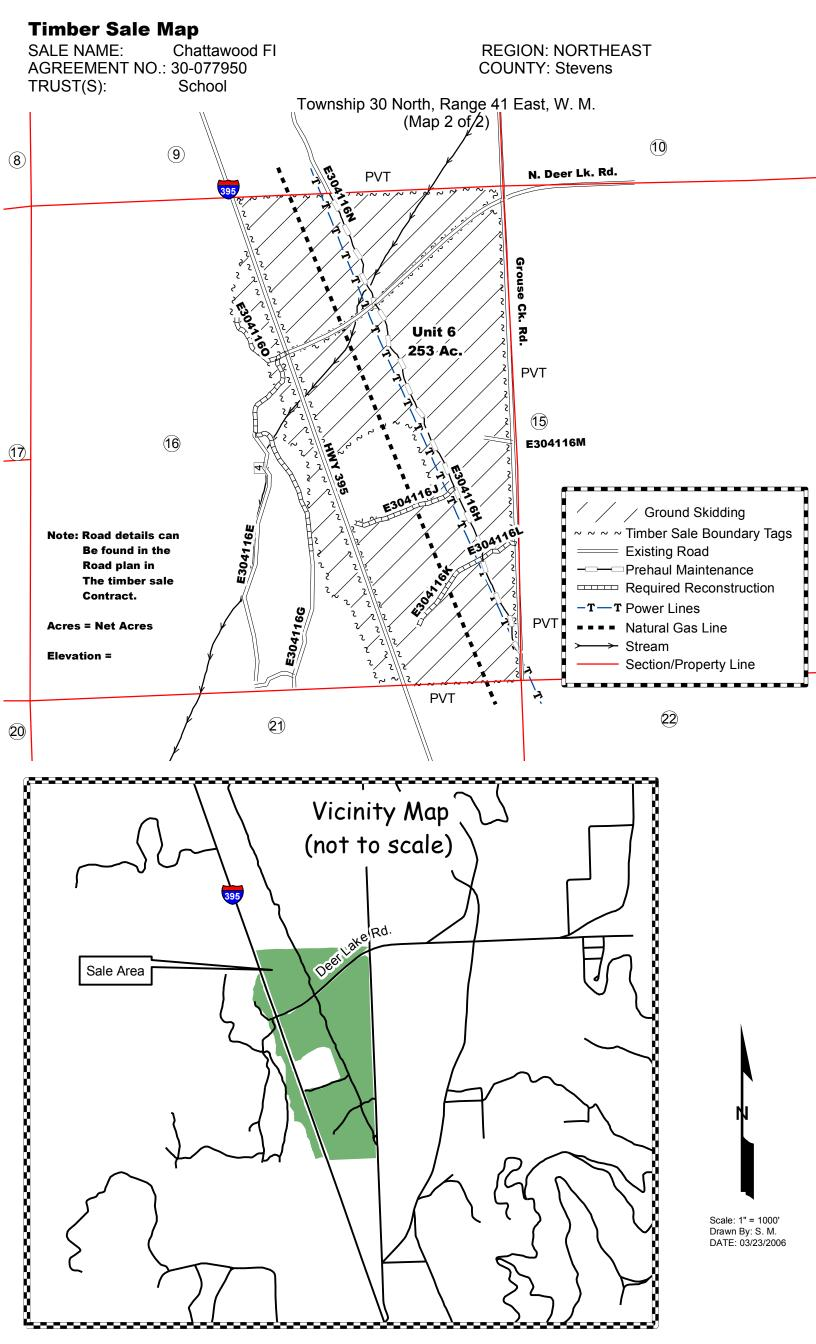
For more information regarding this log sort sale visit our web site: http://www.dnr.wa.gov/htdocs/fr/sales/. If you have questions call Bob McKellar at the Northeast Region office at (509) 684-7474 or Dave Richards at the Product Sales and Leasing Division Office in Olympia at (360) 902-1365.



TIMBER NOTICE OF SALE

CONFIRMATION: Each sort is subject to confirmation following auction. No sorts will be confirmed until at least 10 days after all sorts are successfully auctioned.





This sale is on lands certified under the Sustainable Forestry Initiative[®] program. www.aboutsfi.org

TIMBER NOTICE OF SALE SALE NAME: DERAILLEUR

AGREEMENT NO: 30-077608

WASHINGTON STATE DEPARTMENT OF Natural Resources

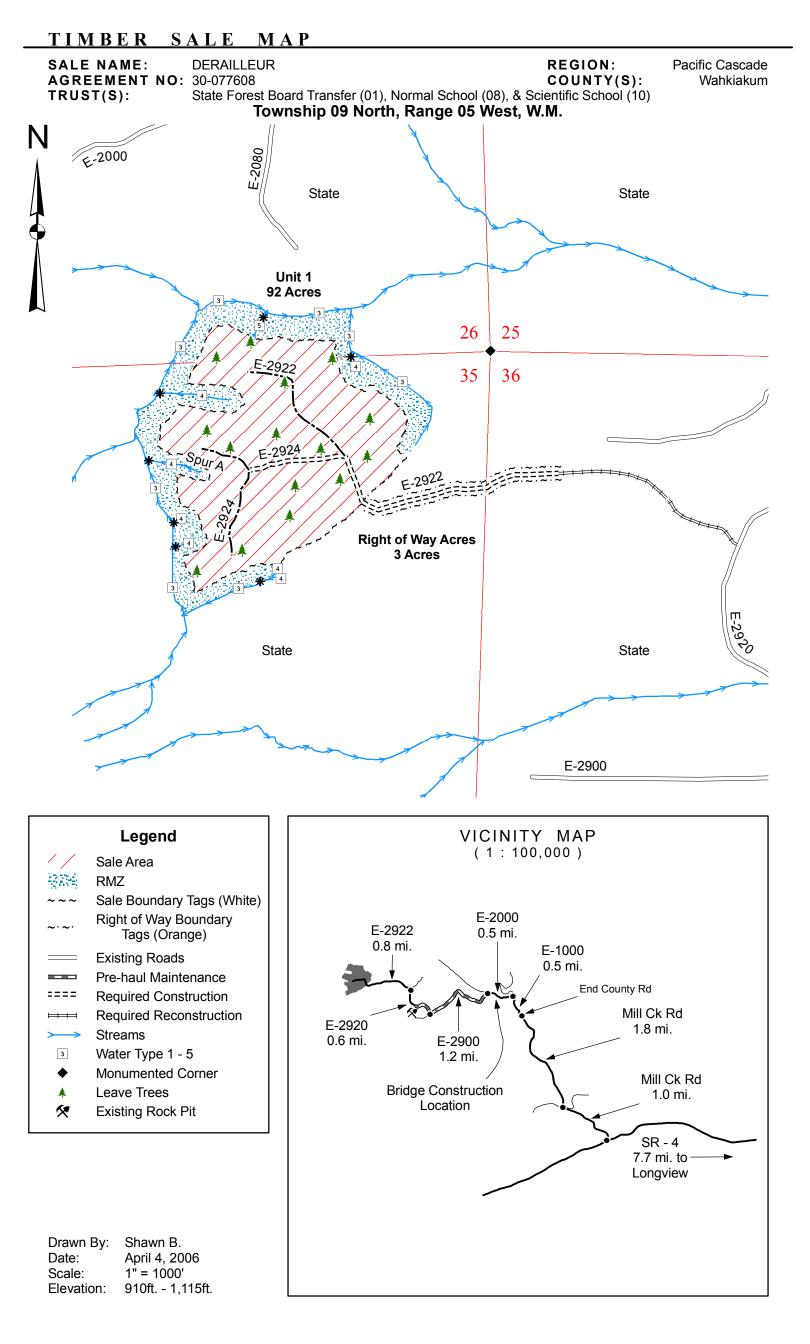
AUCTION:	June 22, 2006 starting at 10:00 a.m., COUNTY: Wahkiakum Pacific Cascade Region Office, Castle Rock, WA
SALE LOCATION:	Sale located approximately 14 miles northwest of Longview, WA
PRODUCTS SOLD AND SALE AREA:	All timber, except down timber existing five years prior to the day of sale, trees tagged out with leave tree area tags and leave trees marked with blue paint, bounded by timber sale boundary tags; all timber bounded by right-of-way boundary tags on part(s) of Sections 26, 35 and 36 all in Township 9 North, Range 5 West, W.M., containing 95

ESTIMATED SALE VOLUMES AND QUALITY:

acres, more or less.

Species Hemlock Douglas fir Silver fir Sale Total	Avg R DBH Co 19.5 10.5 22.6	ount M 9 6, 8	otal IBF 086 153 67 306	1P	2P	M 3P	IBF by SM 38	1 S	2S ,142 27 37	1,814 105	4S 92 21 3	UT
MINIMUM BID):	\$1,405,	000.00			BID) METI	HOD:		Sealed B	ids	
PERFORMANC SECURITY:	CE	\$100,00	00.00			SAI	LE TYI	PE:		Lump Sı	ım	
EXPIRATION I	DATE:	October	31, 2007			AL	LOCAT	FION:		Export R	lestrict	ed
BID DEPOSIT:		\$140,50 price.	00.00 or Bid Bond	l. Said	deposi	t shal	l consti	tute an	oper	ning bid	at the a	ıppraised
HARVEST ME	THOD:	shovel) may be	Cable harvesting equipment with ground based harvesting equipment (tracked skidder, shovel) being restricted to slopes of 35% and less. Any and or/all operation(s) of this sale may be temporarily suspended, when, in the opinion of the Contract Administrator, there is the possibility of sediment delivered to flowing water tributary to any fish bearing stream.									
ROADS:		stations availabl Purchas cubic ya inch mi and mod	41.13 stations of required construction. 18.80 stations of required reconstruction. 25.72 stations of optional construction. 78.36 stations of pre-haul maintenance. Rock is available at no charge from the States Gung-Ho pit in Sec. 36, T9N, R5W, W.M. Purchaser shall crush 5,672 cubic yards of rock to 4 inch minus specifications and 5,633 cubic yards of rock to 1 ½ inch minus specifications, of which 5,000 cubic yards of 1 ½ inch minus shall be stock piled. Purchaser shall construct and install a 50 foot, portable and modular in design, steel bridge Road construction will not be permitted from October 15 to April 15 unless authorized in writing by the Contract Administrator.									
ACREAGE DE												
CRUISE METH	IOD:	Acres were determined by hand compass and laser range finder with a maximum error of closure of 1:206. The sale area was cruised using a variable plot method. The sale is estimated to be harvested by 100% tracked harvesting.										
FEES:).00 is due on day 1 to the bid price.	of sale	e. \$14.3	32 per	MBF is	s due u	ipon :	removal.	These	e are in
SPECIAL REM	ARKS:	360 well-distributed, plantable spots per acre will be created in the harvest unit. The								t. This		

shall include the uprooting of vine maple clumps and huckleberry.



TIMBER NOTICE OF SALE SALE NAME: EWEWHO



SALE NAME: EWEWHOAGREEMENT NO: 30-077383AUCTION:June 20, 2006 starting at 10:00 a.m.,
Southeast Region Office, Ellensburg, WACOUNTY: YakimaSALE LOCATION:Sale located approximately 30 miles west of Yakima, WAPRODUCTS SOLD
AND SALE AREA:All live standing timber, as described in Schedule A of the contract, bounded by white
timber sale boundary tags on Unit #1; and all timber bounded by orange right of way tags
on part(s) of Sections 3, 4 and 5 all in Township 12 North, Range 14 East, Sections 33
all in Township 13 North, Range 14 East, W.M., containing 323 acres, more or less.

ESTIMATED SALE VOLUMES AND QUALITY:

	Avg R		Total	Total				М	BF by Gra	ade		
1	DBH Co	ount		\$/MBF		#1	#2	#3	#4	#5	#6	
Larch Alpine fir	10.8 9.2			\$293.00 \$189.00		262	492	288			160	
Spruce	9.3			\$189.00								
Lodgepole	10.1			\$202.00		2.1	0.5.4					
Grand fir Douglas fir	13.6 16.8	9		\$189.00 \$293.00		31 86	274 76	121 8	45			
Sale Total	10.0		4,388	φ293.00		00	70	0				
MINIMUM BID):	\$293	3/MBF	(est. value	\$978,000.00) E	BID MET	HOD: S	Sealed Bid	s		
PERFORMANO SECURITY:	CE	\$10),000.00)		SA	LE TYP	ΥE:	MBF So	MBF Scale		
EXPIRATION I	EXPIRATION DATE:			2007		A	LLOCAT	TON:	Export Restricted			
BIDDABLE SPI	ECIES:	Larc	h, Doug	glas fir cor	nbined							
BID DEPOSIT:	\$97,800.00 or Bid Bond. Said deposit shall constitute an opening bid at the appraised price.											
HARVEST ME	THOD:	(OD: Rubber tired skidder or tractor no larger than a D-6 cat or equivalent or forwarder. Falling and Yarding will not be permitted from November 1 to May 1 unless author in writing by the Contract Administrator due to wet weather conditions.										
ROADS:		172.20 stations of required construction. 79.00 stations of required pre-haul maintenance. 93.10 stations of required abandonment. Prospective purchasers should review the road plan in detail. Road construction must be completed prior to October 31, 2006. Road construction will not be permitted from November 1 to May 1 unless authorized in writing by the Contract Administrator due to wet weather conditions. The hauling of forest products will not be permitted from November 1 to May 1 unless authorized in writing by the Contract Administrator due to wet weather conditions.									ectober 31, ess ons. The ess	
ACREAGE DETERMINATION CRUISE METHOD: Acres were determined using GPS. Cruise was done using a variable plot method and 16-foot log grades.									od and			
FEES:				is due on c the bid pric	lay of sale. \$9 xe.	9.00 pei	• MBF is o	due upor	n removal.	These a	are in	
SPECIAL REM	ARKS:	Road construction must be completed prior to October 31, 2006. This sale is a variable density thinning. See Schedule A for more information. There is a locked gate into the sale. Contact the region office for information on accessing this gate. This is a high elevation sale and may require snow machines during the winter months. Good ground based operation. All utility logs felled (as defined in Clause L-040) shall be yarded to the landing and decked. Removal of utility loads from the sale area must be first approved by the Contract Administrator. Purchaser will pay a \$500.00 lump sum payment on day of sale for the utility wood.								into the high ground arded to st		

<u>Schedule A Ewewho Timber Sale</u> <u>Leave Tree Selection and Tree Marking</u>

Remove all merchantable conifer trees except those that are required to be left as leave trees.

LEAVE TREE SELECTION CRITERIA

- A. Species preference for leave trees in priority order:
- 1) ponderosa pine 2) western larch 3) Douglas-fir 4) Engelmann spruce
- 6) lodgepole pine 7) sub-alpine fir 8) grand fir

B. No mountain hemlock, ponderosa pine or hardwood trees will be cut.

C. Leave tree target: 71 trees/acre Basal area target: 80 Leave tree spacing target: 25' x 25'

D. There is a maximum cut diameter limit of 30" dbh = 94 " circumference at 1' stump height. Minimum cut diameter is 7" dbh = 22" circumference at 1' stump height. No trees outside of this limit will be cut unless approved by the contract administrator

E. Leave trees shall be the best dominant and co-dominant conifers selected by comparing their characteristics with others in the stand and uniformly distributed over the area. Spacing of leave trees may vary to obtain the most desirable leave tree as long as the specified trees per acre guideline is met.

F. Remove double joined trees where spacing permits or leave both. Remove double topped trees. Remove trees incapable of responding to release (having 20% or less crown).

G. Defective live conifer trees that provide habitat for wildlife may be left as leave trees but no more than 4-6 per acre. Live defective trees with broken tops, cavities, multiple tops and other defects are preferred, provided they are safe to work around. These trees should be in the diameter range of dominant or co-dominant trees. Heights may be less because of defect.

H. Snags are not to be cut unless necessary to maintain operator safety and meet L & I requirements. Operator safety is #1 priority. Snags felled for safety reasons will be left in unit and will not be landed.

I. Removal levels will vary across the stand given pre-harvest stocking. Where portions of the stand currently meet desired post harvest condition, removal will not allowed without contract administrator approval. Contract administrator approval may be given to remove diseased trees in such areas for health reasons.

J. No timber shall be cut that is marked with a timber sale boundary tags, right-of-way tags, or plain white drainage designation tags (posted along right-of-way).

TREE SELECTION AND PURCHASER CERTIFICATION

DNR will have several sample plots which have been marked to the leave requirements as a guide for the purchaser and operator. Fallers will be required to initially use a 20 basal area factor prism to determine number of leave trees necessary to meet basal area target and corresponding approximate tree spacing. Contract administrator will work with fallers initially to ensure understanding and compliance with cutting specifications. Following determination by the contract administrator that faller is competent, they will be certified. Contract administrator will subsequently closely monitor leave tree selection to ensure compliance. Since certification of fallers and/or feller buncher operators is time consuming and it is important to maintain consistency, change in fallers is strongly discouraged and will only be allowed with contract administrator approval. Failure of operator to satisfactorily meet cutting specifications will result in suspension of operations per H-011 clause.

Tree selection will be demonstrated by the contract administrator at the timber sale site prior to logging. Several sample plots of approximately one acre will be marked to leave with paint by a DNR forester with the operator present. The marking strategy will demonstrate the species selection, basal area target, and spacing target listed above. Permission to begin operations must be given in writing by the contract administrator, and the contract administrator must be on site when logging begins. Cutting will be closely monitored by the contract administrator to provide the operator(s) with professional guidance to meet the prescription delineated in this document. Neither leave trees nor cut trees will be marked in the majority of the sale area with the exception of the sample plots.

TIMBER SALE MAP

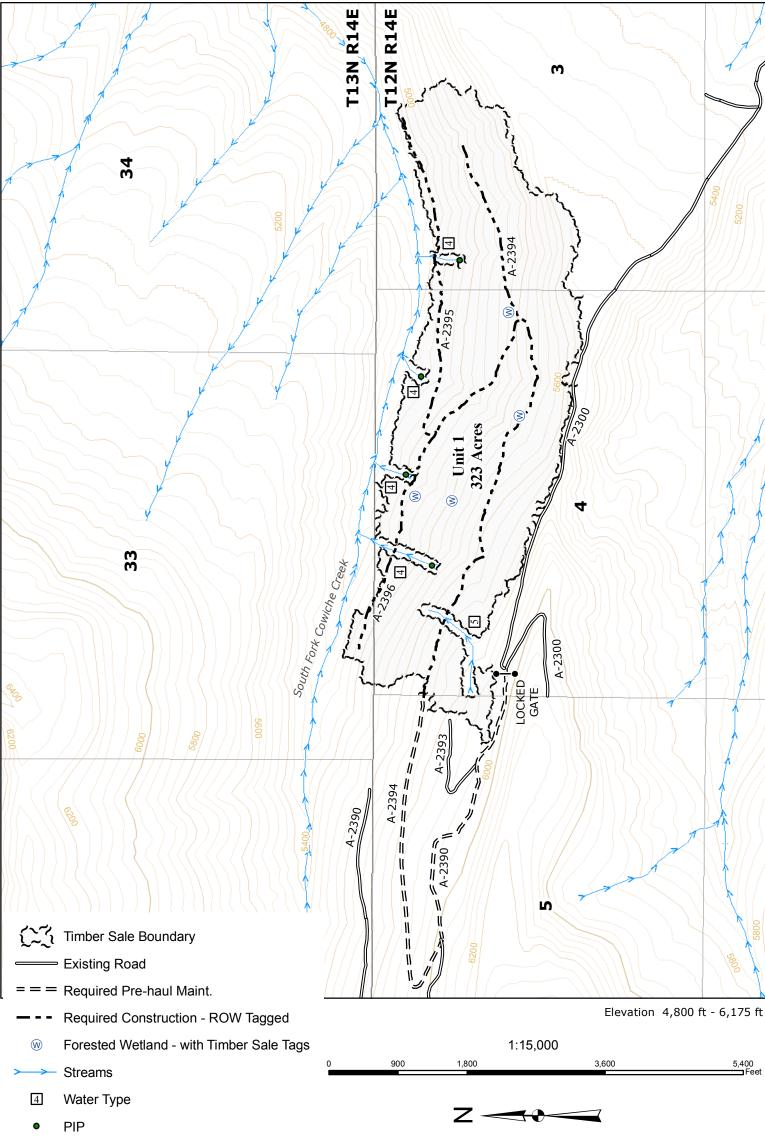
Sale Name:	Ewewho
Agreement Number:	77380
Trust(s):	Common School / Indemnity

Region:SoutheastCounty(s):Klickitat

February 7, 2006

ij

Township 12 North, Range 14 East, W.M.

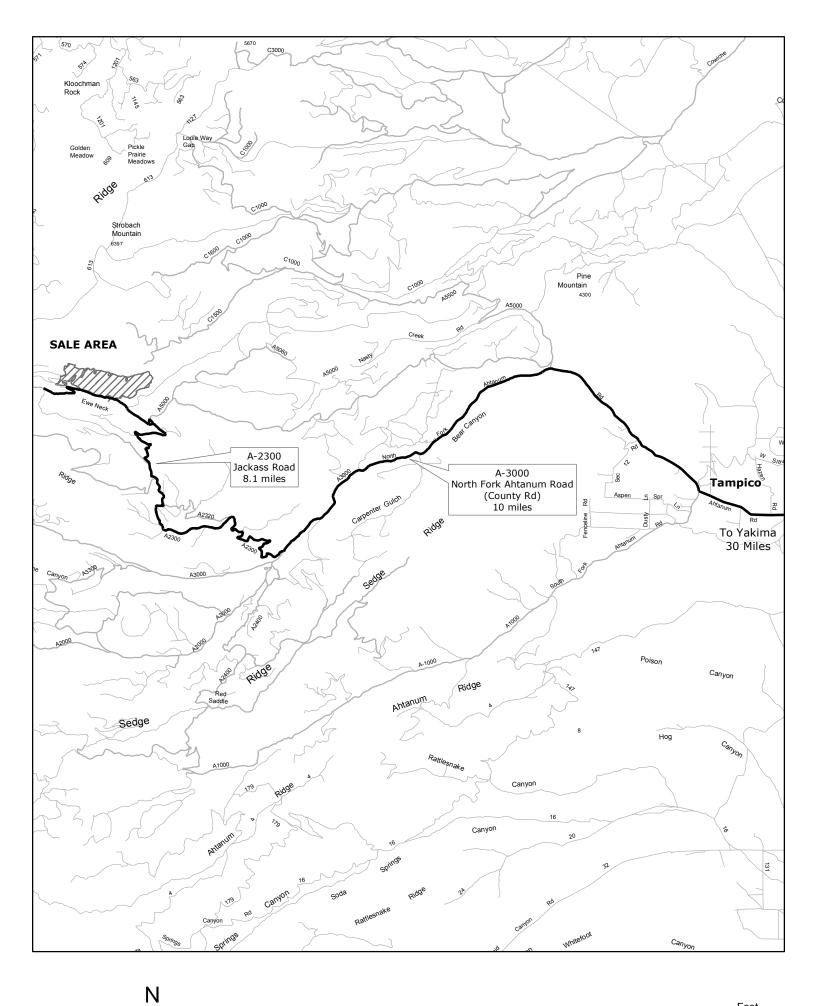


VICINITY MAP

February 8, 2006

Sale Name:	Ewewho
Agreement Number:	77380
Trust(s):	Common School / Indemnity

Region:SoutheastCounty(s):Klickitat



 Feet

 0
 3,350
 6,700
 13,400
 20,100
 26,800

This sale is on lands certified under the Sustainable Forestry Initiative[®] program. www.aboutsfi.org

TIMBER NOTICE OF SALE SALE NAME: ADIPOSE THINNING

AGREEMENT NO: 30-078572

WASHINGTON STATE DEPARTMENT OF Natural Resources

AUCTION:	June 22, 2006 starting at 10:00 a.m., COUNTY: Pacific Pacific Cascade Region Office, Castle Rock, WA
SALE LOCATION:	Sale located approximately 10 miles northeast of Naselle, WA
PRODUCTS SOLD AND SALE AREA:	All timber, except leave trees as described in Schedule A, all western red cedar, all hardwood species, snags and all down timber existing 3 years prior to the day of sale, bounded by the following: timber sale boundary tags and the 3000 road in Unit #1; timber sale boundary tags in Unit #2 on part(s) of Sections 22 and 27 all in Township 11 North, Range 8 West, W.M., containing 48 acres, more or less.

ESTIMATED SALE VOLUMES AND QUALITY:

Species	Avg R DBH Co		Total MBF	Total Tons	Price \$/Ton		1P	2P	N 3P	IBF by SM	Grade	2S	3S	4S	UT
Douglas fir Hemlock Sale Total	10.4 10.2	6 7	591 219 810	3,587 1,320 4,907	\$39.00 \$6.20			21	51	DIVI	15	25	367 112	224 107	01
MINIMUM BI	D:	\$39/	ton (est.	value \$	148,000.00	0)	BID METHOD: Sealed Bids								
PERFORMAN SECURITY:	\$29,600.00				SAL	E TY	PE:	Т	onnage	Scale					
EXPIRATION	DATE:	Sept	tember 28	8, 2007			ALL	OCA'	TION	: E	xport R	estric	ted		
BIDDABLE SH	Dou	Douglas fir													
BID DEPOSIT	:	\$14, price		t shall constitute an opening bid at the appraised											
HARVEST MI	ETHOD:	bein iden barre pern	Forwarder and Track skidder. All timber shall be yarded and hauled within 30 days of being felled. All timber from Unit #2 shall be forwarded over the designated skid trail identified by the Contract Administrator to the 3000 road. The skid trail shall be water barred and blocked at the completion of the contract. Falling and Yarding will not be permitted from September 30 to March 31 unless authorized in writing by the Contract Administrator.												
ROADS:		2.00 stations of optional construction. 14.86 stations of optional reconstruction. Rock for this proposal may come from any commercial source as approved by the Contract Administrator. Road construction will not be permitted from September 30 to May 1 unless authorized in writing by the Contract Administrator. The hauling of forest products will not be permitted from September 30 to May 1 unless authorized in writing by the Contract Administrator.								t I					
ACREAGE DETERMINATION CRUISE METHOD: Acres were determined by hand compasi- closure of 1:235. The sale was cruised DNR IMPS output. Harvesting activities ground-based.						as one	e unit o	of 48 a	cres w	ith stan	d table	e data f			
FEES:			730.00 is tion to th			e. \$1.49	19 per ton is due upon removal. These are in								
SPECIAL REN	MARKS:	hour		chinery during the period one-hour before to two our before to one hour after official sunset, between											

