

Public Auction Sale of Timber

January 2022

Book 1031









IMPORTANT NOTICES

Natural Resources (DNR)

Governmental Regulatory Actions or Orders

The purchaser assumes the risk of liabilities related to regulatory actions or orders by any government agency that may affect the operability of these timber sales. Such regulatory actions or orders include, but are not limited to, actions taken pursuant to the State Forest Practices Act, Chapter 76.09 RCW, and the Federal Endangered Species Act, 16 U.S.C. §§ 1531-1544. Please see timber sale contract clauses G-066 and G-220 for further information.

Threatened and Endangered Species

DNR cannot verify the presence or absence of any threatened or endangered species that may affect the operability of the timber sale. Purchasers must rely on their own assessments.

Export Restricted

All timber purchased under these state DNR contracts shall not be exported outside of the United States until the timber has been processed. Purchasers shall not violate any of the prohibitions in WAC 240-15-015 (relating to the prohibitions on export and substitution), WAC 240-15-025 (relating to reporting requirements), and WAC 240-15-030 (relating to enforcement). If purchasers knowingly violate WAC 240-15-015, purchasers shall be barred from bidding on or purchasing export restricted timber as provided.

Cover photos

Timber Sales in this book are from state trust lands, managed to help build K-12 public schools, state universities, colleges, prisons, mental hospitals, the state Capitol; and to support local services in many counties.

Top right: Landscape view of DNR-managed trust lands in western Washington. Photo courtesy of DNR staff.

Second down right: Timber harvest operations on DNR-managed trust land. Photo courtesy of DNR staff.

Third down right: Log truck loaded with timber harvested from DNR-managed trust land. Photo courtesy of DNR staff.

Bottom right: Marcus Whitman Elementary School in Richland Washington. Photo courtesy of Richland School District.

Bottom middle: Storytime at the Shelton Timberland Library. Photo courtesy of Timberland Regional Library.

Bottom left: Douglas-fir seedlings growing at the Webster Nursery. Many of these seedlings will be planted following timber harvest on DNR-managed trust lands. Photo courtesy of DNR staff.

Table of Contents

Certification Opportunities for DNR Timber Purchasers	Page 3
Bidder/Purchaser Auction and Bidding Information	Page 5
Summary of All Sales Being Offered in January	Page 9
Over Under	Page 11
Prospero	Page 15
Roll With It	Page 21
American Pharoah	Page 27
Secret Squirrel	Page 31
Seattle Ridge	Page 39
Master Link	Page 45
Special Characters	Page 49
Americana	Page 55
Sealed Bid Form and Instructions	Page 61
Statewide Bid Bond and Instructions	Page 63
Timber Sale per Sale Bid Bond and Instructions	Page 67
Log Sort Sealed Bid Form and Instructions	Page 71

Table of Contents

Certification Opportunities for DNR Timber Purchasers	Page 3
Bidder/Purchaser Auction and Bidding Information	Page 5
Summary of All Sales Being Offered in January	Page 9
Over Under	Page 11
Prospero	Page 15
Roll With It	Page 21
American Pharoah	Page 27
Secret Squirrel	Page 31
Seattle Ridge	Page 39
Master Link	Page 45
Special Characters	Page 49
Americana	Page 55
Sealed Bid Form and Instructions	Page 61
Statewide Bid Bond and Instructions	Page 63
Timber Sale per Sale Bid Bond and Instructions	Page 67
Log Sort Sealed Bid Form and Instructions	Page 71



Certification Opportunities for DNR Timber Purchasers

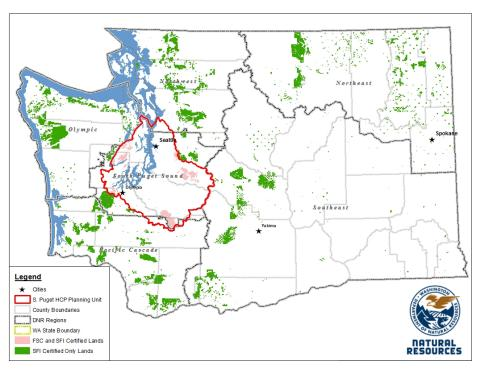
Certified forests are grown to an approved set of standards which demonstrate environmentally responsible, socially beneficial, and economically viable management practices that promote responsible forestry. This unique commitment to responsible forestry recognizes that forest landowners play a critical role in ensuring the long-term health and sustainability of our forests.

Forest Stewardship Council® (FSC®) is an independent, non-profit organization that promotes responsible management of the world's working forests through the development of forest management standards, a voluntary certification system, and trademarks that provide recognition and value to products bearing the FSC label in the marketplace. FSC standards ensure forestry is practiced in an environmentally responsible, socially beneficial, and economically viable way.

Sustainable Forestry Initiative Inc. is an independent, non-profit organization internationally endorsed and accepted around the world. The Sustainable Forestry Initiative® (SFI) program is based on the premise that responsible environmental behavior and sound business decisions can coexist. Its three-chamber Board of Directors governs all aspects of the SFI® program, with equal representation from the environmental, economic, and social sectors.

Currently, all Department of Natural Resources (DNR)-managed forestlands and conservation areas in Washington State are certified under the SFI program Standard. Forestlands within DNR's South Puget Habitat Conservation Plan Planning Unit, located within parts of King, Pierce, Thurston, Lewis, Kitsap, and Mason counties, are dually certified under both the FSC-US Forest Management Standard and the SFI program Standard.

Certification under each standard involves an inspection audit of the landowner's forest management activities by an independent, accredited third-party to verify that it meets specified forest management principles. If the forest unit complies with the specific standard, the landowner receives a certificate of conformance ensuring that responsible forestry is being practiced. Both standards encourage integration of perpetual growing and harvesting of trees with strong measures to protect wildlife, plants, soil, water, and air quality. Both standards provide a seal of approval that forests certified under these principles are well-managed. The global marketplace recognizes and endorses multiple forest certification standards. Each standard has individual market niches. By being dually certified, DNR can maximize its customer base and provide choices to the consumer.







DNR's FSC certificate number is: BV-FM/COC-080501

DNR-managed forestlands within the South Puget Habitat Conservation Plan Planning Unit (located within parts of King, Pierce, Thurston, Lewis, Kitsap, and Mason counties) are certified as being in compliance with the Forest Stewardship US Forest Management Standard.

To learn more about chain of custody and demonstrating that your timber is derived from a responsibly managed forest and/or to learn more about becoming a participant in the FSC Program, visit https://us.fsc.org/.

To learn more about DNR timber sales certified under the FSC Standard, visit www.dnr.wa.gov.

FSC A.C. owns all right, title, and interest in and to the Forest Stewardship Council trademarks.

DNR's SFI certificate number is: PwC-SFIFM-513

All DNR-managed forested state trust lands across the state have been certified as being in compliance with the Sustainable Forestry Initiative Forest Management Standard.

To learn more about chain of custody and demonstrating that your timber is derived from a responsibly managed forest and/or to learn more about becoming a participant in the SFI program, visit www.sfiprogram.org.

To learn more about DNR timber sales certified under the SFI program Standard, visit www.dnr.wa.gov.

SFI Marks are registered marks owned by Sustainable Forestry Initiative Inc.

To learn more about certification on DNR-managed forested state trust lands, visit

https://www.dnr.wa.gov/programs-and-services/product-sales-and-leasing/timber-sales/forest-certification or contact:

Product Sales & Leasing Division, Product Sales Section:

Koshare Eagle, Assistant Division Manager, 360-902-1561, <u>koshare.eagle@dnr.wa.gov</u> Steve Teitzel, Operations, 360-902-1741, <u>steve.teitzel@dnr.wa.gov</u>

Forest Resources Division, HCP and Scientific Consultation Section:

Allen Estep, Assistant Division Manager, 360-902-2898, <u>allen.estep@dnr.wa.gov</u> Nicole Jacobsen, Forest Certification Program Lead, 360-902-1283, <u>nicole.jacobsen@dnr.wa.gov</u>

Washington State Department of Natural Resources (DNR)

Bidder's/Purchaser's Inspection of Sale Area and Forest Products

Acreage estimates and volume estimates contained within each timber notice of sale and each timber sale contract are made only for administrative and identification purposes. Except as expressly provided by the timber sale contract, the purchaser shall be responsible for paying the entire purchase price, even if the actual acreage or timber volume varies from the estimated quantity or volume shown.

All prospective bidders have the opportunity and are expected to inspect the sale area and the forest products located thereon. Bidders shall not rely on any representations by the State including, but not limited to, acreage estimates, volume estimates, appraisal or pre-bid documentation. The successful bidder/purchaser will further warrant that they have entered the timber sale contract without any reliance upon the DNR's volume estimates, acreage estimates, appraisals, pre-bid documentation, or any other representation by the DNR.

Any timber sale contract arising out of these public auctions will require the successful purchaser to warrant that they are entering the timber sale contract based solely upon their own judgment of the value of the forest products, formed after their own examination and inspection of both the timber sale area and the forest products being sold.

Exclusion and Disclaimer of Warranties

The PARTIES AGRE E that the IMPLIED WARRANTIES OF MERCHANTAB ILITY AND FITNESS FOR A PARTICULAR PURPOSE, and ALL OTHER WARRANTIES EXPRESS OR IMPLIED, ARE EXCLUDED from this transaction, and shall not apply to the goods sold. For example, THE FOLLOWNG SPECIFIC MATTERS ARE NOT WARRANTED, and are EXCLUDED from this transaction:

- A. *The merchantability of the forest products*. The use of the term "merchantable" in any document is not intended to vary the foregoing.
- B. *The condition of the forest products*. All forest products will be conveyed "AS IS."
- C. *The acreage contained within any sale area*. Any acreage descriptions appearing in the timber notices of sale, timber sale contract, timber sale map or other documents are estimates only, provided solely for administrative and identification purposes.
- D. *The volume, quality, or grade of the forest products*. The descriptions of the forest products to be conveyed are estimates only, made solely for administrative and identification purposes.
- E. The correctness of any soil or surface conditions, presale construction appraisals, investigations, and all other pre-bid documents prepared by or for the State. These documents have been prepared for the State's appraisal purposes only.
- F. *That the sale area is free from threatened or endangered species, or their habitat.* The State is not responsible for any interferences with forestry operations that result from the presence of any threatened or endangered species, or the presence of their habitat, within the sale area.
- G. That the forestry operations to be performed under this contract will be free from regulatory actions by governmental agencies. The State is not responsible for actions to enforce regulatory laws, such as the Washington Forest Practices Act (Chapter 76.09 RCW), taken by the Department of Natural Resources or any other agency that may affect the operability of these timber sales.
- H. Items contained in any other documents prepared for or by the State.

Please also see timber sale contract clause G-060 for further information.

BIDDING PROCEDURES FOR TIMBER AUCTIONS

The general requirements that follow are a part of all Timber Notices of Sale to be auctioned by the Department of Natural Resources (DNR).

General Information

The State reserves the right to waive minor irregularities and the right to reject any or all bids.

- A. This book contains the timber notices of sale and maps for each timber sale scheduled to be auctioned. More specific information can be obtained by contacting the appropriate region office at the number listed on the back cover of this book. Sales may be added to each monthly auction by the Department which are not included in this publication. This publication is not updated following original production.
- B. The timber notice of sale is a summary of sale information. For more specific information, interested parties are encouraged to view the Auction Packets on www.dnr.wa.gov. Auction Packets contain **DRAFT** copies of the timber notice of sale, map, contract, road plan, cruise data, precruise and cruise narrative, and other associated documents.
- C. Timber sale auction packets may also be obtained at no charge for individual sales by visiting the appropriate region office.
- D. Timber sale contracts contain extensive terms and conditions that will be binding upon successful high bidders. Each bidder should carefully review all terms contained in the appropriate **DRAFT** timber sale contract prior to bidding on a sale, and should review the final contract prior to signing. **DRAFT** timber sale contracts are contained in the auction packets and are available upon request at the respective region office.
- E. Sales advertised in this book hare subject to the Board of Natural Resources approval before they will be sold. The Board meets and approves sales approximately six weeks prior to auction.
- F. The State does not guarantee the accuracy of any information contained herein pertaining to particular sales. Therefore, all prospective purchasers are expected to make their own independent inspections and appraisals prior to bidding.
- G. If any conflict exists between the information in the Timber Notice of Sale, timber sale map, sale auction packets and that in the timber sale contract, the signed contract will prevail.
- H. Purchasers must pay the Forest Excise Tax on the bid price, permanent road construction costs, and other considerations. The tax rate is 5% without the EARR credit and 4.2% with the credit. For more information contact the Department of Revenue, Forest Tax Section at 1-800-548-8829.
- I. All sales are subject to confirmation by the DNR under RCW 79.15.120.
- J. Within 30 days of sale confirmation, the apparent high bidder will provide to the State the Performance Security specified on each Notice of Sale. The successful bidder also agrees to return a signed contract to the State within 30 days of confirmation. Failure to provide a signed contract to the state within 30 days of confirmation may result in a loss of bidder's rights to the products sold and forfeiture of initial deposit moneys.
- K. Each DNR region office has information about sales offered in that region. For further information, contact the respective DNR region office. Region office addresses and telephone numbers appear on the back cover of this booklet.
- L. The purchaser assumes the responsibility for any costs associated with extra maintenance or repair levied by a county for any county road used by the purchaser.

Auction Time and Location

Auctions will start at 10:00 a.m. and close at 4:00 p.m. on the date and at the location specified in each Timber Notice of Sale.

Bidding Process

- A. All timber will be auctioned using the sealed bid method.
- B. Bids submitted on day of auction must be in the bid box at the specified auction location before 10:00 a.m. The respective DNR region office must receive mailed bids by 4:30 p.m., on the last business day before the auction. Bidders assume all risk for the method of delivery.
- C. The DNR has the right to reject bid forms that are completed incorrectly. *All bid forms must have an original signature on behalf of the person or entity submitting the bid, and must be on the form provided in this booklet or a photocopy thereof. Revised documents are not permissible.* Bidding instructions are on the back of the Sealed Bid Form. A bid deposit must be included in the sealed bid envelope unless using a Timber Sale Statewide Bid Bond.
- D. All bids must include the completed Sealed Bid Form and bid deposit.
- E. Bids will be opened in each respective region in the order in which sales appear in the Public Auction Sale of Timber book (alphabetically by county and by agreement number). Sales added after the book is printed will be inserted to retain this order. Sort sales may be auctioned out of this sequence at the State's convenience.
- F. If a tie bid occurs, the names of the tie bidders will be placed in a hat and the successful bidder will be determined by a drawing.
- G. Opportunities to Withdraw Bids:

For all sales offered on a stumpage basis only, the apparent high bidder on a particular sale will have the option of withdrawing additional sealed bids submitted for any remaining sales to be auctioned. The apparent high bidder must exercise this option within two minutes after the apparent high bidder is announced. This option is not available for sales offered on a delivered basis.

Eligibility to Bid

The following criteria must be met in order to bid on State timber sales:

- 18 years of age (or have a co-signer who meets the eligibility requirements)
- Licensed to do business in the State of Washington
- Eligible to bid on Export Restricted timber
- Authorized to submit bids

Authorized Representatives

Company officers or company authorized representatives may bid on State sales, sign State documents, or sign checks. A list of authorized representatives and their specific authorities must be submitted, in writing, to the Department of Natural Resources, Product Sales and Leasing Division, P.O. Box 47014, Olympia, Washington, 98504-7014, ten days in advance of the auction. A company owner or officer must sign this submittal.

Bid Deposits

- A. Required bid deposits are listed on each Timber Notice of Sale.
- B. Bid deposits must be in the form of cash, certified check, cashiers' check, money order or bid bond.
- C. Bid bonds may be either a Timber Sale Per Sale Bid Bond or a Timber Sale Statewide Bid Bond.
- D. All bid deposits shall be submitted by the person or entity submitting the bid and made payable to the Department of Natural Resources. **Third party deposits will not be accepted**.

Timber Sale Per Sale Bid Bonds

- A. The Per Sale Bid Bond shall guarantee payment of the bid deposit within ten days of auction.
- B. The balance between the bid bond and the Initial Deposit payment is due by 4:30 p.m., on the day of auction.
- C. Additional forms and instructions for a Per Sale Bid Bond are available at any DNR region office.

Timber Sale Statewide Bid Bond

- A. Statewide Bid Bonds shall guarantee payment of the Initial Deposit on any statewide timber sale while the bond is in effect.
- B. The Statewide Bid Bond must be received by the Department of Natural Resources, Product Sales and Leasing Division, P.O. Box 47014, Olympia, Washington, 98504-7014, ten days in advance of the auction date. The bond shall be in the amount of \$150,000.00.
- C. Successful bidders using a Statewide Bid Bond must pay the total Initial Deposit payment (10% of the total bid price) by 4:30 p.m., on the day of the auction.
- D. A Statewide Bid Bond cannot be used to secure the Initial Deposit payment due the day of auction.
- E. Additional forms and instructions for a statewide bid bond are available at any DNR region office.

Payments

The initial deposit for a sale is 10% of the total bid value as submitted by the apparent high bidder (25% if the bidder is a defaulter as defined under WAC 332-140-300) and never less than \$5,000.00 for lump sum sales. For Lump Sum sales appraised at less than \$5,000.00, the entire bid value is due on day of auction.

- A. Apparent high bidders using cash, certified check, cashiers' check or money order as a bid deposit must pay the total Initial Deposit amount by 4:30 p.m. on auction day.
- B. Apparent high bidders using a Timber Sale Per Sale Bid Bond as a bid deposit must pay the difference between the bid deposit and the total initial deposit by 4:30 p.m., on the day of auction. The bid bond amount must be replaced with a certified check, cashiers' check, bank draft, cash, money order, or wire transfer within ten days of the auction.
- C. Apparent high bidders using a Timber Sale Statewide Bid Bond must pay the entire Initial Deposit amount by 4:30 p.m. on the day of auction.
- D. All payments must be in the form of a certified check, cashiers' check, bank draft, cash, money order or wire transfer.



Summary Report of All Sales for the Month of January 2022

Board Sales <u>County</u> Clallam	Region Olympic	Agree # FSC 102019	© Sale Name OVER UNDER	V<u>olume</u> 2,889	<u>Value</u> \$609,000.00
Grays Harbor	South Puget	101102	PROSPERO	9,066	\$3,729,000.00
Jefferson	Olympic	102026	ROLL WITH IT	2,266	\$663,000.00
Lewis Lewis	Pacific Cascade Pacific Cascade	101297 101882	AMERICAN PHAROAH SECRET SQUIRREL	4,138 9,540	\$1,296,000.00 \$3,769,000.00
Mason Mason	South Puget South Puget	100499 101110	SEATTLE RIDGE MASTER LINK	5,440 3,106	\$2,151,000.00 \$1,318,000.00
Pacific	Pacific Cascade	100607	SPECIAL CHARACTERS	6,375	\$1,906,000.00
Skagit	Northwest	100317	AMERICANA	2,216	\$646,000.00
			Total	45,036	====== \$16,087,000.00





COUNTY: Clallam

TIMBER NOTICE OF SALE

SALE NAME: OVER UNDER

AGREEMENT NO: 30-102019

AUCTION: January 26, 2022 starting at 10:00 a.m.,

Olympic Region Office, Forks, WA

SALE LOCATION: Sale located approximately 11 miles north east of Forks

PRODUCTS SOLD

AND SALE AREA: All timber except trees marked with a band of blue paint or trees bounded out by leave

tree area tags; bounded by Timber Sale Boundary tags; Timber Type Change and the B-6000 in Unit 1, Timber Sale Boundary Tags, timber type change in Unit 2; Timber Sale Boundary Tags, Sappho LTSP West 1 in Unit 3; Timber Type Change, Sappho LTSP Main, in Unit 4; Timber Sale Boundary Tags, Timber Type Change and the Sappho LTSP West 2 in Unit 5; Timber Sale Boundary tags; Sappho LTSP West 3, existing road in Unit 6; Timber Sale Boundary tags, Sappho LTSP West 3, Timber Type change, Sappho LTSP West 3.2 in Unit 7; Timber Sale Boundary tags, Timber Type Change, Pavel Road.1, U.S.F.S. timber in Unit 8; Timber Sale Boundary tags and the B-2130 in Unit 9; Timber Sale Boundary tags, Timber Type change in Unit 10; all Timber bounded by right-of-way boundary tags in Unit 11; Timber Sale Boundary tags, in Unit 12; Timber Sale Boundary tags, Timber Type Change and the B-2133 in Unit 13;

All forest products above located on part(s) of Sections 1, 2, 11 and 12 all in Township 29 North, Range 13 West, Sections 21, 28 and 31 all in Township 30 North, Range 12

West, W.M., containing 120 acres, more or less.

CERTIFICATION: This sale is certified under the Sustainable Forestry Initiative® program Standard (cert

no: PwC-SFIFM-513)

ESTIMATED SALE VOLUMES AND QUALITY:

	Avg l	Ring	Total	Total MBF by Grade									
Species	DBH C	ount	MBF		1P	2P	3P	SM	1 S	2S	3S	4S	UT
Hemlock	15.4	7	1,301							483	567	226	25
Douglas fir	16.2	6	986							288	521	158	19
Spruce	19.3	4	579							369	162	44	3
Red alder	11.7		23									23	
Sale Total			2,889										

MINIMUM BID: \$609,000.00 BID METHOD: Sealed Bids

PERFORMANCE

SECURITY: \$100,000.00 SALE TYPE: Lump Sum

EXPIRATION DATE: October 31, 2023 **ALLOCATION:** Export Restricted

BID DEPOSIT: \$60,900.00 or Bid Bond. Said deposit shall constitute an opening bid at the appraised

price.

HARVEST METHOD: Approximately 95% ground based shovel/tracked skidder, 5% uphill cable.

Rubber tired skidders are prohibited unless skidding and rutting requirements can be met and a harvest plan is submitted and accepted. 30' equipment limitation zones on all typed

Page 1 of 2 12/3/2021

11



waters. Falling and Yarding will not be permitted from October 1 to June 15 in Units 11

and 12 unless authorized in writing by the Contract Administrator.

ROADS: 38.75 stations of optional construction. 578.70 stations of optional prehaul maintenance.

ACREAGE DETERMINATION

CRUISE METHOD: Sale acreage was 100% GPS'd. Sale units were cruised using a variable plot sample.

FEES: \$49,113.00 is due on day of sale. \$9.00 per MBF is due upon removal. These are in

addition to the bid price.

SPECIAL REMARKS: Locked gates are located on Mary Clark Access Road, Loop Pit Access Road and the B-

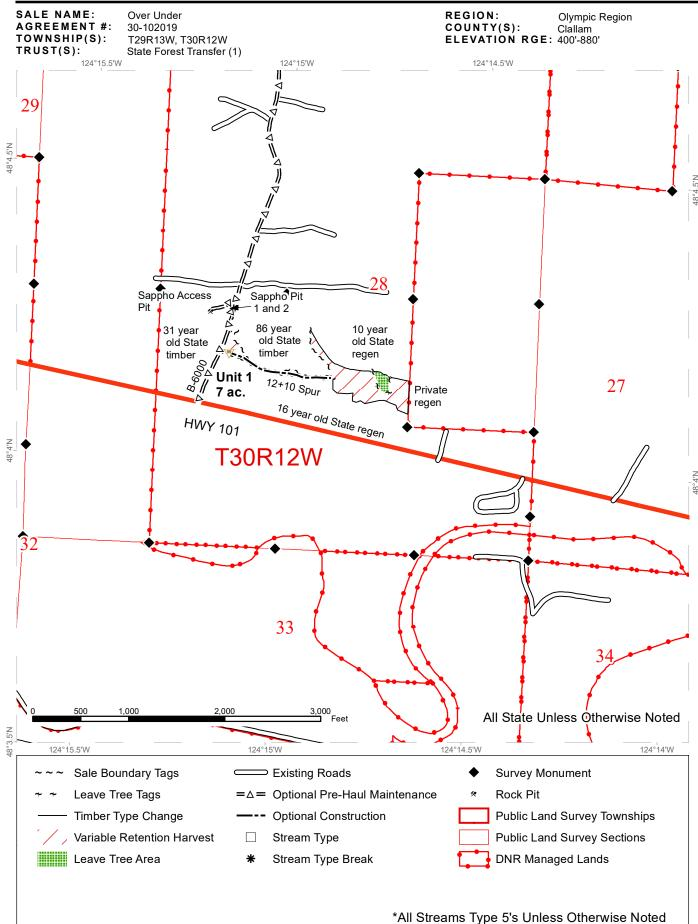
2100 - contact Olympic Region Dispatch Center at 360-374-2811 to obtain an AA-1 key.

Stripping 1 acre of usable rock is required in the Mary Clark Pit.

Purchaser shall provide a written Extreme Hazard Abatement Plan that meets the requirements of WAC 332-24 prior to the beginning of operations in Unit 2.

Page 2 of 2 12/3/2021

Prepared By: LKOM490



Ν

Ν



SALE NAME: PROSPERO AGREEMENT NO: 30-101102

AUCTION: January 25, 2022 starting at 10:00 a.m., **COUNTY:** Grays Harbor

South Puget Sound Region Office, Enumclaw, WA

SALE LOCATION: Sale located approximately 7 miles northeast of Oakville.

PRODUCTS SOLD

AND SALE AREA: All timber, except leave trees bounded out by yellow leave tree area tags, trees marked

with blue paint, all trees 60 inches or larger measured at diameter at breast height, snags, and down timber existing more than 5 years from the day of sale, bounded by the following: white Timber Sale Boundary tags and the E-2782 Road in Unit #1; white

Timber Sale Boundary tags, and the E-2800, and E-2000 roads in Unit #2;

All timber bounded by orange right of way tags in Unit #3, except title to the timber within the right of way boundary tags is not conveyed to the Purchaser unless the

associated E-2940 Ext. is actually constructed.

All forest products above located on part(s) of Sections 8, 9 and 16 all in Township 16

North, Range 4 West, W.M., containing 134 acres, more or less.

CERTIFICATION: This sale is certified under the Sustainable Forestry Initiative® program Standard (cert

no: PwC-SFIFM-513)

ESTIMATED SALE VOLUMES AND QUALITY:

	Avg]	Ring	Total	MBF by Grade									
Species	DBH C	ount	MBF		1P	2P	3P	SM	1 S	2S	3S	4S	UT
Douglas fir	27.5	6	6,828					699	:	5,132	859	67	71
Hemlock	20.6		1,230							931	243	53	3
Red cedar	21.6		564								520	44	
Red alder	14.5		444						48	114	80	136	66
Sale Total			9,066										

MINIMUM BID: \$3,729,000.00 BID METHOD: Sealed Bids

PERFORMANCE

SECURITY: \$100,000.00 SALE TYPE: Lump Sum

EXPIRATION DATE: October 31, 2024 **ALLOCATION:** Export Restricted

BID DEPOSIT: \$372,900.00 or Bid Bond. Said deposit shall constitute an opening bid at the appraised

price.

HARVEST METHOD: Harvesting activities are estimated to be 40 percent cable, and 60 percent ground based

harvest. Cable, tethered, and tracked ground based equipment with non-tethered self-leveling equipment limited to sustained slopes 65 percent or less, all other tracked equipment limited to sustained slopes that are 45 percent or less. Use of tracked skidders shall be allowed for pole yarding only on sustained slopes that are 35 percent and less. Yarding may be restricted during wet weather if rutting becomes excessive, per clause H-

017.

Page 1 of 3 12/2/2021

15



ROADS:

37.34 stations of optional construction. 230.60 stations of required prehaul maintenance. 33.04 stations of abandonment, if constructed. Purchaser maintenance on the E-2000 Sta 7+40 to Sta 172+00, E-2780, E-2782, E-2940, E-2940Ext, E-2800, E-2099, E-2840, E-2900, D-1100, D-1130, and D-2210 roads. Designated maintenance on all other roads used.

Rock for this proposal may be obtained from the State owned Vantage Quarry, and the existing stockpile at Vantage Quarry, at no cost to the Purchaser or any commercial rock source at the Purchaser's expense.

The operation of road construction equipment is not allowed from November 1 to April 30 unless authority to do so is granted, in writing, by the Contract Administrator. If permission is granted to operate from November 1 to April 30, a maintenance plan is required per Road Plan clause 1-26.

The hauling of forest products will not be permitted from November 1 to April 30 unless authorized in writing by the Contract Administrator. If permission is granted to operate from November 1 to April 30, preventative measures may be required to protect water, soil, roads and other forest assets.

ACREAGE DETERMINATION

CRUISE METHOD:

Acreage was determined by traversing boundaries by GPS in all units, and length times width in Unit #3. GPS data files are available at DNR's website for timber sale auction packets. See cruise narrative for cruise method.

FEES:

\$154,122.00 is due on day of sale. \$9.00 per MBF is due upon removal. These are in addition to the bid price.

SPECIAL REMARKS: Unit #3 is young reprod. No merchantable volume is reflected in the cruise.

This sale contains high quality Douglas-fir logs.

Cedar bark stripping/pulling has and will occur within the sale area prior to harvest operations. Unless designated as a leave tree, all freshly stripped cedar is considered sale volume and shall be felled and removed during harvest operations.

Purchaser shall cut all hardwood stems greater than 2 inches dbh within all harvest units, leaving a stump no more than 12 inches in height.

Tailhold locations are restricted due to protection of potentially unstable slopes. Trees shall not be used as tailholds within non-tradeable leave tree clumps within the sale area, or locations identified as Slope Stability Mitigation Zones on the Logging Plan Map. Stringing cables through and suspending cables over these areas are allowed with approval by the Contract Administrator. Tailhold locations and cable corridors for Unit #1 shall be identified in a harvest plan by the Purchaser and approved in writing by the Contract Administrator prior to the start of operations.

Type 5 streams crossing locations for yarding shall be identified and marked in the field by the Purchaser and approved in writing by the Contract Administrator prior to the start of operations.

If the Purchaser elects to hang cables across the D-Line, they shall give 5 business days notice, and provide traffic control during yarding operations. Caution signs and a flag

> Page 2 of 3 12/2/2021



person(s) shall be positioned to provide safe passage of traffic both directions. The D-1100, D-1130, and D-2210 are authorized for the use of securing suspended cables only.

The use of Vantage pit may be shared with the Bumper, Bluehorse and Silent Hill timber sales during the duration of this contract. Purchasers will need to submit a plan for shared operation, to be approved by the Contract Administrator.

Intermediate support trees may be needed and should be marked in the field prior to harvest.

Trees marked with a double band of blue paint are non-tradeable and shall not be cut.

For the safety of the public, please remove from roads and trails all string from string boxes used during appraising or cruising this sale.

SALE NAME: **PROSPERO** REGION: South Puget Sound Region AGREEMENT #: 30-101102 COUNTY(S): Grays Harbor ELEVATION RGE: 360-1360 TOWNSHIP(S): T16R4W TRUST(S): Common School and Indemnity (3), Forest Board Repayment (42), State Forest Purchase (2) 46°53.5'N Stand Origi 1964 Stand Origin Stand Origin 1998 1996 Stand Origin Unit 2 2017 Unit 1 83 acres Stand Origin 51 acres Stand Origin Stand Origin 1939 1964 1939 Stand Origin 2007 Unit 3 ROW 0.2 acres Stand Origin Stand Origin 1988 Stand Origin 1962 2004 Stand Origin 2007 08 T16N Stand Origin £-2000 T16N Stand Origin 15 2001 Stand Origin 1938 3,000 Feet 123°11.5'W All State Unless Otherwise Noted 500 1,000 Variable Retention Harvest Existing Roads Streams Stream Type Riparian Mgt Zone Required Pre-Haul Maintenance Forested Wetland Stream Type Break **Optional Construction** Wetland Mgt Zone Sale Boundary Tags Leave Tree Area <1/4-acre Leave Tree Area Non-Tradeable Leave Trees Right of Way Tags Non-Tradeable Leave Tree Area

Ν

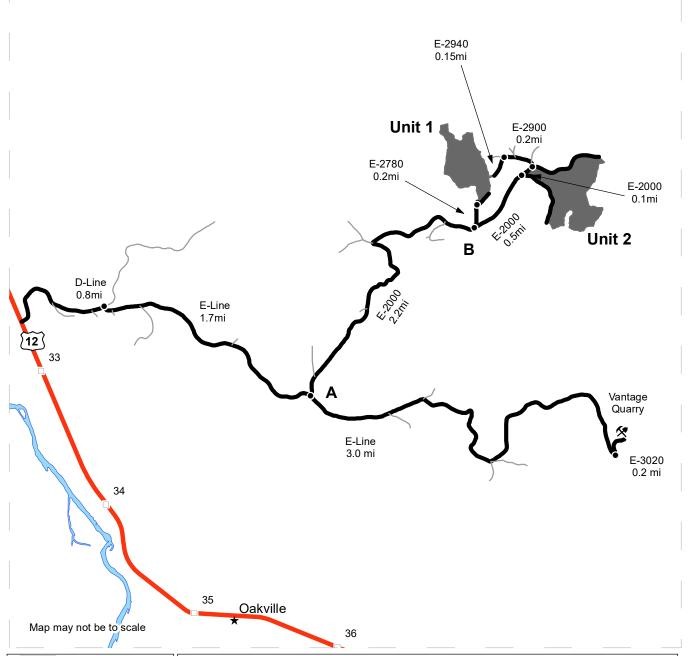
Slope Stability Mitigation Zones

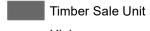
Survey Monument

PROSPERO SALE NAME: South Puget Sound Region **REGION:**

AGREEMENT#: 30-101102 COUNTY(S): Grays Harbor TOWNSHIP(S): T16R4W ELEVATION RGE: 360-1360

TRUST(S): Common School and Indemnity (3), Forest Board Repayment (42), State Forest Purchase (2)





Highway

Haul Route

Other Road

- Milepost Markers
- Distance Indicator
- R Rock Pit
- Town

Driving Directions

From Highway 12, between mileposts 32 and 33, turn East onto the D-Line and follow for 0.8 miles. At the fork, turn right onto the E-Line and continue for 1.7 miles (Indicator A).

Unit 1: From indicator A, turn left on the E-2000 and follow for 2.2 miles (Indicator B). Turn left onto the E-2780 for 0.2 miles, to reach the south side of Unit 1.

Unit 2: From Indicator B, continue on the E-2000 for 0.5 miles.

Unit 1(East): From Unit 2, continue 0.1 miles, then turn left on the E-2900 for 0.2 miles. Turn left again onto the E-2940 and continue for 0.15 miles to reach the east side of Unit 1. Rock Pit: From Indicator A, continue on the E-Line for 3 miles then turn left on the E-3020 to reach Vantage Quarry.

Ν



SALE NAME: ROLL WITH IT

AGREEMENT NO: 30-102026

AUCTION: January 26, 2022 starting at 10:00 a.m., COUNTY: Jefferson

Olympic Region Office, Forks, WA

SALE LOCATION: Sale located approximately 6 miles south of Quilcene

PRODUCTS SOLD

AND SALE AREA: All timber except trees marked with a ring of blue paint, bounded out by Leave Tree Area

tags, downed red cedar, or timber that has been on the ground for five years or more (five years is defined by more than 1.5 inches of sap rot); bounded by Timber Sale Boundary tags and a distinct timber type change in Unit 1; Timber Sale Boundary tags, a distinct

timber type change, and a flagged property boundary line in Unit 2.

All timber bounded by Right Of Way tags.

All forest products above located on part(s) of Sections 1, 11 and 12 all in Township 26

North, Range 2 West, W.M., containing 150 acres, more or less.

CERTIFICATION: This sale is certified under the Sustainable Forestry Initiative® program Standard (cert

no: PwC-SFIFM-513)

ESTIMATED SALE VOLUMES AND QUALITY:

	Avg	Ring	Total	l MBF by Grade									
Species	DBH C	ount	MBF		1P	2P	3P	SM	1S	2S	3S	4S	UT
Douglas fir	12.3	8	1,673							146	841	686	
Hemlock	13.7	9	270							31	185	54	
Red alder	13.3		193								36	157	
Red cedar	18		64								51	14	
Maple	12.5		48							9		21	18
Grand fir	18.9		18							8	7	1	2
Sale Total			2,266										

MINIMUM BID: \$663,000.00 BID METHOD: Sealed Bids

PERFORMANCE

SECURITY: \$100,000.00 SALE TYPE: Lump Sum

EXPIRATION DATE: October 31, 2023 **ALLOCATION:** Export Restricted

BID DEPOSIT: \$66,300.00 or Bid Bond. Said deposit shall constitute an opening bid at the appraised

price.

HARVEST METHOD: Approximately 60% ground, 39% uphill cable, 1% downhill cable.

Forest products sold under this contract shall be harvested and removed using cable, cable-tethered, and ground based equipment as shown on the Logging Plan maps. Cable-tethered equipment is limited to sustained slopes of 75 percent and less and requires an approved Purchaser Harvest Plan. Non-tethered self-leveling tracked equipment is limited

to sustained slopes of 45 percent and less.

Page 1 of 2 12/8/2021

21



Other ground based equipment is limited to tracked equipment on sustained slopes that are 35 percent and less.

Rubber tired skidders are prohibited unless the conditions of H-017 can be met and a Purchaser Harvest Plan is submitted. The Purchaser Harvest Plan must be approved in writing by the Contract Administrator.

A 30' equipment limitation zone applies to all typed waters unless approved by the Contract Administrator.

Authority to use other equipment or to operate outside the equipment specifications detailed above must be approved in writing by the State

No activities except hand falling and cable yarding will be permitted from November 1 to March 31 unless the Purchaser provides a written plan to mitigate winter harvesting and hauling impacts. The winter plan must be approved in writing by the Contract Administrator.

ROADS:

20.43 stations of required reconstruction. 4.54 stations of optional construction. 28.30 stations of optional reconstruction. 341.87 stations of required prehaul maintenance.

Road construction will not be permitted from November 1 to March 31, on weekends, holidays, or between 8pm and 6am unless authorized in writing by the Contract Administrator.

ACREAGE DETERMINATION

CRUISE METHOD: Sale acreage was 100% GPS'd. Sale units were cruised using a variable plot sample.

FEES: \$38,505.00 is due on day of sale. \$9.00 per MBF is due upon removal. These are in

addition to the bid price.

SPECIAL REMARKS: Purchaser may develop existing rock sources called Rollin Rock Pit and/or Spencer Rock

Pit, in accordance with the written Rock Source Development and Plan included in the

road plan.

Rock identified to be used out of a State lands rock pit shall meet specifications as identified within the Road Plan, as determined by the Contract Administrator. If the rock does not meet required specifications, a commercial source shall be used at the

Purchaser's expense.

All Trees 60 inches in DBH and greater shall not be felled except for safety reasons, which must be approved in writing by the Contract Administrator.

Page 2 of 2 12/8/2021

Ν

ROLL WITH IT REGION: COUNTY(S): SALE NAME: Olympic Region AGREEMENT#: None Jefferson TOWNSHIP(S): T26R2W ELEVATION RGE: 429-1960 Common School and Indemnity (3) TRUST(S): Puget Sound Unit 2 2 Unit 1 301 Rollin PT-Q-500-36 Rockpit 0.3 mi PT-Q-500-3603 11 Spencer Creek Rd. becomes the PT- Q-500 0.7 ^{mi} 302 13 18 Map may not be to scale



See attached driving directions for a narrative description of access into each unit.

Narrative driving directions for the Roll With It timber sale

Harvest Units

Unit 1:

Bottom: From the junction of Spencer Creek Rd and Highway 101, follow Spencer Creek for 0.6 miles and turn left onto Buckhorn Rd. Continue for 0.7 miles until reaching the beginning of construction for the BH-52 on the right.

East end: From the junction of Spencer Creek Rd and Buckhorn Rd, continue on Spencer Creek road for 0.9 miles and turn left onto the PT-Q-500-36. Continue for 0.25 miles before reaching the unit.

Top: From the junction of the PT-Q-500 and the PT-Q-500-36, continue a quarter mile up the PT-Q-500 and very left onto the PT-Q-500-33. Continue for 0.7 before reaching the site of new construction of the PT-Q-500-33 that will access the unit.

Unit 2:

West sub-units: From the intersection of the PT-Q-500 and the PT-Q-500-33, continue on the PT-Q-500 for 0.1 miles before reaching the PT-Q-500-32 on your right to access Unit 2C. Continue on the PT-Q-500 for another 0.2 miles before reaching the PT-Q-500-30 on your right to access Unit 2D

Eastern Subunits: From the junction of the PT-Q-500 and the PT-Q-500-38, follow the PT-Q-500-38 for 0.4 miles before reaching Unit 2A. Alternatively, from the intersection of Spencer Creek Rd. and Buckhorn Rd., turn south onto Frenchman's Point Rd. and continue for 1.3 miles. Keep left to start on the Frenchman's Point Bypass Rd. and continue for 0.7 miles before reaching Unit 2A. From this point, continue 0.5 miles to reach Unit 2B and the beginning of construction of the FP-92.

Rollin Rock Pit

The planned rock pit will be located at the end of new construction for the PT-Q-500-38.



SALE NAME: AMERICAN PHAROAH

AUCTION: January 27, 2022 starting at 10:00 a.m., **COUNTY:** Lewis

AGREEMENT NO: 30-101297

Pacific Cascade Region Office, Castle Rock, WA

SALE LOCATION:

Sale located approximately 5 miles west of Centralia

PRODUCTS SOLD

AND SALE AREA:

All timber, except leave trees bounded by yellow "Leave Tree Area" tags, leave trees marked with blue paint, and all down timber existing 5 years prior to the day of sale,

snags, bounded by the following:

White "Timber Sale Boundary" tags with pink "Timber Sale Boundary" flagging and the

D-3000 and D-5000 roads in Unit 1;

White "Timber Sale Boundary" tags with pink "Timber Sale Boundary" flagging and the

D-5000 and D-5400 roads in Unit 2;

White "Timber Sale Boundary" tags with pink "Timber Sale Boundary" flagging and the

D-5300 road in Unit 3.

All forest products above located on part(s) of Sections 8, 9 and 16 all in Township 14

North, Range 3 West, W.M., containing 130 acres, more or less.

CERTIFICATION: This sale is certified under the Sustainable Forestry Initiative® program Standard (cert

no: PwC-SFIFM-513)

ESTIMATED SALE VOLUMES AND QUALITY:

	Avg]	Ring	Total	Total MBF by Grade									
Species	DBH C	ount	MBF		1P	2P	3P	SM	1S	2S	3S	4S	UT
Douglas fir	20.7	6	2,779					649		1,111	800	206	14
Red alder	14.4		728						36	201	166	229	95
Maple	13.9		616						42	166	81	190	137
Cottonwood	15.1		15										15
Sale Total			4,138										

MINIMUM BID: \$1,296,000.00 **BID METHOD:** Sealed Bids

PERFORMANCE

SECURITY: \$100,000.00 **SALE TYPE:** Lump Sum

EXPIRATION DATE: October 31, 2023 **ALLOCATION: Export Restricted**

BID DEPOSIT: \$129,600.00 or Bid Bond. Said deposit shall constitute an opening bid at the appraised

HARVEST METHOD: Cable, Cable-Assist, and Shovel. Harvesting activities are estimated to be 60% cable

harvesting and 40% ground-based harvesting. Ground-based harvesting equipment shall be restricted to slopes of 45% and less, and restricted during saturated soil conditions. See clause H-140 for further harvest requirements. A detailed felling and yarding plan shall be required prior to any harvest activities and approved in writing by the Contract

> Page 1 of 2 12/3/2021

27



Administrator. Ground Based Yarding will not be permitted from November 1 to April

30 unless authorized in writing by the Contract Administrator.

ROADS: 36.88 stations of optional construction. 13.50 stations of optional reconstruction. 197.56

stations of required prehaul maintenance. 4.19 stations of abandonment. Rock used in accordance with the quantities on the ROCK LIST may be obtained from any commercial source at the Purchaser's expense. Road construction will not be permitted from October 1 to April 30 unless authorized in writing by the Contract Administrator. All road work will not be permitted from October 1 to April 30 unless authorized in writing by the Contract Administrator. The hauling of forest products will not be permitted from November 1 to April 30 unless authorized in writing by the Contract Administrator.

ACREAGE DETERMINATION

CRUISE METHOD: The sale acres were determined by GPS. Cruise was completed using variable plot cruise

methods.

FEES: \$70,346.00 is due on day of sale. \$9.00 per MBF is due upon removal. These are in

addition to the bid price.

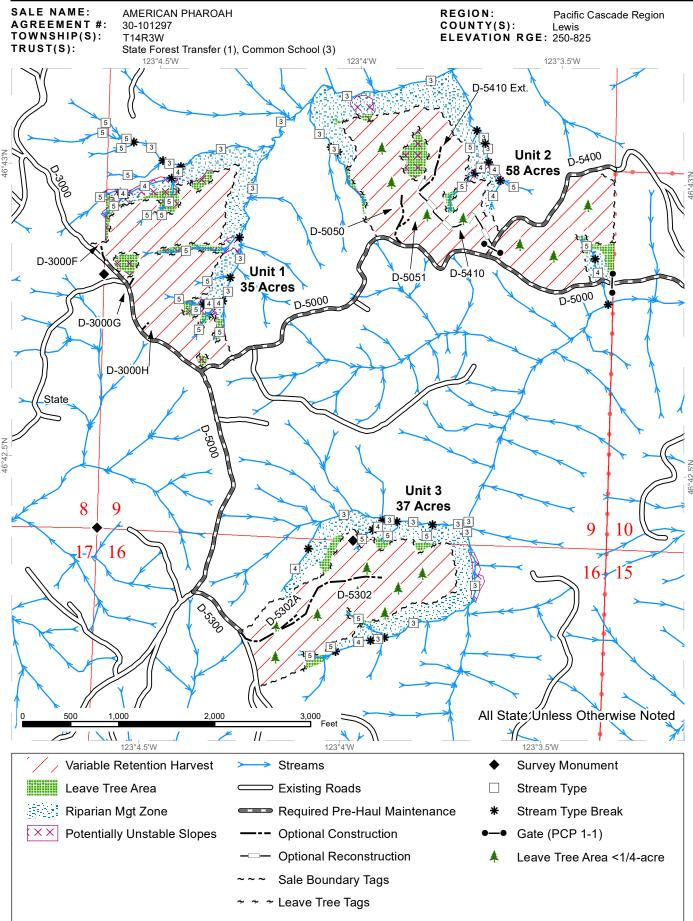
SPECIAL REMARKS: This sale has approximately 649 MBF of DF SM, 543 MBF of high quality DF 2 saw,

and 103 MBF high quality DF 3 saw. See cruise for further details.

See driving map for gate locations. PCP 1-1 gate keys may be obtained from the Pacific

Cascade Region office.

Page 2 of 2 12/3/2021



Ν

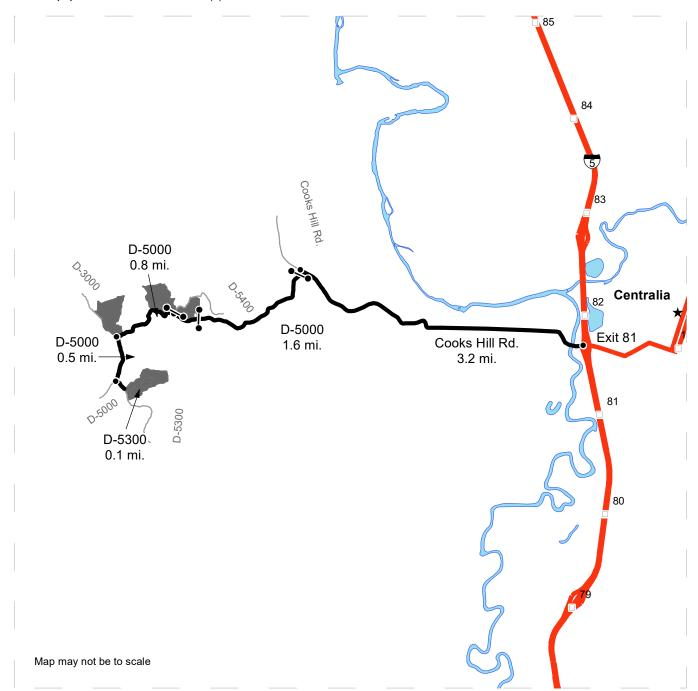
SALE NAME: AMERICAN PHAROAH

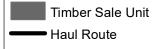
AGREEMENT#: 30-101297 TOWNSHIP(S): T14R3W

TRUST(S): State Forest Transfer (1)

REGION: Pacific Cascade Region

COUNTY(S): Lewis ELEVATION RGE: 275-741





Other Road

Milepost Markers



Distance Indicator

•- Gate (PCP 1-1)

DRIVING DIRECTIONS:

From I-5 head West on Cooks Hill Rd. (exit 81) for 3.2 miles.

Turn left onto the D-5000 and continue for 1.6 miles. Unit 2 is north of the yellow gate at the D-5000/D-5400 intersection.

Continue (straight) on the D-5000 for 0.8 miles.

Unit 1 is located North of the D-3000/D-5000 intersection.

Continue (left) on the D-5000 for 0.5 miles.

Turn left onto the D-5300 and continue for 0.1 miles to arrive at Unit 3.



SALE NAME: SECRET SQUIRREL AGREEMENT NO: 30-101882

AUCTION: January 27, 2022 starting at 10:00 a.m., COUNTY: Lewis

Pacific Cascade Region Office, Castle Rock, WA

SALE LOCATION: Sale located approximately 7 miles south of Mossyrock

PRODUCTS SOLD

AND SALE AREA: All timber except leave trees marked with blue paint, leave trees marked with "Leave

Tree Area" tags, all down timber greater than 48 inches and all down timber existing 5

years prior to day of sale bounded by the following:

Unit 1 and 2, white "Timber Sale Boundary" tags, pink flagging and reprod;

Unit 3, white "Timber Sale Boundary" tags, pink flagging, reprod and the W-540 road;

Unit 4, white "Timber Sale Boundary" tags, pink flagging, reprod and the W-546 road;

Unit 5, white "Timber Sale Boundary" tags, pink flagging, reprod and the W-540 road;

Unit 6 R/W and Unit 7 R/W, orange "Right of Way" tags and pink flagging;

All forest products above located on part(s) of Sections 17, 18 and 20 all in Township 11 North, Range 3 East, Sections 13, 24 and 25 all in Township 11 North, Range 2 East,

W.M., containing 201 acres, more or less.

CERTIFICATION: This sale is certified under the Sustainable Forestry Initiative® program Standard (cert

no: PwC-SFIFM-513)

ESTIMATED SALE VOLUMES AND QUALITY:

	Avg l	Ring	Total									
Species	DBH C	ount	MBF	1P	2P	3P	SM	1S	2S	3S	4S	UT
Douglas fir	22.4	6	7,461				224	:	5,571	1,392	218	56
Hemlock	16.4		1,038						629	305	57	47
Red alder	15.3		719					5	175	230	278	31
Maple	16.7		162						75	17	35	35
Red cedar	18.8		88							74	14	
Cottonwood	26.6		58					54	3			1
Noble fir	32		14						13	1		
Sale Total			9,540									

MINIMUM BID: \$3,769,000.00 BID METHOD: Sealed Bids

PERFORMANCE

SECURITY: \$100,000.00 SALE TYPE: Lump Sum

EXPIRATION DATE: October 31, 2023 **ALLOCATION:** Export Restricted

BID DEPOSIT: \$376,900.00 or Bid Bond. Said deposit shall constitute an opening bid at the appraised

price.

Page 1 of 2 12/3/2021

31



HARVEST METHOD: Cable, Shovel, Cable-Assist, and Ground based equipment. This sale can be harvested with cable systems, including cable assist, shovel and 6 wheeled chained skidder. This sales is estimated to be 15% cable based harvest systems and 85% ground based harvest systems. Ground based yarding equipment will not be permitted on sustained slopes over 45%. Self-Leveling ground based yarding equipment will not be permitted on sustained slopes over 65%. Cable assist operations will not be permitted on sustained slopes over 75%. See H-140 for further details. Yarding will not be permitted from October 1 to April 30 unless authorized in writing by the Contract Administrator.

ROADS:

24.54 stations of required construction. 56.24 stations of optional construction. 7.20 stations of optional reconstruction. 793.70 stations of required prehaul maintenance.

Rock used in accordance with the quantities on the ROCK LIST may be obtained from the W-545 Pit located in Section 13, T11N, R2E, WM. or a potential source located on Spur A in Section 24, T11N, R2E WM. on state land at no charge to the Purchaser. Purchaser shall obtain written approval from the Contract Administrator for the use of material from any other source.

Rock used in accordance with the quantities on the ROCK LIST may be obtained from the following existing stockpiles on state land at no charge to the Purchaser. Purchaser shall not remove additional yardage without prior written approval from the Contract Administrator.

- -W520 Stockpile located in Section 28, T11N, R2E, WM. -500 Stockpile located in Section 14, T11N, R3E, WM.
- See Section 6-3 in the Road Plan for further details.

ACREAGE DETERMINATION

CRUISE METHOD: The sale acres were determined by GPS. The sale area was cruised using a variable plot

cruise method.

FEES: \$5,300.00 is due within 30 days of sale paid to Weyerhaeuser Company for RUP and

approximately 9 MBF of timber. \$162,180.00 is due on day of sale. \$9.00 per MBF is

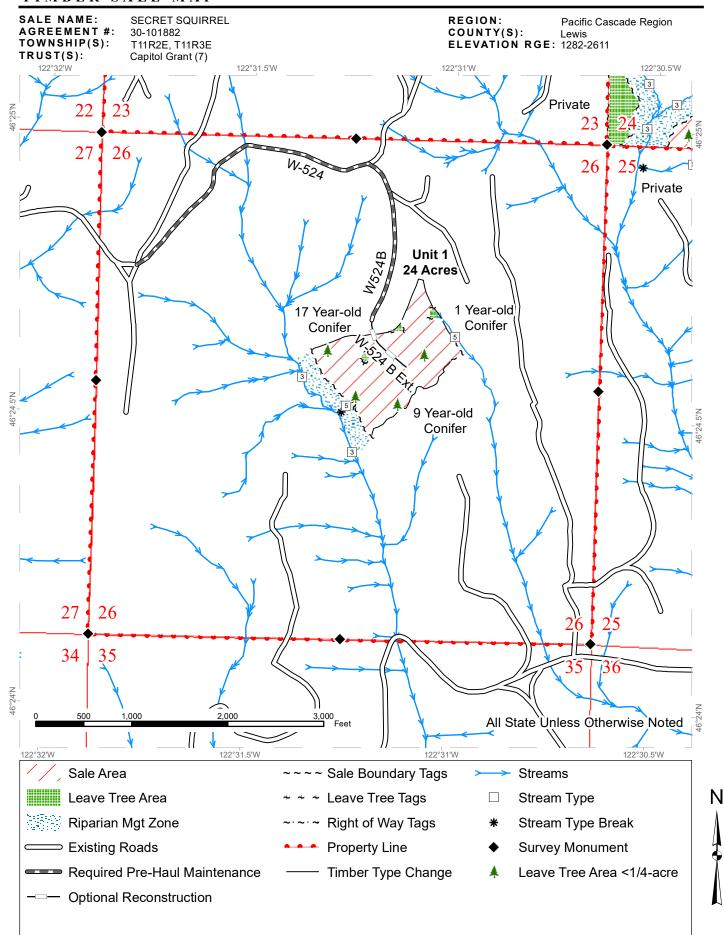
due upon removal. These are in addition to the bid price.

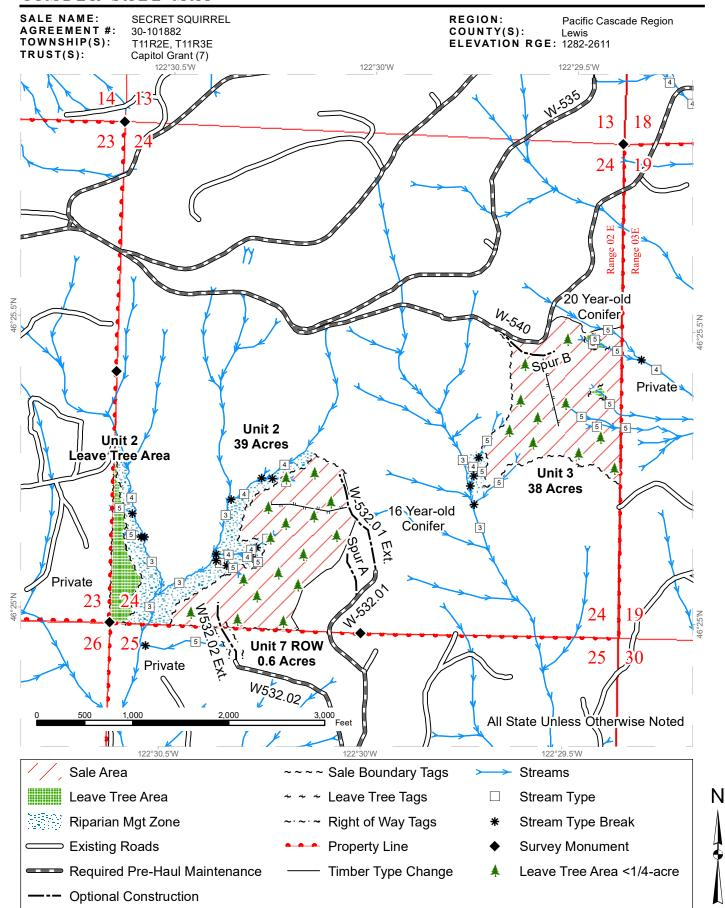
SPECIAL REMARKS: This sale has approximately 224 MBF of SM DF, 2,460 MBF of High Quality 2 saw DF,

344 MBF High Quality 3 Saw DF, see cruise for details. See driving map for gate locations. ABA gate keys may be obtained from the Pacific Cascade Region office.

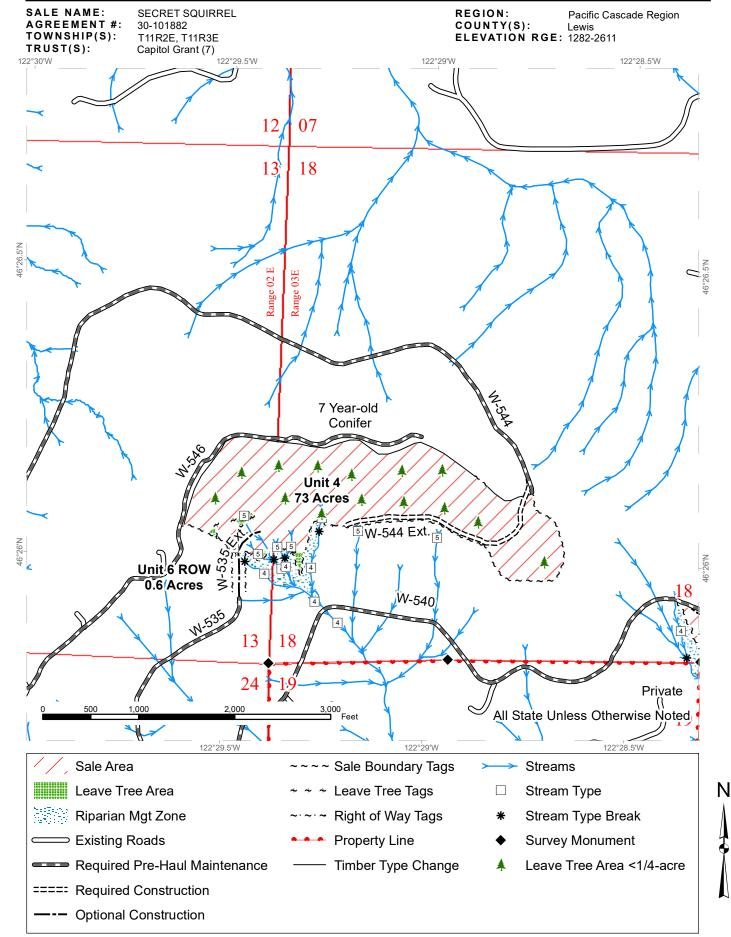
No haul or other traffic shall use the W-540 private drive or Salmon Creek Road East on weekends, State recognized Holidays or from 7 p.m. to 7 a.m. on weekdays.

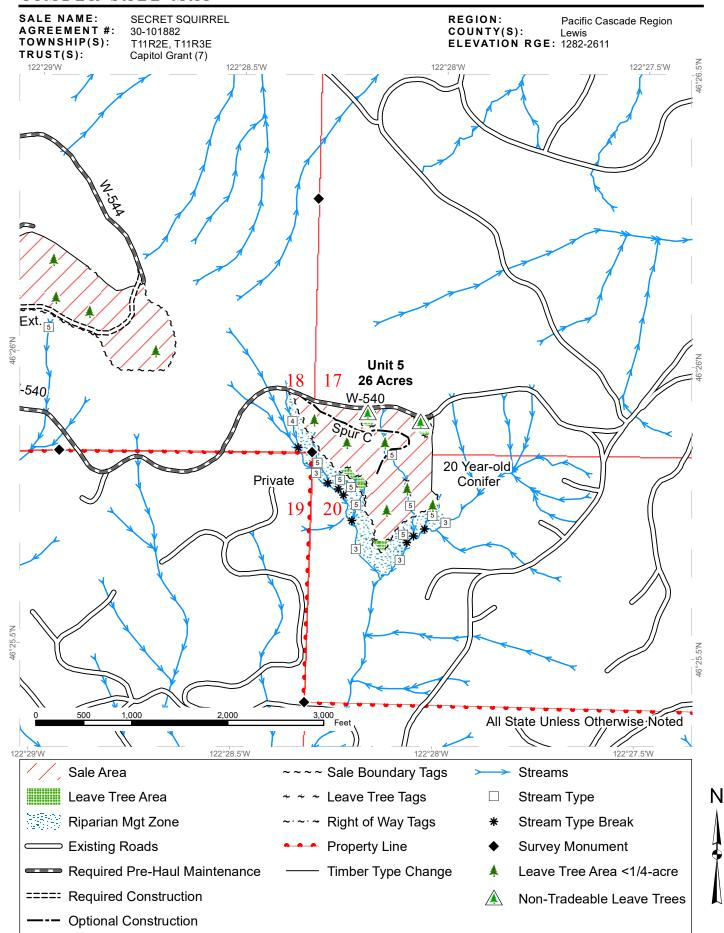
> Page 2 of 2 12/3/2021

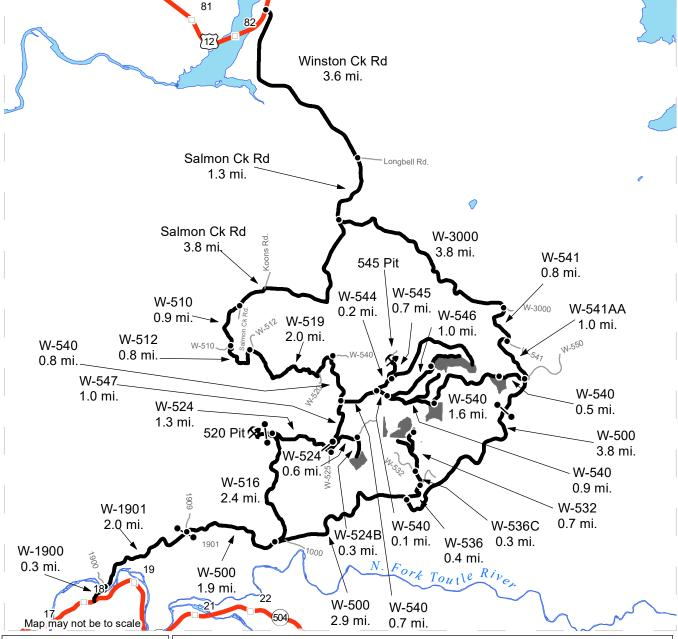




Designated Skid Trail







Timber Sale Unit Milepost Markers • Haul Route Other Road Highway

Distance Indicator

Gate (Weyco ABA)

Rock Pit

DRIVING DIRECTIONS:

From US HWY 12 (milepost 82.7): Turn Southeast onto Winston Creek Road and follow for 3.6 miles. Stay straight onto Salmon Ck Rd and follow for 1.3 miles.

Turn left onto the W-3000 and follow for 3.8 miles. Stay right onto the W-541 and follow for 0.8 miles. Stay right again onto the W-541AA following the main road another 1.0 miles. For units 1, 3-6 turn a hard right onto the W-540 and follow for 0.5 miles to Unit 5.

Continue on the W-540 1.6 miles to Unit 3. Continue on the W-540 0.9 miles and turn right onto the W-546 and follow 1.0 miles to Unit 3

For Unit 1 stay straight on the W-540 and follow for 0.8 miles. Turn left onto the W-547 and follow for 1.0 miles. Swithback left onto the W-524 and follow for 0.6 miles. Turn right onto the W-524B and follow to the end for Unit 1

For Unit 2, from the top of the W-541AA turn right and stay left onto the W-500. Follow for 3.8 miles. Turn right onto the W-536 follow for 0.4 miles staving right up the hill. Turn left onto the W-536C follow for 0.3 miles. Turn right onto the W-532 and stay up the hill to the end. Unit 2 is through the reprod to the left.



SALE NAME: SEATTLE RIDGE AGREEMENT NO: 30-100499

AUCTION: January 25, 2022 starting at 10:00 a.m., COUNTY: Mason

South Puget Sound Region Office, Enumclaw, WA

SALE LOCATION: Sale located approximately 14 miles north of Hoodsport.

PRODUCTS SOLD

AND SALE AREA: All timber, except trees marked with blue paint or bounded out by yellow leave tree area

tags bounded by the following: white timber sale boundary tags, and the USFS 2469 Road in Unit #1; white timber sale boundary tags, timber type change marked with pink flagging, and the 2485 Road in Unit #2; white timber sale boundary tags, the 2485 Road, and timber type change marked with pink flagging in Unit #3; white timber sale boundary tags, timber type change marked with pink flagging, the USFS 2480 Road, and private

property line marked with white Carsonite posts in Unit #4;

All timber marked with orange right of way tags, except that title to timber within the right of way tags is not conveyed to the Purchaser unless the road segment is actually

constructed in ROW Units #5, #7, and #8;

All timber, except trees with a double band of blue paint bounded by orange right of way tags, except that title to timber within the right of way tags is not conveyed to the

Purchaser unless the road segment is actually constructed in ROW Unit #6;

All timber marked with orange right of way tags in ROW Units #9, and #10;

All forest products above located on part(s) of Sections 18, 19, 20, 21 and 29 all in

Township 24 North, Range 3 West, W.M., containing 172 acres, more or less.

CERTIFICATION: This sale is certified under the Sustainable Forestry Initiative® program Standard (cert

no: PwC-SFIFM-513)

ESTIMATED SALE VOLUMES AND QUALITY:

	Avg 1	Ring	Total			N	IBF by	Grade				
Species	DBH C	ount	MBF	1P	2P	3P	SM	1S	2S	3S	4S	UT
Douglas fir	17.2	7	4,010				41	2	2,170	1,339	460	
Hemlock	14.4	8	708						237	311	160	
Red cedar	15.1		667							500	167	
Red alder	12.4		23						7	2	14	
Cottonwood	25.5		20					20				
Maple	10.6		12								12	
Sale Total			5,440									

MINIMUM BID: \$2,151,000.00 BID METHOD: Sealed Bids

PERFORMANCE

SECURITY: \$100,000.00 SALE TYPE: Lump Sum

EXPIRATION DATE: October 31, 2024 **ALLOCATION:** Export Restricted

Page 1 of 2 12/3/2021

39



BID DEPOSIT: \$215,100.00 or Bid Bond. Said deposit shall constitute an opening bid at the appraised

price.

HARVEST METHOD: Harvest activities are estimated to be 60 percent ground based harvest and 40 percent

uphill cable. Cable and ground based equipment, with cable-tethered equipment limited to sustained slopes 75 percent or less, self-leveling equipment limited to sustained slopes 65 percent or less, and all other ground based equipment limited to sustained slopes 45 percent or less. Yarding may be restricted during wet weather if rutting becomes

excessive, per clause H-017.

Falling, yarding and timber haul will not be permitted on weekends or State recognized holidays, unless authority to do so is granted, in writing, by the Contract Administrator.

ROADS: 49.52 stations of required construction. 97.53 stations of optional construction. 297.04

stations of required prehaul maintenance. 61.80 stations of abandonment, if constructed. Purchaser maintenance on the 400, 2420, 2485, and 2485 Ext roads and Spurs 1 - 6.

Designated maintenance on all other roads used.

Rock for this proposal may be obtained from the State owned 400 and Wedge Rock Pits at no cost to the Purchaser or any commercial rock source at the Purchaser's expense. Rock source development will be required per Section 6 in the Road Plan and according to the Rock Source Development Plan if the 400 and Wedge Rock Pits are used.

Operation of road construction equipment will not be permitted on weekends or State recognized holidays, unless authority to do so is granted, in writing, by the Contract Administrator.

ACREAGE DETERMINATION

CRUISE METHOD: Acreage was determined by traversing boundaries by GPS. GPS data files are available at

DNR's website for timber sale auction packets. See Cruise narrative for cruise method.

FEES: \$92,480.00 is due on day of sale. \$9.00 per MBF is due upon removal. These are in

addition to the bid price.

SPECIAL REMARKS: This sale contains high-quality Douglas fir, see Cruise for details.

If Spur 3 is constructed, trees within the clearing limits that are marked with a double band of blue paint are to be left on site in locations approved by the Contract

Administrator.

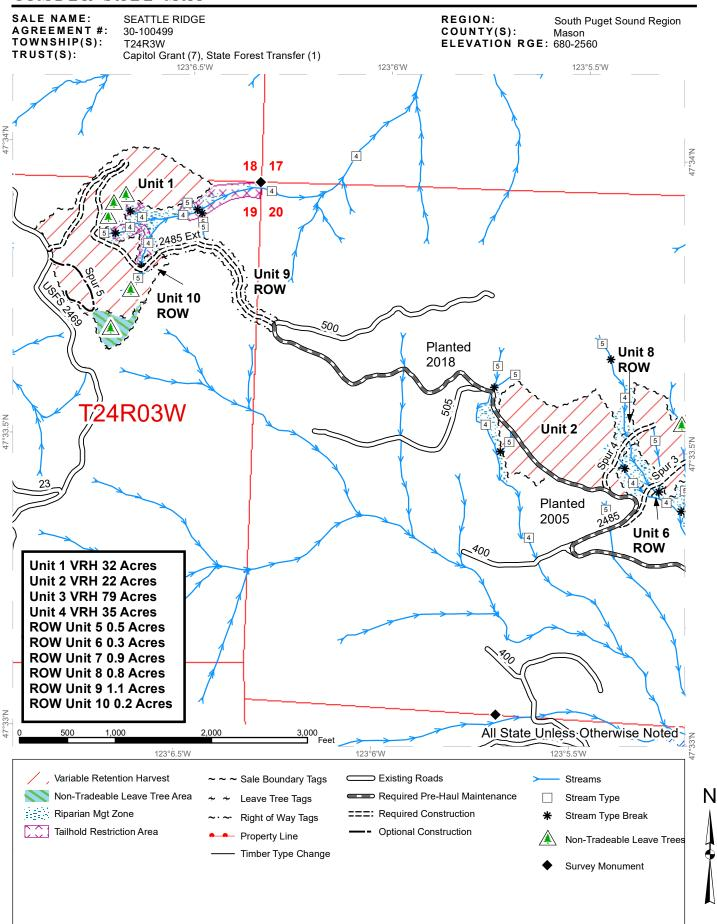
Cut all vine maple within the harvest units, leaving a stump no more than 12 inches in height.

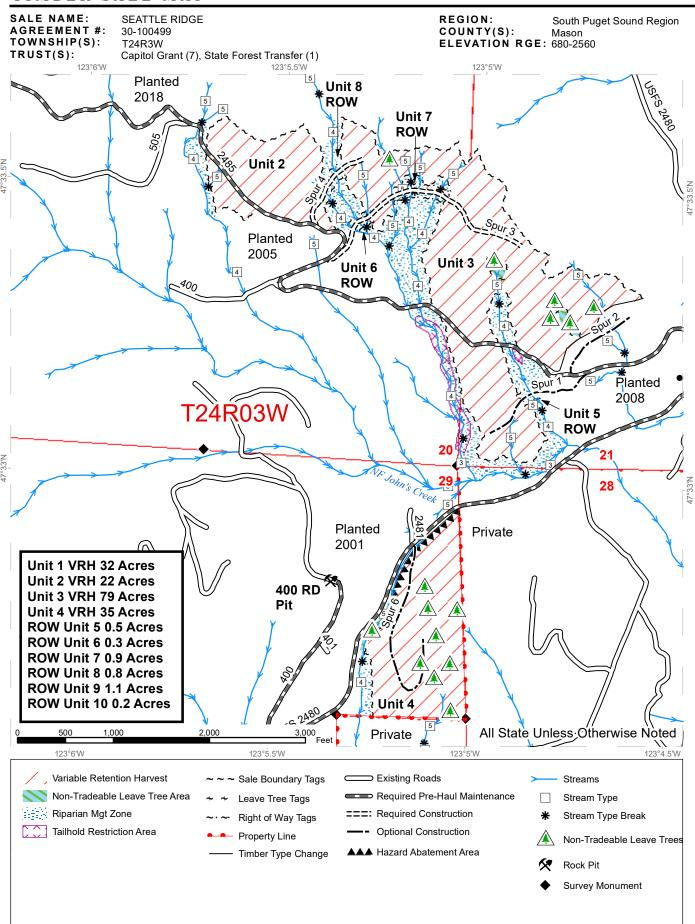
Purchaser must provide a written Extreme Hazard Abatement Plan, which meets the requirements of contract clause S-020. Hazard Abatement is required within a minimum of 100 feet along the USFS 2480 Road within Unit #4.

For the safety of the public, please remove all string from string boxes from roads used during appraising or cruising this sale.

See map for gate locations. Gate keys may be obtained by contacting the South Puget Sound Region Office at 360-825-1631 or by contacting John Coble at 360-801-6915.

Page 2 of 2 12/3/2021





Ν

DRIVING MAP SEATTLE RIDGE South Puget Sound Region SALE NAME: **REGION:** AGREEMENT#: 30-100499 COUNTY(S): Mason TOWNSHIP(S): T24R3W ELEVATION RGE: 680-2560 TRUST(S): Capitol Grant (7), State Forest Transfer (1) 18 17 14 16 15 14 Unit 1 Unit 2 2485 Unit 3 USFS 2485 23 0.9 Miles 22 50 23 0.4 Miles 20 0.8 Miles T24R03W 400 RD Pit 24R04W 0.9 Miles 400 RD Unit 4 0.4 Miles 320 26 51 27 0.3 Miles 28 **USFS 2480** 0.7 Miles [101] **USFS 24** 7321 2.1 Miles 31 **Hoodsport** 53 34 54 10.5 Miles USFS 24 36 2.9 Miles Jorstad. Creek Rd. 322 6 2420 RD Wedge Pit 5 0.2 Miles T23R03W T23R04W 12 11 8 Map may not be to scale

Timber Sale Unit ■ Haul Route Other Road View Only Route Milepost Markers Distance Indicator Gate (A383) Rock Pit Open Water

DRIVING DIRECTIONS:

From Hoodsport: Travel north on US101 for 10.5 miles.

Turn left onto USFS 24 Road (Jorstad Creek Road) then travel 2.1 miles to the 2480 Road. Stay right onto the 2480 Road and travel 1.5 miles to Unit 4.

Continue on the 2480 0.9 miles then turn left onto 2485 Road and go through Gate #33.

Travel 0.4 miles to Unit 3 then another 0.8 miles to Unit 2.

Page 3 of 3

Continue on the 2485 0.9 miles to the 500 Road Junction

where the 2485 Ext. (old grade) goes left at top of ridge.

Park here and walk 0.3 mile on 2485 Ext. to Unit 1.

Ν



SALE NAME: MASTER LINK

AGREEMENT NO: 30-101110

AUCTION: January 25, 2022 starting at 10:00 a.m., COUNTY: Mason

South Puget Sound Region Office, Enumclaw, WA

SALE LOCATION: Sale located approximately 15 miles north of Hoodsport.

PRODUCTS SOLD

AND SALE AREA: All timber, except trees marked with blue paint or bounded out by yellow leave tree area

tags bounded by the following: white timber sale boundary tags, timber type change, and

the 1500 and 1540 roads in Unit #1;

All forest products above located on part(s) of Sections 23, 26 and 27 all in Township 23

North, Range 4 West, W.M., containing 72 acres, more or less.

CERTIFICATION: This sale is certified under the Sustainable Forestry Initiative® program Standard (cert

no: PwC-SFIFM-513)

ESTIMATED SALE VOLUMES AND QUALITY:

	Avg I	Ring	Total			N	ABF by	Grade				
Species	DBH C	ount	MBF	1P	2P	3P	SM	1 S	2S	3S	4S	UT
Douglas fir	16.6	8	2,525					1	,422	870	233	
Hemlock	11.5		528						91	271	166	
Red cedar	11.9		53							32	21	
Sale Total			3,106									

MINIMUM BID: \$1,318,000.00 BID METHOD: Sealed Bids

PERFORMANCE

SECURITY: \$100,000.00 SALE TYPE: Lump Sum

EXPIRATION DATE: October 31, 2023 **ALLOCATION:** Export Restricted

BID DEPOSIT: \$131,800.00 or Bid Bond. Said deposit shall constitute an opening bid at the appraised

price.

HARVEST METHOD: Harvest activities are estimated to be 80 percent ground based harvest and 20 percent

uphill cable. Cable and ground based equipment, with cable-tethered equipment limited to sustained slopes 80 percent or less, self-leveling equipment limited to sustained slopes 60 percent or less, ground based equipment, except rubber tired skidders limited to sustained slopes 45 percent or less, and rubber tired skidders limited to sustained slopes of 30 percent or less. Yarding may be restricted during wet weather if rutting becomes

excessive, per clause H-017.

Falling and yarding will not be permitted on weekends or State recognized holidays,

unless approved in writing by the Contract Administrator.

ROADS: 33.33 stations of optional construction. 256.99 stations of required prehaul maintenance.

33.33 stations of required abandonment, if constructed. Purchaser maintenance on Spurs

1 and 2. Designated maintenance on all other roads used.

Page 1 of 2 12/3/2021

45



Rock for this proposal can be obtained from the State owned 1540 Pit at no cost to the Purchaser or any commercial rock source at the Purchaser's expense. Rock source development may be required, which involves clearing, drill and shoot, and processing per Road Plan clause 0-12, Section 6 and as specified in the Rock Source Development Plan.

The operation of road construction equipment, and rock haul will not be permitted from October 1 to April 30, nor on weekends or State recognized holidays, unless authority to do so is granted, in writing, by the Contract Administrator. If permission is granted to operate from October 1 to April 30, the Purchaser shall comply with a maintenance plan per Road Plan clause 1-26. The hauling of forest products will not be permitted from October 1 to April 30 unless authorized in writing by the Contract Administrator nor on weekends or State recognized holidays. If permission is granted to operate from October 1 to April 30, preventative measures may be required to protect water, soil, roads and other forest assets.

ACREAGE DETERMINATION

CRUISE METHOD: Unit acreage was determined by traversing boundaries by GPS. GPS data files are

available at DNR's website for timber sale packets. See cruise narrative for cruise

method.

FEES: \$52,802.00 is due on day of sale. \$9.00 per MBF is due upon removal. These are in

addition to the bid price.

SPECIAL REMARKS: This sale contains Douglas-fir high quality logs and poles.

Cut all vine maple within the harvest unit, leaving a stump no more than 12 inches in height.

Provide, install and maintain caution signs along the haul route at locations to be determined by the Contract Administrator.

For the safety of the public, please remove from roads all string from string boxes used during appraising or cruising this sale.

Page 2 of 2 12/3/2021

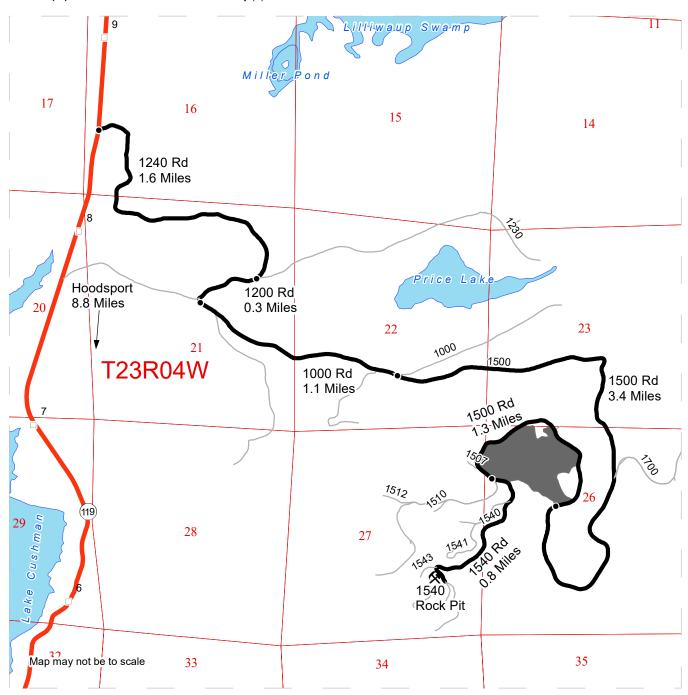
Ν

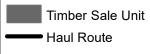
SALE NAME: MASTER LINK

REGION: South Puget Sound Region

AGREEMENT#: 30-101110 COUNTY(S): Mason TOWNSHIP(S): T23R4W ELEVATION RGE: 800-1840

TRUST(S): Common School and Indemnity (3)





Other Road

Milepost Markers

Distance Indicator

Open Water

Rock Pit

DRIVING DIRECTIONS:

"From Hoodsport: Drive north on SR-119 8.8 miles. Turn east on 1240 Road and drive 1.6 miles.

To the harvest unit and 1540 Pit: Turn west on the 1200 Road and drive 0.3 miles. Turn east on the 1000 Road and drive 1.1 miles.

Turn south on the 1500 Road and drive 3.4 miles to Unit1.

To the 1540 Pit: continue on the 1500 Road for 1.3 miles. turn West on the 1540 road and drive 0.8 miles to the 1540 Pit."



SALE NAME: SPECIAL CHARACTERS AGREEMENT NO: 30-100607

AUCTION: January 27, 2022 starting at 10:00 a.m., COUNTY: Pacific

Pacific Cascade Region Office, Castle Rock, WA

SALE LOCATION: Sale located approximately 11 miles West of Doty, WA

PRODUCTS SOLD

AND SALE AREA: All timber, except leave trees bound by yellow "Leave Tree Area" tags, leave trees

marked with blue paint, and all down timber existing 10 years prior to the day of sale,

and snags bounded by the following;

Units 1 & 2: white "Timber Sale Boundary" tags and pink "Timber Harvest Boundary"

flagging, reprod and yellow "Leave Tree Area" tags with pink "Timber Harvest

Boundary" flagging.

Unit 3, ROW white "Timber Sale Boundary" tags and pink "Timber Harvest Boundary"

flagging.

All forest products above located on part(s) of Sections 15, 16 and 21 all in Township 13

North, Range 6 West, W.M., containing 114 acres, more or less.

CERTIFICATION: This sale is certified under the Sustainable Forestry Initiative® program Standard (cert

no: PwC-SFIFM-513)

ESTIMATED SALE VOLUMES AND QUALITY:

	Avg Ring	Total			N	IBF by	Grade				
Species	DBH Count	MBF	1P	2P	3P	SM	1S	2S	3S	4S	UT
Douglas fir	20	3,541				403	2	2,009	942	164	23
Hemlock	17	2,779					1	,557	1,014	187	21
Red alder	14	55						6	15	26	8
Sale Total		6,375									

MINIMUM BID: \$1,906,000.00 BID METHOD: Sealed Bids

PERFORMANCE

SECURITY: \$100,000.00 SALE TYPE: Lump Sum

EXPIRATION DATE: October 31, 2023 **ALLOCATION:** Export Restricted

BID DEPOSIT: \$190,600.00 or Bid Bond. Said deposit shall constitute an opening bid at the appraised

price.

HARVEST METHOD: Cable systems, shovels and tracked skidders are allowed for harvest operations. This sale

is estimated to be 15% cable and 85% ground based harvest.

ROADS: 84.65 stations of optional construction. 557.50 stations of required prehaul maintenance.

Rock for construction and pre-haul maintenance under this contract may be obtained at no cost to the Purchaser from the following rock source; the Upper Mill Ridge Quarry located in Section 21, Township 13 North, Range 06 West, WM. Rock used in

Page 1 of 2 12/3/2021

49



accordance with the quantities on the ROCK LIST may be obtained from any commercial source at the Purchaser's expense. Rock sources are subject to written approval by the Contract Administrator before their use. Road construction will not be permitted from November 1 to April 30 unless authorized in writing by the Contract Administrator. Road work will not be permitted from October 1 to April 30 unless authorized in writing by the Contract Administrator. HPA seasonal requirements for footing repair on arch pipe at station 1+50 on 8210. See Road Plan 1-11 for additional information. The hauling of forest products will not be permitted from November 1 to April 30 unless authorized in writing by the Contract Administrator.

ACREAGE DETERMINATION

CRUISE METHOD: The sale acres were determined by GPS delineation. Cruise was completed using variable

plot cruise methods.

FEES: \$108,375.00 is due on day of sale. \$9.00 per MBF is due upon removal. These are in

addition to the bid price.

SPECIAL REMARKS: This sale has approximately 403 MBF of special mill DF, 425 MBF high quality 2 saw

DF, 1750 MBF of high quality 3 saw DF, see cruise for details.

Wildlife Timing Restriction in Unit 1: No operations between April 1 to August 31 for

Northern Spotted Owl critical nesting season.

PCP 1-1 gate keys may be obtained from the Pacific Cascade Region office.

Page 2 of 2 12/3/2021

Ν

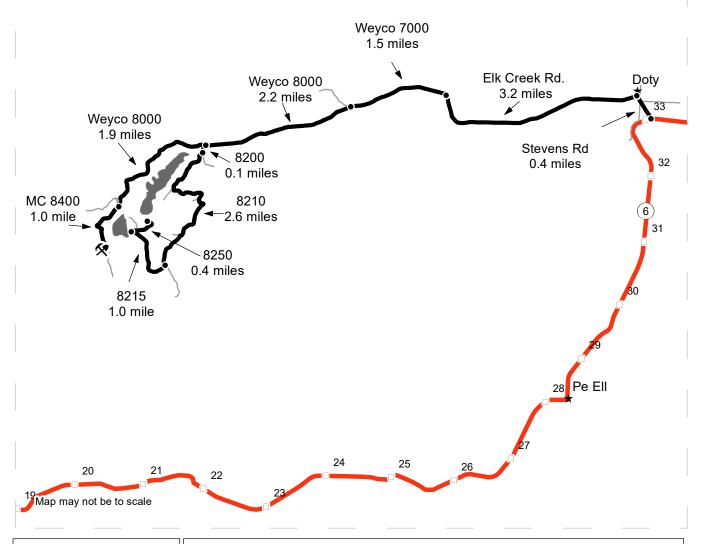
SALE NAME: SPECIAL CHARACTERS

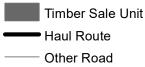
AGREEMENT#: 30-100607 TOWNSHIP(S): T13R6W

TRUST(S): Common School and Indemnity (3)

REGION: Pacific Cascade Region

COUNTY(S): Pacific ELEVATION RGE: 856-1582





Milepost Markers

Distance Indicator

Rock Pit

★ Town

DRIVING DIRECTIONS:

From Milepost 33 on State Route 6 turn north onto Stevens road for 0.4 miles to Elk Creek Rd. Travel on Elk Creek Rd. for 3.2 miles to the Weyco 8000. Continue on the Weyco 8000 for 3.7 miles to the intersection with the 8200

To the Upper Mill Ridge Quarry:

Continue on the 8000 for 1.9 miles to the 8400 on the left and travel on the 8400 for 1.0 miles to the Upper Milll Ridge Quarry

To the harvest units:

From the intersection of the Weyco 8000 and the 8200 take a left on the 8200 continue for 0.1 miles to the 8210 on the right. Travel on the 8210 for 2.6 miles to the 8250 on the right travel on the 8250 for 1.0 miles to the 8250 L which leads to unit 1 or continue past the 8253 for 0.4 miles to the 8250 Ext. which leads to Units 2 and 3



SALE NAME: AMERICANA AGREEMENT NO: 30-100317

AUCTION: January 26, 2022 starting at 10:00 a.m., COUNTY: Skagit

Northwest Region Office, Sedro Woolley, WA

SALE LOCATION: Sale located approximately 13 miles east of Arlington, WA.

PRODUCTS SOLD AND SALE AREA:

EA: All timber bounded by white timber sale boundary tags and the BC-83 and BC-86 roads, except cedar salvage (cedar snags, preexisting dead and down cedar trees and cedar logs), trees marked with blue paint on the bole and root collar, and forest products tagged out

by yellow leave tree area tags in Unit #1.

All timber (including preexisting dead and down cedar trees and cedar logs) bounded by white timber sale boundary tags, except preexisting dead and down cedar trees and cedar logs marked with blue paint, cedar snags, trees marked with blue paint on the bole and root collar, and forest products tagged out by yellow leave tree area tags in Unit #2.

All timber bounded by white timber sale boundary tags, except cedar salvage (cedar snags, preexisting dead and down cedar trees and cedar logs), trees marked with blue paint on the bole and root collar, and forest products tagged out by yellow leave tree area tags in Units #3 and #5.

All timber bounded by white timber sale boundary tags and the WB-ML Road, except cedar salvage (cedar snags, preexisting dead and down cedar trees and cedar logs), trees marked with blue paint on the bole and root collar, and forest products tagged out by yellow leave tree area tags in Unit #4.

All timber (including preexisting dead and down cedar trees and cedar logs) bounded by orange right-of-way tags.

All forest products above located on part(s) of Sections 22, 26, 27, 33 and 34 all in Township 33 North, Range 7 East, W.M., containing 61 acres, more or less.

CERTIFICATION:

This sale is certified under the Sustainable Forestry Initiative® program Standard (cert no: PwC-SFIFM-513)

ESTIMATED SALE VOLUMES AND QUALITY:

	Avg	Ring	Total			N	IBF by	Grade	;			
Species	DBH C	Count	MBF	1P	2P	3P	SM	1S	2S	3S	4S	UT
Douglas fir	26	11	1,052			55	128		705	129	23	12
Hemlock	18		785						392	306	63	24
Silver fir	16		186						45	111	27	3
Red cedar	18		113							95	18	
Red alder	15		56						20	6	19	11
Cedar Salvage			18									18
Cottonwood	16		6								6	
Sale Total			2,216									

MINIMUM BID: \$646,000.00 BID METHOD: Sealed Bids

Page 1 of 3 12/3/2021

55



PERFORMANCE

SECURITY: \$100,000.00 SALE TYPE: Lump Sum

EXPIRATION DATE: March 31, 2024 **ALLOCATION:** Export Restricted

BID DEPOSIT: \$64,600.00 or Bid Bond. Said deposit shall constitute an opening bid at the appraised

price.

HARVEST METHOD: Cable or tethered equipment (See below for restrictions); shovel, forwarder or feller-

buncher/harvester on sustained slopes 30% or less; tracked skidder on sustained slopes 25% or less; self-leveling equipment on sustained slopes 30% or less (See below for

restrictions).

Purchaser must obtain prior written approval from the Contract Administrator for areas as to where to utilize tethered or self-leveling equipment prior to use. If ground disturbance is causing excessive damage, as determined by the Contract Administrator, the equipment will no longer be authorized. Falling and Yarding will not be permitted from November 1 to March 31 unless authorized in writing by the Contract Administrator (THIS PERTAINS TO GROUND-BASED EQUIPMENT ONLY) to reduce soil damage and

erosion.

ROADS: 63.66 stations of required construction. 14.70 stations of optional construction. 264.48

stations of required prehaul maintenance. 14.70 stations of abandonment, if built. Rock may be obtained from the following source(s) on State land at no charge to the Purchaser: Obligato Pit at station 243+86 of the BC-42 Road. Whitman 1 Pit at station 24+38 of the WB-2802 Road. Whitman 2 Pit at station 101+06 of the WB-ML Road. BC-

69 Pit at station 364+16 of the BC-ML Road.

In addition, a stockpile of 1 1/2-inch-minus crushed surfacing rock is available in the WB-

2802 Pit at station 12+71 of the WB-2802 Road.

Development of existing rock source will involve clearing, stripping, drilling, shooting,

and processing rock to generate riprap, shot rock and 3-inch-minus ballast rock.

An estimated total quantity of rock needed for this proposal: 1,064 cubic yards of riprap, 3,693 cubic yards of ballast rock, 2,670 cubic yards of shot rock and 16 cubic yards of 1

½-inch-minus crushed surfacing rock.

Road work and the hauling of rock will not be permitted from November 1 to March 31 unless authorized in writing by the Contract Administrator to reduce soil damage and siltation. The hauling of forest products will not be permitted from November 1 to March 31 unless authorized in writing by the Contract Administrator to reduce soil damage and

siltation.

ACREAGE DETERMINATION

CRUISE METHOD: Acres determined by GPS traverse. Cruise was conducted via variable plot sample type.

See Cruise Narrative for further details. Shapefiles of units are available upon request

after the BNR meeting in which the sale is presented.

FEES: \$37,672.00 is due on day of sale. \$9.00 per MBF is due upon removal. These are in

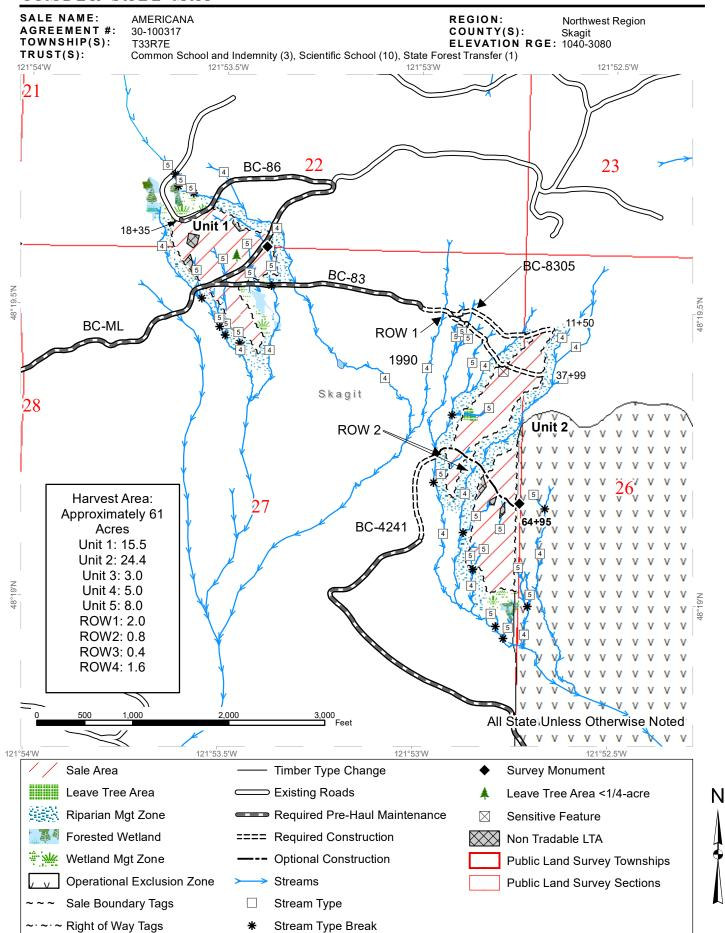
addition to the bid price.

SPECIAL REMARKS: 1. HQ DF noted within the sale area. See cruise for further details.

Page 2 of 3 12/3/2021

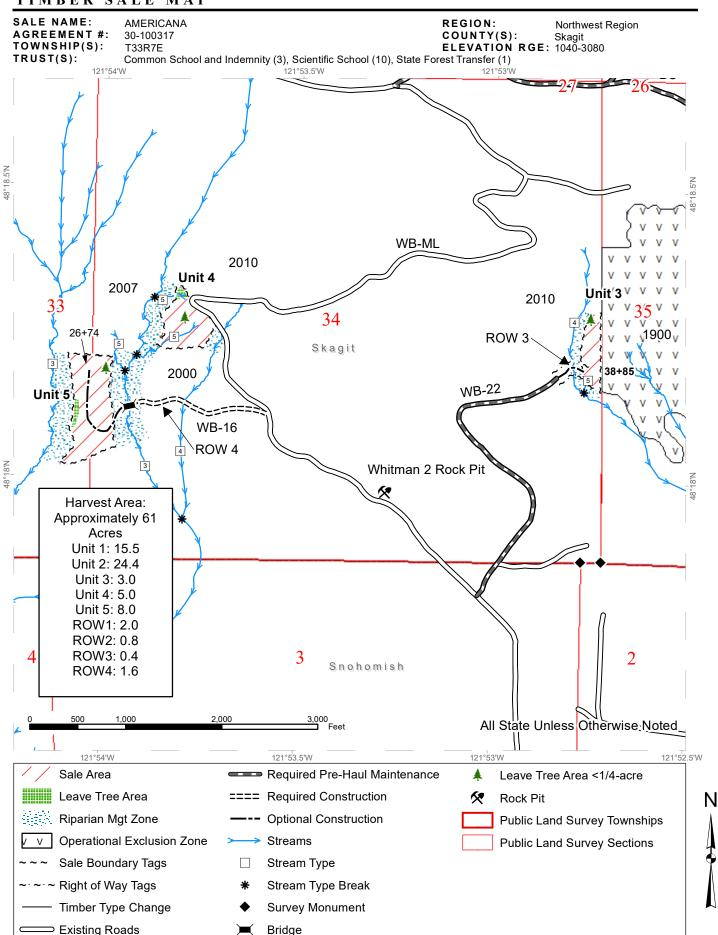


2. CEDAR SALAVGE: The DNR's standard conversion factor is 600 board feet per cord (cord = 128 cubic feet). Cedar salvage forest products removed on a cord basis will be converted to MBF for payment purposes. An estimate of approximately 30 cords total, which equates to approximately 18 mbf, of cedar is available for removal in Unit #2 and right-of-way.



Modification Date: anss490 9/22/2021

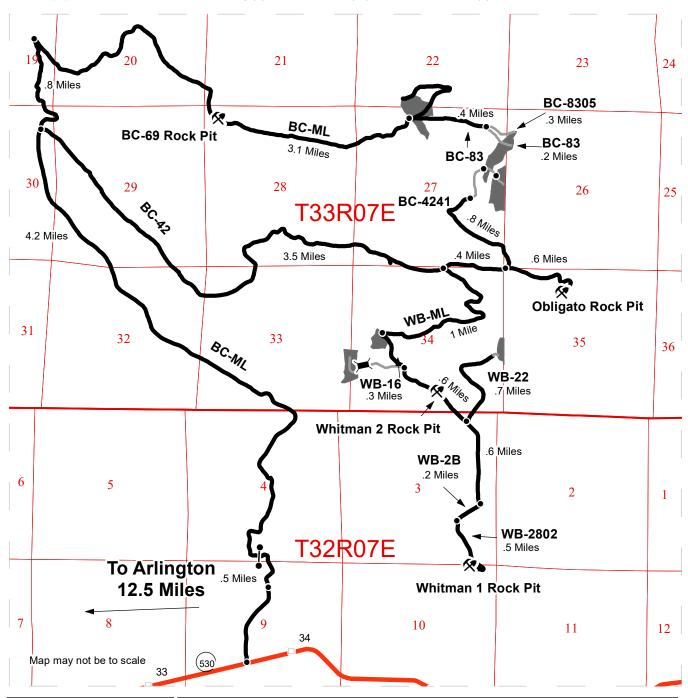
Prepared By: marn490



SALE NAME: AMERICANA REGION: Northwest Region

AGREEMENT#: 30-100317
TOWNSHIP(S): T33R7E
COUNTY(S): Skagit
ELEVATION RGE: 1040-3080

TRUST(S): Common School and Indemnity (3), Scientific School (10), State Forest Transfer (1)





Gate (F1-3)

Rock Pit

<u>DRIVING DIRECTIONS:</u>
From Arlington travel east on HWY 530. Travel 12.5 miles and turn left onto North Brooks Creek Rd. Travel a half mile

and turn left onto Brooks Creek Mainlin (BC-ML). Units 1, 2A and 2B

From 4.2 miles up the BC-ML, continue north for .8 miles. Turn right to stay on the mainline and continue on for 3.1 miles to Unit 1. Veer right on the BC-83 and travel .4 miles. Stay right on hte BC-83 for .2 miles to reach the upper mid section of unit 2A, stay left for .3 miles to reach the top of unit 2A. To access Unit 2B, travel 3.1 miles down the BC-42, continue for another .8 miles to the BC-4241. Turn left onto the BC-4241 and continue .8 miles to the new construction. Continue for .2 miles to access the lower section of Unit 2A, continue another 500 ft. to access Unit 2B. Units 3, 4 and 5

Travel 4.2 miles up the BC-ML and turn right onto the BC-42. Continue for 3.5 miles until you reach the WB-ML. Turn right and travel 1 mile to Unit 4. Continue for .3 miles, turn right onto the WB-16 (new construction) and travel .3 miles to Unit 5. From the WB-16 travel south .6 miles to the WB-22. Turn left and travel .7 miles to Unit 3.

BC-69 Pit: Follow the BC-ML 5 miles and turn right, continue 1.8 miles to the pit.

Obligato Pit: From the junction of the BC-42 and BC-4241, travel east .6 miles to the pit.

Whitman 2 Pit: From Unit 4, travel south .6 miles to the pit.

Whitman 1 Pit: Follow the WB-2802 .5 miles south from its junction with the WB-2B to the pit.

Ø

State of Washington Department of Natural Resources

SEALED BID FORM

Sale Name	Agreement Number				
	hereby submits the following bid for timber.				
(Print full, legal company name)					
(Street address, City, State, Zip Code)	(Phone Number)				
Lump Sum Bid (Not Including Fees)	\$ For Total Sale				
Weight Scale Sale Bid (Not Including Fees)	\$ / Ton				
Scribner Scale Sale Bid (Not Including Fees)	\$/ MBF For Biddable Species				
BID DEPOSIT					
Bid Deposit Amount: \$Bid Deposit Type:					
☐ Cash, certified check, cashiers chec☐ Per Sale Bid Bond☐ Statewide Bid Bond, Number					
acceptable to the State in the amount specified	essful bidder agrees to furnish Perfor mance Security on the Notice of Sale. Performance Security must contract and payment of any damages caused by operations ful bidders noncompliance with any rule or law.				
Bidder's Warranty and Bid Signature					
hereby warrants to the State that they have had products being sold. Bidder further warrants to judgments of the value of the forest products, fo the timber sale area and the forest products being	o purchase forest products from the State, the Bidder an opportunity to fully inspect the sale area and the forest to the State that they enter this bid based upon their own formed after their own examination and inspection of both ing sold. Bidder also warrants to the State that they enter stimates, acreage, appraisals, pre-bid documentation, or the Department of Natural Resources.				
	Date				
(Signature of Authorized Representative submitting this bi					
(Print name and title of Authorized Representative submi	tting this bid)				

Note: all sales are subject to confirmation by the Commissioner of Public Lands (Refer 79.15.120)

All bids submitted for the purchase of forest products being sold by the Washington State Department of Natural Resources must have an original signature on behalf of the person or entity submitting the bid, and must be on the form provided in this booklet or a photocopy thereof. The DNR will not accept bids that are not signed, and will not accept bids that are not on the current, approved bid form. All appropriate blanks on bid form must be completed including the bid bond number if the bidder is relying upon a bid bond for bid deposit.

For more specific information, contact the appropriate region office.

In-Person Bids

- A. Sealed bids must be in auction box before 10:00 a.m. on the day of auction at the location specified in the Timber Notice of Sale.
- B. Sealed bids must be submitted in an envelope with the name of the sale, the bidder's name and the contract number clearly written on the outside of the envelope. The full legal name and business address of the bidder must be inserted where indicated on the form, and must be on the bid bond and timber sale contract. The bid form must be signed by an authorized representative. When a bidder has more than one person authorized to bid, documentation of those persons with signature authority for bidding must accompany the bid or be on file at the region office. Sealed bid envelopes are available at all region offices. One bid per envelope.
- C. Sealed bid envelopes **must** contain a completed bid form and a bid deposit.
- D. Sealed bid envelopes <u>may</u> contain a check for the Initial Deposit amount and a check for fees.

Mailed Bids

- A. Bids that are mailed are required to have printed on the outside: "DO NOT OPEN UNTIL SALE DATE. SEALED BID ENCLOSED". The sealed bid envelope(s) will be enclosed inside the mailed-in envelope. Mailed bids must be submitted in an envelope with the name of the sale, the bidder's name and the agreement number clearly written on the outside of the envelope. The full legal name and business address of the bidder must be inserted where indicated on the form, and must be the same on the bid bond and timber sale contract. The Sealed Bid Form must be signed by an authorized representative. When a bidder has more than one person authorized to bid, documentation of those persons with signature authority for bidding must accompany the bid or be on file at the region office. Mail-in envelopes are available at all region offices. One bid per mailed-in envelope.
- B. Bids that are mailed will be accepted up to 4:30 p.m. the last business day before the auction by the region office in which the sale is located. Bidders assume the risk for the method of delivery. The DNR assumes no responsibility for any delays caused by any delivery service.
- C. Sealed bid envelopes **must** contain a completed bid form and a bid deposit.
- D. Sealed bid envelopes <u>may</u> contain a check for the Initial Deposit amount and a check for fees.

Initial Deposit:

Lump Sum Sales - Initial Deposit must equal 10% of the total bid submitted. (25% if the bidder is a defaulter as defined under WAC 332-140-300)

Weight Scale Sales - Initial Deposit must equal 10% of the bid per ton multiplied by the total sale estimated tonnage. (25% if the bidder is a defaulter as defined under WAC 332-140-300)

Scribner MBF Scale Sales - Initial Deposit must equal 10% of the bid per MBF multiplied by the total sale MBF. (25% if the bidder is a defaulter as defined under WAC 332-140-300)

State of Washington Department of Natural resources

STATEWIDE BID BOND

Bond Number	
	of .
(Principal's Name)	(City, State)
hereinafter called PRINCIPAL, andSURETY,	hereinafter called
a corporation organized under the laws of the State of to transact surety business in the State of Washington, as SURET jointly and severally to the State of Washington, Department of called the STATE, in the sum of \$150,000.00 Dollars, lawful mo America. The PRINCIPAL binds itself, its heirs, executors, adm assigns, and the SURETY binds itself, its successors, and assigns	Y, are held and firmly bound Natural Resources, hereinafter mey of the United States of inistrators, successors, and
This bond shall be governed by the laws of the State of Washington involving this bond, a venue shall be proper only in Thurston Common the Common than the common that the co	
Signed, sealed and dated this day of(month) This statewide bid bond may be used for bidding between the fol	
Starting:	
Ending:	

It Is Hereby Understood and Agreed:

If PRINCIPAL is an apparent high bidder, PRINCIPAL shall before 4:30 p.m., on day of sale, pay to the STATE the amount of the initial deposit in the form of a certified check, cashier's check, bank draft, cash or money order, then this agreement shall be void for the sale on which the payment is made; otherwise, it will remain in force.

SURETY will make payment to the STATE within ten days after demand by the STATE if the PRINCIPAL shall fail to make timely payment as described above.

The SURETY may cancel this bond by sending a written notice to the STATE, not less than forty-five days before a cancellation date; liability shall terminate as to acts or omissions of the PRINCIPAL that occur after the cancellation date.

The PRINCIPAL and the SURETY executed this bond on the date first mentioned.

Principal: (Above named)		Surety: (Above named))
Signature:		Signature:	
Name:		Name:	
Title:		Title:	
Address:		Address:	
City: State & Z	iip Code	City:s	tate & Zip Code
Surety: (Local Office of Authorized	agent)		
Signature:			
Name:			
Title:			
Address:			
City:State &	z Zip Code		

Notary or Company Seal in Space Above

Instructions for Completing Timber Sale Statewide Bid Bond

- A. This form is authorized for use as bid guaranty to qualify for bidding on Washington State Department of Natural Resources timber sales.
- B. The Statewide Bid Bond may be used as bid guaranty on more than one timber sale.
- C. The full legal name and business address of the PRINCIPAL must be inserted where indicated and must be the same as will appear on the bidding record and timber sale contract. The bond must be signed by an authorized person. Additionally, the name must be typed or printed below the signature and title must be shown.
- D. The full legal name and business address of the SURETY must be inserted where indicated. The bond must be signed by an authorized person. Additionally, the name must be typed or printed below the signature and the title must be shown.
- E. If the SURETY does not have a Washington State office or resident agent, but is authorized to transact surety business in the State of Washington as SURETY, it may leave this signature block blank.
- F. This form must be received by the Department of Natural Resources, Product Sales & Leasing Division, PO BOX 47016, Olympia, Washington, 98504-7016, ten days in advance of the auction.
- G. <u>The State reserves the right to reject incomplete or incorrect bid bond forms, making such forms unacceptable as bid guaranty.</u>

State of Washington Department of Natural Resources

Timber Sale Per Sale Bid Bond

Bond Number		
as SURETY, are held and fir m of Natural Resources, hereinaft lawful money of the United Sta	called SURETY, a corporation of and authorized to transact surety ally bound jointly and se verally to ter called the STATE, in the sum ates of America. The PRINCIPA	, hereinafter called PRINCIPAL, and rganized under the laws of the State of business in the State of Washington, the State of Washington, Department of \$Dollars, AL binds itself, its heirs, executors, as itself, its successors, and assigns, all
involving this bond, venue shall	the laws of the State of W ashing Il be proper only in Thurston Cou-	
BID IDENTIFICATION:		
SALES NAME(S)	REQUIRED DEPOSIT	AGREEMENT NUMBER(S)
DATE OF BID:		,

It Is Hereby Understood and Agreed:

If PRINCIPAL is the high bidder on the sale(s) identified above and, within ten (10) days of the day of sale, transmits cash, certified check, cashier's check, bank draft or money order, payable to the STATE, in the amount of the bid guaranty required by the terms of the Notice of Sale, *then* this obligation shall be void; *otherwise*, it shall remain in force.

SURETY will make payment to the STATE within ten (10) days after demand by the STATE whenever the PRINCIPAL shall fail to make timely payment as described above.

IN WITNESS WHEREOF: the PRINCIPAL and the SURETY have caused this bond to be executed on the date first mentioned.

SECOND OFFICER:	PRINCIPAL: (Above Named)
Signature:	Signature:
Name:	Name:
Title:	Title:
SURETY: (Local Office of Authorized Agent)	
Signature:	
Name:	SURETY: (Above Named)
Title: Address:	Signature:
City:	Name:
State & Zip:	Title:
•	Address:
	City:
	State & Zip

NOTARY OR COMPANY SEAL IN THE SPACE ABOVE

Instructions for Completing Timber Sale Per Sale(s) Bid Bond

- A. This form is authorized for use as bid guaranty to qualify for bidding on Washington State Department of Natural Resources timber sales.
- B. The Timber Sale Per Sale Bid Bond may be used as bid guaranty on more than one timber sale auction held the same date at the same location.
- C. The full legal name and business address of the PRINCIPAL must be the same as will appear on the bidding record and timber sale contract. The bond must be signed by an authorized person, the name typed or printed, and title shown. If PRINCIPAL is a corporation, a second officer must sign in the space to the left of the signature of the officer executing for the PRINCIPAL.
- D. The full legal name and business address of the SURETY must be inserted where indicated. The bond must be signed by an authorized person. Additionally, the name must be typed or printed below the signature and the title must be shown. If this person is not an officer of the corporation, evidence of authority must be submitted.
- E. If the SURETY does not have a Washington State office or resident agent, but is authorized to transact surety business in the State of Washington as Surety, it may leave the local office signature block blank.
- F. The date of the bid bond must not be later than the auction date.
- G. The State reserves the right to reject incomplete or *incorrect* bid bond forms, making such forms unacceptable as guaranty.

STATE OF WASHINGTON DEPARTMENT OF NATURAL RESOURCES

LOG SORT SEALED BID FORM

Sale Name				Agreement Number		Date	Date	
(Print Com	pany Name)			hereby sub	mits the foll	lowing bid for delivered lo	gs.	
(Print Nam	e Authorized Company	Representative)		Telephone	Number (Con	tact for bid result notification	1)	
(Street Add	Iress)							
(City, State	and Zip)							
	Agreement Number	Sort Number	Delive	elivered Logs Bid Amount (fill in one only)				
			\$	/MBF	\$	/TON		
Bid Dep	osit Amount \$							
Bid Dep		Cash, Certified Per Sale Bid Bo Statewide Bid E	ond		Money Orde	r		
	ssful bidder agrees to he Purchaser's contr					mount as described in clau y the State.	se	
By signing to the Sta Bidder fur of the for forest pro- volume es	te that they have ha rther warrants to th est products, formed ducts being sold. Bid	s bid as offer to p d an opportunit e State that they l after their own lder also warran imates, appraisa	ourchase for y to fully in enter this be examination to the Sta	spect the sale a id based solely to on and inspection te that they ente	rea and the upon their o on of both th r this bid wi	the Bidder hereby warran forest products being so own judgment of the val he timber sale area and t thout any reliance upon t representation by the Sta	ld. ue he he	
(Signature o	of Authorized Represer	ntative submitting t	this bid)			(Date of Signature)		
(Print name	and title of Authorized	d Representative su	abmitting this	bid)				

NOTES: A separate bid form is required for each log sort bid and must be delivered in a separate envelope. Photocopies of this bid form may be used. Each photocopy must have original signatures. Final contract award is contingent upon the State's haul cost analysis. Actual haul route may vary and is subject to change at the State's discretion. All sales are subject to confirmation by the Commissioner of Public Lands as per RCW 79.15.100.

LOG SORT SEALED BID SUPPLEMENTAL INFORMATION FORM

(Print Company Name)	
(Sale Name)	
(Agreement Number) (Sort Number)	(email: optional for DNR production report distribution)
Log Manufacturing Specifications:	
Sawlog and Peeler sorts: Enter at least one preferred log leng Pole sorts (Distribution): Enter three or more lengths. Attach Pole sorts (Transmission): Enter six or more lengths. Attach Tonnage sorts: See bid form instructions for required log lengths.	n preferred manufacturing information. preferred manufacturing information.
Log Length Ranges	Bidder's Preferred Log Lengths
16 ft. through 20 ft.	
22 ft. through 30 ft.	
32 ft. through 40 ft.	
Distribution Poles – 35 ft. through 55 ft.	
Transmission Poles – 60 ft.+	
Log Delivery Information: 1) Designate the point of delivery and address (must labeled) (Location Name)	be a street address)
(Street Address)	
(City, State and Zip)	
2) Designate the state approved Scaling and Weighin Scaling Location Information	g facilities closest to the point of delivery as needed. Weighing Location Information
(Scaling Location Name)	(Weighing Location Name)
(Third Party Scaling Organization)	(Weighing Location Owner)
(Scaling Location Street Address)	(Weighing Location Street Address)
(Scaling Location City, State and Zip)	(Weighing Location City, State and Zip)

Final contract award is contingent upon the State's haul cost analysis. Actual haul route may vary and is subject to change at the State's discretion. Additional terms or conditions requested by the bidder on or attached to the Log Sort Sealed Bid or Supplemental Information Forms are informational only and non-binding.

<u>Instructions for Completing the Log Sort Sealed Bid and Supplemental Information Forms.</u>

All bids submitted for the purchase of forest products being sold by the Washington State Department of Natural Resources must have an original signature on behalf of the person or entity submitting the bid, and must be on the form(s) provided in this booklet or a photocopy thereof. The DNR will not accept bids that are not signed, and will not accept bids that are not on the current, approved bid form. All appropriate blanks including Agreement Number, Sort Number, Bid amount (per mbf or ton as appropriate for the sort), Bid deposit amount and type. Signatures and date on bid form must be completed including the bid bond number if bidder is relying upon a bid bond for bid deposit.

Bids shall not be accepted if a completed 'Log Sort Sealed Bid Supplemental Information Form' is not included with the approved 'Log Sort Sealed Bid Form'.

Required log lengths for tonnage sorts: Preferred log lengths for tonnage sawlog sorts shall include the following plus any additional lengths identified on the Bid Supplemental Information form:

Species Type	Preferred Lengths
Conifer Sorts	16', 20', 24', 26', 32', 40'
Hardwood Sorts	18', 20', 26', 28', 30', 36', 38', 40'

For more specific information, contact the appropriate region office.

In-Person Bids

- A. Sealed bids must be in auction box or auction envelope before 10:00 a.m. on the day of sale at the location specified in the notice of sale.
- B. Sealed bids must be submitted in an envelope with the name of the sale, the bidder's name and the contract agreement number clearly written on the outside of the envelope. The full legal name and business address of the bidder must be inserted where indicated on the form, and must be the same as the name on the bid bond and timber sale contract. The bid form must be signed by an authorized person. When a bidder has more than one person authorized to bid, then documentation of those persons with signature authority for bidding must accompany the bid or be on file at the region office. Sealed bid envelopes are available at all region offices. One bid per envelope.
- C. Sealed bid envelopes must contain the following:
 - 1. A completed 'Log Sort Sealed Bid Form';
 - 2. A completed 'Supplemental Information Form' and;
 - 3. A bid deposit

Mailed Bids

- A. Mail-in bid envelopes are required to have printed on the outside: "DO NOT OPEN UNTIL SALE DATE. SEALED BID ENCLOSED." The sealed bid envelope(s) will be enclosed inside the mailed-in envelope. Mailed bids must be submitted in an envelope with the name of the sale, the bidder's name and the agreement number clearly written on the outside of the envelope. The full legal name and business address of the bidder must be inserted where indicated on the form, and must be the same on the bid bond and timber sale contract. The bid form must be signed by an authorized person. When a bidder has more than one person authorized to bid, then documentation of those persons with signature authority for bidding must accompany the bid or be on file at the region office. Mail-in envelopes are available at all region offices. One bid per mailed-in envelope.
- B. Mail-in or otherwise delivered bids will be accepted up to 4:30 p.m. the last business day before the auction by the region office in which the sale is located. Bidders assume the risk for the method of delivery they chose. The DNR assumes no responsibility for any delays caused by any delivery service.
- C. Sealed bid envelopes must contain the following:
 - 1. A completed 'Log Sort Sealed Bid Form';
 - 2. A completed 'Log Sort Sealed Bid Supplemental Information Form' and;
 - 3. A bid deposit

Department of Natural Resources Region Offices

Olympia Headquarters

Olympia, WA 98504-7000 1111 Washington St SE MS 47000

www.dnr.wa.gov (360) 902-1000

Olympia, WA 98504-7014 1111 Washington St SE Leasing Division Product Sales & **MS 47014**

South Puget Sound Region 360) 902-1600

Enumclaw, WA 98022-9282 950 Farman Ave N 360) 825-1631

Pacific Cascade Region 601 Bond Road

Castle Rock, WA 98611-0280 360) 577-2025 PO Box 280

Southeast Region

Ellensburg, WA 98926-9301 713 Bowers Road 509) 925-8510

Northwest Region

919 N Township St NA 98284-9384 360) 856-3500 Sedro Woolley,

Olympic Region

Forks, WA 98331-9271 411 Tillicum Lane 360) 374-2800

Northeast Region

Colville, WA 99114-0190 225 S Silke Road 509) 684-7474 PO Box 190

REGIONS

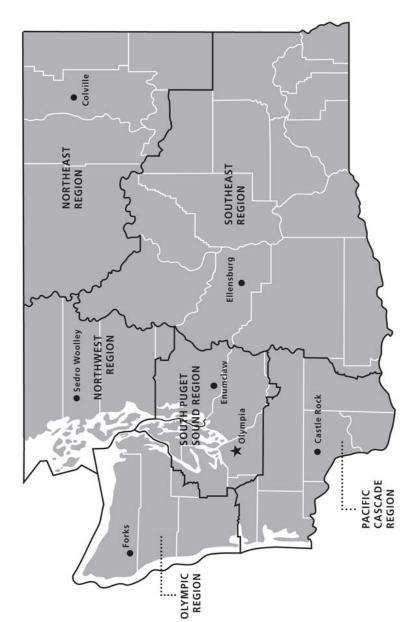
DNR Region Boundaries County Boundaries

DNR Region Office

Olympia Headquarters

DNR

PRINTED ON RECYCLED PAPER. DNR COMMUNICATIONS, MARCH 2013 3







For more information about how public lands are managed visit DNR's web page at www.dnr.wa.gov



1111 WASHINGTON ST SE MS 47014 OLYMPIA WA 98504-7014

www.dnr.wa.gov

For alternate formats of this document, Call (360) 902-1000

TRS: 7-1-1