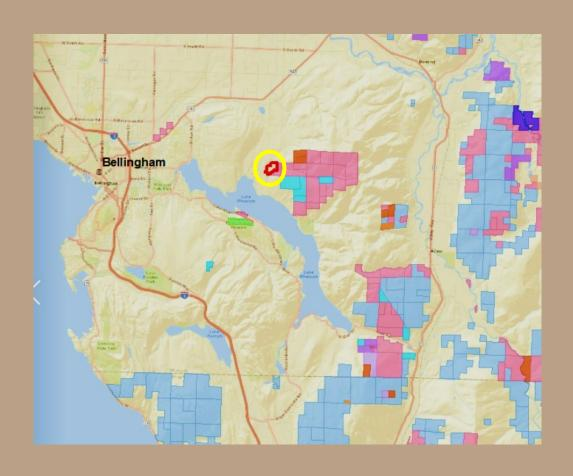
Whatcom County

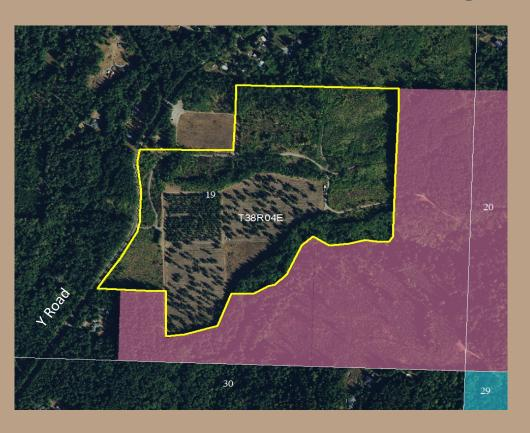


Location

- Whatcom County
- 6.5 miles east of Bellingham
- Entry point to the Lake Whatcom block
- West border is a county road (Y Road)



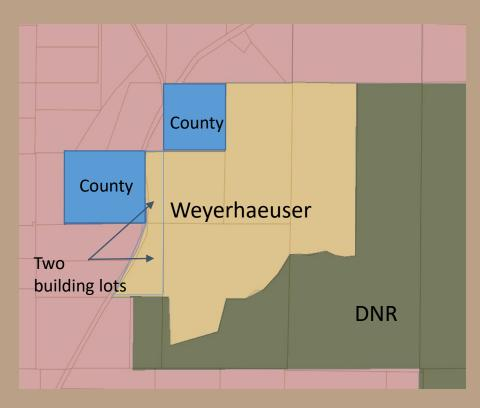
Property



- 82 acres
- Zoned commercial forest except for 10 acres fronting Y Road zoned R5A (two residential lots)
- Site II and Site III soils
- 5 yr-old reproduction timber
- Portions historically used for seed orchard



Partnerships



Whatcom County Property

- Whatcom County and Whatcom Land Trust are interested in keeping this area rural, and have agreed to provide funding for this acquisition.
- DNR will grant a conservation easement to the County for their purchase of development rights.

Property Value



Photo by George Brooks

Conservation Easement		
(County)	\$	218,000
Donation (Land Trust)	\$	28,000
Real Property Replacement Acct	\$	490,000
Replacement Acct	<u>၃</u>	490,000
Total Purchase Price	\$	736,000

Property will be purchased for the Common School Trust

Benefits

- Blocks up existing state forestland and ensures continued access to DNR forest block
- Adds productive forestland to the Common School trust
- Existing seed orchard infrastructure would support a much-needed expansion of DNR's seed orchard operations
- Benefits DNR recreation planning efforts in this area by securing ownership of the main access point.

Resolution 1554





