

State of Washington

Department of Natural Resources

Hilary S. Franz, Commissioner of Public Lands

- TO: Members of the Board of Natural Resources
- FROM: Product Sales and Leasing Division
- SUBJECT: Timber Sales Packet to be Presented at the October 2023 Board Meeting

Attached is a package of timber sales proposed for auction in upcoming months. This packet will be presented to the Board of Natural Resources at the October 3, 2023 Board Meeting.

SUMMARY OF PROPOSED BOARD SALES

OCTOBER 2023

		FS	C®			Harvest	Conserved	Stand	Harvest	Volume	Value/	Total	Total Minimum
No. County	Region	Agree # 🔹	• Trust	Sale Name	Species	Acres	Acres	Origin(s)	Туре	MBF/Acre	MBF	MBF	Bid Value
1 Clallam	OLY	100666	01-100%	ODE TO JOYCE	DF-81%, RA-9%, WW-8%, RA-2%	127	82	1891-1922	VRH	49	\$297	6,240	\$1,854,000
2 Cowlitz	PC	105512	03-51%, 08-49%	RED STAPLER VRH & THIN	WW-56%, DF-43%, RA-1%	356	129	1972-1990	VRH-53%, CT-47%	15	\$116	5,302	\$615,000
3 Grays Harbor	SPS	103588	02-100%	RUSTY RIDGE VRH & VDT	DF-81%, WW-15%, RA-4%	53	77	1950-1952	VRH-37%, VDT-63%	19	\$416	1,030	\$428,000
4 Mason	SPS	103624	01-68%, 03-32%	LICORICE ROOT	DF-75%, WW-18%, RC- 6%, RA-1%	110	32	1930-1986	VRH	32	\$293	3,550	\$1,040,000
5 Okanogan	NE	104762	03-100%	Q JUPITER	DF-87%, WW-7%, LP-6%	219	8	1915-1955	VRH	11	\$148	2,321	\$343,000
6 Pacific	PC	104154	03-37%,07-63%	IN THE PIPELINE	DF-76%,RA-15%,WW-6%,RC-3%	96	61	1930-1983	VRH	62	\$333	5,905	\$1,968,000
7 Thurston	SPS	103589	01-12%, 03-62%, 06-26%	MARSHMALLOW	DF-57%, WW-40%, RA-3%	241	119	1930-1940	VRH	44	\$275	10,658	\$2,927,000
Totals						1,202	508			29	\$262	35,006	\$9,175,000
Trust Codes:					Harvest Type:					Species Codes:			
01=State Forest Board Transf	er		07=Capitol Building	12=Community College Forest Reserv	ve VRH=Variable Ret	ention Harve	st			DF=Douglas-fir		WL=Western larc	h
02=State Forest Board Purcha	se		08=Normal School	38=Washington State University	VDT=Variable Der	sity Thinning	3			RA=Red alder (a	ll hardwoods)	PP=Ponderosa pi	ne
03=Common School & Indem	nity		09=Escheat	41=University Repayment	CT=Commercial T	ninning				RC=Western red	cedar	LP=Lodgepole pir	ie
04=Agricultural School 10=Scientific School 42=Forest Board Repayment UM=Uneven-aged Mgmt							WW=White Woo	ods (hemlock a	and true firs)				
05=University - Transferred 11=University - Original 77=Water Pollution Control SR=Shelter			SR=Shelterwood	Removal									

BNR MEETING

∞ If marked, all or part of this sale Forest Stewardship Council® (FSC)-certified (certificate No. BV-FM/COC-080501)

Note: Contract harvest sort sales above list the total minimum bid as delivered values, not stumpage. The net or stumpage value will be realized after the harvesting costs are paid out.

SEPA SUMMARY OF PROPOSED BOARD SALES

06=C.E.P. & R.I.

No.	County	Agreement #	Sale Name	SEPA Threshold Determination	FPA Classification	Comments Received During SEPA Review Period
1	Clallam	100666	ODE TO JOYCE	DNS	3	ECY, OFC, CRF
2	Cowlitz	105512	RED STAPLER VRH & THIN	DNS	3	CFC
3	Grays Harbor	103588	RUSTY RIDGE VRH & VDT	DNS	3	
4	Mason	103624	LICORICE ROOT	DNS	3	Mason County Climate Justice
5	Okanogan	104762	Q JUPITER	DNS	3	Ecology
6	Pacific	104154	IN THE PIPELINE	DNS	3	LFDC
7	Thurston	103589	MARSHMALLOW	DNS	3	Concerned citizen

* ALL DOCUMENTS ARE AVAILABLE TO THE BOARD AND THE PUBLIC FOR REVIEW



SALE NAME: ODE TO JOYCE

AGREEMENT NO: 30-100666

AUCTION:	November 15, 2023 starting at 10:00 a.m., Forks, WA	COUNTY: Clallam					
SALE LOCATION:	Sale located approximately 1 mile west of Joyce	e, WA					
PRODUCTS SOLD AND SALE AREA:	All timber except trees marked with a band of b area tags and all downed red cedar or any timbe or more (5 years is defined by more than 1.5 inc boundary tags, the PA-J-1000, PA-J-1100, Priv Timber Sale Boundary tags, Private land in Uni land and the PA-J-1000 in Unit 3; Timber Sale	er that has been on the ground for 5 years ches of sap rot), bounded by timber sale vate Land, BPA Power Lines in Unit 1; t 2; Timber Sale Boundary tags, Private					
	All timber bounded by right of way boundary ta	ıgs in Unit 5.					
	All forest products above located on part(s) of S North, Range 8 West, Sections 31 all in Townsh containing 127 acres, more or less.						
CERTIFICATION:	This sale is certified under the Sustainable Forestry Initiative® program Standard (cert no: BVC-SFIFM-018227)						

ESTIMATED SALE VOLUMES AND QUALITY:

Species	Avg I DBH C	0	Total MBF		1P	2P	N 3P	1BF by SM	Grad 1S		38	4S	UT
Douglas fir	27.3	8	5,050					455		3,573	838	129	54
Redcedar	17.6		557							,	504	53	
Hemlock	15.3		482							229	129	116	8
Red alder	13.5		139							17	25	94	3
Maple	10		12										12
Sale Total			6,240										
MINIMUM BID:		\$1,8	\$54,000.00				BII) MET	HOD): :	Sealed I	Bids	
PERFORMANCE SECURITY:		\$10	0,000.00				SA	LE TY	PE:]	Lump S	um	
EXPIRATION	N DATE:	Octo	ober 31, 2025				AL	LOCA	TION	N:]	Export I	Restrict	ed
BID DEPOSIT:		\$18	5,400.00 or Bid	Bond.	Said	depos	it shal	l consti	tute a	an oper	ing bid	at the a	appraised

- price.
- **HARVEST METHOD:** 62% Ground Based 38% Uphill cable 30' Equipment limitation zones on all typed water unless approved by the Contract Administrator. Forest products sold under this contract shall be harvested and removed using cable, cable-tethered, and ground based equipment. Cable-tethered equipment is limited to sustained slopes of 75% and less. Non-tethered self-leveling tracked equipment is limited to sustained slopes that are 45% and less. Rubber tired skidders are restricted unless approved by the Contact Administrator. Authority to use other equipment or to operate outside the equipment specifications



detailed above must be approved in writing by the State. Designated crossings must be approved by the Contract Administrator.

Falling, yarding and timber hauling will not be permitted from November 1 to April 30, on weekends, State recognized holidays or from 8:00 p.m. to 6:00 a.m., unless authorized in writing by the Contract Administrator.

ROADS: 6.85 stations of required construction. 44.00 stations of required reconstruction. 46.25 stations of optional construction. 2.45 stations of optional reconstruction. 290.85 stations of required pre-haul maintenance. 36.55 stations of optional pre-haul maintenance. All road activities including timber haul and rock pit development will not be permitted from November 1 to April 30, on weekends, State recognized holidays or from 8:00 p.m.- 6:00 a.m., unless authorized in writing by the Contract Administrator.

Bridge installation on the PA-J-1025, Stations 29+94 - 30+39 will not be permitted from October 1 - June 30.

ACREAGE DETERMINATION

CRUISE METHOD: Sale acreage was 100% GPS'd . Sale units were cruised using a variable plot sample.

- **FEES:** \$106,080.00 is due on day of sale. \$9.00 per MBF is due upon removal. These are in addition to the bid price.
- **SPECIAL REMARKS:** There are locked gates on the PA-J-1200, PA-I-3000, PA-I-2600 and the BPA-3845. Contact the Olympic Region Dispatch Center at 360-374-2800 to obtain an AA-1-key.

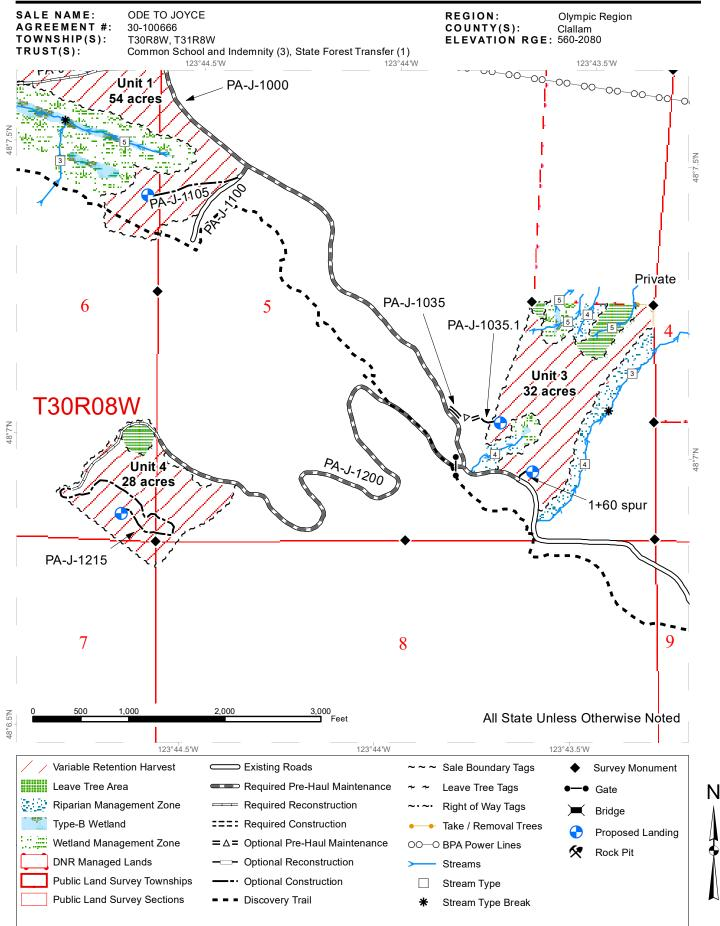
Purchaser shall provide and construct Log Stringer Bridge on the PA-J-1025, Stations 29+94-30+39. Refer to Road plan for details.

Two week notice shall be given prior to any activities with Unit 1 for temporary rerouting or closure of the Olympic Discovery Trail.

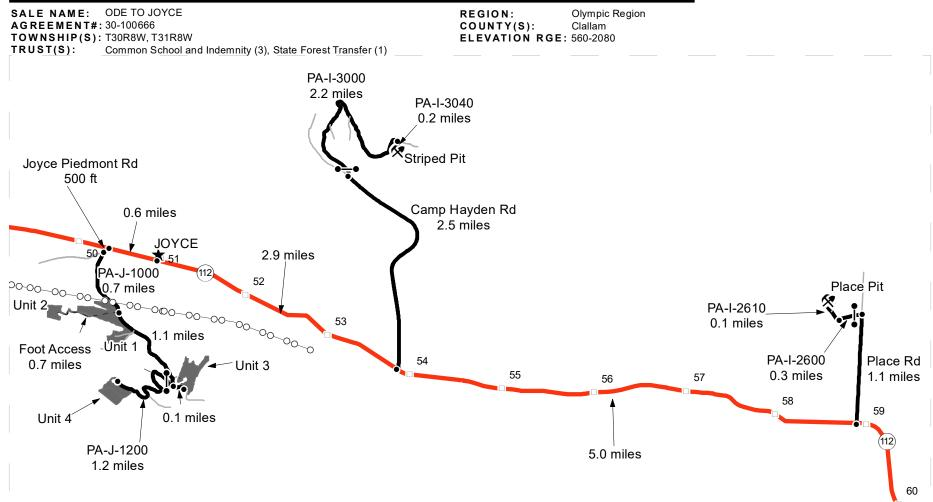
All trees 60 inches in Diameter at Breast Height (DBH) and greater shall not be felled unless for safety reasons, which must be approved by the Contract Administrator. If trees 60 inches DBH or greater need to be felled for safety reasons, trees will be left where felled.

The BPA Checklist (Schedule C) shall be done prior to harvest or road building activities within or adjacent to BPA power lines.

Rock identified to be used out of a State lands rock pit shall meet specifications as identified within the Road Plan, which will be determined by the Contract Administrator. If the rock does not meet the specifications, a commercial source shall be used that does at the Purchaser's expense.







Map may not be to scale

Timber Sale Unit	DRIVING DIRECTIONS:
Haul Route	Unit 1: From the town of Joyce, head west on State Highway 112 for 0.6 miles. Turn left onto Joyce-Piedmont and continue for 500ft.
	Turn left onto Joyce-Access Rd (PA-J-1000) and continue for 0.7 miles and Unit 1 will be on your right.
Other Road	Unit 2: Continue on foot from Unit 1 along the existing grade and right-of-way to Unit 2
Foot Access	Unit 3: From Unit 1 continue 1.2 miles along the Joyce Access Rd and Unit 3 will be on your left
Fool Access	Unit 4: From Unit 1, continue 1.1 miles along Joyce Access Rd before taking a sharp right onto PA-J-1200.
00–0 Power Lines	Proceed through the locked gate (AA-1) and continue for 1.2 miles before arriving at Unit 4.
Milepost Markers	Striped Pit: From the town of Joyce, head east on Hwy 112 for 2.9 miles. Turn left on Camp Hayden Rd and proceed for
· ·	2.5 miles before turning right onto PA-I-3000. Proceed through locked gate (AA-1), then continue for 2.2 miles before
🗙 Town	turning right onto PA-I-3040. Arrive at the pit in 0.2 miles.
●—● Gate (AA-1)	Place Pit: From the town of Joyce, head east on Hwy for 7.9 miles. Turn left on Place Rd and proceed for 1.1 miles. Then turn
	left on PA-I-2600, proceed through locked gate (AA-1) and continue for 0.3 miles. Turn right on PA-I-2610 and continue
Rock Pit	for 0.1 miles before arriving at Place Pit.

Prepared By: bsin490

Modification Date: bsin490 3/5/2021



TIMBER NOTICE OF SALE SALE NAME: RED STAPLER VRH AND THIN

AGREEMENT NO: 30-105512

AUCTION: November 16, 2023 starting at 10:00 a.m., COUNTY: Cowlitz Pacific Cascade Region Office, Castle Rock, WA

SALE LOCATION: Sale located approximately 21 miles east of Toutle

PRODUCTS SOLD

AND SALE AREA: All timber, except leave trees marked with blue paint, and all down timber existing 5 years prior to the day of sale, all down timber greater than 60 inches diameter, and snags bound by the following;

Unit 1, white "Timber Sale Boundary" tags and pink flagging, the 5625 and 5626 roads;

Unit 2, 3, 4, white "Timber Sale Boundary" tags and pink flagging, and the 5625 road;

Unit 5, white "Timber Sale Boundary" tags and pink flagging, the 3068 and 5631 roads;

Unit 6, all timber as described in Schedule A bounded by white "Timber Sale Boundary" tags and pink flagging, the 3060, 3068, 3069 and 3070 roads;

5633 ROW, orange "Right of Way Boundary" tags and pink flagging;

All forest products above located on part(s) of Sections 13, 14, 22, 23, 24 and 27 all in Township 9 North, Range 3 East, W.M., containing 356 acres, more or less.

CERTIFICATION: This sale is certified under the Sustainable Forestry Initiative® program Standard (cert no: BVC-SFIFM-018227)

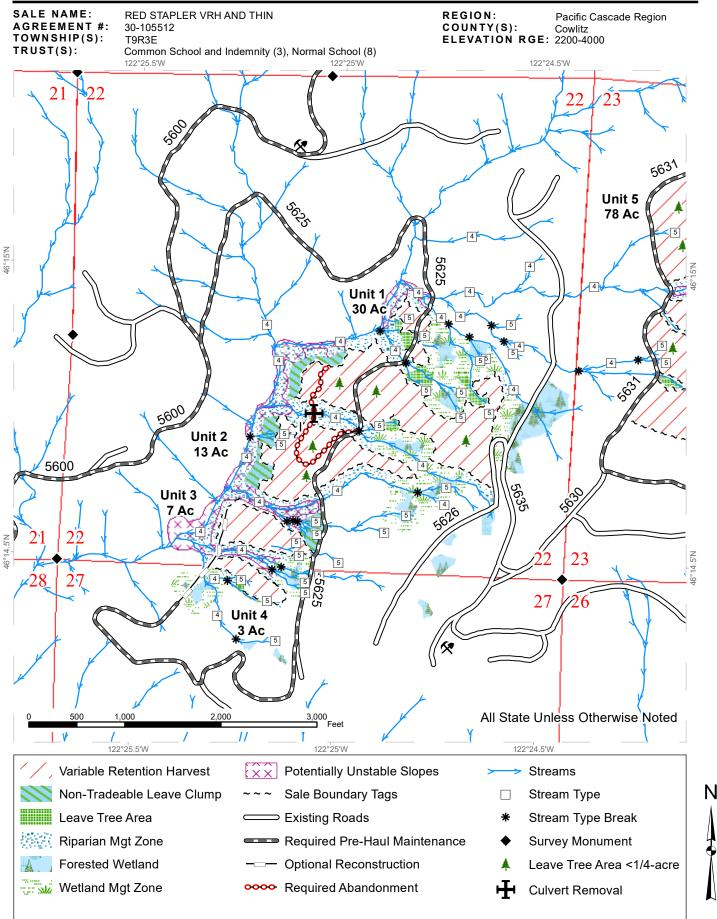
ESTIMATED SALE VOLUMES AND QUALITY:

	Avg I			Total	Price			Ν	1BF by	Grade				
Species	DBH Co	ount	MBF	Tons	\$/Ton	1P	2P	3P	SM	1S	2S	3S	4S	UT
Douglas fir	16.8	8	2,278	20,077	\$24.00						770	1,218	264	26
Noble fir	12.1		1,748	14,738	\$5.00						200	817	710	21
Hemlock	12.7		1,209	11,576	\$5.00						163	631	399	16
Red alder	10.3		67	564	\$3.00							3	64	
Sale Total			5,302	46,955										
MINIMUM BID:		\$24/t	ton (est	. value \$	619,000.00)		BID M	IETH	OD:	Sea	led Bio	ls		
PERFORMAN SECURITY:	NCE	\$100	,000.00				SALE	TYP	E:	Ton	inage S	Scale		
EXPIRATION DATE:		Octo	ber 31,	2026			ALLO	CAT	ION:	Exp	ort Re	stricted	l	
BIDDABLE SPECIES:		Douglas fir												

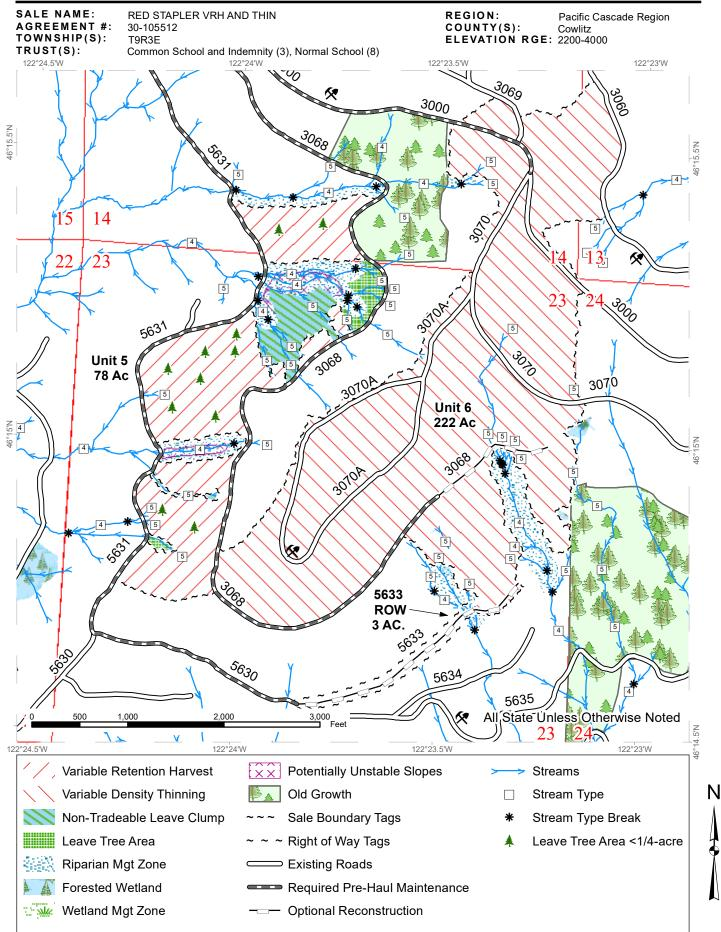
BID DEPOSIT: \$61,900.00 or Bid Bond. Said deposit shall constitute an opening bid at the appraised price.



HARVEST METHOD:	Ground based equipment, Cable, and Cable-Assist. This sale is estimated to be 80 percent ground based harvest and 20 percent cable based harvest systems. Ground-based yarding is restricted to sustained slopes of 45 percent or less; Self-leveling equipment restricted to sustained slopes of 55 percent or less; Cable-assist to sustained slopes of 70 percent or less. For additional harvest requirements, refer to the H-140 clause in the contract.
ROADS:	47.22 stations of optional reconstruction. 1502.31 stations of required prehaul maintenance. 18.66 stations of abandonment. Rock used in accordance with the quantities on the ROCK LIST may be obtained from the 5 Way Pit located in Section 15, T9N, R3E WM. on state land at no charge to the Purchaser.
	Rock used in accordance with the quantities on the ROCK LIST may be obtained from the 4240 Stockpile located on the 4240 road at Station 85+00 on the right, 9 Mile Stockpile located on the 4250 Road at Station 176+00 on the left or 5 Way Stockpile locate in Section 15, T9N, R3E, W.M. on state land at no charge to the Purchaser.
	Rock used in accordance with the quantities on the ROCK LIST may be obtained from any commercial source at the Purchaser's expense.
ACREAGE DETERMIN CRUISE METHOD:	NATION The sale acres were determined by GPS. The sale area was cruised using a variable plot cruise method.
FEES:	\$90,134.00 is due on day of sale. \$9.00 per ton is due upon removal. These are in addition to the bid price.
SPECIAL REMARKS:	This sale has approximately 267 MBF of High Quality 2 Saw DF, 315 MBF of High Quality 3 Saw DF, see cruise for details.
	Logs scaled as white fir, grand fir, silver fir, noble fir or hemlock will be priced the same.



Prepared By: jhey490



Prepared By: jhey490

Modification Date: jhey490 8/16/2023

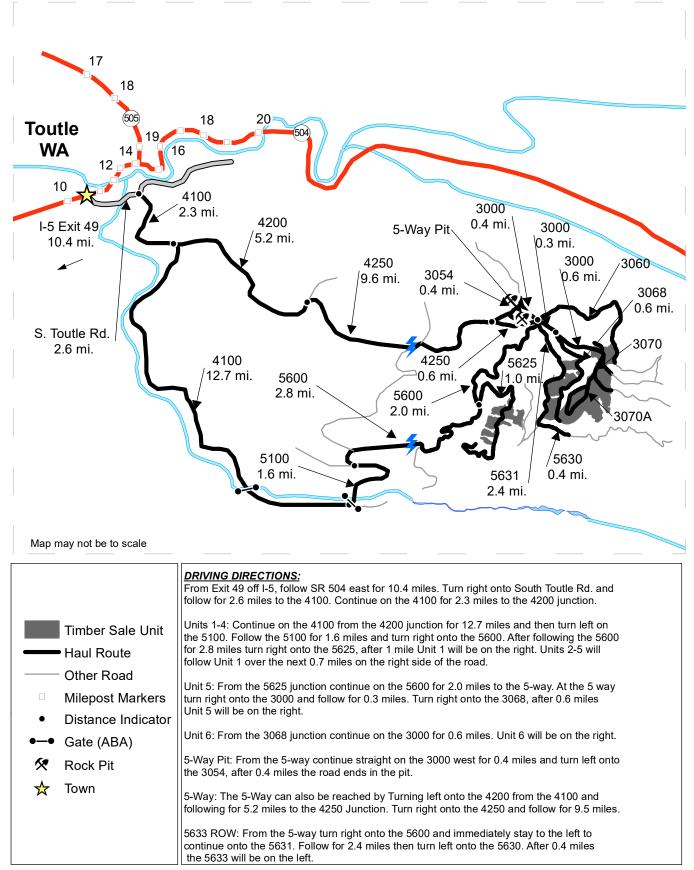
 SALE NAME:
 RED STAPLER VRH AND THIN

 AGREEMENT#:
 30-105512

 TOWNSHIP(S):
 T9R3E

 TRUST(S):
 Common School and Indemnity (3), Normal School (8)





Prepared By: jhey490



SALE NAME: RUSTY RIDGE 2024 VRH & VDT

AGREEMENT NO: 30-103588

- AUCTION: November 14, 2023 starting at 10:00 a.m., COUNTY: Grays Harbor South Puget Sound Region Office, Enumclaw, WA
- **SALE LOCATION:** Sale located approximately 7 miles east of Porter, WA.

PRODUCTS SOLD

AND SALE AREA: All timber, except snags and down timber existing more than 5 years from the day of sale, bounded by the following: white Timber Sale Boundary tags, timber type change marked with pink flagging, and the C-Line in Unit #1; white Timber Sale Boundary tags, timber type change marked with pink flagging, and the C-Line and C-1020 Road in Unit #2;

All timber as described in Schedule A bounded out by the following: white Timber Sale Boundary tags, timber type change marked with pink flagging, and the C-Line in Unit #3.

All forest products above located on part(s) of Sections 19 and 30 all in Township 17 North, Range 4 West, W.M., containing 52 acres, more or less.

CERTIFICATION: This sale is certified under the Sustainable Forestry Initiative® program Standard (cert no: BVC-SFIFM-018227)

ESTIMATED SALE VOLUMES AND QUALITY:

	Avg F		Total			N	1BF by	Grade						
Species	DBH Co	ount MBF	\$/MBF	1P	2P	3P	SM	1 S	2S	3S	4S	UT		
Douglas fir	19.6	7 836	\$458.00				20		503	264	47	2		
Hemlock	20.1		\$224.00						102	39	5	1		
Red alder	20.1	39	\$286.00						30		9			
Noble fir	30	8	\$224.00						8					
Other Hardwoo	d		\$40.00											
Other Conifer			\$224.00											
Redcedar			\$960.00											
Sale Total		1,030												
MINIMUM BID:		\$458/MBF	BID	MET	THOD:	S	Sealed Bids							
PERFORMAN	ICE													
SECURITY:		\$100,000.00)		SALE TYPE:					MBF Scale				
EXPIRATION	DATE:	June 30, 20	24		ALLOCATION:					Export Restricted				
		<i>vane 30, 20</i>				1001		1	npon	testret	eu			
BIDDABLE SI	PECIES:	Douglas fir												
BID DEPOSIT	۰.	\$42,800.00 or Bid Bond. Said deposit shall constitute an opening bid at the appraised												
DID DEI 0511	•	price.	of bid bo	nu. Salu ucposi	t shan	constr		penn	g old a	a uie ap	praise	u		
HARVEST MI	ETHOD:	equipment l	imited to	are estimated to tracked equipme ng both sets of re	nt and	6-whe	eled rul	ober ti	red ski	dders w	vith ov	er-		



less. Yarding may be restricted during wet weather if rutting becomes excessive, per clause H-017.

ROADS: 31.59 stations of optional prehaul maintenance. Designated maintenance on all roads used.

Road work activities will not be permitted from November 1 to April 30, nor on weekends or State recognized holidays, unless authority to do so is granted, in writing, by the Contract Administrator. If permission is granted to operate from November 1 to April 30, a maintenance plan is required per Road Plan clause 1-26.

The hauling of forest products will not be permitted from November 1 to April 30, nor on weekends or State recognized holidays, unless authorized in writing by the Contract Administrator. Due to the short contract term, permission to operate between November 1 and April 30 will be permitted, dependent upon weather, with a maintenance plan in place to protect water, soil, roads, and other forest assets.

ACREAGE DETERMINATION

CRUISE METHOD: Acreage was determined by traversing boundaries by GPS in all units, and length times width for existing roads in Units #1 and #2. GPS data files are available at DNR's website for timber sale auction packets. See cruise narrative for cruise method.

FEES: \$17,510.00 is due on day of sale. \$9.00 per MBF is due upon removal. These are in addition to the bid price.

SPECIAL REMARKS: This sale is part of a research project in partnership with the Forest Service. Unit #1 includes ten group cuts of 0.4-1.8 acres each, labeled as G1-G10. Unit #2 includes five patch cuts of 0.9-3.8 acres each, labeled as P1-P5. There are no leave trees within the group or patch cut areas. Unit #3 is a thinning per Schedules A and B.

Purchaser is required to fell 15 trees for down woody debris, and create 10 snags within the RMZ thinning for Unit #3 (VDT). See Schedule A.

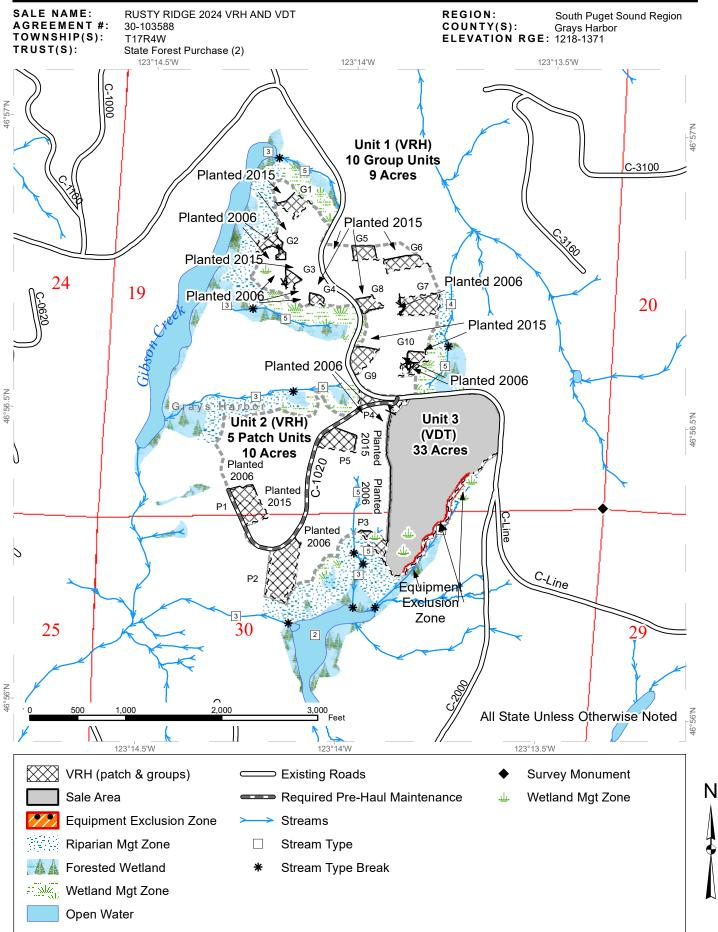
No equipment shall operate within 50 feet of the 100-year floodplain or ordinary high water mark of the stream, nor within 25 feet of the white Timber Sale Boundary tags within the Equipment Exclusion Zone in Unit #3 where shown on the Timber Sale map.

There are permanent research plots throughout the units marked with white, round, plastic stakes and aluminum tags on trees. Trees with aluminum tags may be removed, but the white plastic stakes shall be protected from disturbance.

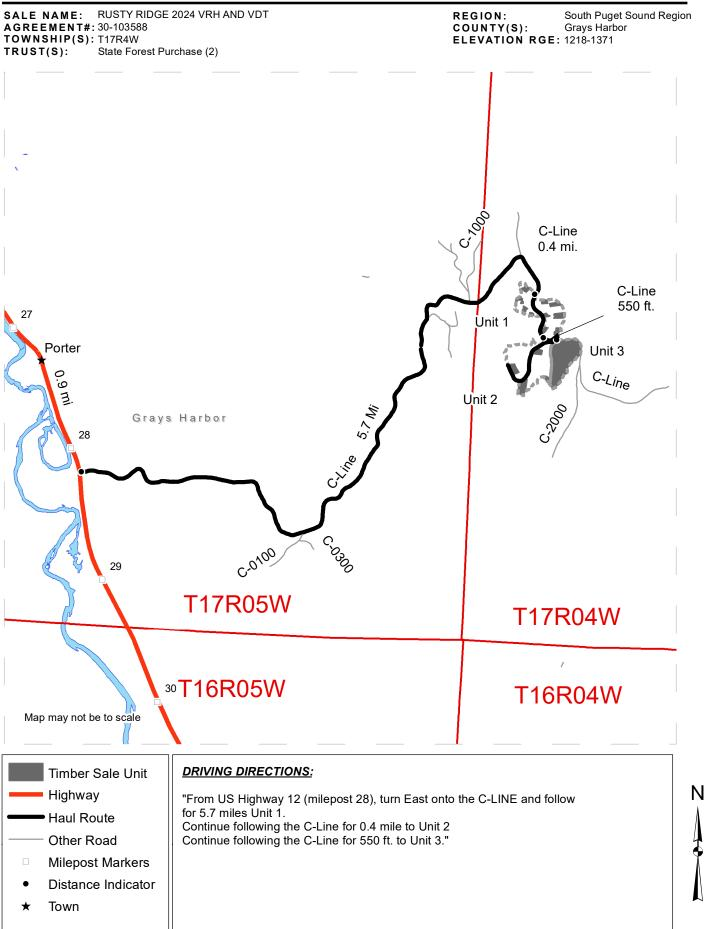
Due to the research schedule requirements, the operation window for this sale is shorter than usual - December 1, 2023 through June 30, 2024.

Purchaser shall cut all stems 6 feet tall and greater within Units #1 and #2, leaving a stump no more than 12 inches in height.

Note to cruisers and appraisers: Please refrain from leaving pink, orange, or blue flagging from your cruises in or around the sale area to avoid confusion with DNR's marking. Additionally, for the safety of the public, please remove from roads and trails all string from string boxes used during appraising or cruising this sale.



Prepared By: ddun490





SALE NAME: LICORICE ROOT

AGREEMENT NO: 30-103624

AUCTION: November 14, 2023 starting at 10:00 a.m., COUNTY: Mason South Puget Sound Region Office, Enumclaw, WA

SALE LOCATION: Sale located approximately 14 miles northwest of Hoodsport, WA

PRODUCTS SOLD AND SALE AREA:

EAREA: All timber, except trees marked with blue paint or bounded out by yellow leave tree area tags, snags, and down wood greater than 5 years from the day of the sale, bounded by the following: white Timber Sale Boundary tags and the 2580 Road in Unit #1; white Timber Sale Boundary tags, the 2580 Road, and private property marked with yellow USFS tags and pink ribbon in Unit #2; white Timber Sale Boundary tags, timber type change marked with pink flagging, private property marked with yellow USFS tags and pink ribbon in Unit #3;

All timber bounded by orange Right of Way tags in Unit #4;

All forest products above located on part(s) of Sections 3 and 4 all in Township 24 North, Range 3 West, W.M., containing 111 acres, more or less.

CERTIFICATION: This sale is certified under the Sustainable Forestry Initiative® program Standard (cert no: BVC-SFIFM-018227)

ESTIMATED SALE VOLUMES AND QUALITY:

	Avg H	Ring	Total				Ν	IBF by	Grad	e				
Species	DBH C	ount	MBF		1P	2P	3P	SM	1 S	2S	3S	4S	UT	
Douglas fir	14.9	9	2,663							1,003	1,264	388	8	
Hemlock	12.1		652							115	354	146	37	
Redcedar	13.5		200								115	85		
Red alder	12.9		25							5	3	17		
Cottonwood	23		10							10				
Sale Total			3,550											
MINIMUM BI	D:	\$1,0	040,000.00				BID) MET	HOD	:	Sealed I	Bids		
PERFORMAN SECURITY:	ICE	\$10	0,000.00				SAI	LE TY	PE:]	Lump S	um		
EXPIRATION	DATE:	Oct	ober 31, 2026				AL	LOCA	TION	1: 1	Export	Restrict	ed	
BID DEPOSIT	۰.	\$10	4 000 00 or Bid Bo	nd	Said	denos	it chal	l consti	ituta a	n onan	ing hid	at the s	nnraio	~

- **BID DEPOSIT:** \$104,000.00 or Bid Bond. Said deposit shall constitute an opening bid at the appraised price.
- **HARVEST METHOD:** Harvest activities are estimated to be 80 percent uphill cable, 15 percent downhill cable and 5 percent ground based harvest. Cable and ground based equipment, with self-leveling equipment limited to sustained slopes of 60 percent or less, ground based equipment limited to sustained slopes of 45 percent or less and tracked ground based equipment limited to sustained slopes of 35 percent or less. Yarding may be restricted during wet weather if rutting becomes excessive, per clause H-017.



Falling, yarding, timber haul will not be permitted on weekends or State recognized holidays, unless approved in writing by the Contract Administrator.

ROADS: 45.34 stations of optional construction. 30.71 stations of optional reconstruction. 274.14 stations of required prehaul maintenance. 292.25 stations of post-haul maintenance. 31.37 stations of abandonment, if constructed. 24.11 stations of abandonment, if used. Purchaser maintenance on the 2510, 2572, 2573 and 2580 roads and Spurs 1 and 2. Designated maintenance on all other roads used.

Rock for this proposal can be obtained from the State Owned 2510 Pit at no cost to the Purchaser or any commercial source at the Purchaser's expense. Rock source development is to be per Section 6 in the Road Plan and according to the Rock Source.

Operation of road construction equipment and rock haul will not be permitted on weekends or State recognized holidays, unless authority to do so is granted in writing by the Contract Administrator.

ACREAGE DETERMINATION

CRUISE METHOD: Acreage was determined by traversing boundaries by GPS and by multiplying length times width. GPS data files are available at DNR's website for timber sale packets. See cruise narrative for cruise method.

FEES: \$60,350.00 is due on day of sale. \$9.00 per MBF is due upon removal. These are in addition to the bid price.

SPECIAL REMARKS: This sale contains Douglas-fir high quality poles and saw logs.

Tailhold restriction areas for slope stability protection are located near Units #1, #2, and #3.

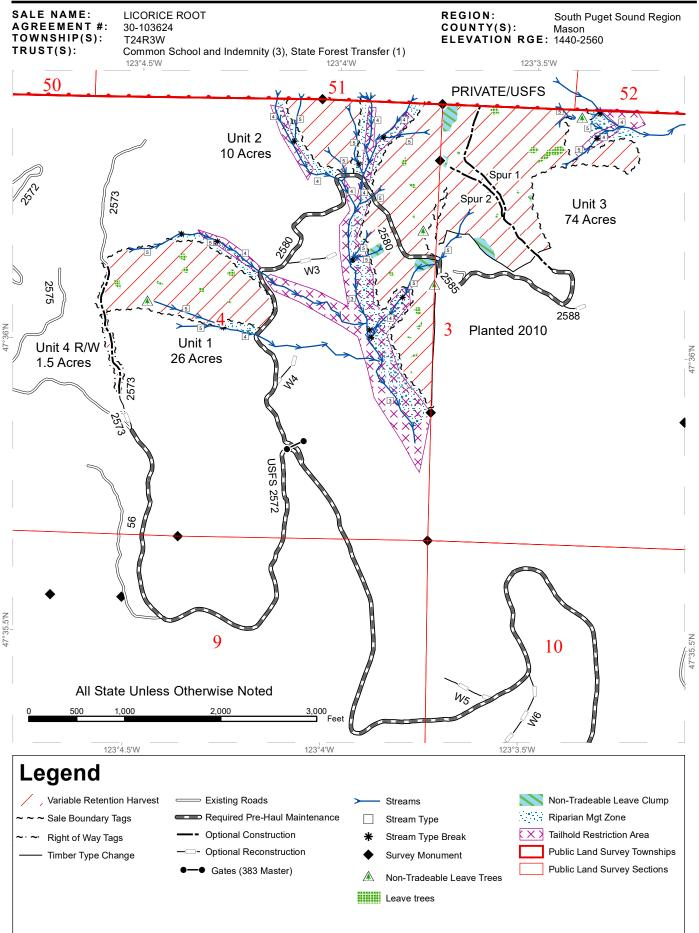
Non-tradeable leave trees and clumps are located within Units #1, #2, and #3.

Full bench construction is associated with portions of Spurs 1 and 2 per Road Plan clause 4-12.

Downhill yarding within Unit #2 and #3 is likely necessary.

Note to cruisers and appraisers: Please refrain from leaving pink, orange or blue flagging from your cruises in or around the sale area to avoid confusion with DNR's marking. Additionally, for the safety of the public, please remove from roads all string from string boxes used during appraising or cruising this sale.

See map for gate locations. Gate keys may be obtained by contacting the South Puget Sound Region Office at 360-825-1631 or by contacting Jeremy Homer at 360-520-1409.



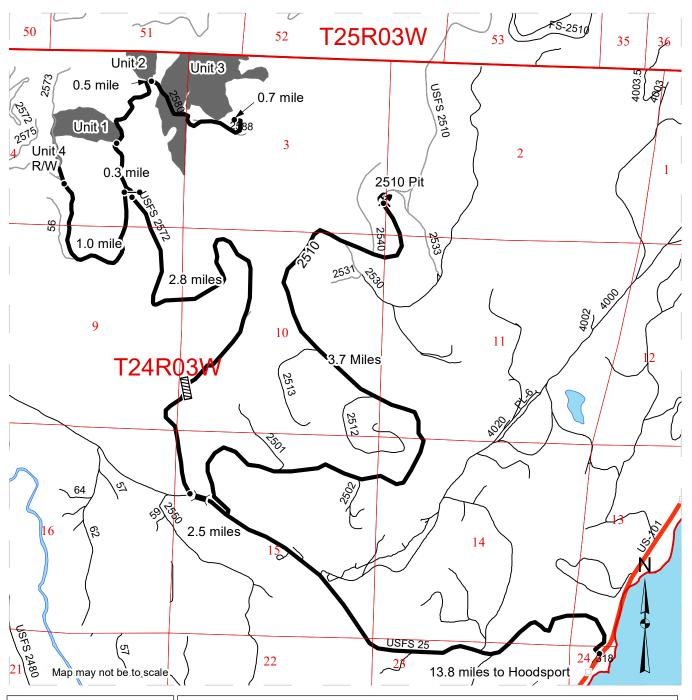
 SALE NAME:
 LICORICE ROOT

 AGREEMENT#:
 30-103624

 TOWNSHIP(S):
 T24R3W

 TRUST(S):
 Common School and Indemnity (3), State Forest Transfer (1)

REGION:South Puget Sound RegionCOUNTY(S):MasonELEVATION RGE:1440-2560



Timber Sale Unit
Haul Route
Other Road
Highway
Milepost Markers
🛏 Bridge
Culvert
 Distance Indicator
●—● Gate (383 Master)
Rock Pit

DRIVING DIRECTIONS FROM HOODSPORT:

Travel north on US-101 for 13.8 miles. Left onto USFS 25 Road for 2.5 miles. Right on the USFS 2572 Road for 2.8 miles. Right on the 2580 Road (gate #36) for 0.3 miles to Unit 1, Continue for 0.5 miles to Unit 2 then continue for 0.7 miles to Unit 3.

To rock pit: Left on USFS 25 Road for 2.3 miles. Right on the USFS 2510 Road for 3.7 miles to pit.



SALE NAME: Q JUPITER

AGREEMENT NO: 30-104762

AUCTION:	November 14, 2023 starting at 10:00 a.m., Northeast Region Office, Colville, WA	COUNTY: Okanogan
SALE LOCATION:	Sale located approximately 11 miles west of Loc	omis, WA.
PRODUCTS SOLD AND SALE AREA:	All conifer species except for leave trees banded by yellow leave tree area tags and two standing s bounded by white timber sale boundary tags; All trees banded with yellow paint and leave trees bo Unit 2 bounded by white timber sale boundary ta by orange right of way boundary tags.	snags per acre in Units 1, 3, 4, 5 and 6 green conifer species except for leave bunded by yellow leave tree area tags in ags; and all right of way timber bounded
	All forest products above located on part(s) of S 39 North, Range 25 East, Sections 1, 12 and 24 a W.M., containing 219 acres, more or less.	
CERTIFICATION:	This sale is certified under the Sustainable Fores	try Initiative® program Standard (cert

no: BVC-SFIFM-018227)

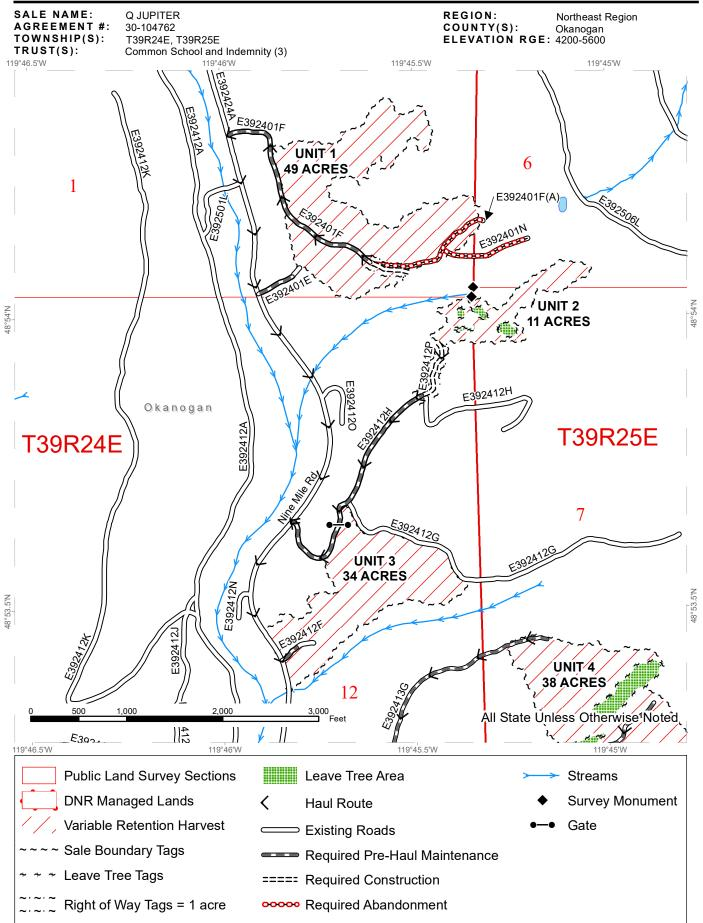
ESTIMATED SALE VOLUMES AND QUALITY:

Species	Avg R DBH Co	-	P S	MI SM 1S	BF by Grade 2S 3S	4S	5S	6S	UT
Douglas fir Spruce Lodgepole Alpine fir Larch Sale Total	12.4 13.4 9.1 7.7 9.3	2,010 154 141 13 3 2,321			301 1,311 42 86 69	398 26 72 13 3			
MINIMUM BI	D:	\$343,000.00		BID	METHOD:		Sealed B	ids	
PERFORMAN SECURITY:	NCE	\$68,600.00		SAL	E TYPE:		Lump Su	ım	
EXPIRATION	DATE:	November 30, 202	25	ALL	OCATION	:	Export R	estrict	ed
BID DEPOSIT	ſ :	\$34,300.00 or Bid price.	Bond. Said de	posit shall c	onstitute an	open	ing bid at	the ap	opraised
HARVEST M	ETHOD:	Track skidder, Ru will not be permit Contract Adminis from May 1 to Au timing restrictions	ted from March trator due to spi gust 1 in Unit 2	15 to June ring breakup	1 unless auth . Falling and	iorize d yar	d in writ ding will	ing by not be	the permitted
ROADS:		16.21 stations of r 29.54 stations of a will not be permit	bandonment.	50.00 station	s of decomm	nissio	ning. R	load co	onstruction

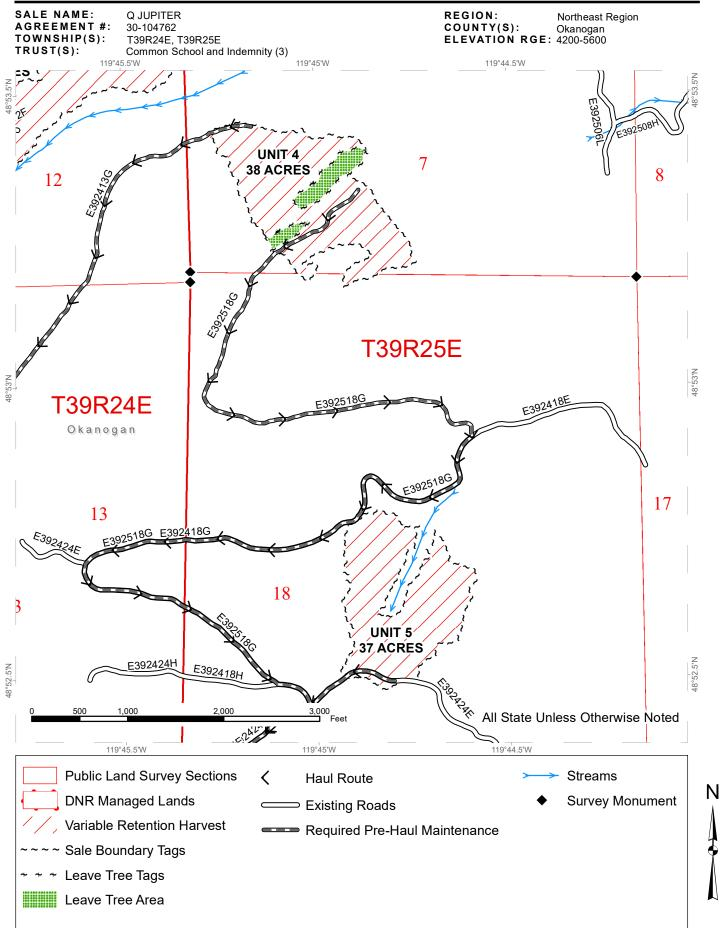


Contract Administrator due to spring breakup. Road construction will not be permitted from May 1 to August 1 in Unit 2 unless authorized in writing by the State due to wildlife timing restrictions. The hauling of forest products will not be permitted from March 15 to June 1 unless authorized in writing by the Contract Administrator due to spring breakup. The hauling of forest products will not be permitted from May 1 to August 1 in Unit 2 unless authorized in writing by the State due to wildlife timing restrictions.

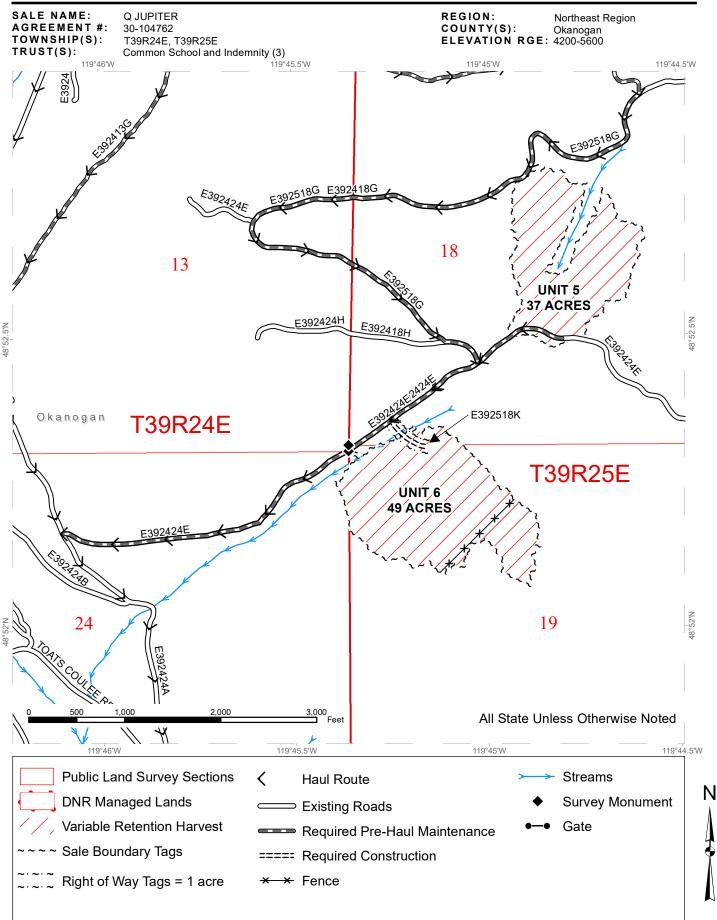
ACREAGE DETERMINATION										
CRUISE METHOD:	Acreage determined using GPS methods. Acreage shown above is net harvest acres in harvest units. All species: 7.0 - 17.5 inches dbh has minimum top of 4.6 inch dib. All species 17.6 inches and greater dbh have a minimum top dib of 40% of dob at 16 feet or a 6 inch top whichever is greater.									
FEES:	\$39,457.00 is due on day of sale. \$9.00 per MBF is due upon removal. These are in addition to the bid price.									
SPECIAL REMARKS:	Locked gates restrict access to Units 2 and 4. Contact the Northeast Region Office at (509) 684-7474 for access.									

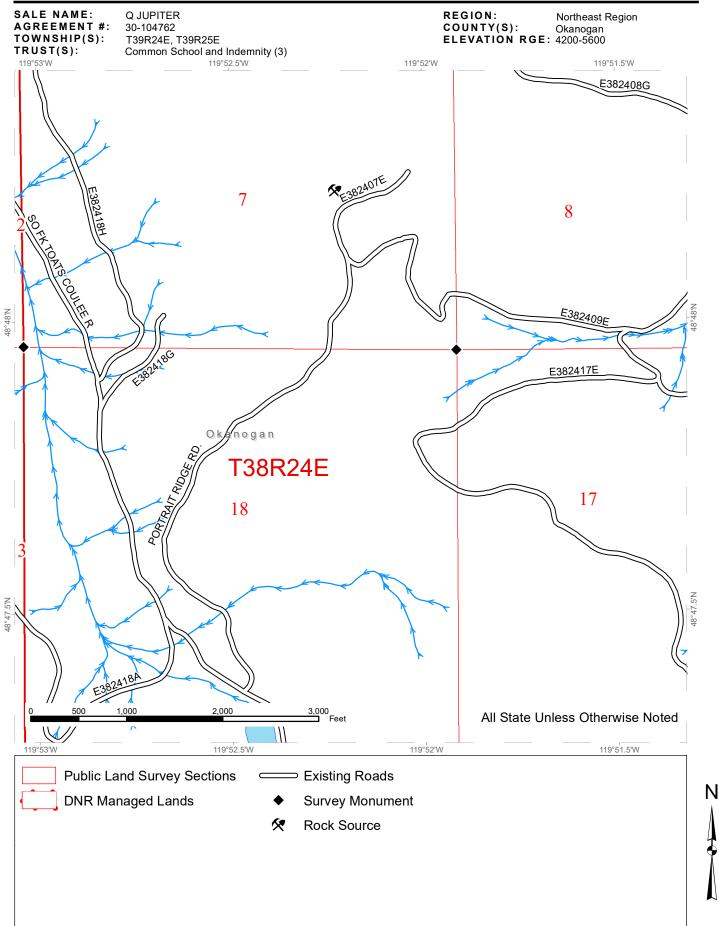


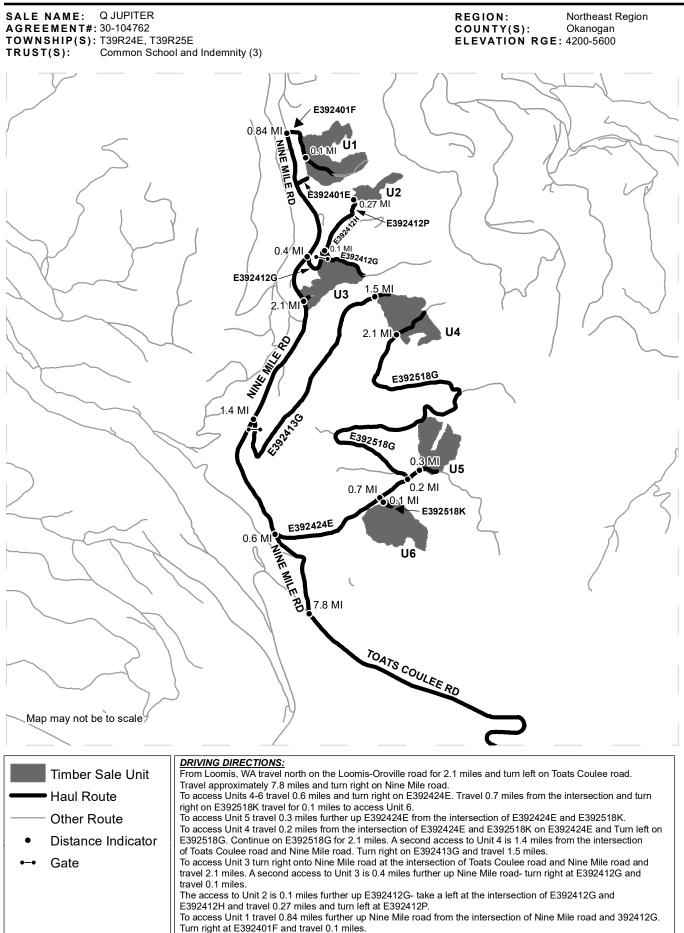
Prepared By: ljen490



Prepared By: ljen490

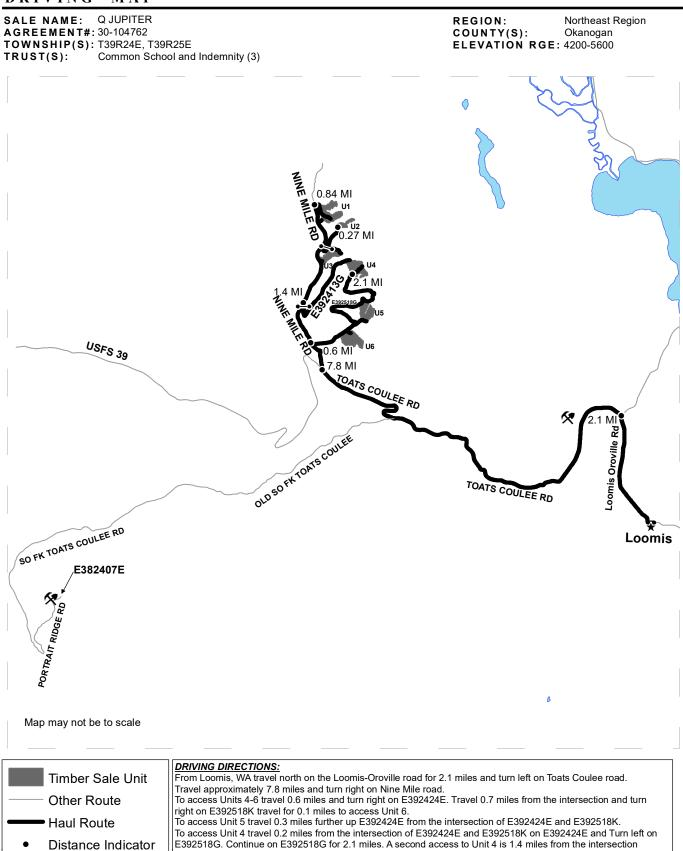






Prepared By: ljen490

Modification Date: ljen490 8/9/2023



- Gate
- 🛠 Rock Source

travel 0.1 miles.

★ Town

The access to Unit 2 is 0.1 miles further up E392412G- take a left at the intersection of E392412G and E392412H and travel 0.27 miles and turn left at E392412P. To access Unit 1 travel 0.84 miles further up Nine Mile road from the intersection of Nine Mile road and 392412G. Turn right at E392401F and travel 0.1 miles.

To access Unit 3 turn right onto Nine Mile road at the intersection of Toats Coulee road and Nine Mile road and travel 2.1 miles. A second access to Unit 3 is 0.4 miles further up Nine Mile road- turn right at E392412G and

of Toats Coulee road and Nine Mile road. Turn right on E392413G and travel 1.5 miles.

Prepared By: ljen490



SALE NAME: IN THE PIPELINE

AGREEMENT NO: 30-104154

AUCTION:	November 16, 2023 starting at 10:00 a.m., COUNTY: Pacific Pacific Cascade Region Office, Castle Rock, WA										
SALE LOCATION:	Sale located approximately 6 miles northeast of Lebam										
PRODUCTS SOLD AND SALE AREA:	All timber, except trees marked with blue paint, trees bound out by yellow "Leave Tree Area" tags, and all down timber existing 10 years prior to the day of sale, bounded by the following;										
	Unit 1, white "Timber Sale Boundary" tags with pink "Timber Harvest Boundary" flagging and reprod;										
	All forest products above located on part(s) of Sections 36 all in Township 13 North, Range 7 West, Sections 30 and 31 all in Township 13 North, Range 6 West, W.M., containing 96 acres, more or less.										
CERTIFICATION:	This sale is certified under the Sustainable Forestry Initiative® program Standard (cert no: BVC-SFIFM-018227)										

ESTIMATED SALE VOLUMES AND QUALITY:

requirements.

	Avg F	Ring	Total			Ν	1BF by	e				
Species	DBH Co	-	MBF	1P	2P	3P	SM	1S	2S	3S	4S	UT
Douglas fir	24.3	8	4,518			49	568		3,236	575	62	27
Red alder	15.6		594						291	105	197	
Maple	15.7		275						145	18	112	
Hemlock	17.2		269						177	65	25	2
Redcedar	26.2		183							182	1	
Spruce	23.6		66						30	32	2	2
Sale Total			5,905									
MINIMUM BI	\$1,97	75,000.00			BII) MET	HOD	s s	ealed I	Bids		
PERFORMAN	CE											
SECURITY:		\$100,000.00			SALE TYPE: Lump Sum							
EXPIRATION	October 31, 2025					ALLOCATION: Export Restricted						
BID DEPOSIT	:	\$197,500.00 or Bid Bond. Said deposit shall constitute an opening bid at the appraised price.								appraised		
HARVEST METHOD: Cable, Cable-Assist, Shovel, and Track skidder. Harvesting activities are estimated to be 65 percent ground based yarding and 35 percent cable yarding. Ground based equipment is restricted to slopes of 45 percent and less, and shall operate only during dry soil conditions. Self-Leveling ground based yarding equipment will not be permitted on sustained slopes over 55 percent. Cable assist operations will not be permitted on slopes over 75 percent. 6 Wheeled skidder with tracks similar to ECO-TRACKS TM , will not be permitted on sustained slopes over 40 percent. See Clause H-140 for further harvest												



ROADS:

43.65 stations of optional construction. 415.00 stations of required prehaul maintenance. Rock used in accordance with the quantities on the ROCK LIST may be obtained from the P&E Extension Quarry located in Section 29, T13N, R6W, WM. on state land at no charge to the Purchaser. Purchaser shall obtain written approval from the Contract Administrator for the use of material from any other source.

Rock used in accordance with the quantities on the ROCK LIST may be obtained from the P&E Extension Quarry stockpile(s) located in Section 29, T13N, R6W, WM. on state land at no charge to the Purchaser. Purchaser shall not remove additional yardage without prior written approval from the Contract Administrator. Other stockpiles may not be used without prior written approval from the Contract Administrator.

Rock used in accordance with the quantities on the ROCK LIST may be obtained from any commercial source at the Contractor's expense. Rock sources are subject to written approval by the Contract Administrator before their use. The hauling of forest products will not be permitted from November 1 to April 30 unless authorized in writing by the Contract Administrator.

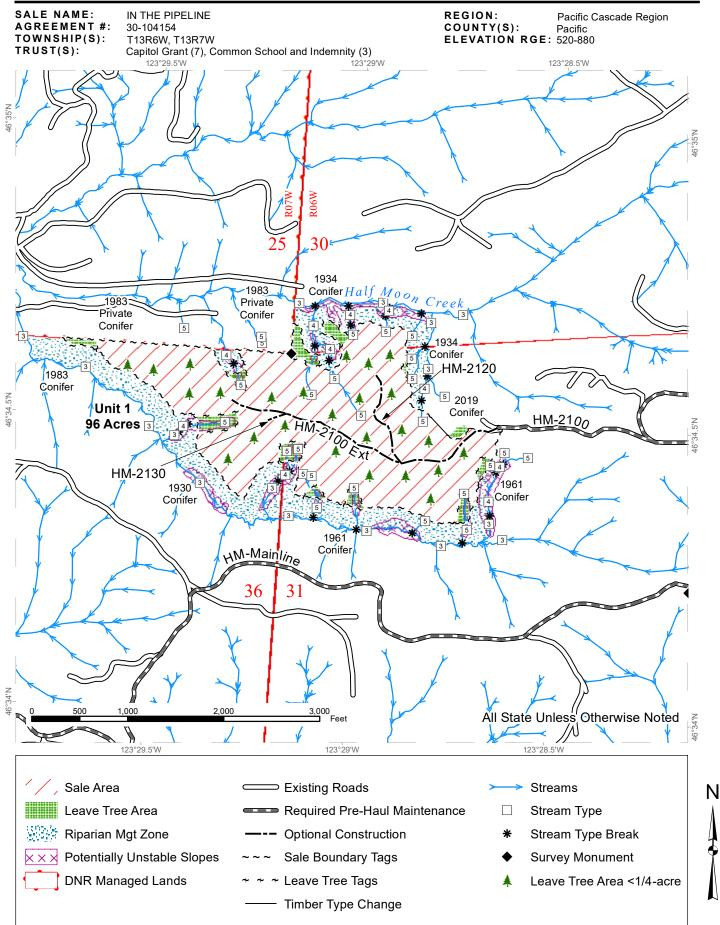
ACREAGE DETERMINATION

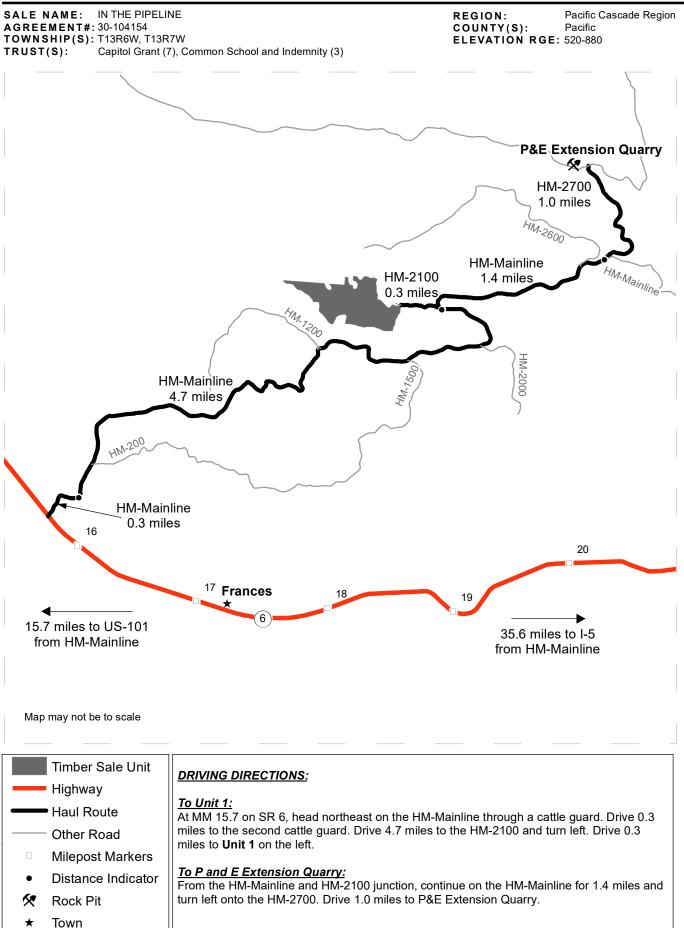
CRUISE METHOD: The sale acres were determined by GPS. The sale area was cruised using a variable plot cruise method.

FEES: \$100,385.00 is due on day of sale. \$9.00 per MBF is due upon removal. These are in addition to the bid price.

SPECIAL REMARKS: This sale contains approximately 568 MBF Special Mill DF, 490 MBF High Quality 2 Saw DF, 75 MBF high quality 3 saw DF. See Cruise for additional for additional information.

All trees 60 inches Diameter at Breast Height (DBH) and greater shall not be felled unless for safety reasons. If trees 60 inches DBH or greater needs to be felled for safety reasons, trees will be left where felled.







SALE NAME: MARSHMALLOW

AGREEMENT NO: 30-103589

AUCTION:	November 14, 2023 starting at 10:00 a.m., COUNTY: Thurston South Puget Sound Region Office, Enumclaw, WA
SALE LOCATION:	Sale located approximately 18 miles west of Olympia, WA.
PRODUCTS SOLD AND SALE AREA:	All timber execut large trace bounded out by yellow large trace area to see and down
AND SALE AREA:	All timber, except leave trees bounded out by yellow leave tree area tags, snags, and down timber existing more than 5 years from the day of sale, bounded by the following: white Timber Sale Boundary tags, and the B-5000 and B-5200 roads in Unit #1; white Timber Sale Boundary tags, and the B-5000, B-5200, and C-4800 roads in Unit #2; white Timber Sale Boundary tags, and the C-4000 Road in Units #3 and #4; white Timber Sale Boundary tags, and the C-4000 Road in Units #3 and #4; white Timber Sale Boundary tags, and the C-4000, C-8900, C-8910, and C-8912 roads in Unit #5.
	All forest products above located on part(s) of Sections 25, 26, 35 and 36 all in Township 18 North, Range 4 West, Sections 31 all in Township 18 North, Range 3 West, W.M., containing 241 acres, more or less.
CERTIFICATION:	This sale is certified under the Sustainable Forestry Initiative® program Standard (cert no:

BVC-SFIFM-018227)

ESTIMATED SALE VOLUMES AND QUALITY:

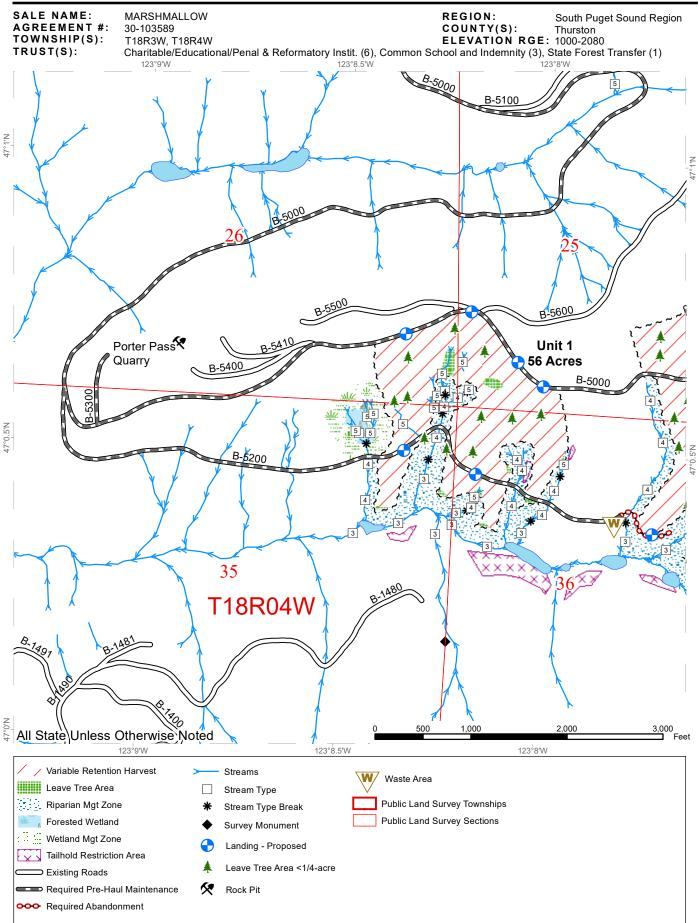
	Avg I	Ring Total MBF by Grade												
Species	DBH Co	-	MBF		1P	2P	3P	SM	1 S	2S	3S	4S	UT	
Douglas fir	19.3	9	6,032					17	4	4,058	1,494	449	14	
Hemlock	17.7		4,215						/	2,446	1,460	305	4	
Red alder	14.8		338							42	60	234	2	
Redcedar	19.9		43								38	5		
Noble fir	20.7		21							18	1	2		
Grand fir	15.6		9								6	3		
Sale Total			10,658											
MINIMUM BI	\$2,9	27,000.00				BID	METI	HOD:	5	Sealed I	Bids			
PERFORMAN SECURITY:	\$100	\$100,000.00					SALE TYPE: Lump Sum							
EXPIRATION	DATE:	October 31, 2026					ALLOCATION: Export Restricted							
BID DEPOSIT	:	\$292,700.00 or Bid Bond. Said deposit shall constitute an opening bid at the appraised price.								d				
HARVEST MI	ETHOD:	D: Harvesting activities are estimated to be 68 percent cable and 32 percent ground based harvest. Cable and cable-tethered equipment allowed on all slopes. Non-tethered self-leveling equipment limited to sustained slopes of 55 percent or less, all other ground based equipment limited to tracked equipment and 6-wheeled rubber tired skidders with over-the-tire tracks spanning both sets of rear tires on sustained slopes that are 45 percent or less. Yarding may be restricted during wet weather if rutting becomes excessive, per clause H-												

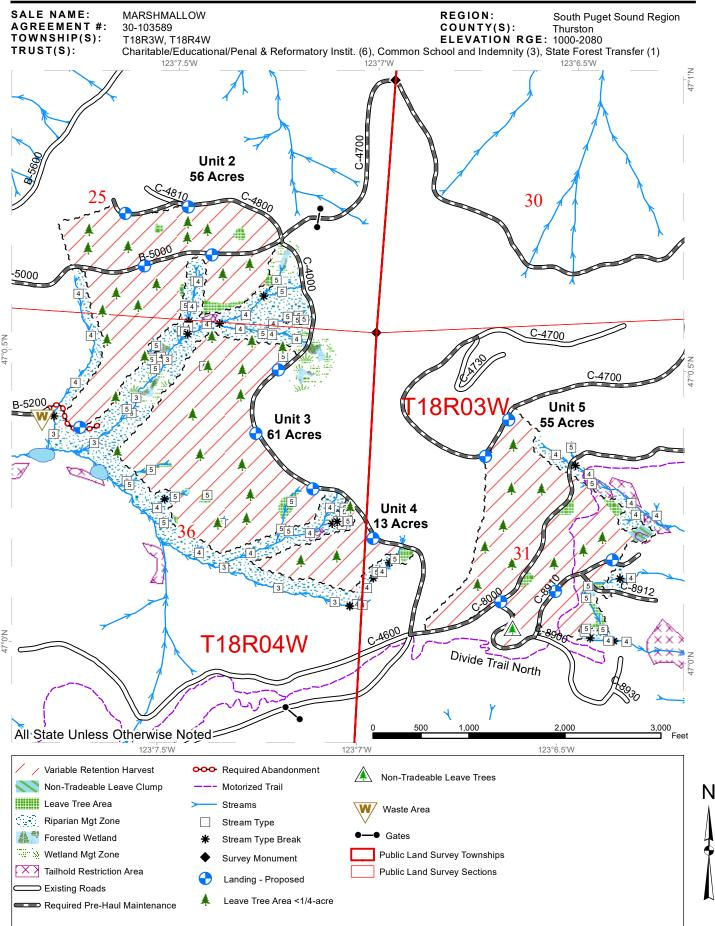
017.

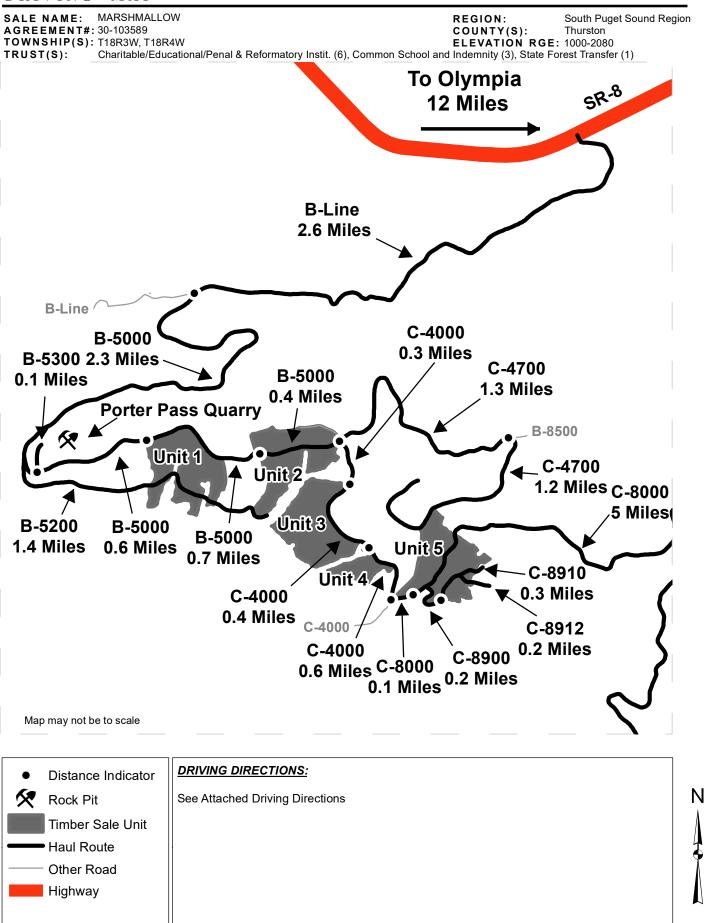
Falling and yarding will not be permitted on weekends or State recognized holidays unless authority to do so is granted, in writing, by the Contract Administrator.

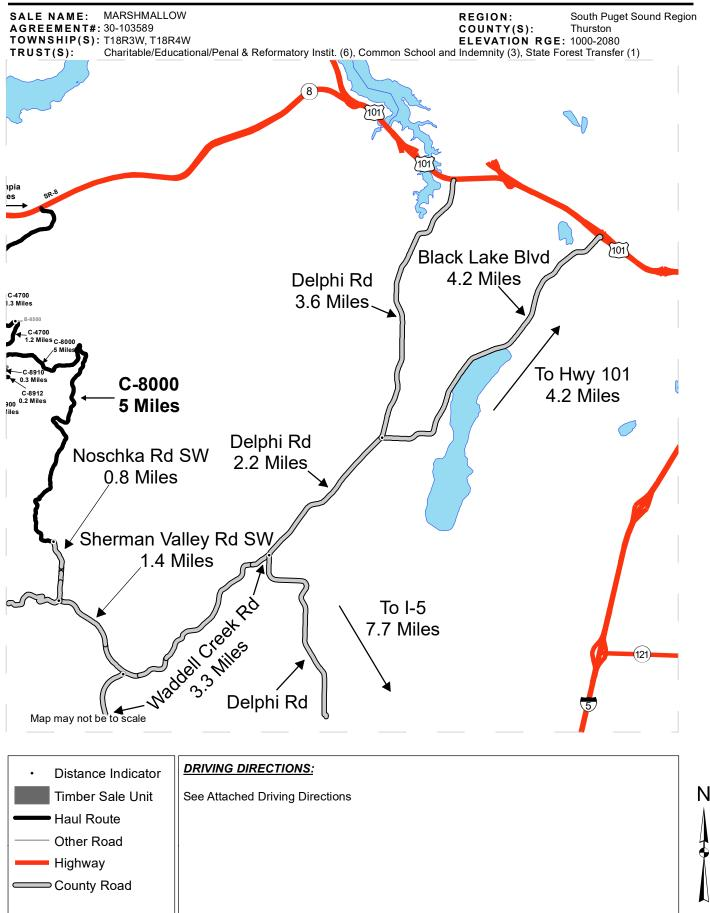


TIMBER NOTICE OF SALE **ROADS:** 964.60 stations of required prehaul maintenance. 7.20 stations of required abandonment. Road work on this sale includes optional landing construction. Purchaser maintenance on the B-5000 (Adjacent/within Units #1 and #2), B-5200, C-4000, C-4700, C-4800, C-8000 (Adjacent /within Unit #5), C-8900, C-8910, and C-8912 roads. Designated maintenance on all other roads used. Rock for this proposal may be obtained from the State owned Porter Pass Quarry, and up to 1,700cy of 2-inch crushed and up to 1,800cy of 4-inch jaw from the existing stockpiles at Porter Pass Quarry, at no cost to the Purchaser, or any commercial rock source at the Purchaser's expense. An estimated 1,872 cubic yards of commercial rock is required for surfacing on the B-Line and B-8000 Roads. See Rock Lists in the Road Plan. All road work activities will not be permitted from November 1 to April 30, nor on weekends or State recognized holidays, unless authority to do so is granted, in writing, by the Contract Administrator. If permission is granted to operate from November 1 to April 30, a maintenance plan may be required per Road Plan clause 1-26. The hauling of forest products will not be permitted from November 1 to April 30, nor on weekends or State recognized holidays, unless authorized in writing by the Contract Administrator. If permission is granted to operate from November 1 to April 30, preventative measures may be required to protect water, soil, roads and other forest assets. **ACREAGE DETERMINATION CRUISE METHOD:** Unit acreage was determined by traversing boundaries by GPS in all units, and length times width for existing roads in Units #1, #2, and #5. GPS data files are available at DNR's website for timber sale auction packets. See cruise narrative for cruise method. FEES: \$181,186.00 is due on day of sale. \$9.00 per MBF is due upon removal. These are in addition to the bid price. **SPECIAL REMARKS:** Purchaser shall cut all hardwood stems more than 6 feet tall within the harvest units, leaving a stump no more than 12 inches in height. There are trees in all units from previous thinnings painted with a single blue or yellow band. Trees painted with a single blue or yellow band are take trees, unless located within tagged leave tree area clumps. This sale includes replacement of 14 stream culverts (no fish) and 23 cross-drain culverts, including 4 contingency cross-drain culverts, depending on need. Purchaser shall close recreation trails associated with Unit #5 per Schedule A. Purchaser shall abate dust on the B-Line from stations 638+35 to 647+00 per Contract Administrator discretion. Landings shall be built 50 feet off the B-5000, B-5200, C-4000, C-4700, C-4800, C-8000, and C-8010 roads. Landings shall be marked by Purchaser and approved by the Contract Administrator prior to construction. Note to cruisers and appraisers: Please refrain from leaving pink, orange, or blue flagging from your cruises in or around the sale area to avoid confusion with DNR's marking. Additionally, for the safety of the public, please remove from roads and trails all string from string boxes used during appraising or cruising this sale.









Driving Directions

Heading West from Olympia off Hwy 8, just before milepost 16, turn South on the B-Line for 2.6 miles. Turn left onto the B-5000. To reach Porter Pass Quarry continue on the B-5000 for 2.3 miles and turn left onto the B-5300 and continue for 0.1 miles. For Unit 1, return to the B-5000 and head East, continue 0.6 miles and you will arrive. To reach Unit 2, continue East on the B-5000 for 0.7 miles and you will arrive. For Unit 3, continue East on the B-5000 for 0.4 miles. Turn right on the C-4000 and continue for 0.3 miles and you will arrive. Continue 0.4 miles on the C-4000 to reach Unit 4. For Unit 5, continue on the C-4000 for 0.6 miles to the C-4000/C-8000 junction. Once at this junction, turn left onto the C-8000. Continue for 0.1 miles and you will have arrived.