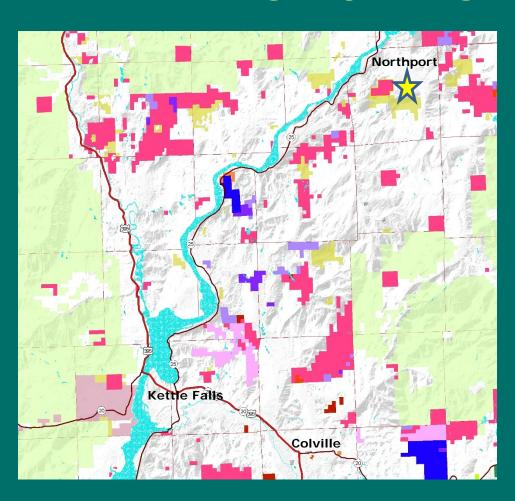
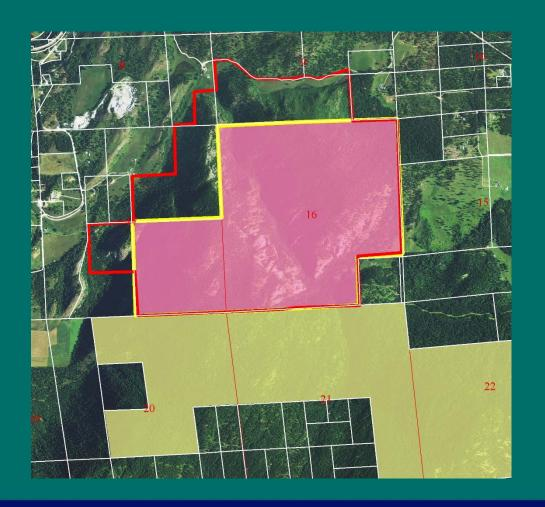
Stevens County



Stevens County

Near Northport & the Canadian Border

Transfer to
Trombetta
Canyon NAP



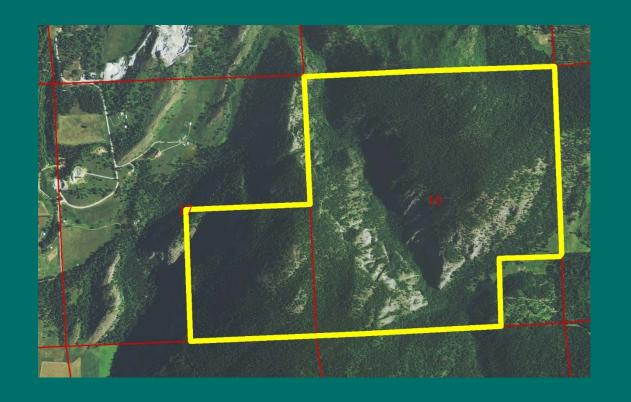
Trombetta

Canyon NAP –

approved

boundary

Largest parcel in the NAP boundary



Common School Trust S. 16 & 17

760 acres

Second growth DF, RC, GF

North end of parcel




Middle of parcel









Appraised Value of Transfer Property

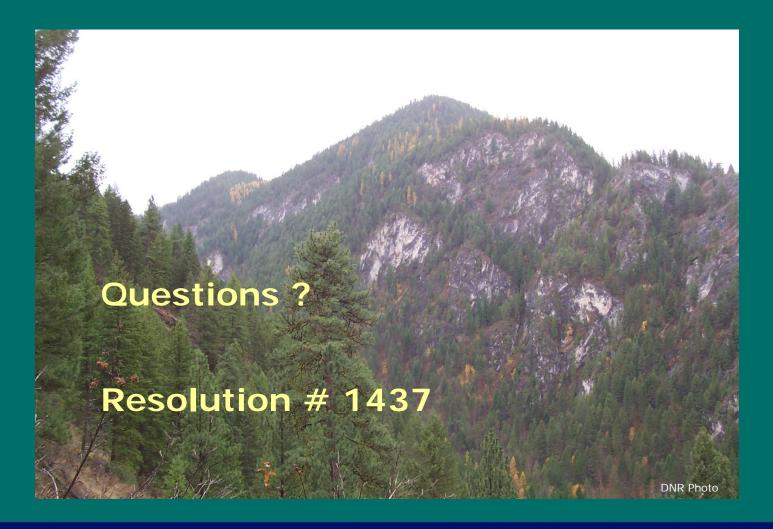
Timber	(6,284 MBF)	\$ 1,350,000	\$ 215 /MBF
Land & Reprod	(760.00 acres)	\$ 350,000	\$ 461/acre
TOTAL		\$ 1,700,000	\$ 2,237/acre

Distribution of Funds

Timber Value - Common School Construction Account

Land Value - Real Property Replacement Account







WASHINGTON STATE DEPARTMENT OF

Natural Resources

Peter Goldmark - Commissioner of Public Lands