

WASHINGTON STATE DEPARTMENT OF Natural Resources

Peter Goldmark - Commissioner of Public Lands

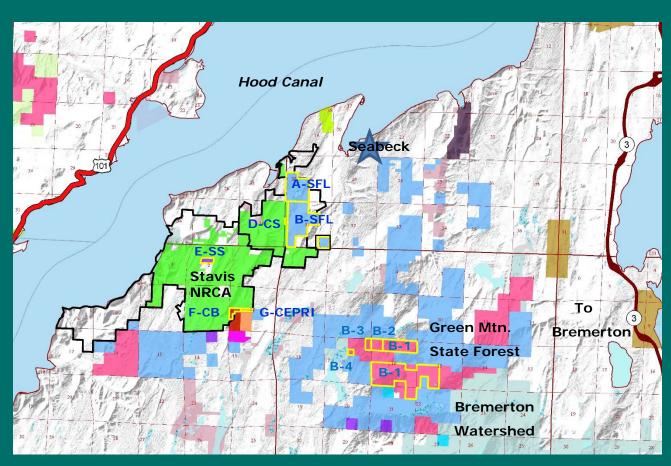
Stavis Trust Land Transfer 02-090369

Stavis Inter-Trust Exchange 86-090899

Kitsap County



Stavis - Location

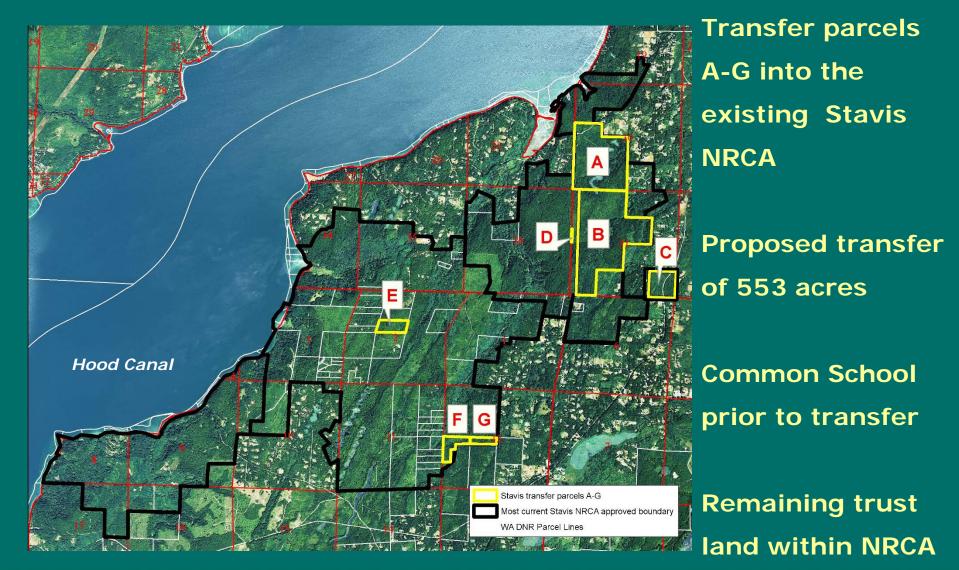


Located near Seabeck in **Kitsap County Transfer Parcels** into the Stavis NRCA (A to G) **Common School Parcels in Green**

Mtn. State Forest



Stavis - TLT







Stavis – TLT



Heritage quality plant communities

Habitat for Puget Sound Salmon

Water Quality enhancement for **Hood Canal**

Low impact recreation



Board of Natural Resources May 5, 2015

Stavis Estuary - DNR Photo

Stavis Inter-Trust Exchange 86-091402

Stavis TLT 02-090360

Stavis – TLT

Appraised Value of Transfer Property

Timber (4,342 Mbf)	\$ 451 /MBF	\$ 1,960,000
Land (553.21 acres)	\$ 6,049 /acre	\$ 3,346,200
Total – TLT Transfer	\$ 9,592 / acre	\$ 5,306,200

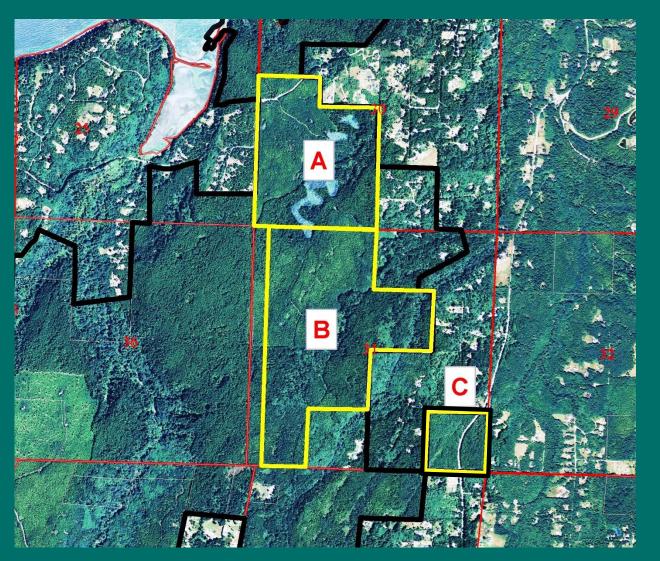
Distribution of Funds

Timber Value - Common School Construction Account

Land Value - Real Property Replacement Account





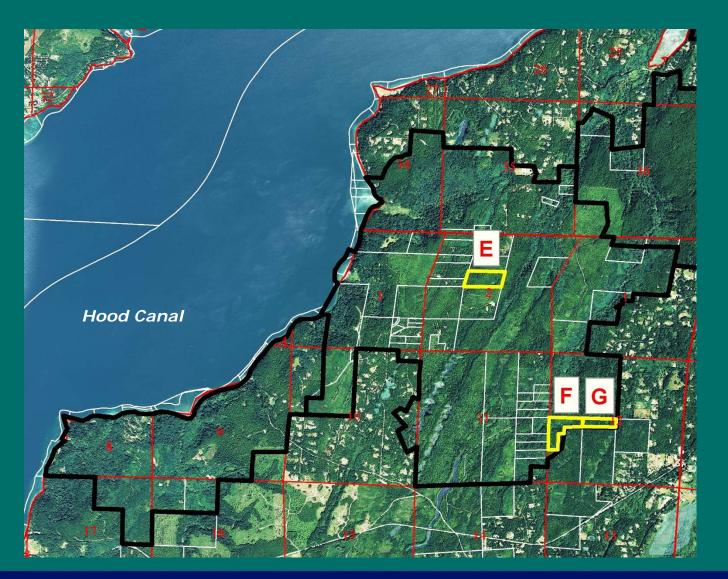


Parcels A, B, C will become Common **School Trust** 502 acres -**State Forest** Land Trust (A,B,C)

Part of the proposed TLT transfer



WASHINGTON STATE DEPARTMENT OF Natural Resources

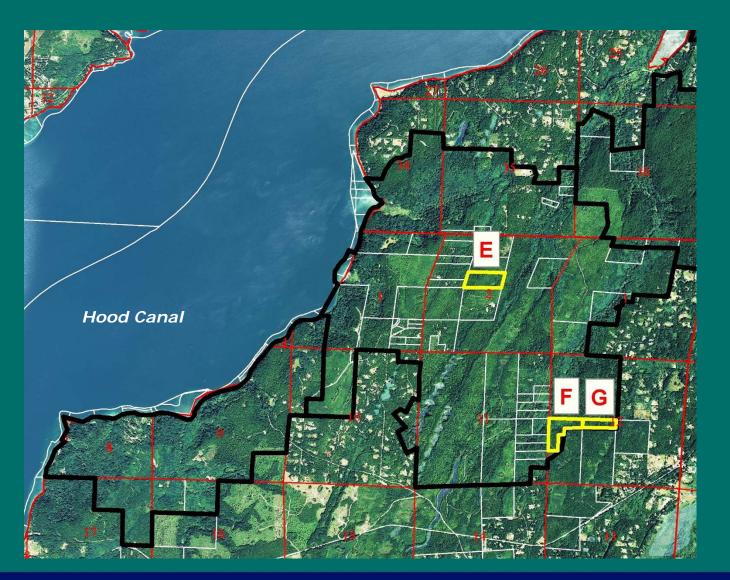


Parcel E will become Common **School Trust**

21 acres currently **Scientific School Trust**







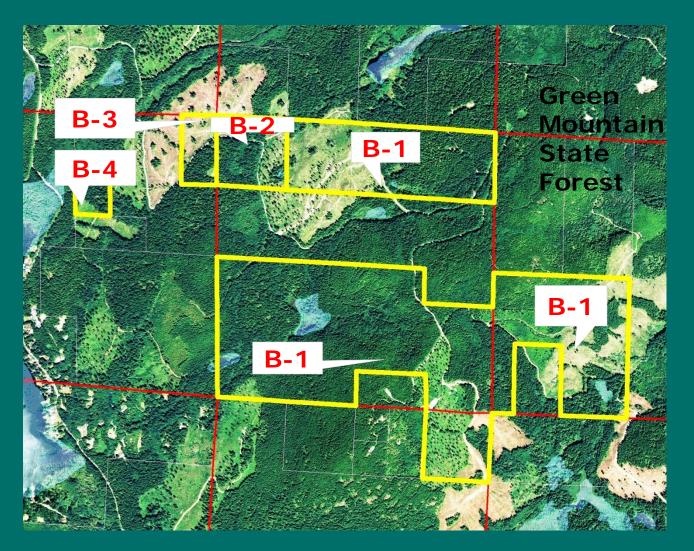
Parcel F & G will become Common School Trust

Parcel F - 20 acres currently CB Trust

Parcel G – 10 acres currently CEPRI Trust







B-1 becomes State Forest Land Trust; 531.86 ac

B-2 becomes Scientific School Trust; 41.40 ac

B-3 becomes Capitol Trust; 19.81 ac

B-4 becomes CEPRI Trust; 9.86 ac



Parcels A,B,C (State Forest Land to CS)

Timber (4,342 Mbf)	\$ 451 /MBF	\$ 1,960,000
Land (501.89 acres)	\$ 5,515 /acre	\$ 2,768,000
Total	\$9,420 /acre	\$4,728,000

Parcel B-1 (CS to State Forest Land)

Timber	(9,280 Mbf)	\$ 355 /acre	\$ 3,291,000
Land	(531.86 acres)	\$ 2,790 /acre	\$ 1,484,000
Total		\$8,978 /acre	\$4,775,000



Parcel E (Scientific School to CS)

Timber (0 Mbf)	\$ 0 /MBF	\$ O
Land (20.55 acres)	\$ 13,285 /acre	\$ 273,000
Total	\$13,285 /acre	\$273,000

Parcel B-2 (CS to Scientific School)

Timber	(389 Mbf)	\$ 445 /MBF	\$ 173,000
Land	(41.40 acres)	\$2,464 /acre	\$ 102,000
Total		\$6,643 /acre	\$275,000



Parcel F (Capitol Building to CS)

Timber (0 Mbf)	\$ 0 /MBF	\$ O
Land (20.00 acres)	\$ 8,600 /acre	\$ 172,000
Total	\$8,600 /acre	\$172,000

Parcel B-3 (CS to Capitol Building)

Timber (269 Mbf)	\$ 446 /MBF	\$120,000
Land (19.81 acres)	\$ 2,574 /acre	\$ 51,000
Total	\$8,632 /acre	\$171,000



Parcel G (CEP&RI to CS)

Timber (0 Mbf)	\$ 0 /MBF	\$ O
Land (10.00 acres)	\$ 13,200 /acre	\$132,000
Total	\$13,200 /acre	\$132,000

Parcel B-4 (CS to CEP&RI)

Timber	(247 Mbf)	\$ 441 /MBF	\$109,000
Land	(9.86 acres)	\$ 2,434 /acre	\$ 24,000
Total		\$13,489 /acre	\$133,000



- Joint public hearing in Seabeck September 3, 2014
- Twenty eight meeting attendees
- Eight persons testified in favor of the NRCA expansion
- One person testified in favor of the exchange
- Two letters desiring more information
- No known opposition to the exchange





Questions ?

Stavis Inter-Trust Exchange Resolution #1451

Stavis Trust Land Transfer Resolution #1452





WASHINGTON STATE DEPARTMENT OF Natural Resources

Peter Goldmark - Commissioner of Public Lands