

WASHINGTON STATE DEPARTMENT OF Natural Resources

Peter Goldmark - Commissioner of Public Lands

2013-2015 TLT Project Status

Approved for transfer earlier this biennium

Mount Si Elk River Trombetta Canyon Lake Spokane Pleasant Valley Stavis Beausite Lake Green River 36 West Poulsbo Klickitat Canyon Morning Star

For Board Consideration June 2, 2015Spud MountainColumbia Falls



2013-2015 TLT Project Status

- Total of 6,295 acres conserved
- 13 projects
- 7 natural areas, 4 counties, 1 city, 1 park district

Approximate Fund Transfers for 13 projects

Common School Construction Account – Current transfers plus estimate of total future transfers for biennium (81.6%)	\$ 44,376,000
Real Property Replacement Account – Total land transfers	\$ 9,977,200
Total –	\$ 54,353,200



Spud Mountain Trust Land Transfer 02-090368

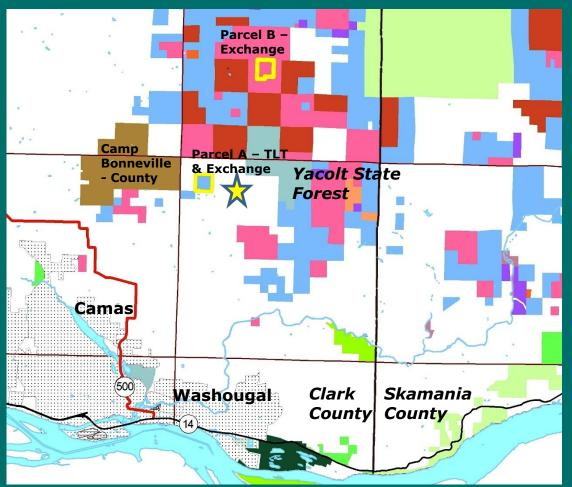
Spud Mountain Inter-Trust Exchange 86-091847

Clark County





Spud Mountain Trust Land Transfer



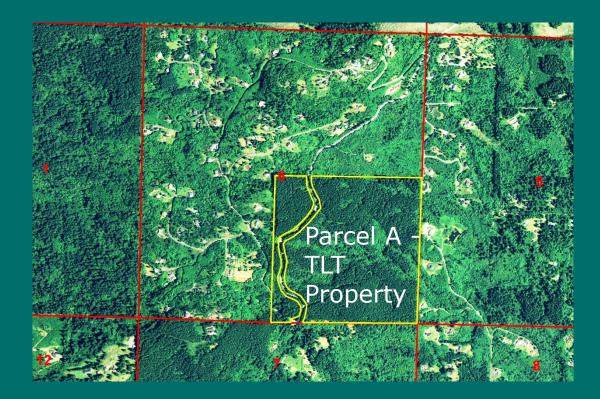
Clark County

North of Camas **Transfer to Clark** County -Environmental **Services**

Recreation, Open **Space or Wildlife** Habitat



Spud Mountain Trust Land Transfer



Common School at time of transfer

155.83 acres

Rural residential area

Site Class 2

Trees 45-60 years old; open grown



Spud Mountain Trust Land Transfer

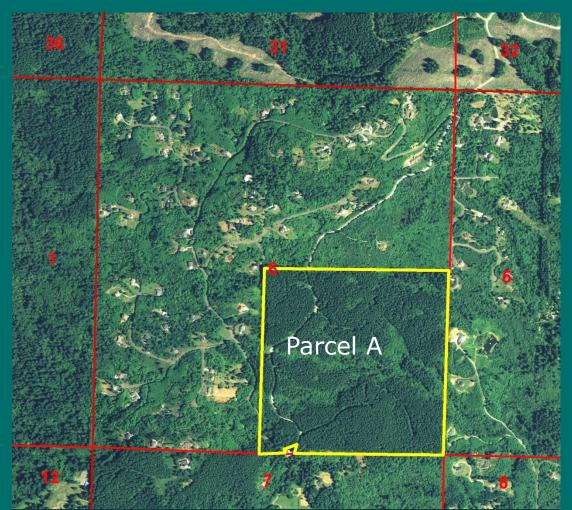
Appraised Value – Transfer Parcel (Parcel A)

Timber (2,021 Mbf)	\$ 374 /MBF	\$ 755,000
Land (155.83 acres)	\$ 6,032 /acre	\$ 940,000
Total – Parcel A	\$ 10,877/acre	\$ 1,695,000

Distribution of Funds Timber Value - Common School Construction Account Land Value - Real Property Replacement Account



Spud Mountain Inter-Trust Exchange Parcel A



Parcel A – Exchange and TLT

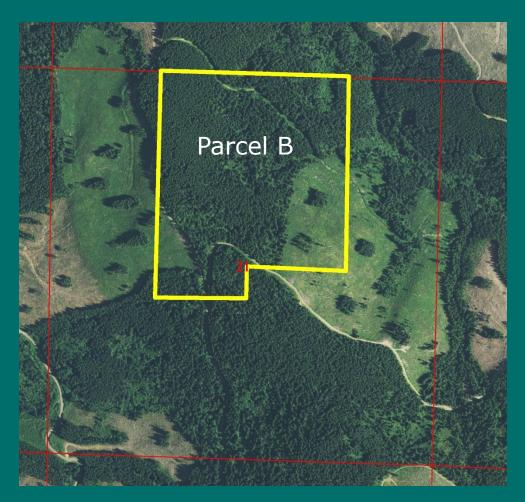
SFL Trust to Common School Trust

Southeast portion of Section 6

163.27 acres



Spud Mountain Inter-Trust Exchange



Parcel B – Exchange and retain

173 acres

Common School Trust to SFL Trust

Yacolt State Forest – S. 21



Spud Mountain Inter-Trust Exchange

Appraised Value – Parcel A (SFL to Common School)

Total – Parcels A&B	\$10,382 /acre	\$ 1,695,000
Land (163.27 acres)	\$ 5,757 /acre	\$ 940,000
Timber (2,021 Mbf)	\$ 374 /MBF	\$ 755,000

Appraised Value – Parcel B (Common School to SFL)

Timber (4,228 Mbf)	\$ 363 /MBF	\$ 1,534,000
Land (173 acres)	\$ 1,017 /acre	\$ 176,000
Total – Parcel B	\$ 9,884 /acre	\$ 1,710,000




Spud Mountain Inter-Trust Exchange

- Public Hearing in Camas on April 8, 2015
- 7 attendees; no opposition; 1 person spoke in favor;
- 1 written letter in support



Spud Mountain



Questions ?

Spud Mountain Inter-Trust Exchange Resolution #1453

Spud Mountain Trust Land Transfer Resolution #1454





WASHINGTON STATE DEPARTMENT OF Natural Resources

Peter Goldmark - Commissioner of Public Lands