SUMMARY OF PROPOSED BOARD SALES

SPECIAL BOARD MEETING - MAY 19, 2017

FY17

FSC®									Harvest	Volume	Value/	Total	Total Minimum		
No. County	Region	Agree#	90	Trust	Sale Name	Species	Acres	Age	Type	MBF/Acre	MBF	MBF	Bid Value		
1 Snohomish	NW	89642		01-100%	SINGLETARY	DF-72%,MA/RA-17%,RC-6%, WW-5%	166	75	Variable Retention	34	\$167	5,711	\$956,000		
Totals							166	-		34	\$167	5,711	\$956,000		
Trust Codes:				-						Species Cod-	es:				
01 = State Forest Board Transfer				07 = Capitol Building	38 = Washington State University				DF= Douglas-fir						
02 = State Forest Board Purchase				08 = Normal School	41 = University Repayment				RA= Red alder						
03 = Common School & Indemnity				09 = Escheat	42 = Forest Board Repayment				RC= Western redcedar						
04 = Agricultural School			10 = Scientific School	77 = Water Pollution Control				WW= White Woods (hemlock and true firs)							
05 = University - Transferred				11 = University - Original						WL= Western larch					

12 = Community College Forest Reserve

ω If marked, all or part of this sale Forest Stewardship Council® (FSC)-certified (certificate No. BV-FM/COC-080501)

Note: Contract harvest sort sales above list the total minimum bid as delivered values, not stumpage. The net or stumpage value will be realized after the harvesting costs are paid out.

SEPA SUMMARY OF PROPOSED BOARD SALES

06 = C.E.P. & R.I.

SPECIAL BOARD MEETING - MAY 19, 2017

FY17

PP= Ponderosa pine LP= Lodgepole pine

		l			Threshold Determination			
No	County	Agreement #	Sale Name	Acres	DNS	MDNS	ADDM	SEPA Comments
	Snohomish	89642	SINGLETARY	166		х	X	Sierra Club et al. & WFLC (2014)

^{*} ALL DOCUMENTS ARE AVAILABLE TO THE BOARD AND THE PUBLIC FOR REVIEW



TIMBER NOTICE OF SALE

SALE NAME: SINGLETARY AGREEMENT NO: 30-089642

AUCTION: May 24, 2017 starting at 10:00 a.m., COUNTY: Snohomish

Northwest Region Office, Sedro Woolley, WA

SALE LOCATION: Sale located approximately 5 miles northeast of Gold Bar, WA.

PRODUCTS SOLD

AND SALE AREA: All timber (including trees marked with red paint) bounded by white timber sale

boundary tags and property lines, except cedar salvage (cedar snags, preexisting dead and down cedar trees and cedar logs), trees marked with blue paint on the bole and root collar, and forest products tagged out by yellow leave tree area tags in Units #1 and #3.

All timber bounded by white timber sale boundary tags, except cedar salvage (cedar snags, preexisting dead and down cedar trees and cedar logs), trees marked with blue paint on the bole and root collar, and forest products tagged out by yellow leave tree area tags in Unit #2.

All timber bounded by orange right of way tags MY-04 Road, except that title to the timber within the right of way tags is not conveyed to the Purchaser unless the road segment is actually constructed.

The above described products on part(s) of Sections 3, 4 and 10 all in Township 27 North, Range 9 East, Sections 33 and 34 all in Township 28 North, Range 9 East, W.M., containing 166 acres, more or less.

CERTIFICATION: This sale is certified under the Sustainable Forestry Initiative® program Standard (cert

no: BV-SFIS-US09000572)

ESTIMATED SALE VOLUMES AND QUALITY:

	Avg Ring	Total Total	MBF by Grade								
Species	DBH Count	MBF \$/MBF	1P	2P	3P SM	1S	2S	3S	4S	UT	
Douglas fir	20 9	4,087 \$166.50			18 1,144		1,709	983	204	29	
Maple	18	691 \$20.00				22	241	231	108	89	
Red cedar	13	315 \$648.00						182	133		
Hemlock	12	272 \$20.00					69	115	62	26	
Red alder	16	177 \$219.00					41	58	75	3	
Cottonwood	25	169 \$20.00	59			40	57			13	
Sale Total		5,711									

MINIMUM BID: \$166.5/MBF (est. value \$956,000.00) BID METHOD: Sealed Bids

PERFORMANCE

SECURITY: \$100,000.00 SALE TYPE: MBF Scale

EXPIRATION DATE: September 30, 2020 **ALLOCATION:** Export Restricted

BIDDABLE SPECIES: Douglas fir

BID DEPOSIT: \$95,600.00 or Bid Bond. Said deposit shall constitute an opening bid at the appraised

price.

Page 1 of 3 5/3/2017



TIMBER NOTICE OF SALE

HARVEST METHOD: Cable; cable or shovel on sustained slopes 35% or less. Falling and Yarding will not be permitted from November 1 to March 31 unless authorized in writing by the Contract Administrator (THIS PERTAINS TO GROUND-BASED EQUIPMENT ONLY) to reduce soil damage and erosion.

ROADS:

78.82 stations of required construction. 33.80 stations of required reconstruction. 91.42 stations of optional construction. 91.42 stations of road to be abandoned if built. Work includes installation of a 78-foot span pre-constructed modular type painted steel bridge and pre-cast concrete footings, installation of a 50-foot span wood deck pre-constructed modular type painted steel bridge and pre-cast modular footings, installation of a 50-foot span pre-constructed modular type painted steel bridge and pre-cast concrete footings, installation of a 40-foot span gravel decked log stringer bridge, and installation of a 120" galvanized metal culvert.

Rock may be obtained from the following source(s) on State land at no charge to the Purchaser: MY-0402 Hard Rock Pit at station 9+50 of the MY-04 Road. MY-16 Hard Rock Pit at Station 80+40 of the MY-ML Road. MY-2101 Hard Rock Pit at station 1+56 of the MY-21 Road.

Development of new and existing rock sources will involve clearing, stripping, drilling, shooting, and processing rock to generate riprap, shot rock, and 3-inch-minus ballast.

An estimated total quantity of rock needed for this proposal: 2,675 cubic yards of riprap, 1,300 cubic yards of shot rock and 19,150 cubic yards of ballast rock.

In addition, acquisition of 90 cubic yards of 1 ½-inch-minus crushed surfacing rock from a commercial source.

Additional restrictions apply, see Remarks section below.

Road construction, road reconstruction, road abandonment, and the hauling of rock will not be permitted from November 1 to March 31 unless authorized in writing by the Contract Administrator to reduce soil damage and siltation. The hauling of forest products will not be permitted from November 1 to March 31 unless authorized in writing by the Contract Administrator to reduce soil damage and siltation.

ACREAGE DETERMINATION

CRUISE METHOD:

Acres determined by GPS traverse. 193.7 acres gross. 4.3 acres deducted for green tree retention clumps and 2.3 acres deducted for existing roads. 187.0 acres net; which is further reduced to 166.2 acres net due to removal of a portion of the proposal for potential reconveyance to the County. Cruise was revised with new acreages for Unit #1, Unit #2 and the reconveyance of RW in Unit #1. Cruised using variable plot method. Expansion factor used is 40.00 and 54.45. Sighting height is 4.5 feet. A total of 120 plots were taken.

Shapefiles of units are available upon request.

FEES: \$101,370.25 is due on day of sale. \$9.00 per MBF is due upon removal. These are in

addition to the bid price.

SPECIAL REMARKS: 1. Trees marked with 2 red paint bands and a yellow "T" represent the last take tree

along property line boundaries.

Page 2 of 3 5/3/2017



TIMBER NOTICE OF SALE

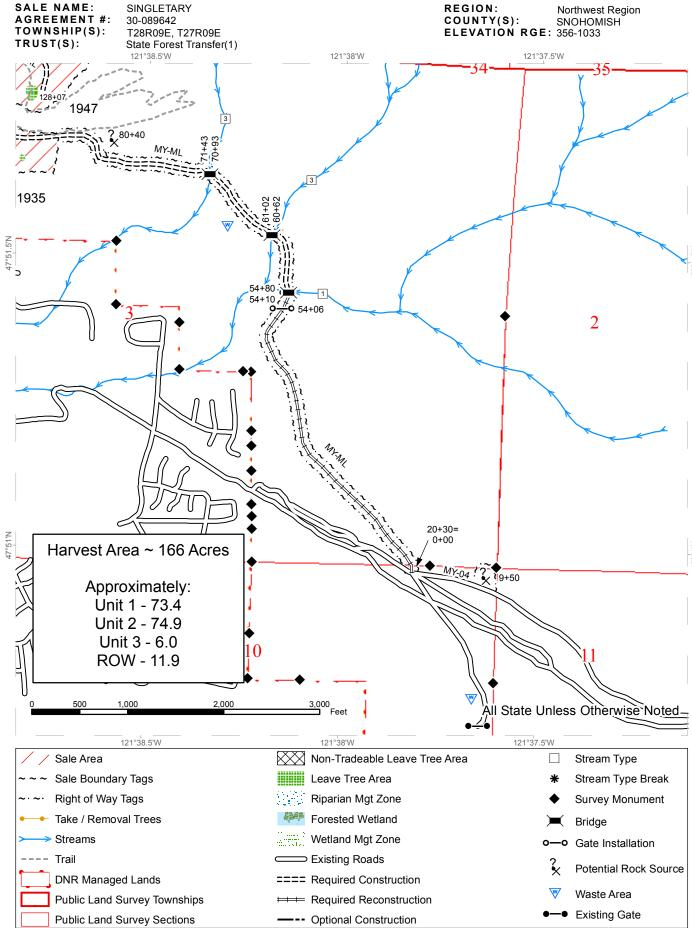
- 2. Construction and abandonment of the MY-21 (station 23+63 to 34+82) and the MY-2106 (station 0+00 to 4+73) shall not be permitted from October 15 to June 15 to protect WMZ function.
- 3. Structure installation (any in-stream work) on the MY-ML Road (stations 54+10 to 54+88, 61+85 to 62+35, 72+16 to 72+66, and 97+60) shall not be permitted from September 30 to July 15
- 4. HQ DF noted within the sale area. See cruise for further details (approximately 515 mbf of the above listed DF 2S is deemed high quality by the Department).

Page 3 of 3 5/3/2017

Prepared By: jmoo490 04/04/2017

Ν

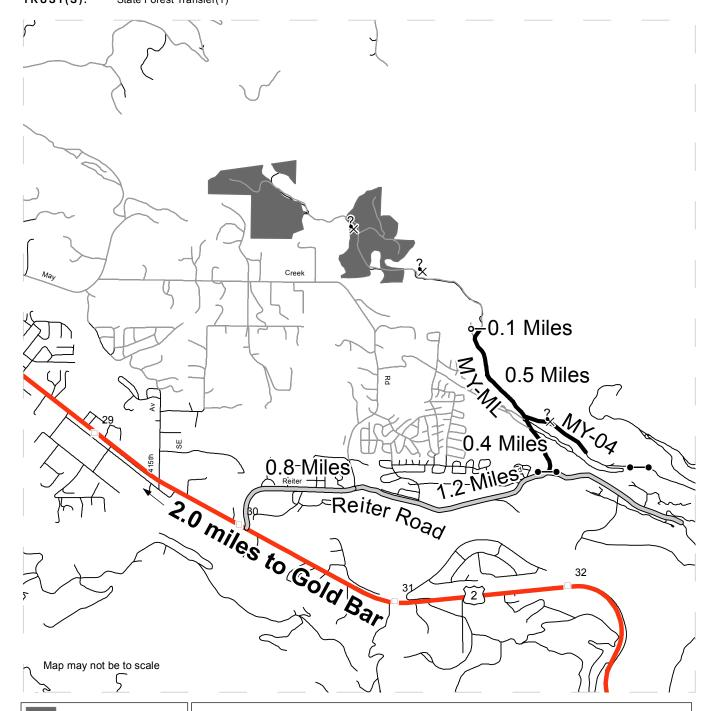
Prepared By: jmoo490 04/04/2017



Ν

SALE NAME: SINGLETARY
AGREEMENT#: 30-089642
TOWNSHIP(S): T28R09E, T27R09E
TRUST(S): State Forest Transfer(1)

REGION: Northwest Region
COUNTY(S): SNOHOMISH
ELEVATION RGE: 356-1033



Timber Sale Unit Haul Route Other Road Milepost Markers Gate Highway Gate Installation Potential Rock Source

DRIVING DIRECTIONS:

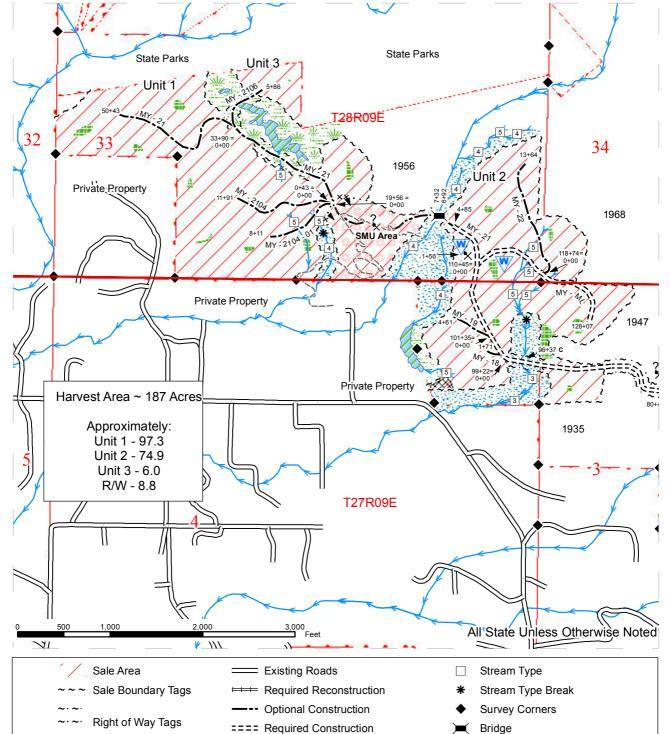
Travel 2.0 miles east on U.S. Highway 2 from Gold Bar. Turn left onto Reiter Road. Follow Reiter Road to where it intersects with May Creek Road at 0.8 miles. Bear right to continue on Reiter Road. Continue 1.2 miles on Reiter Road to reach the May Creek Mainline gate (MY-ML) on the left (north) of the road. A F-1 key is needed to access the MY-ML. Continue on the MY-ML for 0.4 of a mile and you will arrive at where road reconstruction will begin, shortly after passing the powerline clearing. At this intersection, turn left to continue driving on the MY-ML for another 0.5 miles. At the fork, veer right and continue 0.1 miles until the road ends at May Creek. From there, following the staked line for approximately 1.2 miles will lead you to Unit 2.

TRUST(S):

SINGLETARY SALE NAME: AGREEMENT#: 89642 TOWNSHIP(S): T28R09E, T27R09E

State Forest Transfer(1)

REGION: Northwest Region SNOHOMISH COUNTY(S): ELEVATION RGE: 356-1142



Prepared By: bbai490

SMU Tags

Streams

Wetlands

SMU Area

DNR Managed Lands

Creation Date: 1/3/2014

Leave Tree Area

Non-Tradable Leave Tree Area

Wetland Mgt Zone

Riparian Mgt Zone

-- Trails

Proposed Rock Source

Waste Area

Existing Rock Pit

忽

Gate

Reconveyance Snohomish County Proposal

- Reconvey 25 acres for a county park
- Includes a
 portion of Unit 1
 of the Singletary
 timber sale
- Requires survey to establish the actual parcel location and description

