State of Washington

Department of Natural Resources

Peter Goldmark, Commissioner of Public Lands

TO: Members of the Board of Natural Resources

FROM: Product Sales and Leasing Division

SUBJECT: Timber Sales Packet to be Presented at the

June 2014 Board Meeting

Attached is a Timber Sale Packet scheduled for auction the week of July 29 - 31, 2014. This packet will be presented to the Board of Natural Resources at the June 3, 2014 Board Meeting.

SUMMARY OF PROPOSED BOARD SALES

JULY 2014

| | | F | SC | | | Harvest | Volume | Value/ | Total | Total Minimum | |
|-------------|--------|---------|---------------|------------------|----------------------|---------|---|----------|-------|---------------|-----------|
| No. County | Region | Agree # | ∞ Trust | Sale Name | Species | Acres | Туре | MBF/Acre | MBF | MBF | Bid Value |
| 1 King | SPS | 89599 | 03-100% | BOOMER VRH & VDT | DF-92%, WW-8% | 79 | Variable Retention 91% Variable Density 9% | 22 | \$242 | 1,706 | \$412,000 |
| 2 Klickitat | SE | 90283 | 01-98%, 03-2% | SABRE RATTLE | DF-96%, WW-3%, PP-1% | 59 | Variable Retention 92% Variable Density 8% | 21 | \$274 | 1,238 | \$339,000 |
| Totals | | | | | | 138 | _ | 21 | \$255 | 2,944 | \$751,000 |

Trust Codes: Species Codes: 01 = State Forest Board Transfer 07 = Capitol Building 38 = Washington State University DF= Douglas-fir RA= Red alder 02 = State Forest Board Purchase 08 = Normal School 41 = University Repayment 03 = Common School & Indemnity 09 = Escheat 42 = Forest Board Repayment RC= Western red cedar WW= White Woods (hemlock and true firs) 04 = Agricultural School 10 = Scientific School 77 = Water Pollution Control

05 = University - Transferred11 = University - OriginalWL= Western larch06 = C.E.P. & R.I.12 = Community College Forest ReservePP= Ponderosa pineLP= Lodgepole pine

Note: Contract harvest sort sales above list the total minimum bid as delivered values, not stumpage. The net or stumpage value will be realized after the harvesting costs are paid out.

SEPA SUMMARY OF PROPOSED BOARD SALES

JULY 2014

FY15

| | | | | | Threshold Determination | | | SEPA Comments |
|----|-------------|-------------|------------------|-------|-------------------------|------|------|-------------------------|
| No | County | Agreement # | Sale Name | Acres | DNS | MDNS | ADDM | |
| | 1 King | 89599 | BOOMER VRH & VDT | 79 | | X | X | Snoqualmie Tribe & DAHP |
| | 2 Klickitat | 90283 | SABRE RATTLE | 59 | | X | | |
| | | | | | | | | |

^{*} ALL DOCUMENTS ARE AVAILABLE TO THE BOARD AND THE PUBLIC FOR REVIEW

 $[\]infty$ If marked, all or part of this sale is certified under Forest Stewardship Council Certificate No. BV-FM/COC-080501



SALE NAME: BOOMER VRH & VDT

AGREEMENT NO: 30-089599

AUCTION: July 29, 2014 starting at 10:00 a.m., COUNTY: King

South Puget Sound Region Office, Enumclaw, WA

SALE LOCATION: Sale located approximately 10 miles southwest of North Bend.

PRODUCTS SOLD

AND SALE AREA: All timber bounded by white timber sale boundary tags, blue special management area

tags, property line marked with pink flagging and the 35320 and 35340 Roads, except those trees marked with blue paint or bounded out by yellow leave tree area tags and down timber existing more than 5 years prior to the day of sale in Unit #1; all timber bounded by white timber sale boundary tags, except those trees marked with blue paint or bounded out by yellow leave tree area tags and down timber existing more than 5 years prior to the day of sale in Unit #2; all timber as described in Schedule A bounded by white timber sale boundary tags and blue special management area tags, except those trees marked with orange paint as described in Schedule B in Unit #3; all timber bounded by orange right of way tags on part(s) of Sections 25 and 36 all in Township 23 North,

Range 7 East, W.M., containing 79 acres, more or less.

CERTIFICATION: This sale is certified under the Sustainable Forestry Initiative® program Standard (cert

no: BV-SFIS-US09000572)

ESTIMATED SALE VOLUMES AND QUALITY:

| | Avg | Ring | Total | Total MBF by Grade | | | | | | | | | |
|-------------|-------|-------|-------|--------------------|----|----|----|----|------------|----|-------|-----|----|
| Species | DBH C | Count | MBF | | 1P | 2P | 3P | SM | 1 S | 2S | 3S | 4S | UT |
| Douglas fir | 14 | 4 | 1,562 | | | | | | | 64 | 1,029 | 426 | 43 |
| Hemlock | 11 | 4 | 144 | | | | | | | | 52 | 74 | 18 |
| Sale Total | | | 1,706 | | | | | | | | | | |

MINIMUM BID: \$412,000.00 BID METHOD: Sealed Bids

PERFORMANCE

SECURITY: \$100,000.00 SALE TYPE: Lump Sum

EXPIRATION DATE: October 31, 2016 **ALLOCATION:** Export Restricted

BID DEPOSIT: \$41,200.00 or Bid Bond. Said deposit shall constitute an opening bid at the appraised

price.

HARVEST METHOD: 100% shovel yarding due to high compaction potential. Yarding may be restricted during

wet weather if rutting becomes excessive, per clause H-017.

Falling, yarding and timber haul will not be permitted from November 1 to April 30, nor at all on weekends or state recognized holidays, unless authority to do so is granted, in writing, by the Contract Administrator. If permission is granted to operate from

November 1 to April 30, the Purchaser shall be required to provide a "Winter Operating Plan" to include further protection of water, soil, roads and other forest assets at the Purchaser's expense. The "Winter Operating Plan" must be approved in writing by the Contract Administrator and preventative measures put in place prior to commencing any

winter operations.



ROADS:

12.02 stations of optional construction. 10.05 stations of required abandonment. 449.80 stations of required pre-haul and post-haul maintenance. 4.83 stations of light decommissioning, if built. Purchaser maintenance on the Rattlesnake Mainline (35000 Road) from gate #835 to the Rattlesnake Rock Pit, the 35040, 35040B, 35310, 35320, 35325, 35325A and 35340 Roads, 75+50 Turnaround and Spur 1. Designated maintenance on all other roads used. Rock pit development of the Rattlesnake Pit and stockpile 1,500 cubic yards of 4" minus is required.

Road construction and rock haul will not be permitted from November 1 to April 30, nor on weekends or state recognized holidays, unless authority to do so is granted, in writing, by the Contract Administrator. If permission is granted to operate from November 1 to April 30, the Purchaser shall be required to provide a "Winter Operating Plan" to include further protection of water, soil, roads and other forest assets at the Purchaser's expense. The "Winter Operating Plan" must be approved in writing by the Contract Administrator and preventative measures put in place prior to commencing any winter operations.

ACREAGE DETERMINATION

CRUISE METHOD:

Unit acreage was determined by traversing boundaries by GPS. Right of way acreage was determined using field measurement. Traverse GPS data files and cruise maps are available upon request by emailing audrey.mainwaring@dnr.wa.gov or calling Audrey Mainwaring at (360) 802-7001. See cruise narrative for cruise method.

FEES:

\$30,282.00 is due on day of sale. \$9.00 per MBF is due upon removal. These are in addition to the bid price.

SPECIAL REMARKS: Units #1 and #2 are a variable retention harvest (VRH) and Unit #3 is a riparian management zone (RMZ) thinning retaining a basal area of approximately 150 square feet per acre.

> Extensive dozer/excavator work will be required to create a new bench at the top of Rattlesnake Pit as part of rock pit development. See the road plan for additional details.

Purchaser shall cut all vine maple and sever from the stump in the harvest area leaving a stump not to exceed 12 inches in height within Units #1 and #2.

See Forest Practices Notice of Decision for conditions pertaining to RR grade abandonment.

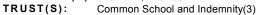
See map for gate locations. Gate keys may be obtained by contacting Tyler Traweek at (253) 350-4452 or by contacting the South Puget Sound Region office at (360) 825-1631.

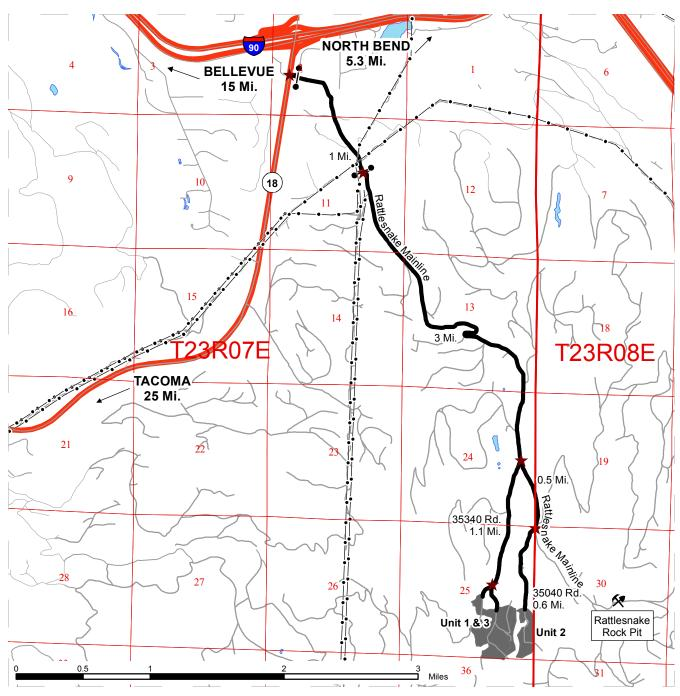
BOOMER VRH & VDT SALE NAME: **REGION:** South Puget Sound Region **AGREEMENT#**: 30-089599 COUNTY(S): **KING ELEVATION RGE: 1292-1767 ft.** TOWNSHIP(S): T23R07E TRUST(S): Common School and Indemnity(3) 23R07E T23R08E STATE Unit 3 Unit 1 STATE Unit 2 Right of STATE 75+50 23+35 26+80 4 STATE 36 PRIVATE STATE **Approximate Acres:** Raging River Unit 1: 52 Acres Unit 2: 20 Acres 23R08E Unit 3: 7 Acres (RMZ Thinning) Right of Way: 0.1 Acres 1,000 2,000 500 Streams Harvest Area ×× Blue Special Mgt Area Tags Property Line - marked with Stream Type RMZ Thinning Area pink flagging Stream Type Break RMZ/WMZ Area ~·~·~ Orange "Right of Way" tags Monumented Corners :: Sales, Wetland **Existing Roads** Leave Tree Area - marked with **DNR Managed Lands** yellow "Leave Tree Area" tags --- Optional Construction **Public Land Survey Sections** or blue paint Required Abandonment White Timber Sale Boundary Tags Required Pre-Haul Maintenance Prepared By: cdun490 Creation Date: 12/19/2013 Modification Date: 5/5/2014

Ν

SALE NAME: BOOMER VRH & VDT REGION: South Puget Sound Region

AGREEMENT#: 30-089599 COUNTY(S): KING
TOWNSHIP(S): T23R07E, T23R08E ELEVATION RGE: 1292-1767 ft.







•**−**• Gate: Master 786

★ Distance Indicator

Rock Pit

DRIVING DIRECTIONS:

From Highway 18, 0.25 miles south of Interstate 90, turn onto SE 104th Street and travel approximately 300 feet to gate 832. Take Rattlesnake mainline approximately 1 mile to gate 835. Continue on Rattlesnake mainline for approximately 3 miles. Turn right at fork onto the 35340 road. Continue for 1.1 mile to Unit 1 and 3.

Unit 2:

Continue on the Rattlesnake mainline at the 35340 junction for 0.5 miles and take a right onto the 35040 road to Unit 2.

Prepared By: cdun490 Creation Date: 12/19/2013 Modification Date: 3/13/2014

SALE NAME: SABRE RATTLE

AGREEMENT NO: 30-090283

AUCTION: July 31, 2014 starting at 10:00 a.m., COUNTY: Klickitat

Pacific Cascade Region Office, Castle Rock, WA

SALE LOCATION: Sale located approximately 9 miles northeast of Husum, Washington

PRODUCTS SOLD

AND SALE AREA: All timber not marked with blue leave tree paint in Unit 1 & Unit 3, bounded by timber

sale boundary tags and pink flagging; and all timber marked with orange take tree paint in Unit 2, bounded by timber sale boundary tags and pink flagging on part(s) of Sections 35 and 36 all in Township 5 North, Range 11 East, W.M., containing 59 acres, more or

less.

CERTIFICATION: This sale is certified under the Sustainable Forestry Initiative® program Standard (cert

no: BV-SFIS-US09000572)

ESTIMATED SALE VOLUMES AND QUALITY:

| | Avg Ring | Total Total | MBF by Grade | | | | | | | | | |
|------------------------------|-----------|----------------------|--------------|----|----|----|--------|-------|-----|-----|----|----|
| Species | DBH Count | MBF \$/MBF | | 1P | 2P | 3P | SM | 1S | 2S | 3S | 4S | UT |
| Douglas fir | 22 10 | 1,044 \$315.00 | | | | | 165 | | 661 | 166 | 34 | 18 |
| Grand fir | 14 | 36 \$200.00 | | | | | | | 22 | 9 | 2 | 3 |
| | Avg Ring | Total Total | | | | M | IBF by | Grade | | | | |
| Species | DBH Count | MBF \$/MBF | | P | SM | 1S | 2S | 3S | 4S | 5S | 6S | UT |
| Ponderosa pine Sale Total | 23 | 15 \$200.00 1.095 | | | | | | | 11 | 3 | | 1 |

MINIMUM BID: \$315/MBF (est. value \$339,000.00) BID METHOD: Sealed Bids

PERFORMANCE

SECURITY: \$67,800.00 SALE TYPE: MBF Scale

EXPIRATION DATE: December 30, 2015 **ALLOCATION:** Export Restricted

BIDDABLE SPECIES: Douglas fir

BID DEPOSIT: \$33,900.00 or Bid Bond. Said deposit shall constitute an opening bid at the appraised

price.

HARVEST METHOD: No timber harvest or road construction will be permitted within Unit 2 between March

1st and July 31st. Unit 1 may be harvested during this time period only if the road has been previously constructed. Falling and Yarding will not be permitted from November

1 to April 30 unless authorized in writing by the Contract Administrator.

ROADS: 9.81 stations of required construction. 10.83 stations of required reconstruction. 30.90

stations of prehaul maintenance on the R1000 road. 19.76 stations of road

abandonement. Road construction will not be permitted from November 1 to April 30 unless authorized in writing by the Contract Administrator. Unit 2 has an additional timing restriction of March 1st to July 31st. The hauling of forest products will not be permitted from November 1 to April 30 unless authorized in writing by the Contract

Administrator.



ACREAGE DETERMINATION

CRUISE METHOD: Units traversed with a Trimble gps unit. Unit 1 & 3 variable plot cruised. Unit 2 20%

strip cruise.

FEES: \$19,436.25 is due on day of sale. \$9.00 per MBF is due upon removal. These are in

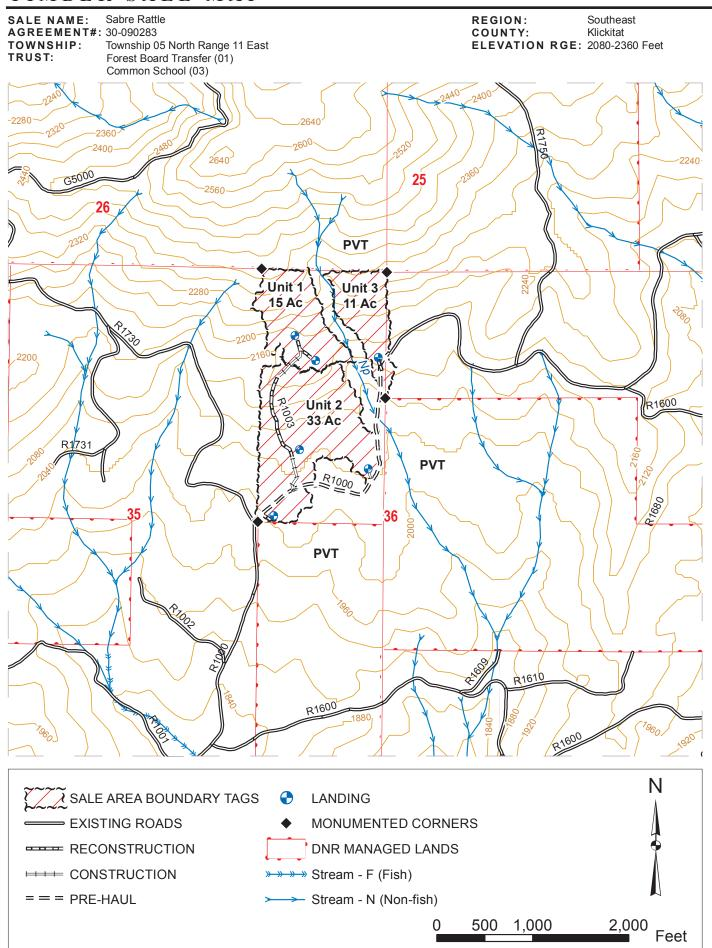
addition to the bid price.

SPECIAL REMARKS: There are 10 identified western grey squirrel nests within Unit 2 that are bounded out of

the sale area with Leave Tree Area yellow tags. There are no marked trees for removal

within these buffer areas.

TIMBER SALE MAP



Prepared By: JRA Creation Date: 11-20-2013 Modification Date: 11-25-2013

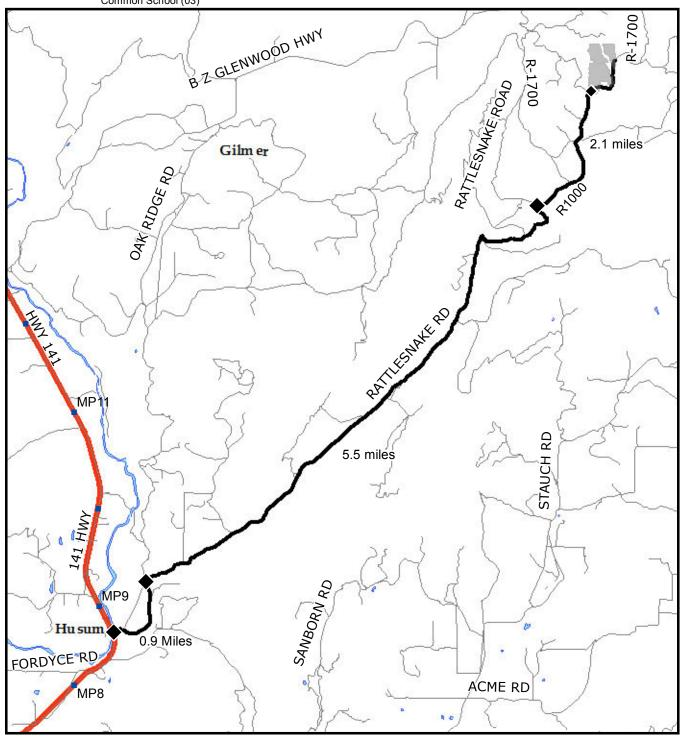
DRIVING MAP

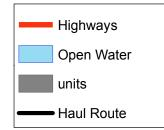
SALE NAME: Sabre Rattle AGREEMENT#: 30-90283

TOWNSHIP: Township 05 North Range 11 East TRUST: Forest Board Transfer (01)

Common School (03)


REGION: Southeast
COUNTY: Klickitat
ELEVATION RGE: 2080-2360 Feet





DRIVING DIRECTIONS:

Turn right onto the Oak Ridge Road from the Oak Ridge/Highway 141 junction. Continue on the Oak Ridge road for 0.9 miles and turn right onto the Rattlesnake Road. Continue on the Rattlesnake Road for 5.5 miles. Stay on the rocked mainline, R1000, going northeast for approximately 2.1 miles. The Sable Rattle Timber Sale is located on both sides of the R1000.



N

Prepared By: TD Baker Creation Date: 10-28-2013 Modification Date: Not defined.