

State of Washington

Department of Natural Resources

Peter Goldmark, Commissioner of Public Lands

TO: Members of the Board of Natural Resources

FROM: Product Sales and Leasing Division

SUBJECT: Timber Sales Packet to be Presented at the

June 2016 Board Meeting

Attached is a package of timber sales proposed for auction the week of July 26 - 28, 2016. This packet will be presented to the Board of Natural Resources at the June 7, 2016 Board Meeting.

SUMMARY OF PROPOSED BOARD SALES

JULY 2016

FY17

			FSC®				Harvest	Volume	Value/	Total	Total Minimum
No. County	Region	Agree #	∞ Trust	Sale Name	Species	Acres	Type	MBF/Acre	MBF	MBF	Bid Value
1 Grays Harbor	OLY	93144	03-100%	STEARNSVILLE	DF-57%,WW-39%,RC-4%	159 V	ariable Retention	23	\$116	3,718	\$432,000
2 Grays Harbor	OLY	93499	03-100%	GREENWOOD FINAL	DF-98%,WW-2%	28 V	ariable Retention	27	\$288	760	\$219,000
3 Lewis	SPS	91808	∞ 03-100%	BALER	DF-68%,WW-28%,RC-4%	94 V	ariable Retention	30	\$223	2,863	\$638,000
Totals						281		26	\$176	7,341	\$1,289,000

Trust Codes:			Species Codes:
01 = State Forest Board Transfer	07 = Capitol Building	38 = Washington State University	DF= Douglas-fir
02 = State Forest Board Purchase	08 = Normal School	41 = University Repayment	RA= Red alder
03 = Common School & Indemnity	09 = Escheat	42 = Forest Board Repayment	RC= Western red cedar
04 = Agricultural School	10 = Scientific School	77 = Water Pollution Control	WW= White Woods (hemlock and true firs)
05 = University - Transferred	11 = University - Original		WL= Western larch
06 = C.E.P. & R.I.	12 = Community College Forest Reserve		PP= Ponderosa pine
			LP= Lodgepole pine

[∞] If marked, all or part of this sale Forest Stewardship Council® (FSC)-certified (certificate No. BV-FM/COC-080501)

Note: Contract harvest sort sales above list the total minimum bid as delivered values, not stumpage. The net or stumpage value will be realized after the harvesting costs are paid out.

SEPA SUMMARY OF PROPOSED BOARD SALES

JULY 2016

FY17

					Threshold Determination			SEPA Comments
No.	County	Agreement #	Sale Name	Acres	DNS	MDNS	ADDM	
1	Grays Harbor	93144	STEARNSVILLE	159		X		DOE
2	Grays Harbor	93499	GREENWOOD FINAL	28		X		Neighbor Concerns
3	Lewis	91808	BALER	94		X		

^{*} ALL DOCUMENTS ARE AVAILABLE TO THE BOARD AND THE PUBLIC FOR REVIEW

SALE NAME: STEARNSVILLE

AGREEMENT NO: 30-093144

COUNTY: Grays Harbor

AUCTION: July 27, 2016 starting at 10:00 a.m.,

Olympic Region Office, Forks, WA

SALE LOCATION: Sale located approximately 3 miles east of Pacific Beach, WA

PRODUCTS SOLD

AND SALE AREA: All timber, except leave trees marked with blue paint or bounded out by leave tree area

tags, bounded by the following; timber sale boundary tags, leave tree area tags, and the Ocean Beach Road in Unit 1; timber sale boundary tags in Unit 2; timber sale boundary tags and leave tree area tags in Unit 3; all timber bounded by right of way boundary tags, except that title to the timber within the right of way boundary tags is not conveyed to the Purchaser unless the road segment is actually constructed. In no instance shall downed red cedar be removed. All timber that has been on the ground for five years or more shall be left undisturbed and not yarded (five years is defined by more than 1.5 inches of sap rot); located on part(s) of Sections 26 and 27 all in Township 20 North, Range 12 West,

W.M., containing 159 acres, more or less.

CERTIFICATION: This sale is certified under the Sustainable Forestry Initiative® program Standard (cert

no: BV-SFIS-US09000572)

ESTIMATED SALE VOLUMES AND QUALITY:

	Avg 1	Ring	Total MBF by Grade										
Species	DBH C	ount	MBF	1	l P	2P	3P	SM	1S	2S	3S	4S	UT
Douglas fir	12.6	5	2,138							114	1,220	688	115
Hemlock	15.4	6	1,294							501	523	240	30
Spruce	13.9		135							38	61	36	
Red cedar	18.4		107								83	23	
Red alder	10.3		35								9	10	16
Lodgepole	13.3		9								9	2	1
Sale Total			3,718										

MINIMUM BID: \$432,000.00 BID METHOD: Sealed Bids

PERFORMANCE

SECURITY: \$86,400.00 SALE TYPE: Lump Sum

EXPIRATION DATE: October 31, 2017 **ALLOCATION:** Export Restricted

BID DEPOSIT: \$43,200.00 or Bid Bond. Said deposit shall constitute an opening bid at the appraised

price.

HARVEST METHOD: 100% - Ground. Rubber tire skidders may be allowed when conditions of clauses H-016,

H-017 and H-040 can be met. 30' Equipment Limitation Zones on all typed water.

Falling and Yarding will not be permitted from October 15 to April 15 unless authorized

in writing by the Contract Administrator.

ROADS: 21.00 stations of optional construction. 115.85 stations of required pre-haul maintenance.

49.75 stations of optional pre-haul maintenance. 20.55 stations of required deactivation. Timber haul, rock haul, pre-haul maintenance, deactivation and road construction will not be permitted from October 15 to April 15 unless authorized in writing by the Contract

Administrator.

Page 1 of 2 5/3/2016



ACREAGE DETERMINATION

CRUISE METHOD: Sale area was 100% GPS'd. Sale units were cruised using a variable plot method.

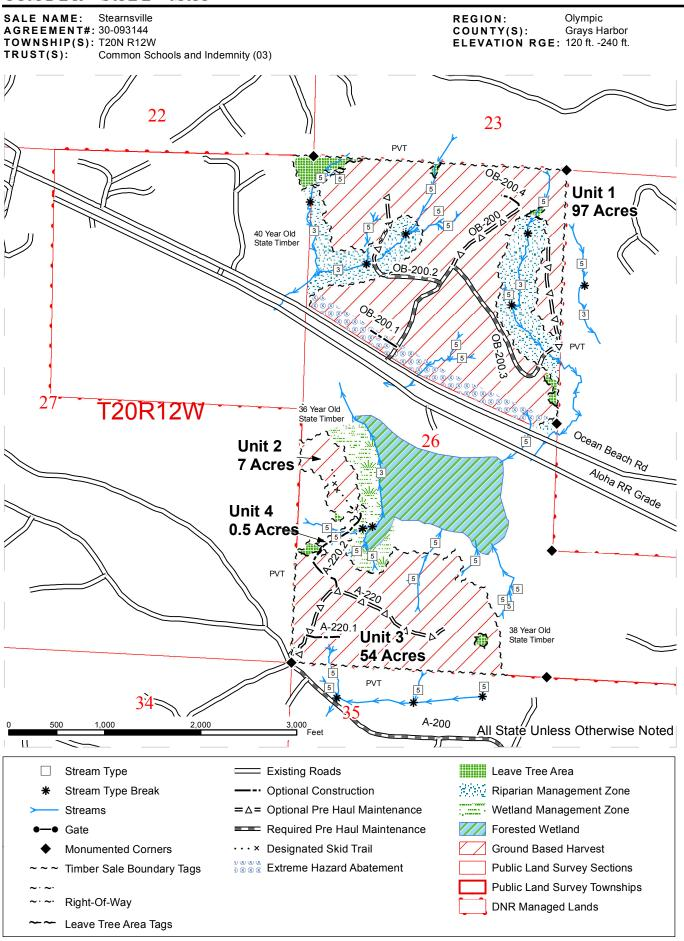
FEES: On day of sale, Purchaser must provide the DNR with a cashier's check in the amount of

\$3,750.00 made payable to West Asset Management, Inc - Money Purchase Pension Plan, for a road use permit. \$65,995.00 is due on day of sale. \$9.00 per MBF is due upon

removal. These are in addition to the bid price.

SPECIAL REMARKS: There is a locked gate on the A-Line Road - contact the Olympic Region Dispatch Center

at 360-374-2811 to obtain a AA-1 key.



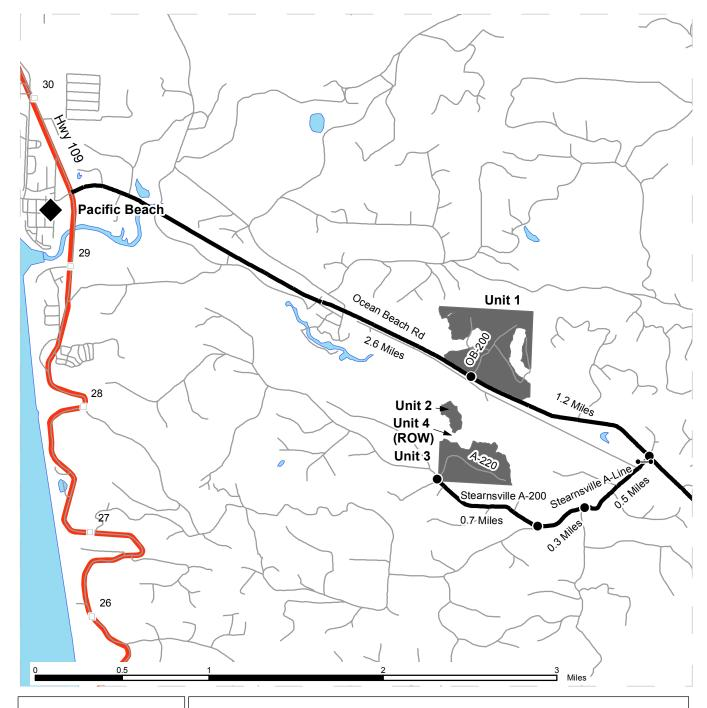
Prepared By: JSTZ490 Creation Date: 10/13/2015 Modification Date: 11/10/2015

Ν

SALE NAME: Stearnsville AGREEMENT#: 03-093144 TOWNSHIP(S): T20N R12W

TRUST(S): Common Schools and Indemnity (03)

REGION: Olympic
COUNTY(S): Grays Harbor
ELEVATION RGE: 120 ft. - 240 ft.



Highways
Haul Route
Other Route
Milepost Markers
Distance Indicator

•**-**• Gate

Timber Sale Unit

Unit 1: From Pacific Beach travel east 2.6 miles on Ocean Beach Road and turn left onto the OB-200.

Unit 3: From Ocean Beach Rd and OB-200 travel east 1.2 miles to the Stearnsville A-Line and turn right. Follow the Stearnsville A-Line for 0.8 miles. Turn right onto the Stearnsville A-200 and travel 0.7 miles to the A-220.

Unit 2 & 4: Access from the A-220 by walking north to the unit.



SALE NAME: GREENWOOD FINAL AGREEMENT NO: 30-093499

AUCTION: July 27, 2016 starting at 10:00 a.m., **COUNTY:** Grays Harbor

Olympic Region Office, Forks, WA

SALE LOCATION: Sale located approximately 12 miles southeast of Hoquiam, WA

PRODUCTS SOLD

AND SALE AREA: All timber, except leave trees marked with a band of blue paint or bounded out by leave

tree area tags, bounded by timber sale boundary tags, pink paint on the last cut tree along private property line, the RY-4221 Road, the Greenwood Road and timber type change located on part(s) of Sections 16 all in Township 19 North, Range 9 West, W.M.,

containing 28 acres, more or less.

CERTIFICATION: This sale is certified under the Sustainable Forestry Initiative® program Standard (cert

no: BV-SFIS-US09000572)

ESTIMATED SALE VOLUMES AND QUALITY:

	Avg l	Ring	Total	MBF by Grade									
Species	DBH C	ount	MBF	1F)	2P	3P	SM	1S	2S	3S	4S	UT
Douglas fir	17.8	5	744							315	338	90	2
Hemlock	19.5	5	11							8	2	1	
Red cedar	40		5							4	1		
Sale Total			760										

MINIMUM BID: \$219,000.00 BID METHOD: Sealed Bids

PERFORMANCE

SECURITY: \$43,800.00 SALE TYPE: Lump Sum

EXPIRATION DATE: October 31, 2018 **ALLOCATION:** Export Restricted

BID DEPOSIT: \$21,900.00 or Bid Bond. Said deposit shall constitute an opening bid at the appraised

price.

HARVEST METHOD: 100% Ground Based. Rubber tire skidders will not be allowed unless skid trail and

rutting requirements can be met and a harvest plan has been submitted and approved by the Contract Administrator. 30' Equipment Limitation Zones on all typed water. Falling and yarding will not be permitted on weekends or state recognized holidays and prior to

6:00am and after 8:00pm.

ROADS: 1.50 stations of optional construction. 17.16 stations of pre-haul maintenance. 1.5

stations of deactivation.

ACREAGE DETERMINATION

CRUISE METHOD: Sale area was 100% GPS'd. Sale unit was cruised with a variable plot sample.

FEES: \$13,490.00 is due on day of sale. \$9.00 per MBF is due upon removal. These are in

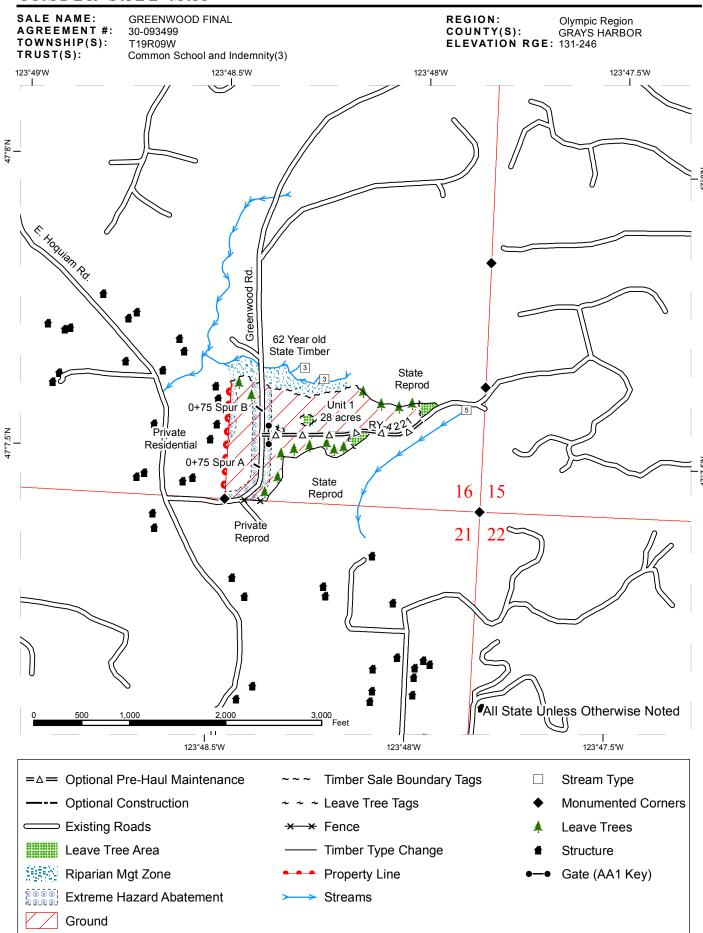
addition to the bid price.

SPECIAL REMARKS: There is a gate located on the RY-4221 Road - contact the Olympic Region Dispatch

Center at 360-374-2811 to obtain a AA-1 key. Purchaser must follow the terms and

conditions of the Grays Harbor County Road Approach Permit.

Page 1 of 1 5/3/2016



Ν

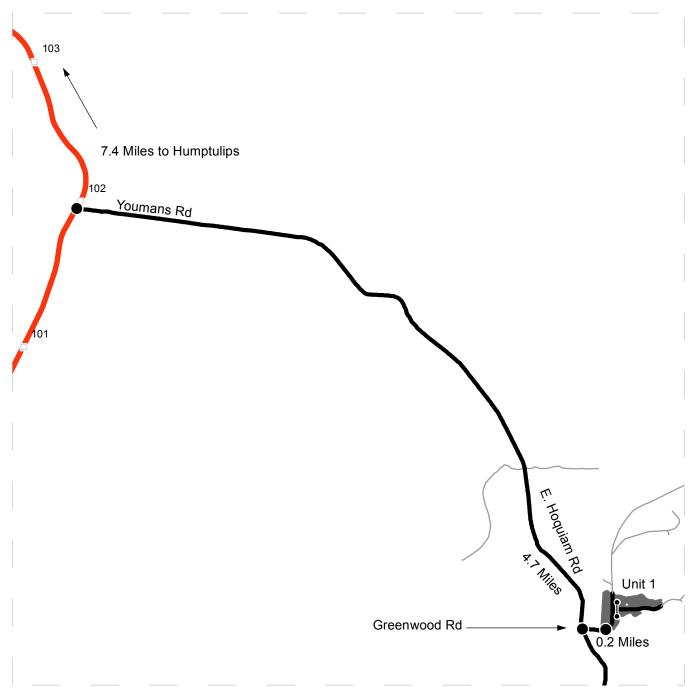
SALE NAME: GREENWOOD FINAL

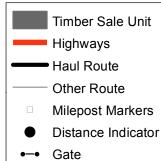
AGREEMENT#: 30-093499 TOWNSHIP(S): T19R09W

TRUST(S): Common School and Indemnity(3)

REGION: Olympic Region GRAYS HARBOR

ELEVATION RGE: 131-246





DRIVING DIRECTIONS:

From Humptulips WA, head south on Hwy 101 approximately 7.4 miles to Youmans Rd. Turn left on Youmans Rd. and continue on E. Hoquiam Rd. traveling approximately 4.7 miles to Greenwood Rd. Turn left on Greenwood Rd. and continue approximately 0.2 miles to reach the sale area.



SALE NAME: BALER AGREEMENT NO: 30-091808

AUCTION: July 26, 2016 starting at 10:00 a.m., COUNTY: Lewis

South Puget Sound Region Office, Enumclaw, WA

SALE LOCATION: Sale located approximately 9 miles south of Ashford.

PRODUCTS SOLD

AND SALE AREA: All timber, except leave trees marked with blue paint or bounded out by yellow leave tree

area tags, snags, and downed timber existing more than 5 years from the day of sale; bounded by the following: white timber sale boundary tags with pink flashers and pink flagging and timber type change marked with pink flagging in Unit #1; all timber bounded by orange right of way tags, except five trees marked with "Do not remove" in red paint are to be cut and left on site on part(s) of Sections 22 and 27 all in Township 14

North, Range 6 East, W.M., containing 94 acres, more or less.

CERTIFICATION: This sale is certified under the Sustainable Forestry Initiative® program Standard (cert

no: BV-SFIS-US09000572) and FSC 100% raw materials under the Forest Stewardship

Council® Standard (cert no: BV-FM/COC-080501).

ESTIMATED SALE VOLUMES AND QUALITY:

	Avg	Ring	Total MBF by Grade									
Species	DBH C	Count	MBF	1P	2P	3P	SM	1S	2S	3S	4S	UT
Douglas fir	15.3	10	1,940)					747	837	343	13
Hemlock	10	12	748	1					66	321	317	44
Red cedar	13.9		125							81	44	
Silver fir	13.3		28						6	13	9	
Noble fir	21.8		14						11	3		
White pine	16		8	}						6	2	
Sale Total			2,863	1								

MINIMUM BID: \$638,000.00 BID METHOD: Sealed Bids

PERFORMANCE

SECURITY: \$127,000.00 SALE TYPE: Lump Sum

EXPIRATION DATE: October 31, 2018 **ALLOCATION:** Export Restricted

BID DEPOSIT: \$63,800.00 or Bid Bond. Said deposit shall constitute an opening bid at the appraised

price.

HARVEST METHOD: Harvesting activities are estimated to be 85% uphill cable, 10% downhill cable, and 5%

ground based harvest. Ground based equipment with self-leveling equipment limited to sustained slopes that are 65 percent and less and all other ground based equipment limited to sustained slopes of 45 percent or less. Yarding may be restricted during wet weather if

rutting becomes excessive, per clause H-017.

Falling, yarding and timber haul will not be permitted from November 1st to May 15th, nor at all on weekends or state recognized holidays, unless authority to do so is granted, in writing, by the Contract Administrator. If permission is granted to operate from November 1st to May 15th, the Purchaser shall comply with a Winter Operating Plan to include further protection of water, soil, roads and other forest assets at the Purchaser's

Page 1 of 2 5/5/2016



expense. Preventative measures must be in place prior to commencing any winter operations.

ROADS:

23.30 stations of required construction. 560.95 stations of required pre-haul maintenance. 47.97 stations of required post-haul maintenance. Purchaser maintenance on the 16, 16-1 and 16-1-2 roads. Designated maintenance on all other roads used. Rock for this proposal may be obtained from the state owned 1 Road Shale Rock Pit.

Operation of road construction equipment and rock haul will not be permitted from November 1st to May 15th, nor at all on weekends or state recognized holidays, unless authority to do so is granted, in writing, by the Contract Administrator. If permission is granted to operate from November 1st to May 15th, the Purchaser shall comply with a Winter Operating Plan to include further protection of water, soil, roads and other forest assets at the Purchaser's expense. Preventative measures must be in place prior to commencing any winter operations.

ACREAGE DETERMINATION

CRUISE METHOD: Acreage was determined by traversing boundaries by GPS. Traverse GPS data files are

available upon request by emailing rachel.mason@dnr.wa.gov. See cruise narrative for

cruise method.

FEES: \$50,818.00 is due on day of sale. \$9.00 per MBF is due upon removal. These are in

addition to the bid price.

SPECIAL REMARKS: In addition to the above restrictions, no activity will be permitted between December 1st and March 31st, unless approved in writing by the Contract Administrator. The closure is to protect heavily used winter recreation facilities managed by Mount Tahoma Trails Association (MTTA) that are located in the vicinity of the proposal, as well as the haul route, which is utilized for winter recreation. The only foreseeable exception to this closure would be an unseasonably low snow pack with frozen ground, or operations in a location that would not cause conflict with any MTTA recreation facilities.

> In addition to the above restrictions, wildlife timing restrictions will be in effect within a portion of the unit, as shown as the wildlife timing restriction area on the timber sale map. Falling, yarding, operation of heavy equipment and road construction activities within the restricted area will not be permitted from 1 hour before sunrise to 2 hours after sunrise and 1 hour before sunset to 1 hour after sunset from April 1 through August 31. This restriction does not apply to the hauling of timber, rock or equipment.

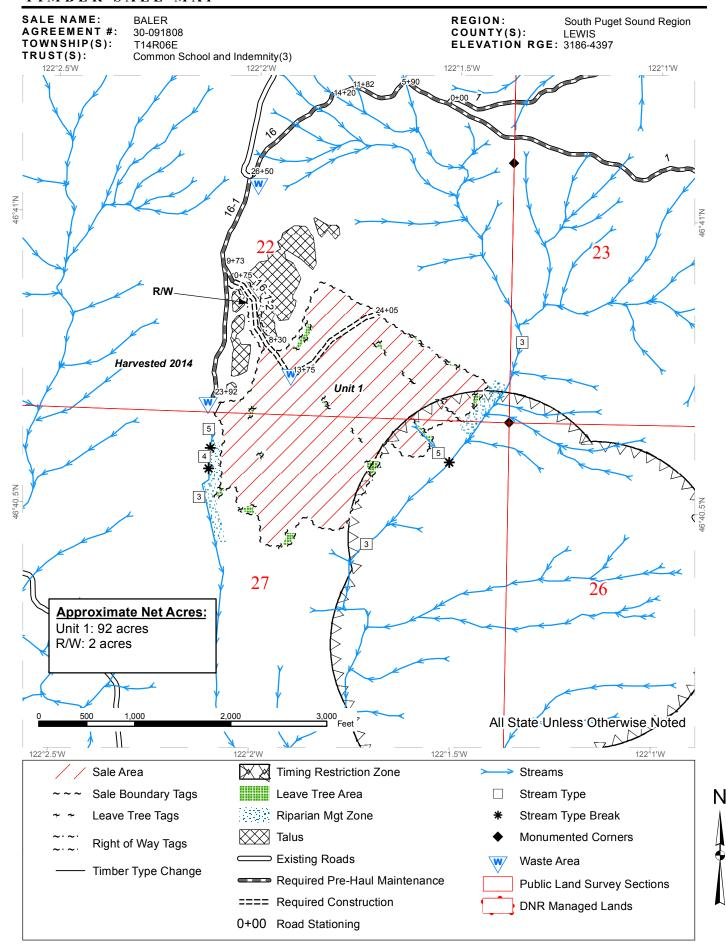
Purchaser shall cut vine maple and sever from the stump within the harvest area.

Tailhold locations outside the timber sale boundary are subject to restrictions. See H-141 for details.

Cable profiles extrapolated from LiDAR have been run on some possible cable corridors using a 100 foot tower as well as intermediate supports in the western portion of the harvest unit. The cable profile information is available upon request by contacting Rachel Mason at (360) 802-7010.

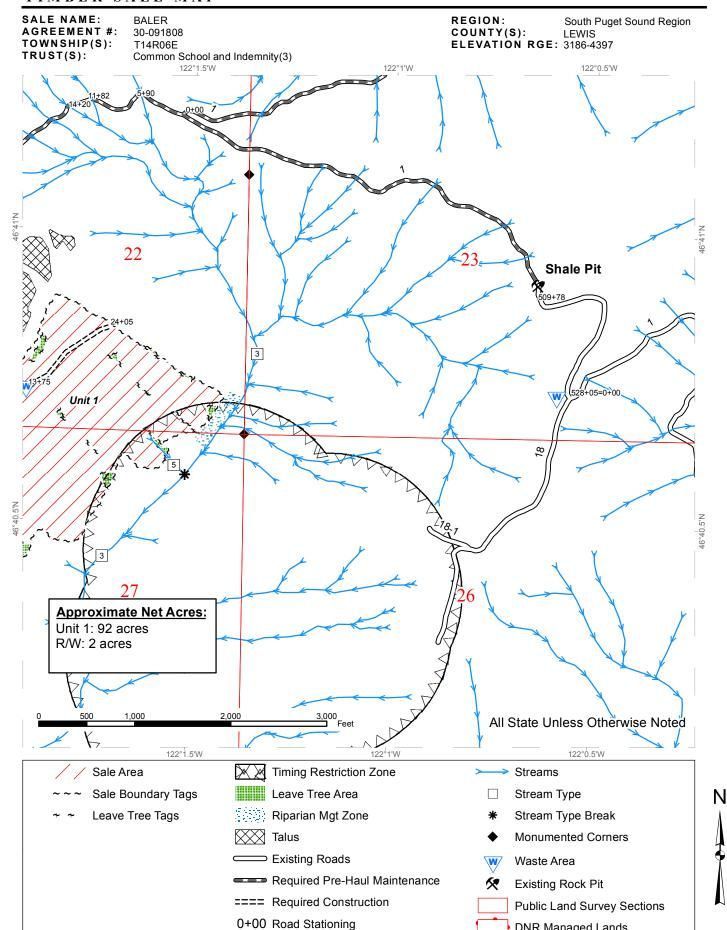
See map for gate locations. Gate keys may be obtained by contacting the South Puget Sound Region office at (360) 825-1631 or by contacting Mike Fowler at (360) 819-3406.

> Page 2 of 2 5/5/2016



Prepared By: kfry490 01/07/2016

Modification Date: 3/31/2016 - kfry490



Prepared By: kfry490 01/07/2016

Modification Date: 3/31/2016 - kfry490

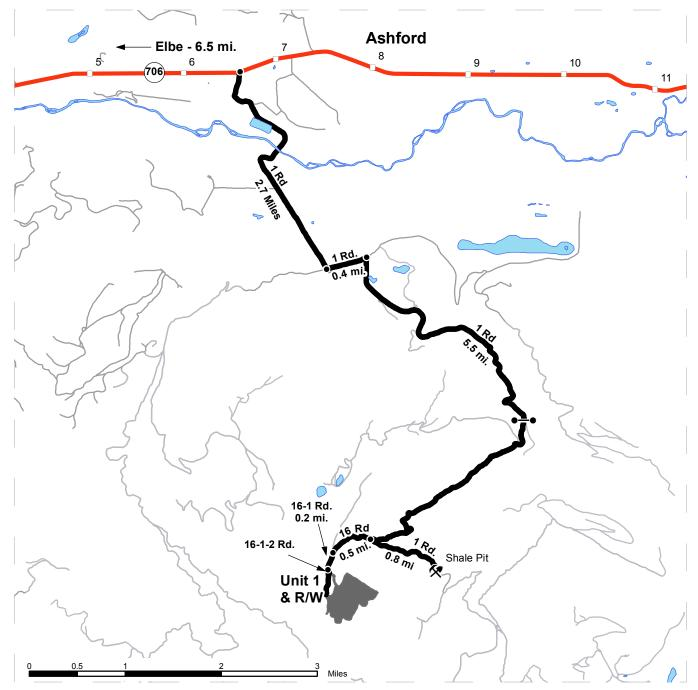
DNR Managed Lands


SALE NAME: Baler AGREEMENT#: 30-091808 TOWNSHIP(S): T14NR06E

TRUST(S): Common School (3)

REGION: South Puget Sound Region

COUNTY(S): Lewis ELEVATION RGE: 3180 - 4490 ft.





DRIVING DIRECTIONS:

From Elbe, drive east on SR-706 for approximately 6.5 miles. Turn right (south) on the 1 Rd. for 2.7 miles. Turn left (east) at the 1 Rd. and 2 Rd. junction to continue on the 1 Rd. for 0.4 miles. Turn right (south) to continue on the 1 Rd. for 5.5 miles. Turn right onto the 16 Rd. for 0.5 miles. Bear left onto the 16-1 Rd. for 0.2 miles. Bear left onto the 16-1-2 Rd. to reach the beginning of the Right of Way Unit.

Prepared By: Mike Fowler Creation Date: 10/07/2015 Modification Date: 1/11/2016

kfry490 - 04/15/2016

N