

2015-2017 TLT Project Status

For Board Consideration June 7, 2016 Preston Ridge

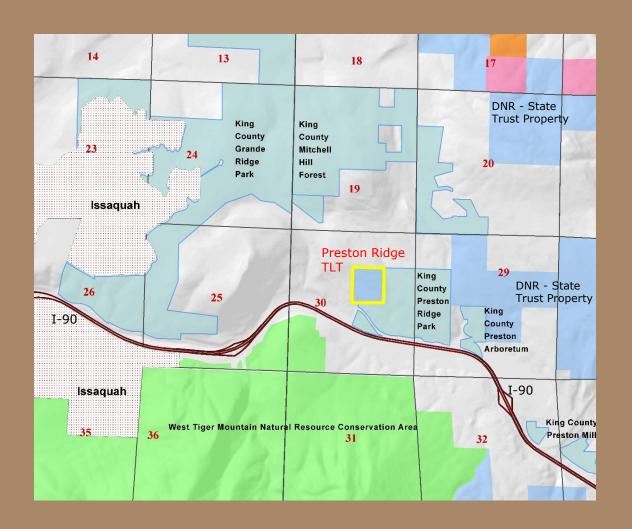
Remaining transfers for this biennium Morning Star Olympic View



Preston Ridge Trust Land Transfer 02-091709

Preston Ridge
Inter-Trust Exchange
86-093873





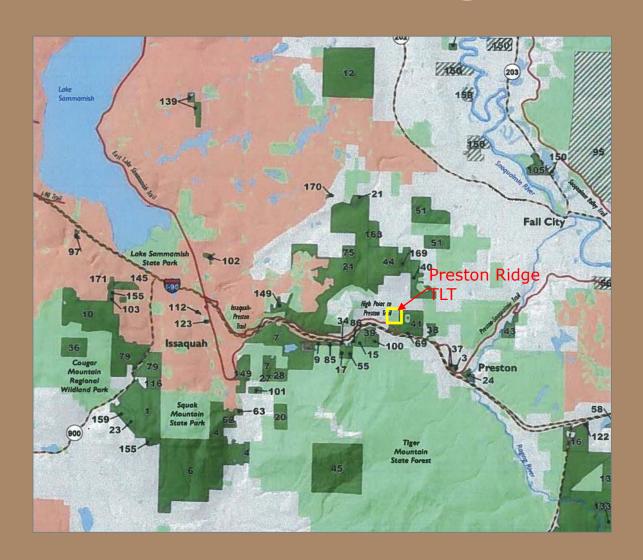
King County

35 acres

Addition to 190 acre county ownership

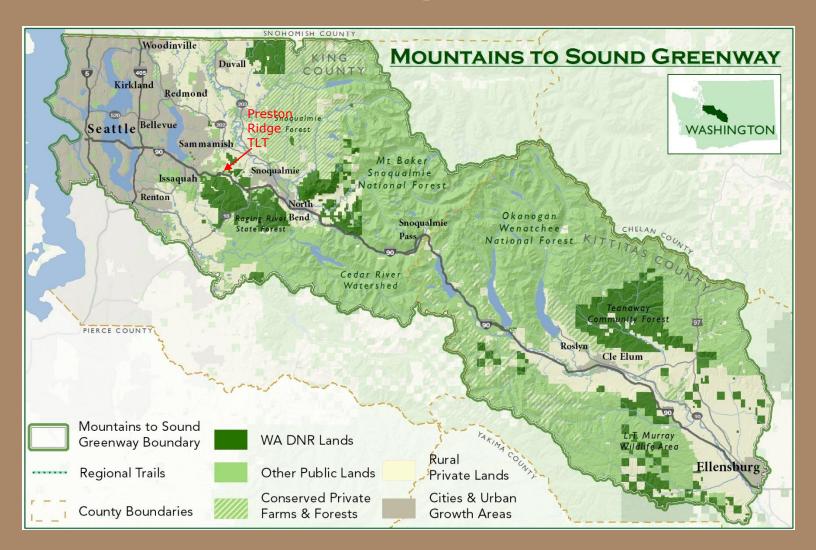
Recreation, Open
Space or Wildlife
Habitat





Builds on pastpublic investments

- DNR, King County,
State Parks







No legal access

Mature Trees

Rural residential area

Zoning 1 / 10 acres

35 acres; 3 homes



Rural Neighborhood - SE High Point Way

Trees on Site



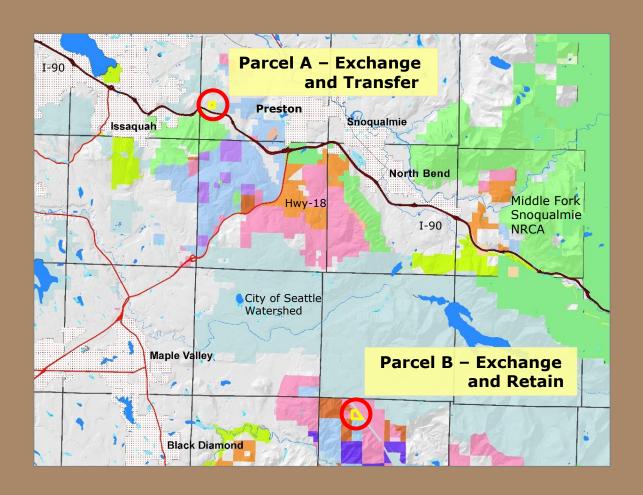




Allocated Value Preston Ridge TLT

	Total Value	Timber Value (Into CSCA)	Residual Land Value (Into RPRA)
Preston Ridge	\$826,000	\$ 566,000	\$260,000
35.03 acres			
1,066 MBF			
Total	\$826,000	\$ 566,000	\$260,000





Exchange between DNR managed Trusts

Parcel A –

Exchange and transfer

Parcel B –
Exchange and
Retain





Parcel A – Exchange and transfer

35.03 acres; 90+yr

Preston Area

SFL Trust to
Common School
Trust

S.30, T24N, R7E

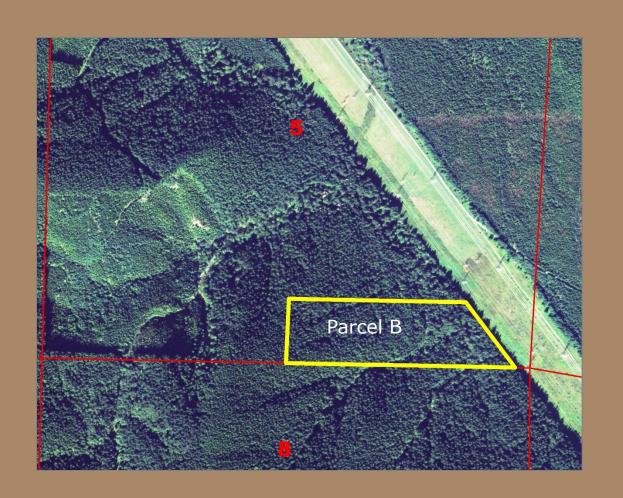


Parcel A - Interior

Parcel A - Interior







Parcel B – Exchange and retain

33 acres; 80-90 yr

Upper Green River

Common School
Trust to SFL Trust

S.5, T21N, R8E



Parcel B - Looking Westerly

Parcel B - Interior







Allocated Value Preston Ridge Inter-Trust

	Total Value	Timber Value	Residual Land Value
Parcel A 35.03 acres	\$826,000	\$ 566,000 1,066 MBF	\$260,000 \$7,422/acre
Parcel B 33.00 acres	\$827,000	\$ 801,000 2,022 MBF	\$ 26,000 \$ 800/acre



Public Hearing

- Hearing at Preston Community Center April 21
- One public attendee at hearing supports land exchange and recreation in the Preston area
- No other formal testimony







