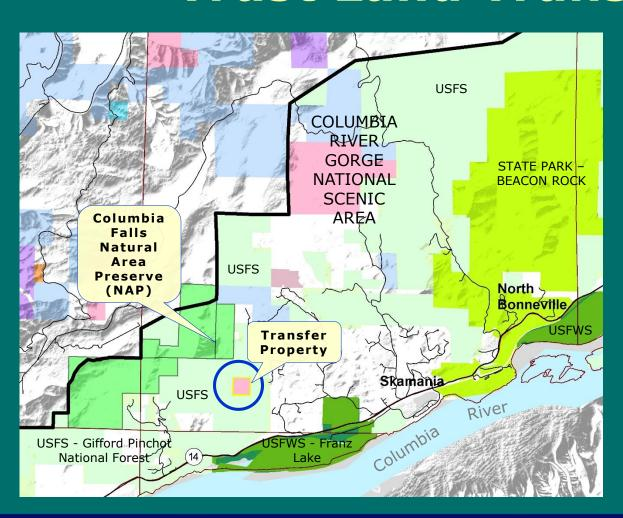


WASHINGTON STATE DEPARTMENT OF

Natural Resources

Peter Goldmark - Commissioner of Public Lands

Skamania County



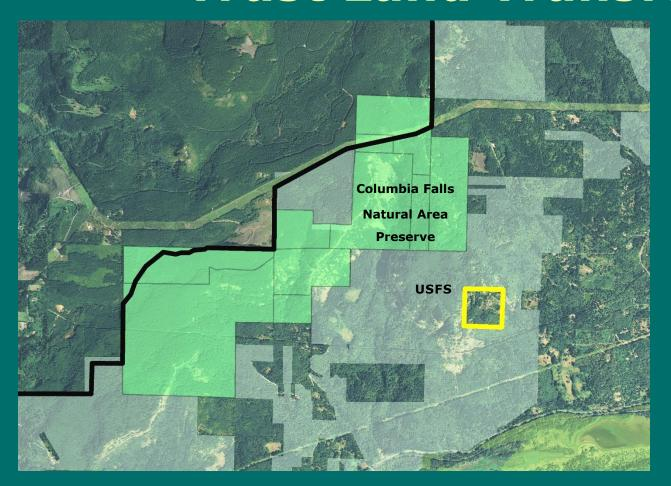
Near Skamania

Columbia River Gorge National Scenic Area

Transfer to Columbia Falls NAP

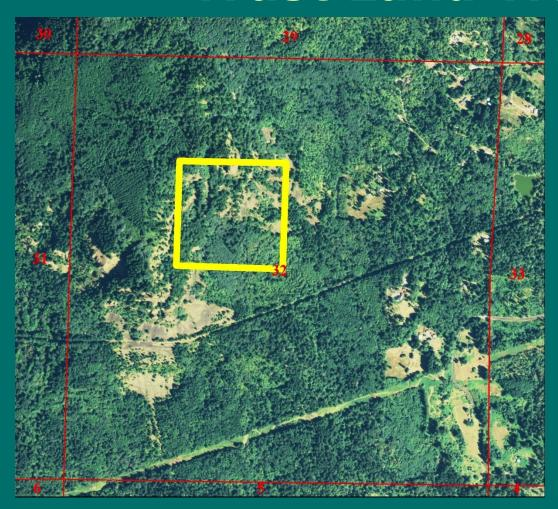
Other Conservation Lands in area





514-acre NAP boundary expanded

Located in Columbia River Gorge – Special Management Area





39.86 acres

Common School Trust

69% Open Space –
31% Forest –
Special Mgmt. Area



Steep with cliffs and talus slopes

No roads, no legal access

Trees not merchantable

Soils - Site Class 3 & non-commercial





State threatened plant –
Howell's Daisy
(Erigeron howellii)

Heritage Plant Community – DF / Vine maple

Cliffs and Talus Habitat



Columbia Falls TLT

Appraised Value of Transfer Property

Land	39.86 acres	\$ 68,000	\$ 1,706/acre
TOTAL		\$ 68,000	\$ 1,706 /acre

(No merchantable timber)

Distribution of Funds

Timber Value – Common School Construction Account

Land Value – Real Property Replacement Account









WASHINGTON STATE DEPARTMENT OF

Natural Resources

Peter Goldmark - Commissioner of Public Lands