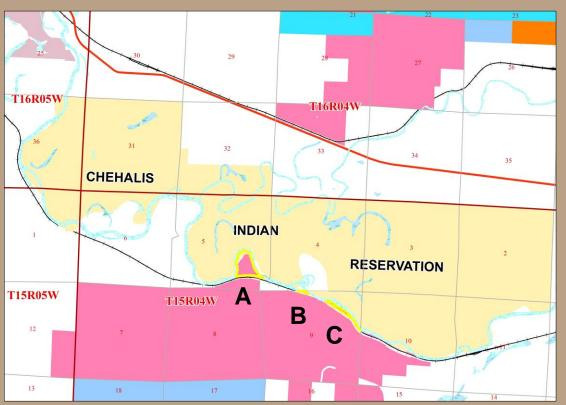




Grays Harbor County

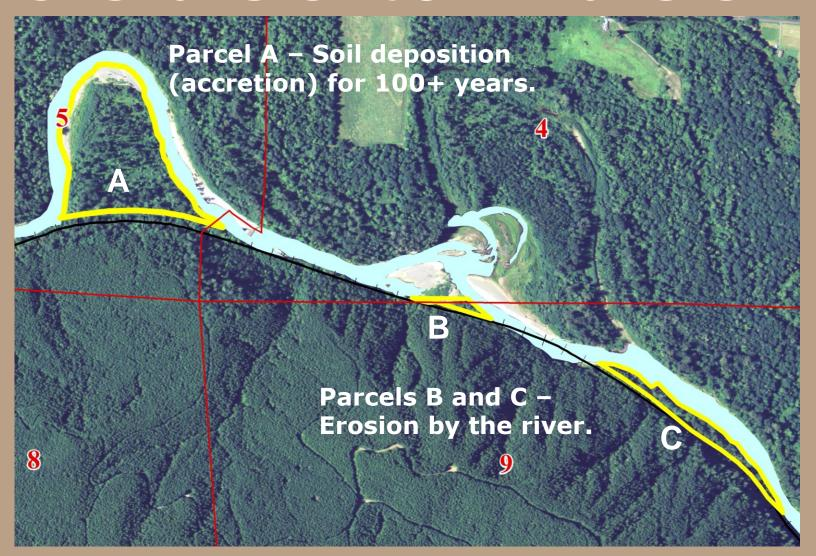




Property Overview

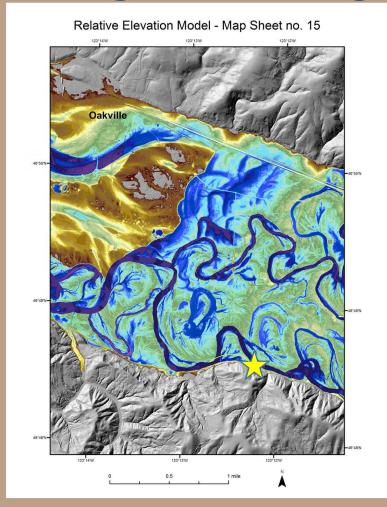
- Common School Trust
- Three parcels; 30 acres total
- Located in 100 year floodplain of Chehalis River
- North of abandoned railroad grade
 - Tribal interest

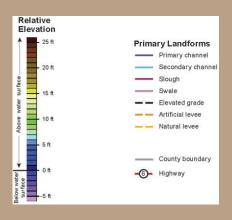






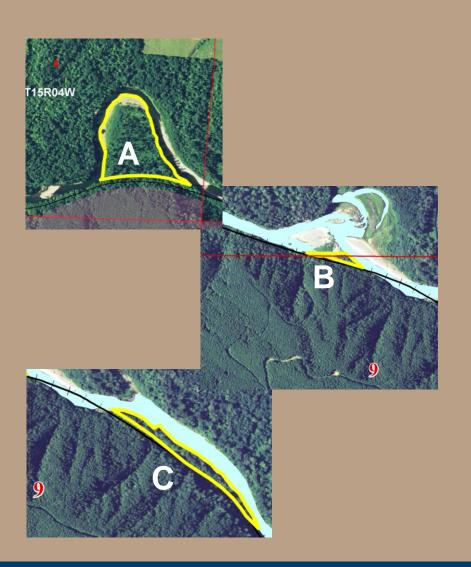
Channel Migration through Time





DGER – 2014 Circular #118 P.34






Property Features

- No roads
- Trees in riparian zonenot harvestable
- Access by boat or hiking
- HBU: Recreation, camping, habitat, open space





Chehalis Interest

- Reservation Boundary
 - Treaty 1854
- Own railroad grade acquiring lands north of railroad
- Fisheries and fish habitat

Appraisal

Appraisal	Acreage	Land Value	Total
Chehalis Oxbow	30 Acres	\$30,000	\$ 30,000 \$1,000/acre

Distribution of Funds

100% to Real Property Replacement Account







