Beausite Lake

Inter-Trust Exchange 86-090570

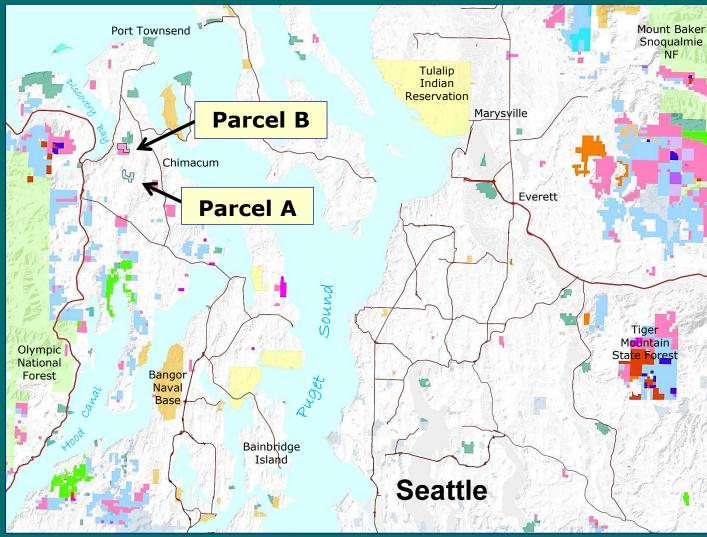
Trust Land Transfer 02-090358

Jefferson County





Exchange Vicinity Map



Parcel A – TLT Transfer Parcel State Forest Land (SFL) Trust

Parcel B – Common School (CS) Trust





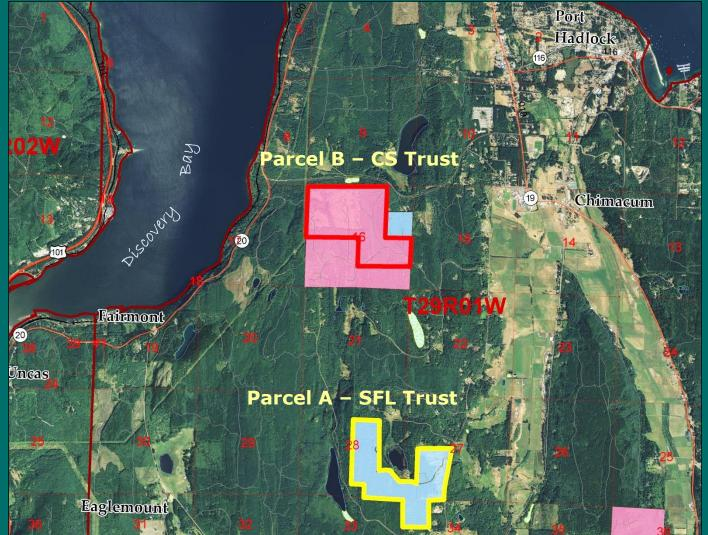
Exchange Parcels

Parcel A -Transfer Parcel

Not currently CS Trust

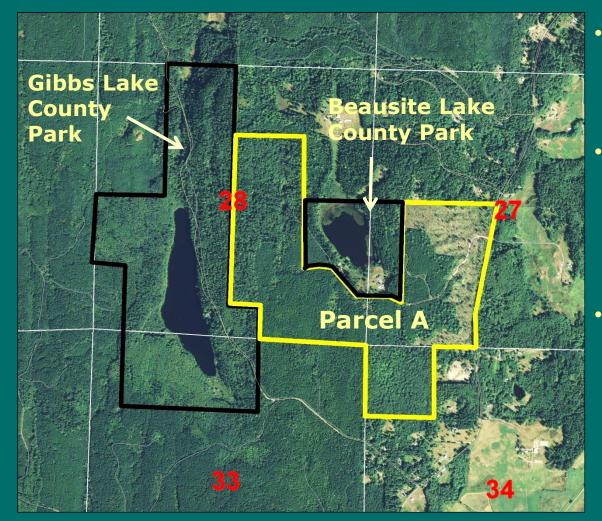
Parcel B – CS Trust

Exchange permits the TLT transfer of Parcel A





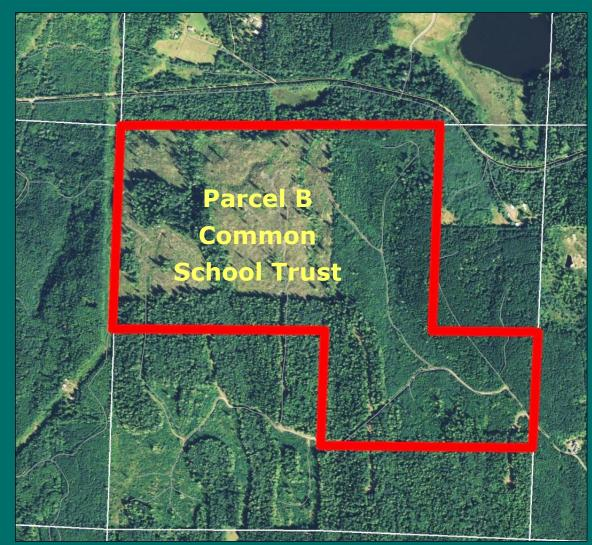
Parcel A - Overview



- SFL Trust in S. 27, 28 and 34
- Becomes Common School Trust in the exchange
- Future transfer to Jefferson County



Parcel B - Overview



 Common School Trust will be re-designated as State Forest Land Trust
Remains under DNR management



Parcel B - Overview

- Various age classes
- Some Puget Sound views
- Easement road access







Bob Winslow photos





Inter-Trust Exchange Property Values Parcel A (SFL to CS)

Timber	(2,875 MBF)	\$1,230,000	\$428/MBF
Land	(305.2 acres)	\$523,000	\$1,714/acre
Total Parcel A		\$1,753,000	

Parcel B (CS to SFL)

Timber (2,066 MBF)	\$1,400,000	\$678/MBF
Land (319.51 acres)	\$353,000	\$1,105/acre
Total Parcel B	\$1,753,000	

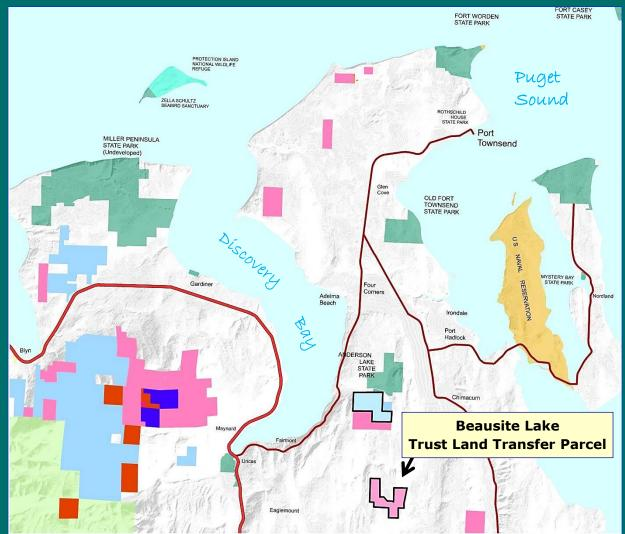


Inter-Trust Exchange Public Hearing

- Public hearing at Port Hadlock Library on Feb. 27, 2014
- 75 people attended
- All but two of 57 comments in favor



Vicinity Map Trust Land Transfer





Trust Land Transfer Property Values

TLT Transfer Parcel

Timber	(2,875 MBF)	\$1,230,000	\$428/MBF
Land	(305.2 acres)	\$523,000	\$1,714/acre
Total Parcel A		\$1,753,000	

Beausite Inter-Trust Exchange Hearing 86-090570 Beausite Lake Trust Land Transfer 02-090358 Board of Natural Resources May 6, 2014

10 Draft – Subject to Change



Beausite Lake

Inter-Trust Exchange Resolution # 1423

Trust Land Transfer Resolution # 1424







WASHINGTON STATE DEPARTMENT OF Natural Resources

Peter Goldmark - Commissioner of Public Lands