### Teanaway Community Forest Winter Recreation







#### Teanaway Community Forest









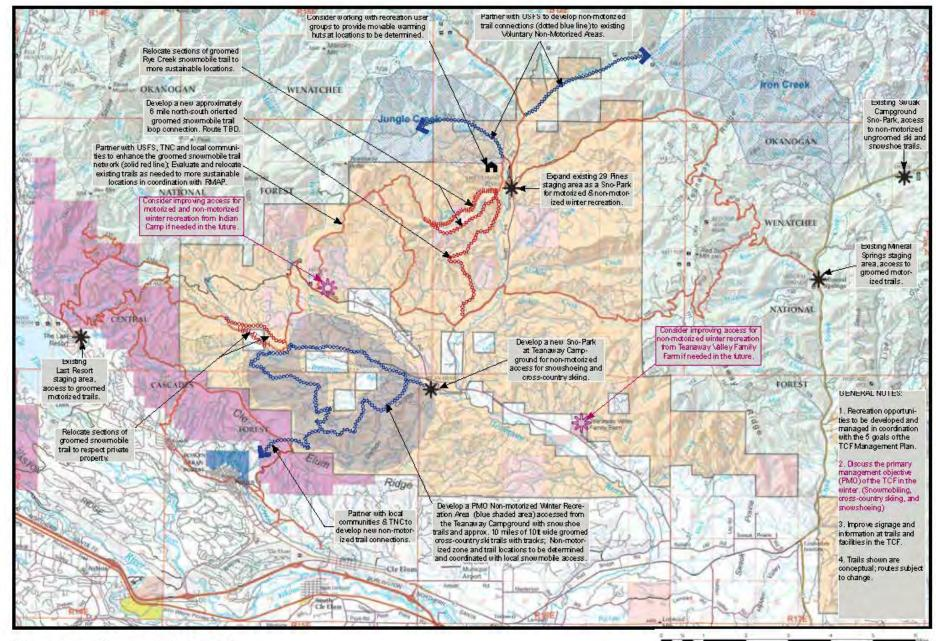






# Winter Recreation Concept Mapping

- 10-15 year vision
- Community Forest
- Dual use with summer recreation
- Balance goals of Teanaway Community Forest
- Map, list and describe concepts
- Be Creative



Teanaway Community Forest Winter Recreation Concepts

12/13/2017 DRAFT-TRAILS AND FACILITIES SHOWN ARE CONCEPTS FOR DISCUSSION PURPOSES ONLY This map summarizes ideas for summer recreation that were proposed by TCFAdvisory Committee members during a 11/09/17 meeting brainstoming exercise; These ideas were mapped for discussion purposes only and are subject to charge.





### Teanaway Community Forest Summer Recreation



#### Teanaway Community Forest

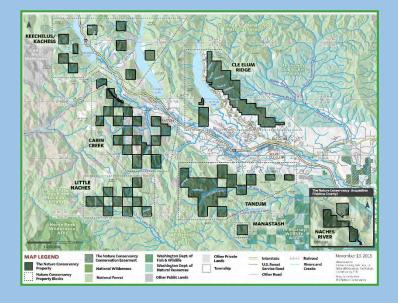


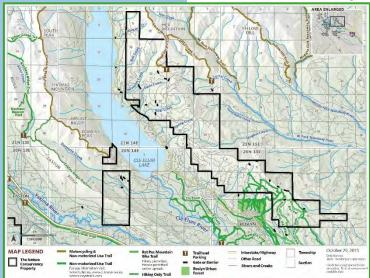




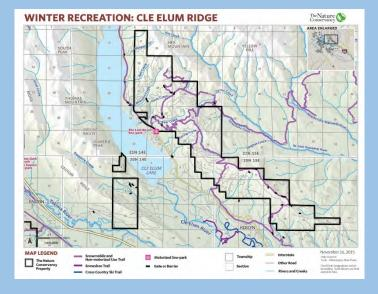
## **TNC Central Cascades**












## **Equestrian**



### Trout

Dale Bambrick - Trout in the Context of a Recreation Plan

I regret that my day job again interferes with my ability to attend this month's. In lieu of boring you all with a face-to face presentation at a future meeting. I thought I'd go ahead and bore you all now with this missive.

My presentation is labeled "trout" on the agenda, but in the context of a recreational plan, it should really be about the acts of pondering, chasing, and being perplexed by trout.

way? ape that are re poets. The nit their

ck. Let's tell

Some of you know my day job is with the National Marine Fisheries Service, an organization that is very interested in ensuring the ecological health of the Teanaway as it is an important place for salmon and steelhead. Some of you may not know either that I participate in the TCFAC on my own time or my reasons for doing so.


The latter is about the extent to which my personal feelings about the Teanaway, including pondering and chasing its trout, stray from my professional, clinical concern for its ecological condition. This despite the fact that all of the things that concern me as a professional (at least those related to watersheds) concern me personally. But as an Endangered Species Act clinician, aesthetics don't matter unless the fish care. Smells, sounds, solitude? So what?

The TCFAC represents many interests. Organized interests for the most part. Some of us aren't joiners and thus don't belong to a club with which to club folks into meeting our needs. I've heard several folks on the group mention their expectation of getting "A piece. Our piece." Some of us just want peace - and some quiet.

I first fished the Teanaway as a kid in the 60% and fished it frequently over the years although I spent more time on the Yakima in my drift boat as the Yakima River's larger trout were a lure. Then Brad Pith happened. When A River Rins Throngh It came out, fad-chasers from across the land became wannabe fly fishermen, and hundreds of carnies bought guide licenses to show them the way. A thick cloud of pretense settled in the valley and some of us scrambled uphill to the small receks for cleaner air.

In a typical summer week in the mid 1980s, I'd fish the Yakima 4 times. In 2015 I fished it once, and last year, for the first time since Paper Lace unleashed that avtil *Billy Don't Ba* a Heror. I did not fish it. I instead spent parts of 6 or 7 days fishing the Teanaway and had a blissful time eatching some small trout on a small fly rod. Well, I had a blissful time until the USFS made the Middle Fork Trail passable to dirt blicks. I've shared photos of the damage done to the creek and a wetland with some of you and can resent if there is interest.

On my office wall is one of my oldest daughter's first grade art projects. She's 25 now, but at 6, she got the essence of what the act of pondering trout is about for some of us. The picture depicts her, fly rod in hand (no waders by the way, just a stumning pink gown), watching a fly float on blue water between evergreens. Below reads "I like fish. It was fun. The river is peaceful." I should have known that she grow to teach English and poetry to college students.



Sponsor and lead field trips for the Kittitas Environmental Education Network

## Hunting









### Teanaway Community Forest Evergreen MTBA Survey Results

### Total Responses: 244

- Date Created: Friday, May 12, 2017
- Date Closed: Tuesday, June 6, 2017








#### **Recreation Planning Concerns:**

- 59% FOREST FIRE
- 31% ORV,
- 27% Disbursed Camping
- 13% TRESSPASS
- 9% Large Groups
- 4% Open Range, Wolves, Crime, H2O Rights














## History of Hiking in Teanaway



- Long history of people hiking in the Teanaway Basin
- Teanaway Country was published in 1980 by Signpost Books
- Trails highlighted in the book include:
  - Yellow Hill
  - Middle Fork Teanaway
  - West Fork Teanaway
- "Those living in western Washington have easy access to the Cascades, but often mountains on the western slopes are damp and wet and people then yearn for sun and dryness. I found myself frequently traveling over Snoqualmie Pass to the mountains east of the Cascade crest."
- "While the hiker is seldom more than a day's hike from the road, the sense of being in wilderness is strong."

### **Tri-Composite Criteria**

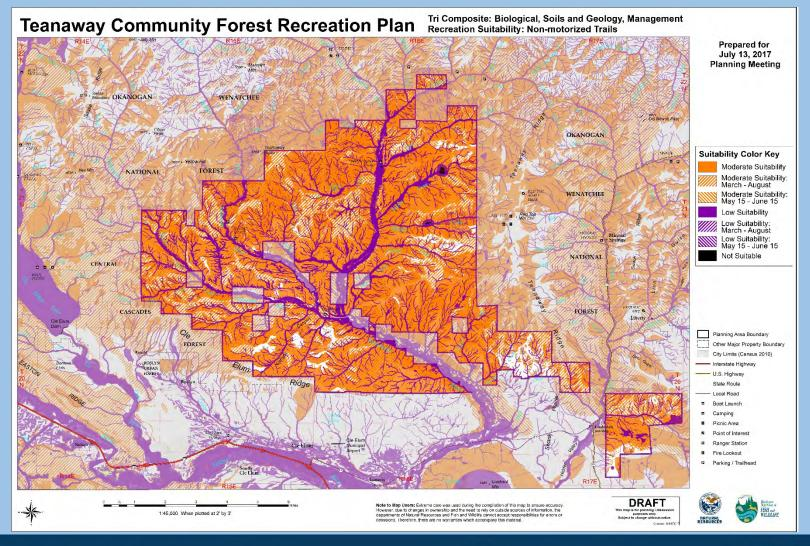
Biological	Soils and Geology	Management
Wetlands & Wetlands Buffers 120'	Soils Risk for Recreation (Erosion)	Communication and Management Sites
Riparian: streams, open water, buffers Fish 120', Non-fish 50', Unknown 25'	Areas with High Potential for Landslides/Unstable Slopes	Rock Sources (existing and future)
Salmonids and Fish Habitat Informational Only **	Slope Percentage	Utility Easements
Deer & Elk Winter Range	100 - Year Flood Plains	Land Adjacent to Other Properties
Deer & Elk Calving/fawning range May 15 - June 15 Buffer 300 meters	Poorly Drained Soils	Wells and Water Sources
Sensitive, Threatened & Endangered Species (plants & animals)**	Areas with High Potential for Avalanche (Cabin Creek)	Riparian Restoration Areas
High Quality or Rare Plant Communities	Areas that have Moved in Previous Landslides	Cultural and Archeological Resources
Northern Spotted Owl / Northern Goshawk (March - August)		
Large Carnivores - Gray Wolf ** March 15 - June 15		** Items Not Shown on Map

#### Teanaway Community Forest





#### Non motorized Trails

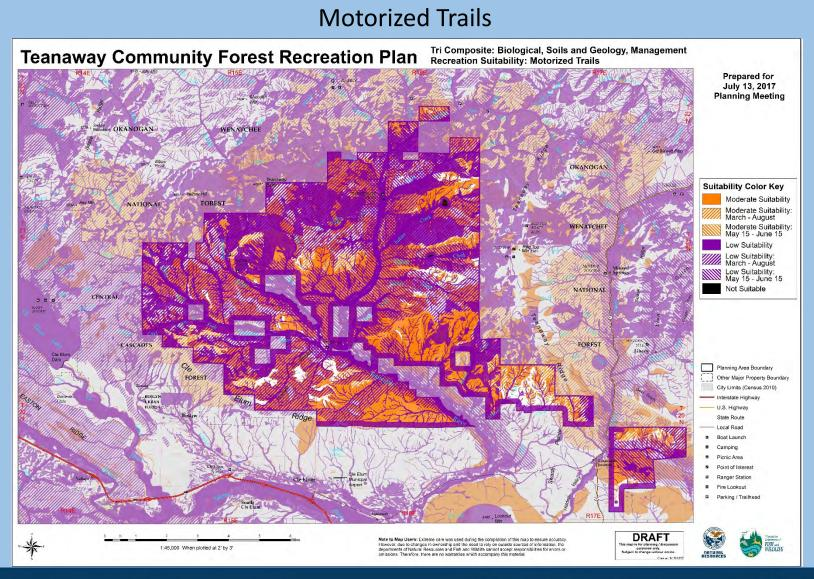


#### Teanaway Community Forest



NATURAL RESOURCES



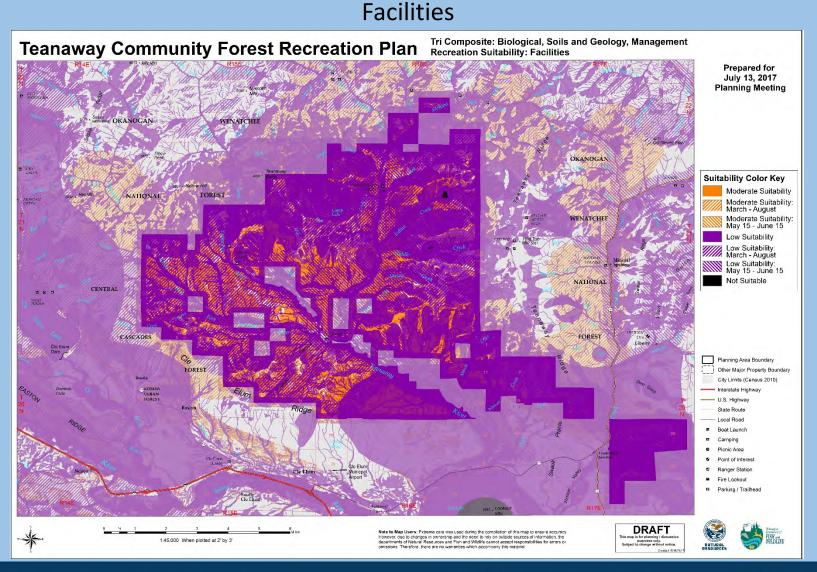


#### **Teanaway Community Forest**



NATURAL RESOURCES





#### Teanaway Community Forest



NATURAL RESOURCES



#### Teanaway Community Forest Recreation Survey

July 24 - August 24, 2017













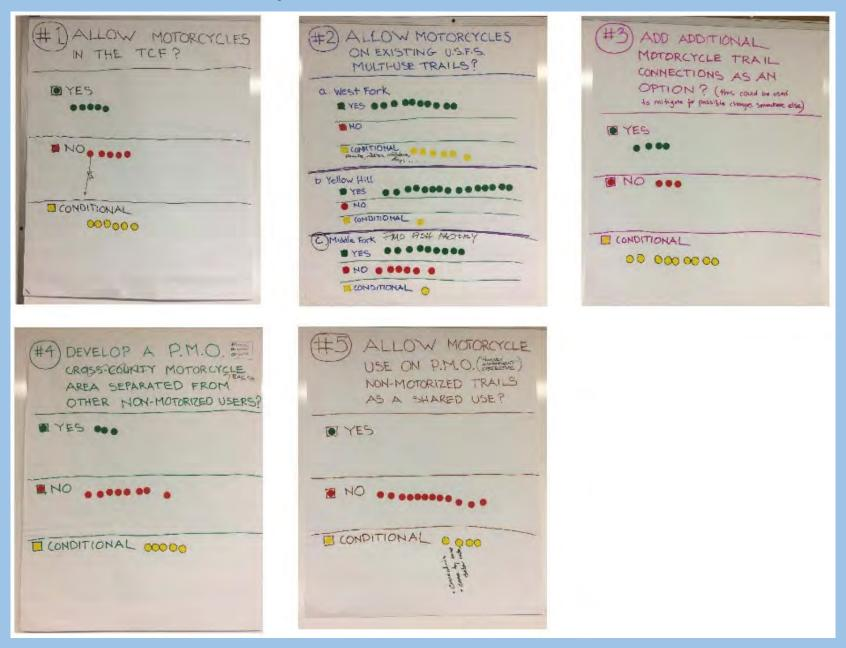


## **Field Trips**

- Winter recreation
- Unique rock
  formations
- What does the purple stuff look like?
- USFS multi-use trails
- Camping areas and river access
- User interaction and enforcement

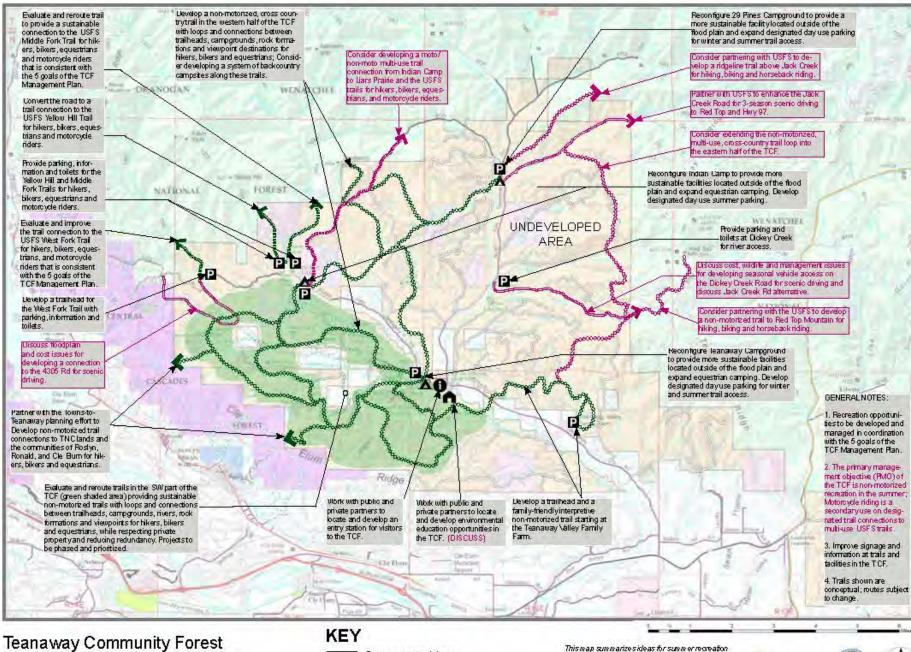


## **Motorcycle Use Discussion**



# Summer Recreation Concept Mapping

- 10-15 year vision
- Community Forest
- Dual use with winter recreation
- Balance goals of Teanaway Community Forest
- Map, list and describe concepts
- Be Creative



Summer Recreation Concepts 12/13/2017 DRAFT-TRAILS AND FACILITIES SHOWN ARE CONCEPTS FOR DISCUSSION PURPOSES ONLY Consensus ideas

Additional ideas for discussion

Initian summarizes to eas for summer recreation that were proposed by TCF Advisory Committee members during al W08/17 meeting bainsborning exercise; These ideas were mapped for discussion purposes only and are subject to change.

