







## Partnerships
























Public & Teanaway Advisory Committee

# Teanaway Accomplishments March 2018 update:

**Goal 1: Water** 

**Goal 2: Working Lands** 

**Goal 3: Recreation** 

Goal 4: Fish & Wildlife

**Goal 5: Community Partnerships** 









## Teanaway Accomplishments

March 2018 update:

## **Goal 1: Water**

- Treated 80 acres of floodplain with large wood
- Monitoring groundwater response
- Reduced 135 tons/year of fine sediment entrainment

## **Goal 2: Working Lands**

- Constructed ~7+ miles of livestock fencing (2017)
- 152 acres shaded fuel break
- 280 acres pre-commercial thinning

## **Goal 3: Recreation**

- Recreation Planning complete May 2018
- DNR Funding for Campground improvements

## Goal 4: Fish & Wildlife

- Removed 9 fish passage barriers, opening ~5.4 miles habitat
- Restored ~5.7 stream miles in 5 Tributary streams
- NFT Geomorphic Assessment 80% complete














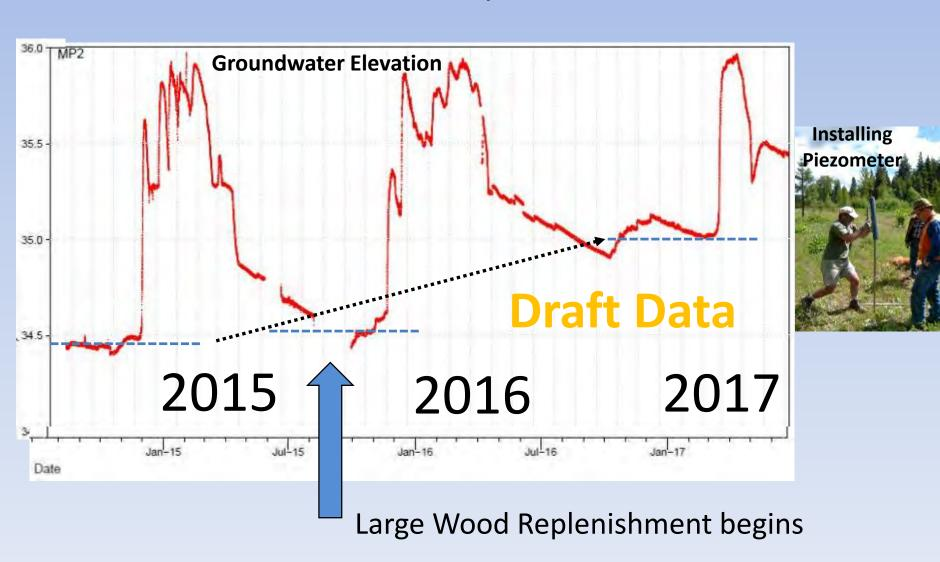


2015-2017 Treated ~80 acres

2018
Treat ~70 acres

## Indian Creek Groundwater Monitoring

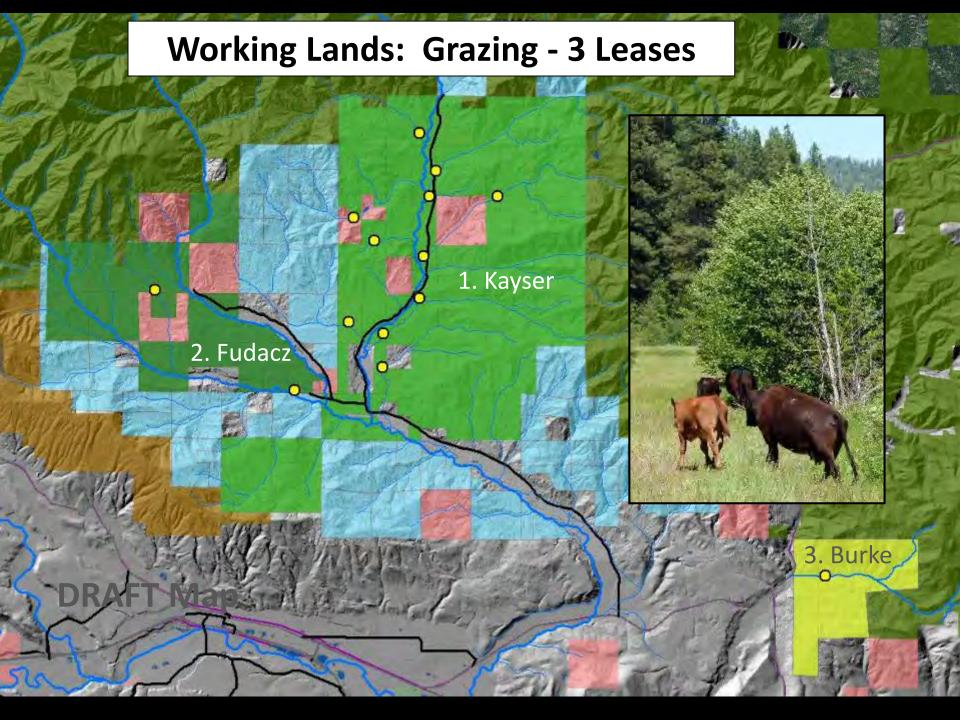
\*Preliminary Results:



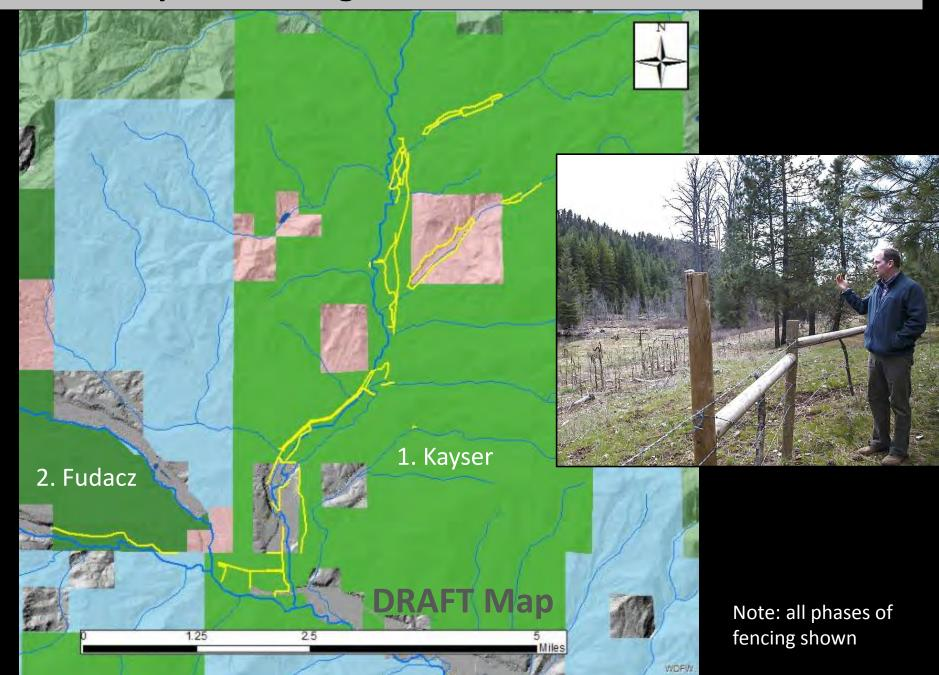


# **Goal 2: Working Lands**





## Floodplain fencing: ~7+ miles of fence constructed





Riparian monitoring point – Shirk Cr.



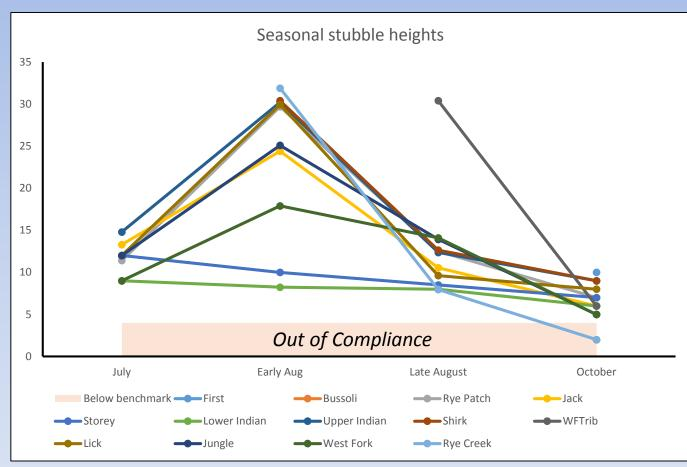




## Upland grass monitoring >4" stubble

Site: Compliance:

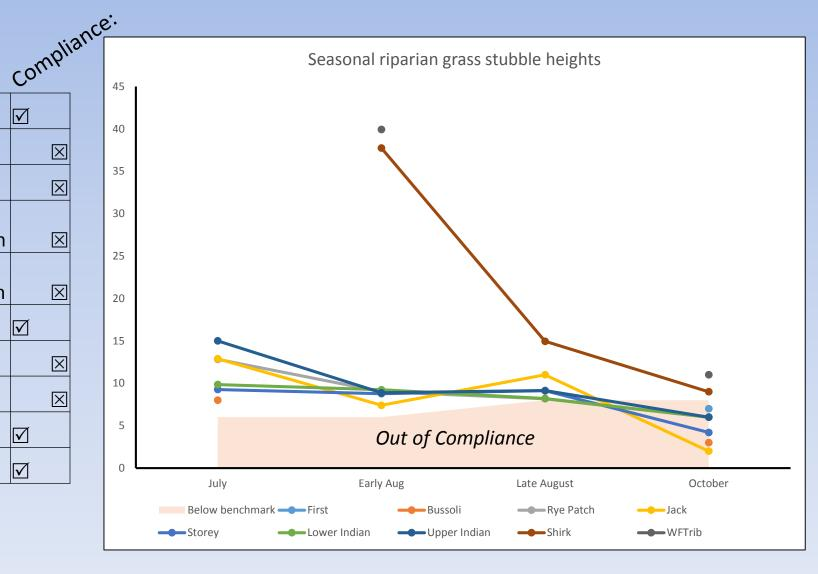
Site:	
Jungle	$\overline{\mathbf{V}}$
Jack	$\overline{\checkmark}$
Rye Creek	
Rye Patch	$\overline{\checkmark}$
Upper Indian	$\overline{\checkmark}$
Lower Indian	$\overline{\checkmark}$
Shirk	$\overline{\checkmark}$
Lick	$\overline{\checkmark}$
Bussoli	$\boxtimes$
Storey	$\overline{\checkmark}$
West Fork	$\overline{\checkmark}$
WF Trib	$\overline{\mathbf{V}}$
First Cr	$\overline{\checkmark}$



## Riparian grass monitoring >8" stubble

Site: Compin

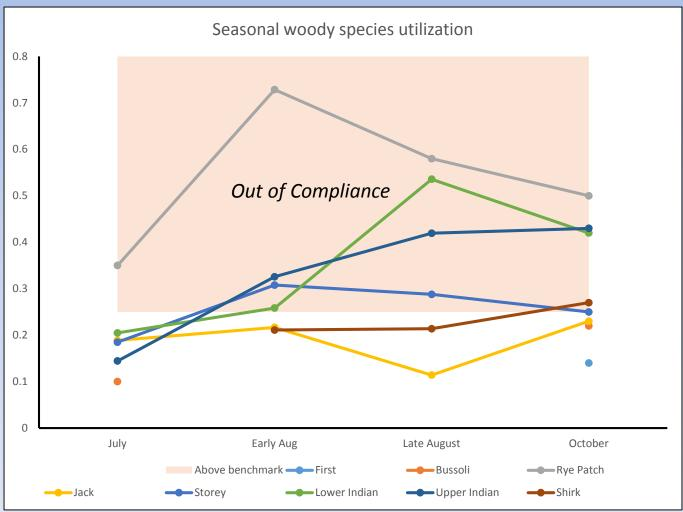
 $\sqrt{}$ Jungle Jack X Rye Patch X Upper Indian  $\boxtimes$ Lower Indian |X|Shirk  $\square$ Bussoli  $\boxtimes$ Storey |X|WF Trib  $\overline{\mathsf{V}}$ First Cr



## Woody species utilization <25%

Site: compliance:

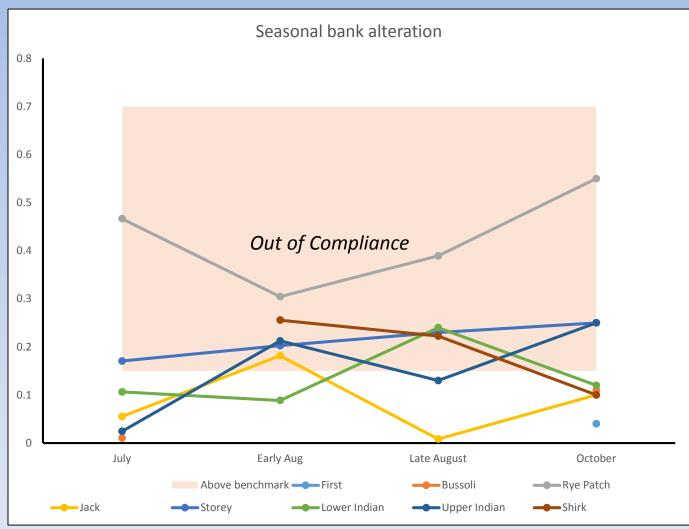
Site:	COLLIE
Jungle	
Jack	$\overline{\checkmark}$
Rye Patch	$\boxtimes$
Upper Indian	X
Lower Indian	$\boxtimes$
Shirk	$\overline{\checkmark}$
Bussoli	$\overline{\checkmark}$
Storey	$\overline{\checkmark}$
W Fork Trib	$\checkmark$
First Creek	$\overline{\checkmark}$



## Bank alteration monitoring <15%

Site: Compliance:

Site: 0	Journ
Jungle	$\checkmark$
Jack	$\checkmark$
Rye Patch	×
Upper Indian	X
Lower Indian	$\checkmark$
Shirk	$\checkmark$
Bussoli	$\checkmark$
Storey	X
W Fork Trib	$\checkmark$
First Creek	$\overline{\checkmark}$

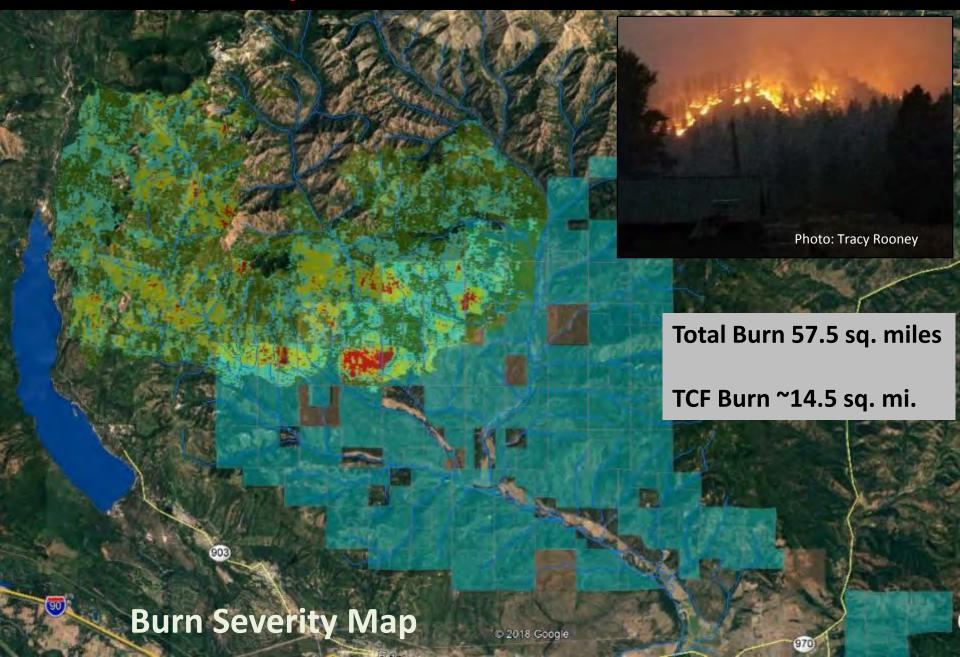


# Compliance

## **Targets**

- Year 1: 75% compliance
- Year 2: 90% compliance
- Year 3: 100% compliance

# Jolly Mountain Fire 2017



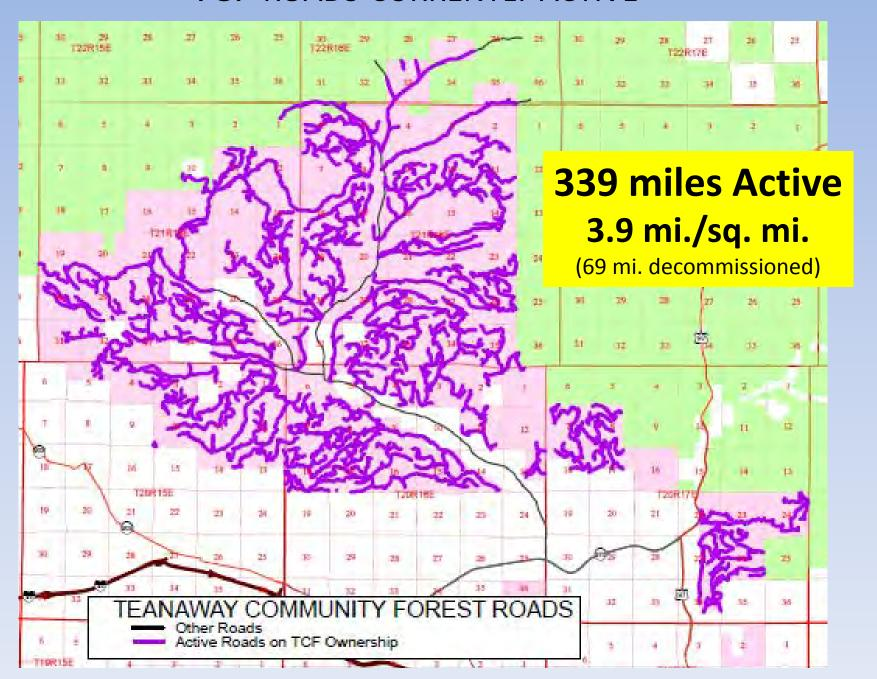




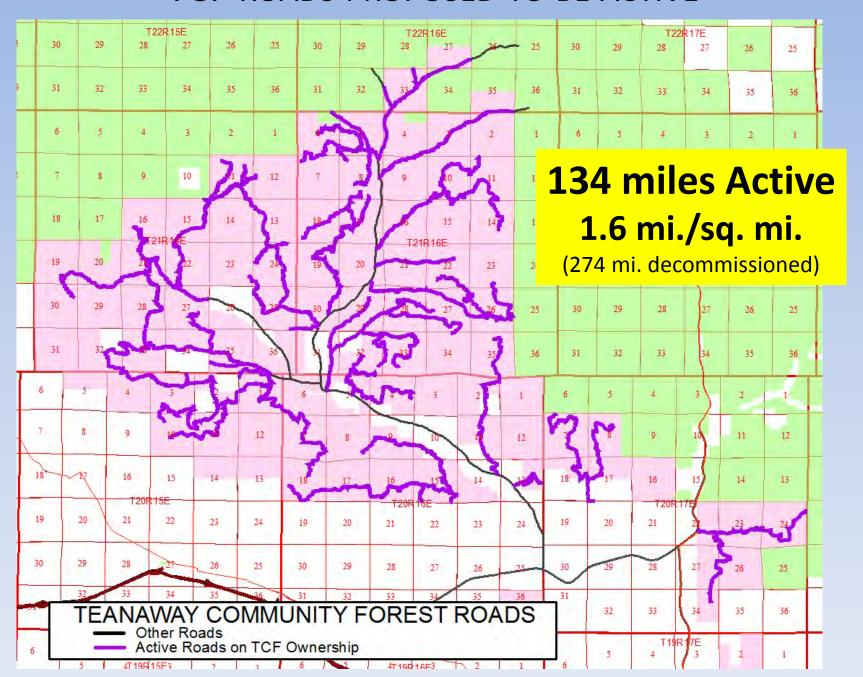
# DNR constructed "shaded fuel break"



## TCF ROADS CURRENTLY ACTIVE

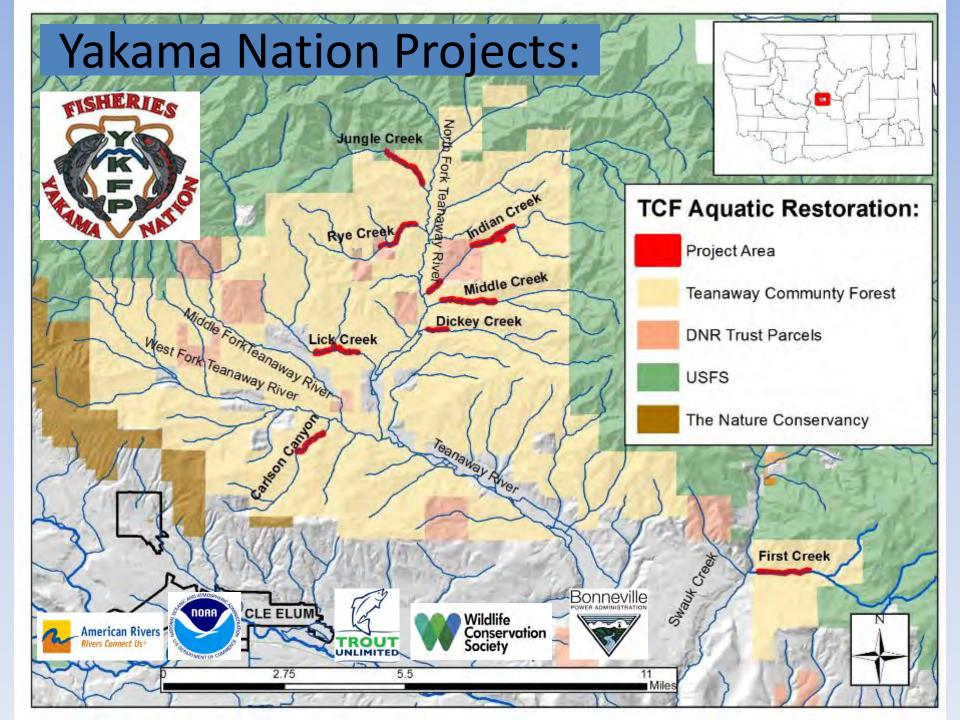


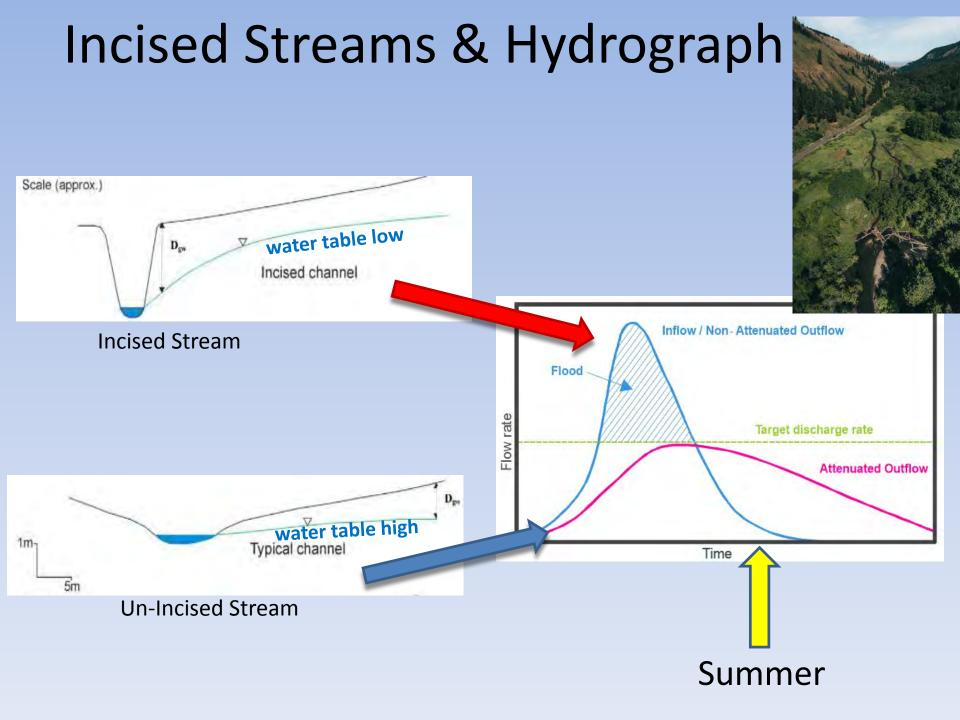
## TCF ROADS PROPOSED TO BE ACTIVE

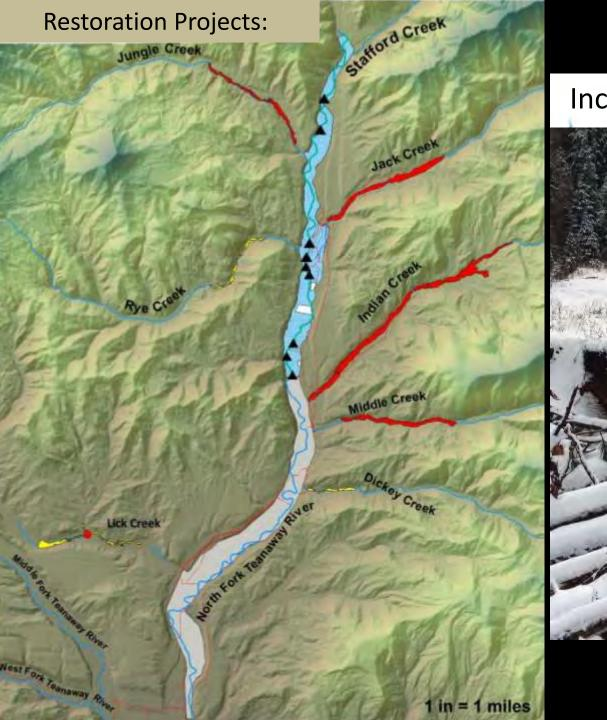
















# **Indian Creek**







# Jungle Creek





# Major Time Constraints

Jolly Mountain Fire – 1 month work lost

## **Major Time Constraints**

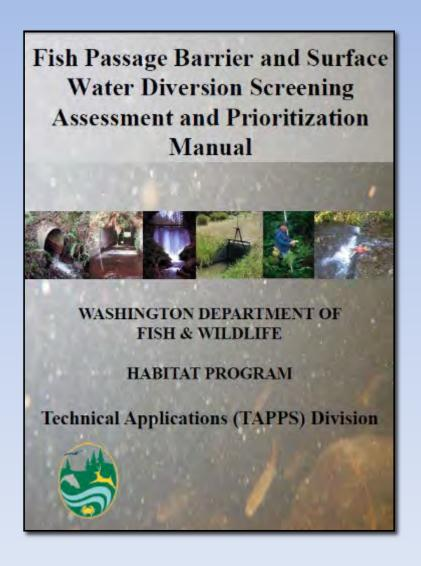
Jolly Mountain Fire – 1 month work lost

Inadvertent Cultural Resources Discovery- 4 months work lost

# Next steps




## Fish Passage Barrier Assessment



### TCF Fish Passage:

- Removed 8 Barriers to date
- Opened ~5.4 miles of habitat



## Teanaway Community Forest Fish Passage Barriers







# Matching Funds:



















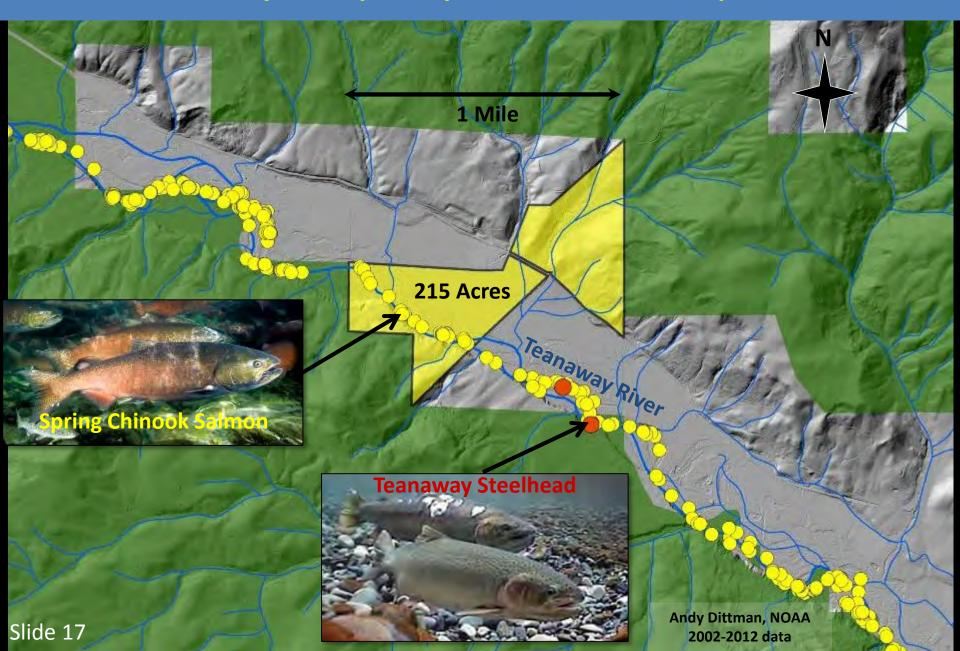








## Teanaway Property – WDFW Acquisition



# Questions?

