
Teanaway Community Forest Winter Recreation







Teanaway Community Forest







Winter Recreation Concept Mapping

- 10-15 year vision
- Community Forest
- Dual use with summer recreation
- Balance goals of Teanaway Community Forest
- Map, list and describe concepts
- Be Creative

TEANAWAY COMMUNITY FOREST RECREATION PLAN

Tri-Composite Criteria

Biological	Soils and Geology	Management
Wetlands & Wetlands Buffers 120'	Soils Risk for Recreation (Erosion)	Communication and Management Sites
Riparian: streams, open water, buffers Fish 120', Non-fish 50', Unknown 25'	Areas with High Potential for Landslides/Unstable Slopes	Rock Sources (existing and future)
Salmonids and Fish Habitat Informational Only **	Slope Percentage	Utility Easements
Deer & Elk Winter Range	100 - Year Flood Plains	Land Adjacent to Other Properties
Deer & Elk Calving/fawning range May 15 - June 15 Buffer 300 meters	Poorly Drained Soils	Wells and Water Sources
Sensitive, Threatened & Endangered Species (plants & animals)**	Areas with High Potential for Avalanche (Cabin Creek)	Riparian Restoration Areas
High Quality or Rare Plant Communities	Areas that have Moved in Previous Landslides	Cultural and Archeological Resources
Northern Spotted Owl / Northern Goshawk (March - August)		
Large Carnivores - Gray Wolf ** March 15 - June 15		** Items Not Shown on Map

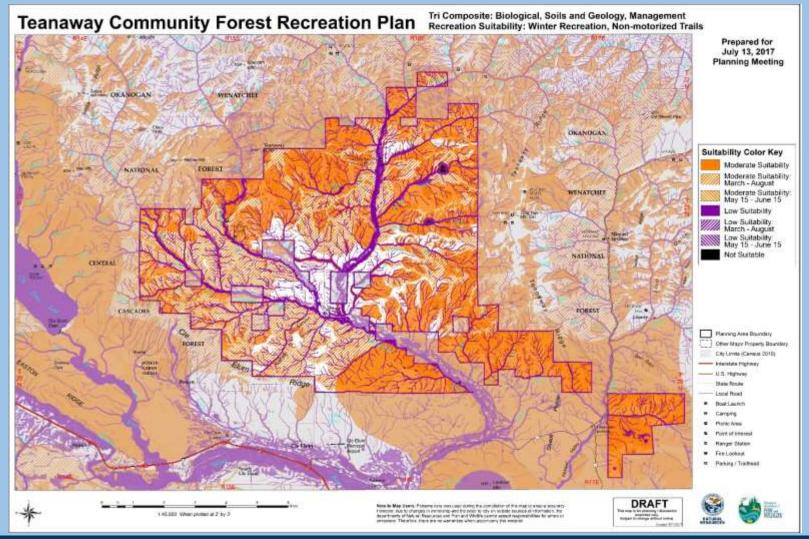
Teanaway Community Forest





TEANAWAY COMMUNITY FOREST RECREATION PLAN

Winter - Non motorized Trails



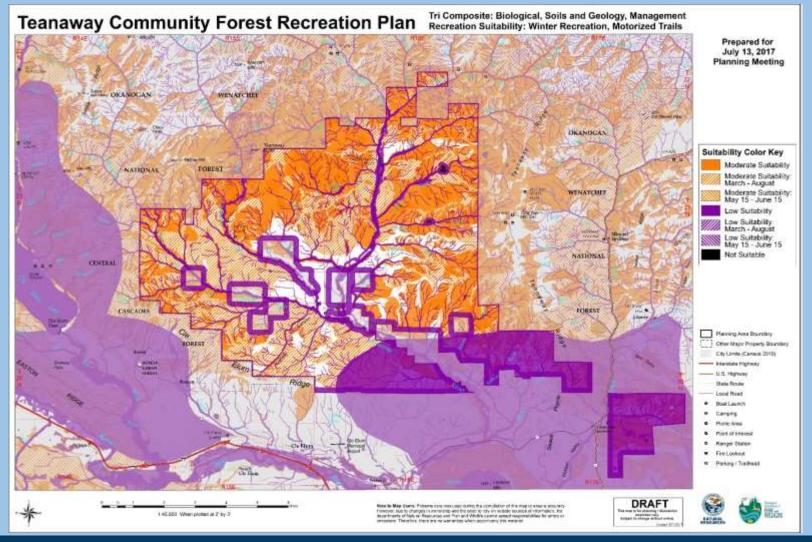
Teanaway Community Forest





TEANAWAY COMMUNITY FOREST RECREATION PLAN

Winter - Motorized Trails

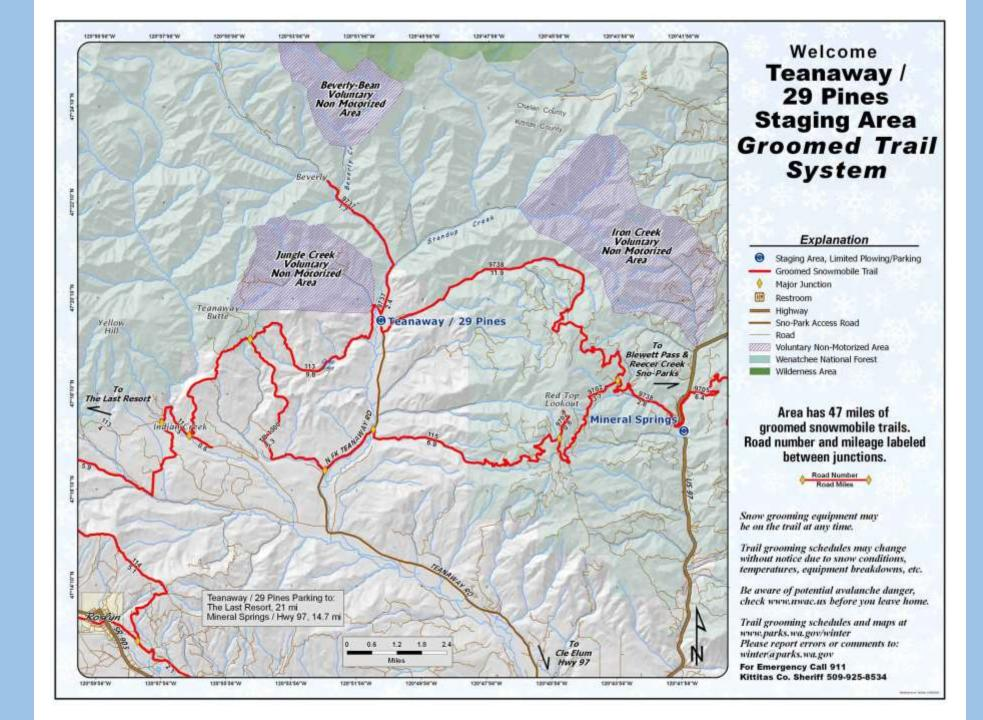


Teanaway Community Forest





SOURCES













Winter Recreation Concept Mapping

- 10-15 year vision
- Community Forest
- Dual use with summer recreation
- Balance goals of Teanaway Community Forest
- Map, list and describe concepts
- Be Creative